Boise Police Department. General Report

RD: 10 DR# **2023-312299** Incident Date & Time Occurred Date & Time Reported Location of Occurrence Location 07/26/2023 22:24 to 07/26/2023 22:48 07/26/2023 22:24 N 20TH ST, BOISE, ID 83702 20 - Residence/Home ParcelNo: Charges Chg# Offense/Charge Law Section Severity INFORMATION REPORT **INFO INFORMATION** Probable Cause *See Narratives People Involved UNKNOWN Race: Sex: DOB: Suspect Age: Address:, ID -Eye Color: lbs Hair Color: Res Phone: () -Occupation: SSN: - -Relationship: Cell Phone: () Bus or School: OLN/St: / Injury Type: Bus Phone: (How Ident .: Offense/Charge Law Section Counts Severity **INFORMATION REPORT INFO** 1 **INFORMATION** Arrest Cited Cuffs Checked Seat Belted Summons:

Admin			
Aumin			
Officer(s) Reporting	Ada No.	Phone Rpt. Audio Recording	Related DR#s
Cpl. AJ Viens	759	Counter Rpt. Video Recording V PPI	
Approved Supervisor	Ada No	Approved Date	
Sgt. Andrew Linn	735	07/30/2023 04:56	
Assigned To	Ada No	F	Route To:
			File

Copies To: Garden City Police

Boise Police Department. Narrative Report

				RD	: 10	DR# 2023-312299
1. Incident Topic			2. Subject/Victim's Name	2		
INFORMATION REPORT						
3. Address				4. Phone		
N 20TH ST, BOISE						
5. Date Occurred	6. Time Occured	7. Route	<u>: To</u>		8. Divisio	<u>n</u>
07/26/2023	22:24		File			PATROL

INITIAL RESPONSE/CONTACT:

On the listed date/time, Corporal (Cpl.) Stace and I were acting as a two-man patrol or "TAC" Unit. We were assigned to the Bench Area of patrol for the City of Boise. We drove a fully marked police cruiser, and wore full police uniforms.

Cpl. Stace responded to the listed location after officers on the call advised that shots were being fired.

INVOLVED PERSONS/RELATIONSHIP(S):

See General / Face Page.

OFFICER ACTIONS / OBSERVATIONS:

Cpl. Stace and I responded from the station. While in route to the location, I heard officers on the radio they had a subject detained on his knees (giving commands), armed with an AK-47. I then heard an officer say "foot pursuit" and "shots fired". While still in route, I heard officers say over the radio that the suspect was unresponsive, but still had the gun on his chest.

Cpl. Stace and I deployed from 18th and Resseguie Streets. I was directed by Sergeant Miller to deploy with my LMTS 40mm Less Lethal Launcher. I ran on foot from 18th and Resseguie to 19th and just north of its intersection of Washington and joined the "Arrest Team".

I could see a subject lying on Washington Street, just east of the intersection on 19th Street. The subject was lying on his back, with his feet pointed west and head towards the east. I moved up with the arrest team using cruiser number 15 as cover on the passenger side. Once in place I moved to the driver's side of the vehicle. The announcement "Forty, Forty, Forty" was given, and I deployed one round Exact Impact into the suspect's right thigh. The suspect did not give any verbal or physical response to the impact of the shot. A K-9 was then utilized on the suspect. I observed the K-9, still on a lead, bite the suspect. The K-9 was then pulled, pulling the suspect away from what I could now see was a black rifle.

I reloaded my 40mm, leaving the spent casing near the northeast corner of 19th and Washington. I moved up after the arrest team and stood by the rifle for a short period. Once the suspect was in custody, I advised dispatch via radio to send medics into the scene. I then began setting up crime scene tape, closing off the intersection at 19th and Resseguie and 18th and Washington.

VICTIM INTERVIEW:

N/A.

Admin			
Officer(s) Reporting	Ada No.		
Cpl. AJ Viens	759		
Approved Supervisor	Ada No	Approved Date	
Sqt. Andrew Linn	735	07/30/2023 04:56	

Boise Police Department. Narrative Report

		ivaliative ite	port		
				RD: 10	DR# 2023-312299
1. Incident Topic INFORMATION REPORT		2. Subject/Vi	ctim's Name		
3. Address			4. Phone		
N 20TH ST , BOISE				la =: :	_
<u>5. Date Occurred</u> 07/26/2023	6. Time Occured 22:24	7. Route To	File	8. Divi	sion PATROL
SUSPECT INTERV	IEW:				
N/A.					
WITNESS INTERV	IEW:				
N/A.					
INJURIES (VICTIM	& SUSPECT):				
N/A.					
DISPOSITION OF PROPERTY/EVIDENCE/WEAPONS:					
N/A.					
CONCLUSION:					
Route to CID.					
"I certify (or declare) under penalty of perjury pursuant to the law of the State of Idaho that the foregoing be true and correct"					
(Date of Affirmation)			(Off	icer's Signatu	ire)

Admin
Officer(s) Reporting
Cpl. AJ Viens
Approved Supervisor
Sgt. Andrew Linn Ada No. **759**

7/27/2023

Ada No 735

Boise Police Department. CASE STATUS REPORT

RD: 10 DR# **2023-312299**

Division: P	ersons Crimes Unit		
Charges: IN	IFORMATION REPORT (I)		
Location:	N 20TH ST		
Victim:			
Date & Time Occured:	7/26/2023 10:24:03 PM	Date &Time of This Report:	8/23/2023 12:52:05 PM
Case Status			
Cleared by Exceptio	n Summoned or Cited	☐ Inactive	▼ Referred to Outside Agency
☐ Cleared by Arrest	☐ Civil	☐ Information Only	Submit to Prosecutor for Warrant
Unfounded			
Suspect(s)			
Name	DOB Age	Race Arrest Date	Officer Ada Detective Ada
UNKNOWN UNKNOW UNKNOWN	N		759 0
Additional Cases Clear	ed		
Additional Information			
Agg assault on office routed to GCPD for f		CPD is lead agency. All reports	s collected to my knowledge and

Admin
Officer(s) Reporting
JKENDALL (623)
Approved Supervisor
JKENDALL (623)

Ada No. 623 Ada No

Approved Date 08/23/2023 12:56

		•	RD	: 10	DR# 2023-312299
1. Incident Topic		2. Subject/Victim's N	lame		
INFORMATION REPORT			la 51		
3. Address			4. Phone		
N 20TH ST , BOISE 5. Date Occurred	6. Time Occured	7. Route To		8. Divis	ion
07/26/2023	22:24	File		O. DIVIS	NCO
0112012020		* Has Video * Has PPI *	•		
Narrative					
INITIAL CONTACT/RESPO	ONSE:				
was notified that shots	had been fired by office akedown team that arr	crisis call type in the area of ers and that the suspect in t ested the subject by providint.	his incident was noi	n-respo	nsive. Upon my arrival, I
. 182	1 W. Washington stree nor was there exigent	d I were directed to check 18 of was a closed business with circumstances to search with allowed us to enter the h	nout any lights on w hin the building. We	vithin. It e made	did not appear that the contact with the
Ofc. Schultz and I were area. was inter Sandoval at approximat	viewed by CITF detecti	ves and released from the so			hern crime scene tape re relieved by Ofc.
CONCLUSION:					
ROUTE WITH ORIGINAL	REPORT				
"I certify (or declare) under	penalty of perjury pursua	nt to the law of the State of Idah	o that the foregoing be	e true and	d correct"
(Date of Affirmation)			(Officer's	Signatur	e)
07/27/2023			M	5	

| Admin | Officer(s) Reporting | Ada No. | Ofc. Connor Burch | 961 | Approved Supervisor | Ada No |

			•	RE	D: 10	DR# 2023-312299
1. Incident Topic INFORMATION REPORT 2. Subject/Victim's Name						
3. Address N 20TH ST , BOISE		<u> </u>		4. Phone		
<u>5. Date Occurred</u> 07/26/2023	6. Time Occured 22:24	7. Route To	File		8. Divi	sion NCO
Narrative						
INITIAL RESPONS	E/CONTACT:					
On 7-26-23 at approximately 2300 hrs, I was notified of this incident and I responded to the to assist. I organized for the officers who were being sequestered and coordinated with the detectives. I stayed at until all officers and detectives were completed with their duties.						
CONCLUSION:						
Route with original report.						
"I certify (or declare) under penalty of perjury pursuant to the law of the State of Idaho that the foregoing be true and correct"						
(Date of Affirmation)				(Officer's	Signatu	re)
07/27/2023					7,	

Admin
Officer(s) Reporting
Ada No.
Lt. Josiah Ransom
797

		Suppleme	ntal Report			
				RD: 1	DR# 2023-31229 9	Э
1. Incident Topic		2. Subje	ect/Victim's Name			
INFORMATION REPORT 3. Address	T		4	l. Phone		
N 20TH ST , BOISE				TT HOHC		
5. Date Occurred	6. Time Occured	7. Route To	Eu.	<u>8.</u>	<u>Division</u>	
07/26/2023	22:24	* Has Video	File * Has PPI *		PATROL	
			-			
Narrative						
INITIAL RESPONS	SE/CONTACT:					
Wednesday, July 2	26th, 2023 around 2	224. The follo	wing is a sumn	nary of events.		
					ol officer in the City of	of
	s handling a crisis a					
	ded code 3 lights an				e en route, I heard	
					eing compliant and w	
	then advised that sh				e firing more rounds.	•
Officers of scene t	ileli advised tilat si	iots were fired	and the suspe	ct was down.		
Upon my arrival to	the area of 19th/Ell	is Ave. I ioined	d officers positi	oned to the lef	t of a patrol vehicle	with
	ued 40mm and join					
					takedown team wou	uld
approach the susp	ect therefore this wa	as the extent o	of my involvem	ent prior to the	suspect being fully	
secured.						
Once the guernest	was assured Lyras	assismed to be	on coont offi	oor for Officer	Causa wha was	
	was secured, I was				รอนรส พกอ พลร stood by on Washing	aton
					oorted to. It was late	
	vas to transport Offi		orved officers v		Officer Sousa and I	
	nd I transported Offi			•	Sousa's patrol vehic	
410).						(
,						
	a's interviews with de	etectives, I the	en transported	Officer Sousa	to MSP where he let	ft for
the night.						
This was the exten	it of my involvement	t in this case				
THIS WAS THE CATCH	t of my involvement	t iii tiiis casc.				
Conclusion:						
Route with original						
"I certify (or declare) unde	er penalty of perjury pursu	ant to the law of the	e State of Idaho that	the foregoing be tru	ue and correct"	
(Date of Affirmation)				(Officer's Sig	nature)	
07/27/2023				1 00 - 41		

Admin
Officer(s) Reporting Ada No.
Ofc. Anthony CastroCastillo
Approved Supervisor Ada No

Approved Supervisor Ada No Approved Date
Sgt. Sara Hill 692 07/27/2023 16:45

				RD: 10	DR# 2023-312299
1. Incident Topic		2. Subject/V	ictim's Name		
INFORMATION REPORT	•				
3. Address			4. Phone		
N 20TH ST, BOISE					
5. Date Occurred	6. Time Occured	7. Route To		8. Divis	<u>sion</u>
07/26/2023	22:24		File		PATROL
* Has Video * Has PPI *					

Narrative

On 07/26/23 at approximately 2243 hours, I was working as the valley night Sergeant (3450) when I became aware of a crisis call that had turned into a shots fired call. I began my response and monitored the police radio traffic. Through different times of various radio broadcasts, it was difficult to comprehend some of what officers were saying. I keyed up the radio and advised units on scene that some of their radio traffic could not be understood. Shortly thereafter, I overheard Ofc. Pollard provide a clear update of the situation. Among his radio update, I learned that the suspect was armed with an AK-47. Additionally, I learned that the suspect from the crisis call was now compliant and following directions from officers on scene. Moments later, an update was broadcast that there were shots fired involving police. During radio broadcasts, you could hear gunfire transpiring. I responded and could hear that they wanted officers to respond into the scene from the north. I deployed from my vehicle near 19th/Ressigue. As I deployed, I asked Sgt. Rush if he had a shield, which he did not. I deployed on foot with a rifle rated shield and a pistol rated shield. I deployed these two shields to the arrest teams. After dropping the shields to the arresting officer, I briefly spoke with Sgt. Rush who told me to canvass each side of the street to check for injured officers. I, along with others swept each side of the road for potentially injured officers. When I determined there were no officers injured, I responded back to Sgt. Rush who requested that I take over Incident Command, which was later relinquished to Lt. Butler. I moved my patrol vehicle up and then back at one point after being told that where I had moved it was potentially involved in the crime scene. I moved it back to the area of 19th and Ressequie until it was cleared for release.

This is a summary of my involvement on this incident.

"I certify (or declare) under penalty of perjury pursuant to the law of	of the State of Idaho that the foregoing be true and correct"
(Date of Affirmation)	(Officer's Signature)
07/27/2023	

					KD. 10	DR# 2023-312299
1. Incident Topic		2. Subje	ct/Victim's Name	2		
INFORMATION REPORT	Т					
3. Address				4. Phone		
N 20TH ST, BOISE						
5. Date Occurred	6. Time Occured	7. Route To			8. Divis	<u>ion</u>
07/26/2023	22:24		File			PATROL
Narrative						

INITIAL RESPONSE/CONTACT/INVESTIGATION:

On July 26th, 2023 at approximately 2225 hrs my trainee, (Ofcr Marshall) and I, Ofcr Machain responded to the area of 20th / Resseguie in the city of Boise regarding a man in crisis, possibly shooting rounds out in public. While driving to the area we were updated by Officers onscene that they had just been involved in a shooting with the suspect at 19th / Washington.

Upon arriving to 19th / Washington I observed a white male lying an easterly direction on his back not moving. I could see an unknown black rifle lying next to him. There were several BPD Officers already on scene and a tactical plan to take him into custody. Myself and several other BPD Officers approached the down suspect later identified as Macey Juker I provided lethal cover while Officers placed him into handcuffs then later began life saving measures on Macey.

Marshall and I began checking the north side residence of Washington St, just east of 19th St for any other possible injured innocents or evidence.

I spoke with and believed it was any damage to his	possible gun	who lives at fire, but did not see anything	said he heard some noise was not injured and did not notice
damage to the exte	ked residence erior walls.	, but	nobody answered, I did not observed any
Admin			

Approved Date

07/27/2023 17:23

 Admin
 Ada No.

 Offc. Alex Machain
 950

 Approved Supervisor
 Ada No.

 Sgt. Sara Hill
 692

				RD: 10	DR# 2023-312299
1. Incident Topic INFORMATION REPORT		2. Subje	ect/Victim's Name		
3. Address N 20TH ST , BOISE			4.	<u>Phone</u>	
5. Date Occurred 07/26/2023	6. Time Occured 22:24	7. Route To	File	8. Divisi	i <u>on</u> PATROL
I spoke with bangs and assumed notice any dama	d it was gun fire, but		anything.		d he heard 5 loud ot injured and did
I spoke with and did not hear or notice any damage	see anything.	no lives at said both h	er and her daug	said hter were not inju	d she was asleep red and did not
CONCLUSION:					
Route with original.					
"I certify (or declare) under	r penalty of perjury pursua	nt to the law of the	e State of Idaho that tl	ne foregoing be true and	d correct"
(Date of Affirmation)				(Officer's Signature	e)
07/27/2023				Alex Machain	=

			R	D: 10	DR# 2023-312299
1. Incident Topic		2. Subject/Victim's Na	<u>me</u>		
INFORMATION REPORT					
3. Address			4. Phone		
N 20TH ST, BOISE					
5. Date Occurred	6. Time Occured	7. Route To		8. Divisio	<u>on</u>
07/26/2023	22:24	File			PATROL
		* Has Video * Has PPI *			

Narrative	
	· · · · · · · · · · · · · · · · · · ·

Initial Call:

On the listed date and time I responded to the listed address with regard to a crisis situation in which an unknown subject was firing round from his rifle into the neighborhood. As I was en route there were several units on scene who stated they were actively hearing gun fire and we coordinated to set up on the residence. Without knowing exactly where the individual was located I parked my patrol vehicle to the north and approached on foot.

As I got near the residence the units on scene prior to me advised they had been approached by a subject with a rifle at an intersection south of the residence. Those units stated they had the subject on his knees at gun point and were working towards taking him in to custody. I began to make my way to their location when they advised over the radio the subject was fleeing from them on foot. Shortly after that I heard a series of gun shots ring out through the neighborhood and officer again advised over the radio the suspect was fleeing.

Without knowing the direction the suspect was fleeing, or which direction rounds were being fired I attempted to position myself to intercept the suspect if he were to run my direction. Officers eventually came over the air and stated they had the suspect down in the middle of the intersection at 19th and Washington. Given that information I moved closer to that location from the west and observed the suspect laying motionless in the roadway, but also an unknown subject further to the south crawling through the grass. Without knowing his involvement I relayed his presence to other officers on scene to the north who were formulating a plan to take the suspect in to custody. As they did that I made contact with several citizens who were on foot in the area and directed them out of the scene.

Once the suspect was taken in to custody I was tasked with establishing an inner perimeter around the scene using red crime scene tape. Once that was accomplished I stood by as an escort officer for Officer Lee until they determined he was not going to be sequestered.

of the State of Idaho that the foregoing be true and correct"
(Officer's Signature)
A
. ,

Admin		
Officer(s) Reporting	F	da No
Ofc. Aaron Salvas		873
Approved Supervisor	A	Ada No
Sgt. Sara Hill		692

			RD): 10	DR# 2023-312299
1. Incident Topic		2. Subject/Victim's N	<u>lame</u>		
INFORMATION REPORT					
3. Address			4. Phone		
N 20TH ST, BOISE					
5. Date Occurred	6. Time Occured	7. Route To		8. Divisio	<u>n</u>
07/26/2023	22:24	File			PATROL
		* Has Video *			

Narrative	
INITIAL RESPONS	SE/CONTACT:

On 07/26/2023 at approximately 2243 hours, I responded code to a call of a subject shooting from his house. I arrived on scene and parked at the intersection of W Ellis Ave and N 21st St. I started running eastbound on Ellis Ave. to assist units on scene. I heard over the radio an officer advised there was a subject in the road with an AK 47 at the intersection of 19th and Resseguie St. I ran towards that area and saw officers running southbound on 19th street and yelling commands. I heard officers give verbal commands and discharge their firearms at a subject. I continued running southbound on 19th St. as they continued engaging the suspect. I was a few yards behind officers as they were shooting a the suspect. I eventually took cover behind a tree until the suspect was taken into custody.

Once the suspect was taken into custody, Officers Miles, Dozal, Britton, Shimmel and I responded to protective sweep of the residence. The front house of the residence was secured. I broke a small pane of a window to unlock and open the door. Once that part of the residence was clear, we went to the back of the residence and attempted to clear a basement. The door to the basement was locked and I attempted to kick the door down to continue doing a welfare check if possible occupants of the residence. We then moved to the back, In-law unit of the residence and cleared the upstairs loft were several firearms, spent shell casings, and ammunition were observed as we were doing our protective sweep. I broke out another pane of a window to unlock the lower garage door to continue our protective sweep. After all protective sweeps were done, I maintained standing in the entryway that led to the loft of the In-law unit. I was relieved by Officer Quintana.

CONCLUSION:

Route with Original report

"I certify (or declare) under penalty of periu	ry pursuant to the law of the State of Idaho that the foregoing	ng be true and correct"
--	---	-------------------------

(Date of Affirmation)

(Officer's Signature)

07/27/2023

Admin

			R	D: 10	DR# 2023-312299
1. Incident Topic		2. Subject/Victim's Na	<u>me</u>		
INFORMATION REPORT					
3. Address			4. Phone		
N 20TH ST, BOISE					
5. Date Occurred	6. Time Occured	7. Route To		8. Divisio	<u>on</u>
07/26/2023	22:24	File			PATROL
		* Has Video * Has PPI *			

narrative	Narrative	
-----------	-----------	--

CRISIS/SHOTS FIRED:

On July 26th, 2023, at approximately 22:45, over the department radio, I heard Officer Lee state there was a male actively shooting in the area of 20th and Resseguie St. in Boise, ID. I was very close and began driving towards that location. Upon arrival, I immediately heard approximately 3 shots being fired but it was unknown where the gunfire was coming from. I parked my patrol vehicle at 20th and Ada and got out on foot with other Officers. We moved south and set up a react team at 20th and Resseguie. We received intel that Officers had a male with a rifle at gunpoint at 19th and Washington. Over the radio, I heard the male was running, so I began running towards that location with other Officers. As I was running up to the scene, I continued to hear gunfire. I initially approached the front of an unmarked police car where other Officers were setup. As I peaked over the top to try and see where the male was, I observed what appeared to be a muzzle flash and heard a gunshot come towards me. I took cover and moved to the passenger side of the vehicle. At that time, I believed I saw someone under a car but could not tell where the male was at. I moved up to where Officer Fiddler and Sgt. Rush were standing as the third person in the stack. I heard the male was down and held with that team so we could get resources in place to safely move up and take the male into custody. Once we had resources in place, I provided lethal coverage and moved up with the team to move the male away from the gun utilizing the K9. Once the male was away from the gun, I assisted with taking him into custody. I observed several gunshot wounds all over the male's body. I felt for a pulse on his neck but did not feel one. We then removed the handcuffs, rolled him to his back, and began lifesaving measures. Other Officers and I began attempting to stop the bleeding when medics arrived and took over lifesaving measures. I had no further involvement in this incident.

This report is a summary of events. I captured this contact on my AXON on-body video camera. See my video for information.

CONCLUSION:

Route with the original report.

"I certify (or declare) under penalty of perjury pursuant to the la	aw of the State of Idaho that the foregoing be true and correct"
(Date of Affirmation)	(Officer's Signature)
07/27/2023	Cody Kenyland 945

					RD: 10	DR# 2023-312299
1. Incident Topic		2. 9	Subject/Victim's N	ame		
INFORMATION REPORT 3. Address				4. Phone		
N 20TH ST , BOISE				4. Filone		
	6. Time Occured	7. Route To	<u> </u>		8. Divis	<u>sion</u>
07/26/2023	22:24		File			PATROL
		* Has \	/ideo * Has PPI *			
Narrative						
INITIAL RESPONS	E/CONTACT:					
On 07/26/23 at app	roximately 2252 ho	urs, I was	working a unif	ormed detail	in a fully	marked patrol car. I
responded in an em	nergency fashion w	ith overhea	ad lights and s	iren on my m	narked pa	itrol car to
						earm in a <mark>n unkn</mark> own
direction inside of h	is residence. While	enroute,	l ȟeard radio tr	affic that the	re were s	shots fired by suspect
and officers. I then	arrived on scene ar	nd assisted	d with clearing	the main res	sidence of	f , and
then the guest hous						
gunshot victims. Wh						
						ed 5 spent grey rifle
cartridges (similar to						
Ultimately, no additi						
house. The entire p			determined to			
security of this crime	e scene unui i was	relieved b	y Officer 5. Ma	irtinez at app	Jioximale	ly 0700 flours off
07/27/23.						
Lalaa raliayad Offia	or Vaccalla from his	o dutico of	maintaining th	o orimo ocor		ed took over these
I also relieved Office						
duties until I was rel	lieved at approxima	atery 0700	nours by Office	er 5. Martine	ez (see cr	ime scene log for
further).						
NAV. Avene le e divivienne		-4 - alla:la	1	- 4		: 4la a
My Axon body-worn	i camera was activa	ated while	i entered and	cleared the e	entirety of	tne
property.						
CONOLUGION.						
CONCLUSION:						
Route with Original.						
"I certify (or declare) under	r penalty of periury pursua	ant to the law	of the State of Idaho	that the foregoi	ng be true an	nd correct"
, , , , , , , , , , , , , , , , , , , ,	, , , , , , , , , , , , , , , , , , , ,				J	
(Date of Affirmation)				(Offic	er's Signatu	re)
07/27/2023				١ ~		
				}(JAPAN	n Duyll_

		o a p p i o i i o p o i i			
			RD:	: 10	DR# 2023-312299
1. Incident Topic		2. Subject/Victim's Name	<u> </u>		
INFORMATION REPORT					
3. Address			4. Phone		
N 20TH ST, BOISE					
	6. Time Occured	7. Route To		8. Divis	
07/26/2023	22:24	File		L	PATROL
		* Has Video * Has PPI *			
Narrative					
On the listed date a	nd time I was worki	ng as a patrol officer for the	Boise Police	Depa	artment when I
overheard officers of	on the radio state tha	at someone was shooting o	off rounds refe	erence	this call. I
responded to the lo	cation code 3 (lights	and sirens activated) from	า an extended	l dista	nce. While I was
•	` •	shots were fired. By the time			
		d I was advised that Ofc. R			
•					
•	•	e his escort officer for the C	•		_
Pollard for the rema	inder of the CITF p	rocess. Once my duties as	an escort offi	cer we	ere fulfilled, I
responded back to t	the scene of the inc	ident and took over the crin	ne log until I v	was re	lieved by Ofc. G.

I had no further involvement in this case.

Route with original.

"I certify (or declare) under penalty of perjury pursuant to the law of the State of Idaho that the foregoing be true and correct"

(Date of Affirmation) (Officer's Signature)

07/27/2023

Miller.

Admin Officer(s) Reporting Ada No
Ofc. Brady Strodtbeck 997

Approved Supervisor Ada No Sgt. Sara Hill 692

Ada No.

				RD:	10	DR# 2023-312299
1. Incident Topic		2. Subj	ect/Victim's Name			
INFORMATION REPORT 3. Address			4. P	<u>hone</u>		
N 20TH ST , BOISE 5. Date Occurred	6. Time Occured	7. Route To		8.	Divisi	ion
07/26/2023	22:24		File			SRO
		* Has Vide	o * Has PPI *			
Narrative						
On July 26th, 2023 O	fficers responded to	the area of 20t	:h / Resseguie in th	e city of Bois	e reg	arding a man in crisis
possibly shooting rou	•		•	-	_	
had just been involve	ed in a shooting with	n the suspect at	19 th / Washington.			
When I arrived on sco	ono my fiold trainin	g officer Poole a	nd I made our way	by foot to 10	oth /\A	Ashington Officer
Poole began medical	- · · · · · · · · · · · · · · · · · · ·	=	=	=		=
-						an enter or exit 19 th /
Washington. I next be		=			-	
I next did an area che	ock to the vehicles n	oarby for dama	gos While conduct	ing an aroa c	hock	I found a 2020 White
Nissan Altima			side of the vehicle.	_		
White Ford F150 (llet holes on the		in mone or a	iat ve	sincic was a 2015
	•					
Officer Poole and I no						
	•		ntered the house. (and	
and ensured no one v Poole and I cleared th					r Elot	. Officer
holes at			o knock on the resid			
Officer Floto noticed		_				
registered owner was			o was able to find a			
with my worl			not live at the resid	•		
CRV and hung up. Du	e to the exigent circ					
residence and we ent	tered. We cleared t	he house and no	one was home at	the residenc	e. Off	ficer Poole noticed at
was hit a	s well. The home ov	vner was) and he	state	d he was a witness. I
advised detectives w	ill talk to him and ge	et his statement	. We entered the re	esidence and	l ensu	ured no one was
injured.						
Officers were inform	ed that the home o	wner of	called in and	stated his h	ouse	was shot. The
residence owner con	firmed no one was	injured and we i	made our way to th	e residence	to se	e the damage. It was
confirmed	was shot.					
Officers Poole, Office	er Floto and I made	our wav to the s	uspects home addr	ess. We did	not lo	ocate any more
houses damaged on t		•				,
We came across a Jee			ad bullet holes on 1	19 th St iust No	orth (of Washington
All the information I	•				\	
An the information (conected was passe	u to the CITE DE	tectives on scene.			
Admin						

 Admin
 Ada No.

 Ofc. Damien Perez
 1080

 Approved Supervisor
 Ada No.

 Sgt. Sara Hill
 692

		• •	•	RD:	10	DR# 2023-312299
1. Incident Topic INFORMATION REPOR	rt	2. Subject/\	<u>Victim's Name</u>			
3. Address N 20TH ST , BOISE			4. Pho	one		
5. Date Occurred	6. Time Occured	7. Route To		8	B. Divis	<u>sion</u>
07/26/2023	22:24		File			SRO
		* Has Video * F	las PPI *			
"I certify (or declare) und	er penalty of perjury pure	suant to the law of the Sta	te of Idaho that the fo	oregoing be t	true an	nd correct"
(Date of Affirmation)				(Officer's Si		
07/27/2023				Dax		

Admin
Officer(s) Reporting
Ofc. Damien Perez Ada No. 1080 Approved Supervisor

Sgt. Sara Hill Ada No

		Suppleme	illai Ropoit			
				F	RD: 10	DR# 2023-312299
1. Incident Topic INFORMATION REPORT	Γ	2. Subj	ect/Victim's Name	2		
3. Address				4. Phone		
N 20TH ST, BOISE						
5. Date Occurred	6. Time Occured	7. Route To			8. Divisi	<u>ion</u>
07/26/2023	22:24		File			BIKE UNIT
		* Has Vide	o * Has PPI *			
Narrative						
On 7/26/25 at appi	roximately 2244 h	nours I respon	ded code three	ee (lights a	and sire	ns) with my FTO
Officer Barber to a	_	•		, •		,
omicor Barbor to t	r roport or gain or		u ut 10til 0ti t	and maon	9.0	
Hannan annitral Langui	المامين المامين المامين	atual valatala a	4 4 04la anal Da			ad ta 40th and
Upon arrival I parl	-			_		-
Washington on fo	ot. I took a positi	ion behind a p	atrol vehicle v	with a balli	istic shi	eld and held point
until the react teal	m made contact v	with the suspe	ct. After conf	tact was m	ade I m	oved on foot up to
the suspect and b		•				-
while EMS provide					о. а. р.	
Willie Livio providi	su OFR and Othe	i illeulcai ileet	15.			
_	stand with the si	uspect and we	apon found a	at the scen	e in the	inner perimeter by
Sgt. Urian.						
I was relieved of t	hat accionment c	ance the crime	econo invoct	tiaatore ar	rived an	d was tasked with
				_		
U .		mmediate area	i to the comm	nand post	location	in the Albertsons
parking lot on Sta	te St.					
Route with origina	al report.					
III4!\$- (- 04-441-1-1-1	4.41	. h = 4	
"I certify (or declare) unde	r penaity of perjury purs	suant to the law of th	e State of Idano tha	ιτ της toregoing	, be true and	a correct

(Officer's Signature)

Admin
Officer(s) Reporting
Ofc. Eric Floyd
Approved Supervisor
Ada No.
Ada No.
Ada No.
Ada No.

(Date of Affirmation)

07/27/2023

				RD:	10	DR# 2023-312299
1. Incident Topic		2. Subjec	t/Victim's Name			
INFORMATION REPORT 3. Address				4. Phone		
N 20TH ST , BOISE				<u></u>		
5. Date Occurred	6. Time Occured	7. Route To		8.	Divis	
07/26/2023	22:24	 Has Audio * Has \	File	T *		PATROL
		rias Audio · rias	video · Has PP.			
Narrative						
On 07-26-2023 at a						
	heard via police ra					
						d I heard that shots
were med by ponce	. Once i arrived or	i scene, onicers	s were cream	ig a pian to ap	proa	ch the male subject.
Once the react tear	ns secured the mal	e suspect Lob	served anoth	er male subiec	t lav	ing in the front yard
						ed the male subject
who was identified I				, ,,		,
	ne is an UBER drive					•
-						nale subject walking
in the street with a qindicated that he be		nat he then hea				
	was scared and ju					e point, an officer
yelled at him to stay						or if he needed
medical attention ar					,	
		-				
At this time, I was re						nse to Officer C.
Burch and advised						
was free to leave. A			i was cnose	n to be an esc	ort o	iticer. I then
conducted escort of	ilicei dulles foi Syl	. Pielizak.				
This concluded my	involvement with th	nis incident.				
,						
Route with Original	Report					
"I certify (or declare) under	r penalty of perjury pursu	ant to the law of the \$	State of Idaho tha	t the foregoing be tr	ue and	d correct"
(Date of Affirmation)				(Officer's Sig	gnatur	9)
07/27/2023				J. Leay		
				T Diay		
				V		

Admin
Officer(s) Reporting
Ofc. Jon Gray
Approved Supervisor
Sgt. Sara Hill

Ada No. 967 Ada No 692

Approved Date **07/27/2023 17:31**

				RD: 10	DR# 2023-312299
1. Incident Topic		2. Subject/\	/ictim's Name		
INFORMATION REPOR	T				
3. Address			4. Phone		
N 20TH ST, BOISE					
5. Date Occurred	6. Time Occured	7. Route To		8. Divi	<u>sion</u>
07/26/2023	22:24		File		PATROL
		* Has Video * H	las PPI *	_	

Narrative

On 07/26/2023, at approximately 2225 hours I responded to a subject at the door call at in the City of Boise.

The calling party was reported as Macy Junker. Macy had reported the following call notes to Ada County Dispatch.

"There's people outside my house and they're trying to get in and kill me"

"idk if you guys should come idk how powerful they are"

"advised he cannot see them but he can feel them hitting him and they're talking to him"

"unknown how many people are 23"

"the radiation is melting my brain"

I asked dispatch if this was a possible 10-96 (crisis) issue. Which the dispatcher confirmed she believed it was or possibly drug induced. The call notes further stated that he had weapons inside of his residence, more specifically an "assault rifle". Macy wouldn't tell dispatch where it was other than "right in front of me." Macy had also advised dispatch that he was home alone. Based on the call notes, and my concerns that this was possibly a crisis type call I decided to make telephone contact with Macy due to the firearm being present. I stopped in the parking lot/strip mall of Albertsons located at 1650 W State Street. I advised the other officers on this call to meet me at the location. I was sitting next to Officer Howarth while I spoke with Macy on the phone. I called Macy and introduced myself as an Officer with the Boise Police Department. I asked him to explain to me what was going on this evening. Macy began explaining that he was "really" drunk and bought some heroin. Macy explained that some "guys" were at his residence and wanted him to kill himself. After that statement Macy began speaking about how he was trying to get the people involved to stop using the "laser" and he was going to finish a "bottle". I asked Macy if he knew the guys that were at his residence which he stated he didn't. Macy further explained that he got drunk one night and "got into some trouble with them". I asked Macy if he was home alone, he didn't respond to that question so I asked him if he had any roommates which he responded that he didn't. I asked Macy what he was looking for the police to do this evening. He responded with "don't approach them" I believed he was referring to the unknown people that were allegedly trying to get into his home. Macy stated that he didn't know who these people were or what they were capable of. Based on Macy's previous statements of killing himself I asked him if he was feeling like hurting himself which he responded to "yeah I will". After Macy made that statement he mumbled something to the effect of

 Admin
 Ada No.

 Officer(s) Reporting
 Ada No.

 Ofc. Jake Lee
 1025

 Approved Supervisor
 Ada No.

 Sgt. Sara Hill
 692

Approved Date **07/27/2023 17:34**

			R	D: 10	DR# 2023-312299
1. Incident Topic		2. Subject/Victim's Na	<u>me</u>		
INFORMATION REPORT					
3. Address			4. Phone		
N 20TH ST, BOISE					
5. Date Occurred	6. Time Occured	7. Route To		8. Divisio	<u>on</u>
07/26/2023	22:24	File			PATROL
		* Has Video * Has PPI *			

"finishing this bottle". After he said that, I attempted to clarify with him that he was feeling suicidal. I received no response from him, and asked him if he could hear me alright. I received no response to that either, I called out his name and received no response. Shortly after this I heard approximately 6 gunshots while still on the phone. I could also hear the shots outside as my window was down. I advised over the radio that the subject had been shooting and asked for other police units code 3.

Myself, Officer Howarth and Officer Rodgers responded to the area of State/21st as I wasn't sure exactly where the shots were coming from. I set up to the South of the listed residence as I had no further stimulus at that time. A short time later, other officers advised they had contacted a male with a firearm near the area of 19th/Resseguie. Officers had advised they were trying to take the male into custody. I started responding to assist those officers with taking this subject into custody, when I started running to the area I heard gun shots coming from the South of my location. When the shooting began, I couldn't see the position of the suspect but could see Officers approximately eighty yards to the South of me, I saw multiple muzzle flashes from Officers but still couldn't see the location of the suspect. I advised over the radio that we had shots fired and to stage medical. I heard various Officers giving commands to "drop the gun". During a lull in the gunfight I moved to where Officer Rodgers was at and noticed a subject laying in the intersection with what appeared to be a firearm near his body. I saw an unknown person laying behind a white vehicle directly in the line of fire of Officers. When this person stood up, I gave them commands to run and get out of the line of fire. Ultimately the decision was made to move up utilizing a patrol car as cover and deploy a K9 to remove the subject from the firearm. After the subject was moved away from the firearm I took him into custody by placing him into handcuffs. While I was finishing handcuffing the subject other officers advised they couldn't feel a pulse and to take the handcuffs off to render aid, which I did. Multiple Officers performed various life saving measures until the arrival of Boise Fire and Ada County Paramedics. Once they arrived, medical treatment was turned over to them. I noted the firearm was not being watched by anybody at that time, I decided to stand near the firearm to make sure it was not moved. The firearm was black in color AK-47 style rifle. I stood by with the rifle until I was relieved by Officer Howarth. After Officer Howarth took over security of the rifle, I was advised to get out of the scene to speak with Sgt. Miller in determining my involvement in this incident. I ultimately was not sequestered to as a witness.

It should also be noted that my body worn camera was active during my phone call with Macy and while I was on scene. See OBV for further details.

I had no further involvement in this case.

Admin	
Officer(s) Reporting	Ada No.
Ofc. Jake Lee	1025
Approved Supervisor	Ada No
Sgt. Sara Hill	692

			•	RD:	10	DR# 2023-312299
1. Incident Topic		2. Subjec	ct/Victim's Name			
INFORMATION REPORT						
3. Address			4.	<u>Phone</u>		
N 20TH ST, BOISE						
5. Date Occurred	6. Time Occured	7. Route To		8	3. Divis	sion .
07/26/2023	22:24		File			PATROL
		* Has Video	* Has PPI *			
Route with original.						
"I certify (or declare) under	penalty of perjury pursua	nt to the law of the	State of Idaho that th	ne foregoing be	true an	d correct"
(Date of Affirmation)				(Officer's S	ignatuı	re)
07/27/2023						

Admin
Officer(s) Reporting Ada No.
Ofc. Jake Lee 1025
Approved Supervisor Ada No

Approved Supervisor Ada No Sgt. Sara Hill 692

RD: 10

DR# 2023-312299

							2023-312233
1. Incident Topic			2. Subject/Vio	tim's Name			
INFORMATION REPORT							
3. Address					4. Phone		
N 20TH ST, BOISE							
5. Date Occurred	6. Time Occured	7. Route	<u>: To</u>			8. Division	on_
07/26/2023	22:24			File			PATROL
		* Ha	s Video * Ha	s PPI *			
Narrative							

INITIAL RESPONSE/CONTACT/INVESTIGATION:

On July 26th, 2023 at approximately 2225 hrs my FTO, (Ofcr. Machain) and I, responded to the area of 20th / Resseguie in the city of Boise regarding a man in crisis, possibly shooting rounds out in public. While driving to the area we were updated by Officers on scene that they had just been involved in a shooting with the suspect at 19th / Washington.

Upon arriving to 19th / Washington I observed a white male lying an easterly direction on his back not moving. I could see an unknown black rifle lying on top of the subjects person the muzzle was oriented in the directions of officers. There were several BPD Officers already on scene and a tactical plan to take him into custody. Myself and several other BPD Officers approached the down suspect later identified as Macey Juker. I was assigned to be part on the handcuffing team I assisted placing Macey into handcuffs.

Admin		
Officer(s) Reporting	Ada No.	
Ofc. Jayden Marshall	1079	
Barton		
Approved Supervisor	Ada No	Approved Date
Sgt. Sara Hill	692	07/27/2023 17:35

				RD	: 10	DR# 2023-312299
1. Incident Topic		2. Subj	ect/Victim's Name			
INFORMATION REPORT						
3. Address			<u> </u>	I. Phone		
N 20TH ST , BOISE	k =:				b 5: :-:	
5. Date Occurred 07/26/2023	6. Time Occured 22:24	7. Route To	File		8. Divisi	on PATROL
0112012023	22.27	* Has Video	o * Has PPI *			TAINOL
		1100 1100				
I spoke with heard some noise a his house he saw a notice any damage	injured innocents of and believed it was man laying on the	or evidence. s possible firew e ground. No o	orks, sta	ited when he	peake s not in	jured and did not
said they were not	injured and did no	t notice any da	mage to the re	sidence.		
I then started	d the Crime Scene	Log of the crit	ical incident.			
CONCLUSION:						
Route with original.						
"I certify (or declare) unde	r penalty of perjury purs	uant to the law of the	e State of Idaho that	the foregoing be	true and	correct"
(Date of Affirmation)				(Officer's	Signature)
07/27/2023				1		

Officer(s) Reporting Ada No.
Ofc. Jayden Marshall 1079
Barton

Approved Supervisor

Sgt. Sara Hill

Ada No **692** Approved Date **07/27/2023 17:35**

			R	D: 10	DR# 2023-312299
1. Incident Topic		2. Subject/Victim's Na	<u>me</u>		
INFORMATION REPORT					
3. Address			4. Phone		
N 20TH ST, BOISE					
5. Date Occurred	6. Time Occured	7. Route To		8. Divisio	<u>on</u>
07/26/2023	22:24	File			PATROL
		* Has Video * Has PPI *			

Narrative	

INITIAL RESPONSE/CONTACT:

On the above date, Officer Floyd (trainee) and I responded to a crisis call after officers called out that there were shots fired.

Upon arrival, Officer Floyd and I responded to the scene. Officer Pollard, Officer Sousa, and Officer Lee were still holding the suspect, who was now unresponsive on the ground, at gunpoint. We stood by as a team moved forward.

After ensuring that Officer Pollard and Officer Sousa had escort officers, Officer Floyd and I returned to the suspect with a BPD Trauma kit and provided medical aid. Officer Floyd and I, along with several other officers, continued assisting with medical aid as multiple firefighters and paramedics worked on the suspect. I cut off the suspect's shorts to check for any wounds. I also applied a tourniquet to the suspect's left upper leg and put gauze and pressure on a gunshot wounds to his stomach and left hip. After a few minutes, medics advised that the suspect was deceased. We stopped providing care at that time. I covered the suspect's genitals with his shorts and left him on the ground.

Officer Floyd and I then stood by with the suspect's body and firearm. Each was still on the ground just east of the intersection of 19th and Washington. I also marked several shell casings with white pieces of notebook paper so that they would not be kicked/stepped on. At one point, I was asked to cover the suspect's body because news cameras were arriving on scene. I removed two cones from vehicle 015 and draped a white sheet, left by medics, over the cones to block the view.

Eventually detectives, the crime lab, and night shift officers relieved Officer Floyd and I of our duties. We then assisted in shuttling vehicles to the command post at Albertson's before returning to the station.

CONCLUSION:

Route with original report.	
"I certify (or declare) under penalty of perjury pursuant to the la	w of the State of Idaho that the foregoing be true and correct"
(Date of Affirmation)	(Officer's Signature)
07/27/2023	MBd

		опристоп	tai itopoit		
				RD: 10	DR# 2023-312299
1. Incident Topic		2. Subjec	t/Victim's Name		
INFORMATION REPORT	<u>'</u>		1		
3. Address			<u>4. P</u>	<u>hone</u>	
N 20TH ST , BOISE	6 Time Occured	7 Doube To		lo D:-	dalam
5. Date Occurred 07/26/2023	6. Time Occured 22:24	7. Route To	File	<u>8. Di</u>	<u>vision</u> PATROL
0772072023	22.24		FIIE		PAIROL
Narrative					
INITIAL RESPONS	E/CONTACT:				
On July 26, 2023 at	t approximately 230	5 hours AEC (2illiam contacte	d me and info	med me I would be
an escort officer for					
until we were releas	<u>sed from the scene.</u>	. Once released	from the scene	<u>e I e</u> scorted Of	c. Fiddler to
					
I stood by with Ofc.	Fiddler until he was	s released from		At this ti	me I escorted him to
the Boise Police De		o roioacoa iroir		. 7 tt tillo ti	
the boise i olice be	partinent.				
T		e e			
This ended my invo	ivement in this inve	estigation.			
CONCLUSION:					
Route with Original	Report				
rtodto with Original	ποροπ				
"I certify (or declare) unde	r penalty of perjury pursua	ant to the law of the S	State of Idaho that the	toregoing be true	and correct"
(Date of Affirmation)				(Officer's Signat	ture)
07/27/2023					_

Approved Supervisor

Sgt. Sara Hill

		- appromental report	_	_		
			RD	: 10	DR# 2023-312299	
1. Incident Topic		2. Subject/Victim's Name				
INFORMATION REPORT	•					
3. Address		4.	Phone Phone			
N 20TH ST, BOISE						
5. Date Occurred	6. Time Occured	7. Route To		8. Divi		
07/26/2023	22:24	File			PATROL	
		* Has Video * Has PPI *				
Narrative						
On the listed date	and time. I respon	ded to a report of crisis be	cause I hea	ard th	e call had	
escalated to SHO	•	• • • • • • • • • • • • • • • • • • •				
escalated to SHO	ISTINLD OVER THE	radio.				
			=			
		Officers in clearing the resident			in Boise to	
verify that there w	ere no injured sub	jects within the property. D	uring the s	earc	n of the residence,	
the lower baseme	nt door could not b	be opened and I assisted in	breaching	the o	door to gain entry.	
		ded multiple firearms and s				
		ge. No injured persons we	•		•	
the upper living at	ea above the gara	ge. No injured persons we	ie iouiiu ui	aring	tile Searcii.	
While helding the	orimo coono Lwae	s advised that I was to perfo	orm the du	tios o	A ESCOPT	
		•				
OFFICER for Ofc.	_	with Howarth for the remain		Snitt	and drove nim to	
		ef duties. Upon completion			ı	
transported Ofc. F	Towarth to the Poli	ice Station where he was pi	cked up by	/ his	wife and taken	
home.		-	_			
This concluded m	v involvement in th	his incident.				
	,					
Route with original report.						
"I certify (or declare) unde	r penalty of perjury pursua	ant to the law of the State of Idaho that the	he foregoing be	true ar	nd correct"	
(Date of Affirmation)			(Officer's	Signatu	re)	
07/27/2023			0-1	20		
			Chyl	V		

692

			•	RD: 1	0 DR# 2023 -	312299	
1. Incident Topic		2. Subjec	ct/Victim's Name				
INFORMATION REPORT							
3. Address			4.	<u>Phone</u>			
N 20TH ST, BOISE	T						
5. Date Occurred 07/26/2023	6. Time Occured 22:24	7. Route To	Eile	<u>8. [</u>	<u>Division</u> PATROL		
0772672023	22:24	* Has Video	File * Has PPT *		PAIRUL	_	
		1145 11465					
Narrative							
On the above date My	Training Officer (FTO) (C. Burch and I arri	ved on scene of a	crisis call that ha	ad reported shot	s fired,	
located at 19th St and V	V Washington St. I assis	sted officers on so	ene with security	and the take do	wn of the unres	oonsive	
suspect. Once the scen							
•		•		•			
	Washington St, a computer store that looked to be unoccupied and had no one answer several nocks at the front door. I						
then checked the residence of and the homeowner came to the door, inviting us inside and notified							
me that no one was inj	ured inside, despite the	e multiple rounds	the house receive	ed.			
I then was assigned the	task of watching a wit	ness by the name			I walked	back to the	
_	_						
intersection of 19 th and	•	•	rith a written witn	ess statement tr	hat he filled out.	i waited	
with until detective	ves took his written an	d verbal stateme	nt.				
I then was assigned per	imeter security at the i	intersection on 19	9 th and Resseguie	st where I rema	ined until Lacco	mnanied	
	· ·		_			•	
the deputy Coroner wit		•	eased suspect. IVI	y FTO and I were	e relieved and 04	ioo nours	
by Ofc. Sandoval. We th	nen returned to station	l.					
Conclusion:							
Route with original rep	ort.						
"I certify (or declare) under penalty of perjury pursuant to the law of the State of Idaho that the foregoing be true and correct"							
(Date of Affirmation)				(Officer's Sigr	nature)		
07/27/2023				111	=:		
				Valentian	2		
				Mary Comment			

	Вс	oise Police Departme Supplemental Report	ent.	
			RD: 10	DR# 2023-312299
1. Incident Topic		2. Subject/Victim's Nam	<u>ie</u>	
INFORMATION REPORT	Г		7	
3. Address			4. Phone	
N 20TH ST, BOISE		_		
5. Date Occurred	6. Time Occured	7. Route To	<u>8. Div</u>	<u>vision</u>
07/26/2023	22:24	File		PATROL
		* Has Video * Has PPI *		
Narrative				
On 07/26/2023 at a	about 2248 hours, (Officer Perez and I respo	nded to assist Of	ficers with a subject
actively shooting	in the area of	. We drove code	3 to the area wit	h lights and siren
activated. I heard	over the radio that	Officers had located the	suspect and he	was armed with an
		o that the suspect was in	-	
		ed over the radio and cou		
		ved on scene just as Offic		
nackarolina Offic	er Perez and Larriv	vea on scene ilist as Offi	cers were detaini	na the suspect in

handcuffs. I immediately began attempting to provide medical treatment to the suspect. The suspect had no pulse so I told other Officers to remove the handcuffs so we could begin CPR. Once the handcuffs were removed, I began preparing an air mask for breaths while another Officer began chest compressions. I noticed that the suspect had numerous gun shot wounds to his chest and abdomen. Blood was streaming from these wounds and we transitioned to trying to stop the bleeding. After Officers applied multiple chest seals, a tourniquet, and other bandages, Boise Fire and Ada County Paramedics arrived on scene and took over medical care. I assisted with providing lighting for Paramedics and Fire while they continued trying to save the suspect's life. Ultimately and after extensive efforts, the suspect was pronounced deceased by Paramedics at 2311 hours.

I was then tasked with canvassing for surveillance cameras and hullet strike damage

. The then the terms of the control
I noted bullet strikes to the following vehicles: A white Nissan Altima ID/ parked just East of 19th St/Washington. A white Ford F150 ID/ parked just East of the Nissan. A white Jeep Cherokee ID/ parked just North of Washington on 19th St.
I noted bullet strikes to the following residences:
no one answered multiple phone calls. I picked the lock and we cleared the residence to ensure no one was injured inside. Multiple bullet strikes on residence.
- Contacted the resident and he was okay. Resident had seen part of the incident and his info was passed along to Detectives.
- contacted the residents and they were okay. Residence had multiple bullet
strikes.
- contacted the residents and they were okay. Residence had at least one
bullet strike.
- contacted the residents and they were okay. Residence had at least one bullet strike.
I noted surveillance cameras at the second surveill

. I contacted the residents there and their

Admin	
Officer(s) Reporting	Ada No.
Ofc. Nick Poole	987
Approved Supervisor	Ada No
Sgt. Sara Hill	692

I noted surveillance cameras at

cameras did not capture any of the incident.

					RD: 10	DR# 2023-312299
1. Incident Topic			2. Subject/Victim's Name	2		
INFORMATION REPOR	₹T					
3. Address				4. Phone		
N 20TH ST, BOISE						
5. Date Occurred	6. Time Occured	7. Route	<u>To</u>		8. Divis	sion .
07/26/2023	22:24		File			PATROL
	•	* Ha	s Video * Has PPI *			
cameras did not			t. o the command pos	st and the	en the sta	ation from the
numerous involve	ed and escort Of	ficers.	•			
I had no further in	nvolvement in the	e case.				
CONCLUSION:						
Route with Narrati	ve.					
"I certify (or declare) und	ler penalty of perjury pur	suant to the l	aw of the State of Idaho tha	at the foregoi	ng be true an	d correct"
(Date of Affirmation)				(Offic	er's Signatu	re)

07/27/2023

		Supplemer	ntal Report			
				RD:	10	DR# 2023-312299
1. Incident Topic INFORMATION REPORT	Г	2. Subje	ct/Victim's Name			
3. Address N 20TH ST , BOISE			<u>4. F</u>	<u>Phone</u>		
	6. Time Occured 22:24	7. Route To	File	8.	Divisi	on SRO
Narrative SUPPLEMENTAL I	DEDODT:					
<u> </u>	KLI OKI.					
ORIGIN:						
-	proximately 2305 ho hin Ada County.	ours, I was dis	patched to the s	scene of a c	ritical	incident at
INVESTIGATION:						
involved in the critic	O Officer Gifford wa cal incident. I was the for shell casings an	en assigned to	help Officer Po	oole and Off		
the door at the hous the lock of the back home. We discover exterior wall. One b	ee bullet holes on the se and we were una door and we made red on the second flo bullet looked like it ca al bullet. Another loo e room.	able to get a ho entry into the oor in the far e ame to rest in	old of anyone who we want of anyone where the contract of the	enduct a well the bullets at the west	fare of had e end o	check. No one was entered through the of the room but I
We observed a wind	dow on the south si	de of	to be brok	ken.		
	let entry point to the or wall and then bro			e front of the		The bullet entered se.
We observed what of the house.	appeared to be a bu	ullet hole in the	e front of	I couldn't	find a	a hole of the interior
driver's side tire was	nole in the side front is flat and also appe e interior side wall of	ared to have b	•		e wa	. The rear s a divot taken out
I helped shuttle Boi	se Police vehicles to	o a staging are	ea set up at the	Albertsons o	on 17	th and State St.
CONCLUSION:						
Route with m	nain report					
	· · · - - - · · ·					

Admin
Officer(s) Reporting Ada No.
Ofc. Rob Floto 1076
Approved Supervisor Ada No
Sgt. Sara Hill 692

			RD	: 10	DR# 2023-312299
1. Incident Topic		2. Subject/Victim's Name	<u>e</u>		
INFORMATION REPORT					
3. Address			4. Phone		
N 20TH ST, BOISE					
5. Date Occurred	6. Time Occured	7. Route To	_	8. Divisi	<u>on</u>
07/26/2023	22:24	File			SRO
"I certify (or declare) under penalty of perjury pursuant to the law of the State of Idaho that the foregoing be true and correct"					
(Date of Affirmation)			(Officer's	Signature	9)
07/27/2023			What	Elol	

 Admin
 Ada No.

 Officer(s) Reporting
 Ada No.

 Ofc. Rob Floto
 1076

 Approved Supervisor
 Ada No.

Approved Supervisor Ada Sgt. Sara Hill 69

				RD:	: 10	DR# 2023-312299
1. Incident Topic			2. Subject/Victim's Name	<u> </u>		
INFORMATION REPORT	•					
3. Address				4. Phone		
N 20TH ST, BOISE						
5. Date Occurred	6. Time Occured	7. Route	<u>: To</u>		8. Divisio	<u>on</u>
07/26/2023	22:24		File			PATROL

narrative	Ν	arrative
-----------	---	----------

INITIAL RESPONSE/CONTACT:

While conducting a supervisory briefing with Sgt. Miller, Sgt. Linn, and Sgt. McCarthy at BPD Headquarters building I heard a Code 3 assistance request from an officer assigned to a crisis call near Ressigue and 20th Street in Boise. I responded from the station to that area. While responding I heard additional officers provide updates that included they heard suspect gunfire in the area, coordinated incoming units, and ultimately located the suspect holding and firing a rifle at them which led to an officer involved shooting. Upon hearing this radio traffic it was clear to me this was a serious incident that would require significant resources. The following is a summary of the supervisory actions I took while responding and assigned to this incident:

- 1. Notified the Patrol Captain of the situation and requested Command/CITF notifications be initiated.
- 2. Arrived on scene and assessed the situation.
- 3. Confirmed life saving measures were being conducted for the suspect.
- 4. Contacted AWC Rush and gathered basic information regarding all involved and witness officers confirming no officers were wounded.
- 5. Assigned Sgt. Miller to address involved officer safety debriefing requirements.
- 6. Assigned Sqt. Urian to address crime scene containment requirements.
- 7. Assigned Sgt. Linn to Deputy IC duties at the command post located at 19th/Ressigue and I assumed IC duties from him (that CP was later moved to 17th/State Albertsons parking lot).
- 8. Invoked a mutual aid request to support BPD field operations due to the anticipated and prolonged extensive resources required to handle this incident.
- 9. Assigned Lt. Ransom to respond to for involved/witness officers.
- 10. Coordinated resources from the command post until approximately 0330 hrs when Sgt. Urian assumed control of the remaining personnel on that scene.

CONCLUSION:

Route with original report.	
"I certify (or declare) under penalty of perjury pursuant to the law of the	ne State of Idaho that the foregoing be true and correct"
(Date of Affirmation)	(Officer's Signature)
07/27/2023	A.A.

			R	D: 10	DR# 2023-312299
1. Incident Topic		2. Subject/Victim's Na	<u>me</u>		
INFORMATION REPORT					
3. Address			4. Phone		
N 20TH ST, BOISE					
5. Date Occurred	6. Time Occured	7. Route To		8. Divisio	<u>on</u>
07/26/2023	22:24	File			PATROL
		* Has Video * Has PPI *			

Narrative			

INITIAL RESPONSE/CONTACT:

On July 26, 2023 hours, at approximately 2249 hours, I responded to the area of State Street and 19th Street, Boise, Ada County, Idaho in reference assisting officers with a shooting that just occurred. I was assigned a perimeter position blocking north bound traffic on 19th Street at State Street. At 2325 hours, I was instructed by Sgt. Linn to start a crime scene log for the outer perimeter. I stopped the crime scene log for outer perimeter at 0622 hours. Officers were still keeping a crime scene log on in the inner perimeter of the crime scene.

At approximately 0738, Officer Roth arrived and took over my position and I cleared the scene.

CONCLUSION:

Route with original report

"I certify (or declare) under penalty of perjury pursuant to the law of the State of Idaho that the foregoing be true and correct"					
(Date of Affirmation)	(Officer's Signature)				
07/27/2023	Jell De emando				

						RD: 10	DR# 2023-312299
1. Incident Topic		2	2. Subject/\	Victim's Name	<u>e</u>		
INFORMATION REPORT	•						
3. Address		<u>. </u>			4. Phone		
N 20TH ST, BOISE							
5. Date Occurred	6. Time Occured	7. Route	<u>To</u>			8. Divisi	<u>on</u>
07/26/2023	22:24			File			PATROL
		* Has	s Video * F	las PPI *			

Narrative DR 23-312299

INITIAL RESPONSE:

On the listed date and time Cpl. Viens and I were operating as a two officer patrol unit. We were in full police uniform and driving a marked Boise Police Department patrol vehicle.

We were in the station completing administrative duties when we heard an officer call for assistance.

I had not read the call ahead of time so I did not have prior knowledge as to the nature of the call for service.

I heard Officer J. Lee ask for assist units because the subject of his call was actively firing rounds. Cpl. Viens and I cleared the station and drove code 3 (Emergency Lights) to the scene. While enrout I heard Officer R. Pollard broadcast that a male had walked up to them with an AK-47. I noted many patrol units responding code 3. Through the radio traffic it sounded like a foot pursuit was initiated then moments later I head an officer (followed by multiple other officers) announce shots fired. Additionally I heard multiple rounds being fired over the radio during transmissions.

Responding units were instructed to approach from the north. Cpl. Viens and I arrived within a few minutes. I am not sure if the time noted in the call showing us on scene is accurate. I did not push the on scene button. We stopped our vehicle and deployed on foot from 18th St. and Resseguie St.

OFFICER ACTIONS:

Admin			
Officer(s) Reporting	Ada No.		
Cpl. Sean Stace	750		
Approved Supervisor	Ada No	Approved Date	
Sgt. Sara Hill	692	07/27/2023 17:43	

RD: 10

				RD: 10	DR# 2023-312299
1. Incident Topic		2. Subjec	t/Victim's Name		
INFORMATION REPORT			la la	Dhone	
3. Address N 20TH ST , BOISE			4.	<u>Phone</u>	
	5. Time Occured	7. Route To		8. D	ivision
07/26/2023	22:24		File		PATROL
		* Has Video	* Has PPI *		
	I began by searching the arched the alley north r Identified as	he west side of 1 of Washington S	9 th St. from just n t. (to the west) ar oward the crime s	orth of Washingt nd as I walked bad	t. Linn in searching the area on St. I was working in a ck out onto 19 th St. I her and questioned her
	that Mace (or Macey) . lid not know if he was	Juker was the su	bject of the call fo	or service that ini	is information. I called tiated our response. I was scene and stood by with
health issues, or hostility	toward police. After	further discussio	n she mentioned	Mace may have	nied any drugs, mental nad paranoia issues. She admit for treatment but he
I continued to stand by v	vith and) until the d	ecided to go back home.
This concluded my actio	n related to this call fo	r service.			
CONCLUSION:					
Route with the remainde	er of the report.				
"I certify (or declare) under	penalty of perjury pursuar	nt to the law of the	State of Idaho that th	ne foregoing be true	e and correct"
(Date of Affirmation)				(Officer's Sign	ature)
07/27/2023				S7400 #7	. O

				RD: 10	DR# 2023-312299
1. Incident Topic		2. Subject/\	/ictim's Name		
INFORMATION REPOR	T				
3. Address			4. Phone		
N 20TH ST, BOISE					
5. Date Occurred	6. Time Occured	7. Route To		8. Divi	<u>sion</u>
07/26/2023	22:24		File		PATROL
		* Has Video * H	las PPI *	_	

Narrative	

INITIAL RESPONSE/CONTACT:

On 07/26/2023 at approximately 2243 hours, I was working as AFC for swing shift. I heard over the radio that shots were fired by officers on scene in the area of N 19th St and W Washington St. Boise, ID. I responded to the scene from MSP Code 3.

Upon arrival, I was assigned by Sgt. Linn who was the Incident Commander to begin determining who involved officers were and initiate the CITF Safety Debrief with the involved officers. Sgt. T. Miller and I worked together to coordinate this portion of the scene.

After the safety debrief's were completed and those officer's were sequestered and had left the scene, I documented a sketch of the basic scene in the CITF packet per the CITF policy.

Sgt. T. Miller and I proceeded to the command post and worked with Sgt. Linn and Command Staff until relieved. I also assisted in shuttling vehicles back to MSP.

I took no further action.

CONCLUSION:	
Route with Original Report.	
"I certify (or declare) under penalty of perjury pursuant to the law o	f the State of Idaho that the foregoing be true and correct"
(Date of Affirmation)	(Officer's Signature)
07/27/2023	The time

			RD:	: 10	DR# 2023-312299
1. Incident Topic		2. Subject/Victim's Name	<u> </u>		
INFORMATION REPORT					
3. Address			4. Phone		
N 20TH ST, BOISE					
5. Date Occurred	6. Time Occured	7. Route To		8. Divisio	<u>on</u>
07/26/2023	22:24	File			PATROL

Narrative

I am a dayshift supervisor, usually working the valley as 1250. At approximately 0500 hours, I received a text from Lt. Witmuss that he needed dayshift officers in ASAP due to an OIS.

I quickly dressed for work, and logged on. I was dressed in my class A uniform, driving a marked BPD police vehicle, and assigned to my regular designator 1250.

I was directed to relieve Sgt. T. Miller from Crime Scene Duties at the scene of the OIS. I responded immediately.

Officer G. Miller was the first officer available to start relieving night shift officers. We relieved Officer Strodtbeck since he came in early for swing shift on 7-26-23. At my direction, Officer G. Miller relieved Officer Strodtbeck as well as his crime scene log duties.

Lt. Wittmuss designed officers from COD to start assisting relief at the OIS crime scene as well as the Stabbing scene at Federal Way/Amity at the rock quarry.

I continued to use additional resources to relieve night shift officers. Various dayshift personnel maintained the inner and outer perimeter until the GCPD Detectives and Crime Lab were done with their duties.

I then responded to Albertsons to purchase more water, snacks, and gatorades to help relieve officers on the hot, desert Stabbing crime scene.

Officer G. Miller was with me, and took over those duties as well.

Officer G. Miller and I finished shuttling the remaining 2 police cars in the designated crime scene to the station. We parked those vehicles on the west side of the back lot just outside the cafeteria.

I spoke to several media personnel and gave brief statements as to the residential road restrictions. I directed them to PIO H. Williams for further details.

I have no OBV.

Route with the original.

"I certify (or declare) under penalty of perjury pursuant to the law of the State of Idaho that the foregoing be true and correct"

 Admin
 Ada No.

 Officer(s) Reporting
 Ada No.

 Sgt. Sara Hill
 692

 Approved Supervisor
 Ada No.
 Approved Date

 Ofc. Travis Gilliam
 936
 07/27/2023 20:21

			NL	. IU	DR# 2023-312299
1. Incident Topic		2. Subject/Victim's	Name		
INFORMATION REPORT	Ţ				
3. Address			4. Phone		
N 20TH ST, BOISE					
5. Date Occurred	6. Time Occured	7. Route To		8. Divisi	<u>on</u>
07/26/2023	22:24	File			PATROL
(Date of Affirmation)			(Officer's	Signature	9)
07/27/2023			\bigcirc \bigcirc \bigcirc	1.	

Admin
Officer(s) Reporting Ada No.
Sgt. Sara Hill 692

Approved Supervisor Ada
Ofc. Travis Gilliam 93

				RD: 10	DR# 2023-312299
1. Incident Topic		2. Subject/\	<u>/ictim's Name</u>		
INFORMATION REPORT					
3. Address			4. Phone		
N 20TH ST, BOISE					
5. Date Occurred	6. Time Occured	7. Route To		8. Divi	<u>sion</u>
07/26/2023	22:24		File		PATROL
		* Has Vide	eo *		

Narrative	

INITIAL RESPONSE/CONTACT:

On 7/26/2023 at approximately 22:48 hours I was working as a night shift sergeant assigned to the bench. I responded "code 3" lights and siren to an active shooter situation occurring near the intersection of 19th/Resseguie. Information was provided over the radio that gunshots had been exchanged between the suspect and officers. As I was nearing the location further information was provided that the suspect was currently located near the intersection of 19th/Washington, and that the suspect was unresponsive down on the ground. Officers also advised that the suspect was still in possession of the firearm, and was non-compliant with commands.

Once I arrived on scene I located several officers standing on 19th north of Washington. I observed that the suspect was lying on Washington St. to the east of 19th, and he was still in possession of what appeared to be an AK-47 rifle. I observed no movements from the suspect, but I was extremely fearful that he was remaining still to lure officers into an ambush style attack.

I then quickly formulated an arrest team that included K-9 Officer Johnson and his patrol K-9 Rico, Cpl. Veins who was armed with a 40mm less lethal ammunition launcher, an officer that was assigned as lethal cover, an officer assigned for handcuffing, and another officer assigned to operate a Taser. Part of the plan also utilized a patrol vehicle that we placed a ballistic shield over the windshield to be moved perpendicular to the suspect for cover/concealment as the arrest team moved into place. The tactical plan included Cpl. Veins deploying the 40mm less lethal ammunition launcher from the cover/concealment of the patrol vehicle to see if we received any reaction from the suspect. In concurrence with the 40mm deployment, K-9 Officer Johnson would deploy K-9 Rico on a 30 foot long-line leash to apprehend the suspect, and once the apprehension was successful K-9 Rico would remain on the bite as we dragged the suspect back to our location at the patrol vehicle.

After ensuring that all of the officers understood the plan we then moved the patrol vehicle into place as the arrest team walked along the passenger side of the patrol vehicle. I then had K-9 Officer Johnson advise when we were close enough to the suspect. Once we had reached that point I instructed Cpl. Veins to deploy the 40mm less lethal ammunition launcher, and prior to the deployment I yelled several times forty, forty, forty so the arrest team was aware that the 40mm was being deployed. Cpl. Veins was able to successfully deploy the 40mm, and it had no effect on the suspect. I could see that the suspect still had the AK-47 in his possession, and given the extreme danger of having officers approach the suspect on foot K-9 Officer Johnson deployed K-9 Rico during this time. K-9 Rico was able to apprehend the suspect on what appeared to be his leg/foot and K-9 Officer Johnson then started to drag the suspect towards the patrol vehicle. I observed that K-9 Officer Johnson was having difficulty dragging the suspect back to the patrol vehicle by himself so I then grabbed the long-line leash and assisted him with this process. I also observed that the AK-47 had been removed from the suspect's possession.

Approved Date 07/28/2023 03:17

Admin		
Officer(s) Reporting	Ad	a No.
Sgt. Tad Miller	8	340
Approved Supervisor	Ac	la No
Lt Steve Butler	7	718

				RI	D: 10	DR# 2023-312299
1. Incident Topic		2. S	Subject/Victim's Name	1		_
INFORMATION REPORT	Г					
3. Address				4. Phone		
N 20TH ST, BOISE						
5. Date Occurred	6. Time Occured	7. Route To			8. Divisi	<u>on</u>
07/26/2023	22:24		File			PATROL
		*	Has Video *			

Once the suspect was near the patrol vehicle he was quickly placed into custody. After this occurred I then directed officers to begin life-saving measures on the suspect. After the scene was secured, I was assigned by Sgt. Linn who was the Incident Commander to begin determining who the involved officers were and initiate the CITF Safety Debrief with the involved officers. AFC Gilliam and I worked together to coordinate this portion of the scene.

After the safety debrief's were completed and those officer's were sequestered and had left the scene, AFC Gilliam and I documented a sketch of the basic scene in the CITF packet per the CITF policy. AFC Gilliam and I then responded to the command post for further assignments.

I then responded back to the crime scene and relieved Sgt. Urian as the on scene supervisor, and I remained at the location until Sgt. Hill responded to the scene.

CONCLUSION:

Route with original report	
"I certify (or declare) under penalty of perjury pursuant to the la	w of the State of Idaho that the foregoing be true and correct"
(Date of Affirmation)	(Officer's Signature)
07/28/2023	Today

				RD: 10	DR# 2023-312299
1. Incident Topic INFORMATION REPOR	т	2. Subject/Vi	ctim's Name		
3. Address N 20TH ST , BOISE			4. Phone		
5. Date Occurred	6. Time Occured	7. Route To		8. Divis	
07/26/2023	22:24	* Has Video * Ha	File s PPI *		PATROL
Narrative					
•	rself along with my traine assigned to this call after	•			, Boise,
inbound connector w	n lights and sirens, we he hen we heard the subject ar gunfire over the radio.	t with the AK47 was r	_		
with a rifle on his bod closer to him, I stoppe	onding units to 19 th Stree y. I covered down on this ed pointing my rifle at hir icers addressed this subje	s subject with my rifle m. I observed a Police	e as a group of Office	ers approache	ed him. As they got
Officers Dance, Dozal, there was no movemer residence, we forced	me that we needed to constitute and Schimmel resent at this residence. Base entry to make sure no one of a shooting were present.	esponded back to ed on the fact Officen ne was injured inside	. We kn	nocked and arect discharged	nnounced our self but I his weapon inside this
detached garage that announced ourselves	at the subject resides in t appeared to have been o again and there was no r in entry. We did visually	converted into a living esponse. We attemp	g area on the second ted to force entry in	d floor of the nto the garage	garage. Officers e area of this structure
casings inside and out	ar of injured subject but I on the cement patio. I a ings downstairs on the di	lso observed an oper	rifle case with a pis	stol laying on	the case. I also observed
wife live at this addre	ording this crime scene to ss. They wanted to know on and that a detective v	if was invo		•	and stated he and his ed them that I couldn't
Myself along with Off	icer Britton guarded this	structure until relieve	ed by Officer Fratuso	co.	
Add to main report.	ū		,		
"I certify (or declare) und	er penalty of perjury pursua	nt to the law of the State	of Idaho that the foreg	joing be true an	d correct"
(Date of Affirmation)			(Of	fficer's Signatuı	re)
Admin					
Ofc. Larry Miles	Ada No. 925 Ada No Approved Date 840 07/28/2023				

RD: 10 DR# **2023-312299** 1. Incident Topic 2. Subject/Victim's Name **INFORMATION REPORT** 3. Address 4. Phone N 20TH ST, BOISE 8. Division 6. Time Occured 7. Route To 5. Date Occurred File 07/26/2023 22:24 **PATROL** * Has Video * Has PPI *

07/28/2023

Ju M-

 Admin
 Ada No.

 Officer(s) Reporting
 Ada No.

 Ofc. Larry Miles
 925

 Approved Supervisor
 Ada No.

 Sgt. Tad Miller
 840

				RD: 10	DR# 2023-312299
1. Incident Topic		2. Subject/Vio	tim's Name		
INFORMATION REPORT					
3. Address			4. Phone		
N 20TH ST, BOISE					
5. Date Occurred	6. Time Occured	7. Route To		8. Divis	<u>ion</u>
07/26/2023	22:24		File		PATROL
		* Has Video * Ha	s PPI *		

Narrative

On 7/26/2023 I responded code 3 to assist in a shot fired call in the area of arrival there were numerous officers' vehicles already on scene.

I parked my truck vehicle in the area of 18th and Ellis and approached on foot upon arrival at 19th and Washington. I observed officers conducting CPR and medical treatment on the down suspect. The suspect was located in the street near the northeast corner of the intersection. The suspects AK style weapon was approximately 10 feet from him. There was a Dodge Challenger patrol car positioned near the suspect. There were numerus bullet casings located on 19th St to the north of Washington. Also, numerus bullet casing in the intersect. On 19th St to the south of the intersection, I observed 2 bullet casings. There was a white passenger vehicle parked on the south side of Washington, east of 19th that had what appeared to be 3 bullet holes. There was a white Jeep vehicle parked on the east side of 19th St, north side of Washington that had a flat tire and possible bullet damage. A residence located on the northwest corner of the intersection appeared to have 3 bullet holes on the east most facing side.

Shortly after my arrival paramedics arrived on scene and took over life saving measures.

I coordinated with Lieutenant BUTLER, and Sergeant LINN, and started to set up a inner perimeter based around the area of 19th and Washington. While paramedics worked on the suspect, I made sure there was minimal disruption to the current scene.

I was informed paramedics were not going to transport the suspect I relayed this information onto the command post. After paramedics and fire cleared the area, I continue to secure and preserve all the evidence at the scene. A log was maintained of personal who entered and exited the inner perimeter. The scene was later turned over to the CITF task force upon their arrival. I remained on scene while they conducted their investigation and shortly after the corner remove the suspect body. I turned the inner perimeter over to Sgt T Miller.

"I certify (or declare) under penalty of perjury pursuant to the law of the State of Idaho that the foregoing be true and correct"

(Date of Affirmation) (Officer's Signature)

Approved Date

07/29/2023 14:50

 Admin
 Ada No.

 Sgt. Eric Urian
 703

 Approved Supervisor
 Ada No.

 Lt. Adam Nielsen
 860

				KD.	10	DR# 2023-312299
1. Incident Topic			2. Subject/Victim's Name			
INFORMATION REPORT						
3. Address			4.	Phone Phone		
N 20TH ST, BOISE						
5. Date Occurred	6. Time Occured	7. Route	<u>: To</u>		8. Divisio	<u>on</u>
07/26/2023	22:24		File			PATROL
		* Ha	s Video * Has PPI *			

07/28/2023

Admin
Officer(s) Reporting
Sgt. Eric Urian Ada No. **703**

Approved Supervisor

Lt. Adam Nielsen

Ada No 860

Approved Date 07/29/2023 14:50

1. Incident Topic INFORMATION REPORT 3. Address IN 20TH ST , BOISE 5. Date Occurred O7/26/2023 O7/26/2023 O7/26/2023 * Has Audio * Has Video * Has PPI *					RD: 10	DR# 2023-312299
3. Address 4. Phone N 20TH ST , BOISE 5. Date Occurred 6. Time Occured 7. Route To 8. Division 07/26/2023 22:24 File PATROL	1. Incident Topic		2. Subject/Vict	im's Name		
N 20TH ST , BOISE 5. Date Occurred 6. Time Occured 7. Route To 8. Division 07/26/2023 22:24 File PATROL	INFORMATION REPOR	RT				
5. Date Occurred 6. Time Occured 7. Route To 8. Division 07/26/2023 22:24 File PATROL	3. Address			4. Phone		
07/26/2023 22:24 File PATROL	N 20TH ST, BOISE					
	5. Date Occurred	6. Time Occured	7. Route To		8. Divis	sion_
* Has Audio * Has Video * Has PPI *	07/26/2023					PATROL
		*	Has Audio * Has Video	* Has PPI *		

On 07/26/2023 at 2245hrs I responded to a crisis call at after a code three request, I heard "shots fired" over the radio and continued my response. I arrived on scene at 2252hrs, I witnessed the subject laying in roadway, 19th st.. After the subject was apprehended, myself and 4 other officers made our way to the suspect house to clear the residence to ensure that no one was injured. Ofc. Dance forced entry into the residence by breaking a window on the front door. I made verbal announcements into the residence and then we made entry into the primary residence. No one was located in the residence and there was no evidence of any gunshots from inside. A radio message was relayed to us that a secondary residence was in the backyard. We located the secondary residence above a detached garage. We also located a basement apartment below the primary residence. The basement was locked and required forced entry. No one was located in the basement.

The door to the loft above the garage was unlocked. Announcements were made from exterior door. Entry into the loft was made. No signs of anyone were found inside the building. I did note that there were spent shell casings on the east side of the loft, near the southern most window facing east. That window was open. I also saw cases of empty beer cans around the entire apartment. After exiting the loft, we located 5 additional spent shell casings below the open window on the east side of the building. A crime scene was established.

While securing the <u>crime scene I was a</u>	approached by a male, who identified himse	If as
a neighbor living at	stated that he heard the initial shots fired and then sile	nce.
then went out to the front of his re	sidence. stated that he then heard an officer giving	j
commands to a subject before gunfire	was exchanged. was also able to provide the name	e of
	. I was put in contact with when he call	
another neighbor and requested he sp	eak with officers over the phone.	had
video footage of a person, matching th	ne description of the subject, running south down the al	ley
way between 19th st and 20th st.	stated the subject was carrying a rifle. I told	that
Admin		
Officer(s) Reporting Ada No.		

Officer(s) Reporting
Ofc. Garrett Britton
Approved Supervisor
Sgt. Andrew Linn
Ada No.
1075
Ada No.
735

Narrative

		i	RD: 10	DR# 2023-312299		
1. Incident Topic INFORMATION REPORT	2. Subject/Victim's Na	<u>ime</u>				
3. Address N 20TH ST , BOISE		4. Phone	,			
07/26/2023 22:24	<u>oute To</u> File		8. Divis	iion PATROL		
* Has I	Audio * Has Video * Has	PPI *				
someone might be reaching out to gathe	er that footage.					
Also while securing the crime scene, the was trying to get information about began to get more irritated, the later it got. Ofc. Miles explained to him that we could not disclose any information as to the status of the status						
I was relieved of my post at approximate Det. Fratusco.	ely 0830hrs. All pert	inent inform	ation wa	as passed along to		
Route with original report.						
"I certify (or declare) under penalty of perjury pursuant to the law of the State of Idaho that the foregoing be true and correct"						
(Date of Affirmation)		(Office	r's Signatur	re)		
07/28/2023		9	2/32	7		

				RD:	10	DR# 2023-312299
1. Incident Topic		2. Subject/Vict	im's Name			
INFORMATION REPORT	Т					
3. Address			4. Phone			
N 20TH ST, BOISE						
5. Date Occurred	6. Time Occured	7. Route To		1	3. Divis	sion_
07/26/2023	22:24		File			PATROL
		* Has Video * Has	PPI *			
N a						

Marraero	
INITIAL RESPONS	SE/CONTACT:

On 07-26-2023 at approximately 2243 hours, I responded to a radio call of a crisis at Boise Idaho Ada County. While in route to the radio call officers advised shots were fired and they needed traffic stopped at 18th and Washington Street. I responded to the location to assist with traffic control.

INVESTIGATION:

I arrived on scene at approximately 2250 hours and began blocking traffic. I later was instructed to begin a crime scene log at the location. I began the crime scene log at approximately 2321 hours. I maintained my traffic control post at 18th and Washington street until later relieved by Officer Harris at 0740 hours. Officer Harris took over the crime scene log at the above time.

CONCLUSION:

Route with original.	
"I certify (or declare) under penalty of perjury pursuant to the law of the State	of Idaho that the foregoing be true and correct"
(Date of Affirmation)	(Officer's Signature)
07/28/2023	C D N

Admin
Officer(s) Reporting Ada No.
Ofc. Cameron 1066
Broaddus

Approved Supervisor Ada No
Ofc. Anthony Coils 920

			RD): 10	DR# 2023-312299
1. Incident Topic		2. Subject/Victim's Name	2		_
INFORMATION REPORT					
3. Address			4. Phone		
N 20TH ST, BOISE					
5. Date Occurred	6. Time Occured	7. Route To		8. Divis	
07/26/2023	22:24	File			PATROL
Narrative					
INITIAL RESPONS	E/CONTACT:				
On 07/27/2023 at a	nnroximately 1523	hours, I responded back to	the crime sce	ene to	relieve Officer
		Officer Rawson was breakir			
			•		•
		ene on the crime scene log	j. Oπicer Rav	wson (gave me the log
which I turned into I	BPD Records at the	end of my shift.			
CONCLUSION:					
Route with original					
"I certify (or declare) unde	r penalty of perjury pursua	nt to the law of the State of Idaho tha	t the foregoing be	e true an	d correct"
(Date of Affirmation)			(Officer's	Signatur	e)

07/27/2023

			RD:	: 10	DR# 2023-312299
1. Incident Topic		2. Subject/Victim's Name			
INFORMATION REPORT					
3. Address			4. Phone		
N 20TH ST, BOISE					
5. Date Occurred	6. Time Occured	7. Route To		8. Divisio	<u>on</u>
07/26/2023	22:24	File			PERSONS

Narrative

On the listed date and time, I was assigned as the BPD Criminal Investigations Division Captain. I received a command text notification of an officer involved shooting at the lead investigative agency for the Critical Incident Task Force investigation.

I responded to the Incident Command Post, which had been established at 19th/Resseguie. I noted the ICP was inside the outer yellow crime scene tape perimeter. I checked in with a uniformed officer who was unknown to me on the crime scene log. Once at the ICP, I met with Sgt. Linn and Lt. Butler to get a briefing of what occurred, and I was notified that at least six BPD officers were involved. I was later directed to speak with Ofc. Gilliam who had been assigned to conduct the immediate safety debrief with the involved officers. I was advised to meet with Gilliam at 19th/Washington.

GCPD Det. Brumbaugh joined me and we walked south on 19th on the sidewalk on the west side of the road. I was careful not to enter the red taped crime scene perimeter, but I noted that sidewalk was very close to the red tape.

Once I arrived at 19th/Washingont, I received basic safety debrief information from Gilliam. I was advised that Sgts. K. Rush and J. Pietrzak along with Ofcs. Pollard, Fiddler, Rogers, and Sousa were the involved officers who had fired their weapons at the suspect. Ofc. Howarth stated he believed the suspect had been shooting at him as he took cover behind a tree. Per the CITF protocol, these officers were all sequestered.

Gilliam advised that Ofc. C. Johnson had deployed a police canine and Ofc. A. Viens had deployed a 40MM less lethal launcher after the shooting in order to safely take the suspect into custody. These officers were determined to be uninvolved witness officers and were not sequestered. Further, Ofc. J. Lee had witnessed a part of the incident and was also determined to be an uninvolved witness officer.

I relayed all the information from Gilliam to the CITF Command Post.

BPD Det. J. Shofner was assigned to assist in processing the crime scene. When he arrived, I briefed him with the information I had, and then together we looked at the red tape perimeter. I expressed my concern to him that we may need to expand the red tape perimeter in order to maintain the integrity of all potential evidence. I walked north on the sidewalk on 19th and observed one spent cartridge casing on the sidewalk. I directed Shofner to expand the perimeter to preserve evidence and prevent anyone else from walking in that area.

I did not touch, alter, or manipulate any items of evidence. I did not interview any witnesses or

Admin			
Officer(s) Reporting	Ada No.		
Matt Jones	616		
Approved Supervisor	Ada No	Approved Date	
Lt. Kevin Wittmuss	859	07/31/2023 00:30	

			KD.	10	DR# 2023-312299	
1. Incident Topic		2. Subject/Victim's Nan	<u>1e</u>			
INFORMATION REPORT						
3. Address			4. Phone			
N 20TH ST , BOISE						
5. Date Occurred	6. Time Occured	7. Route To	2	3. Divisi	<u>ion</u>	
07/26/2023	22:24	File			PERSONS	
involved officers, and I did not create any audio or video files. After this, I responded to the CITF CP and my duties from that point were administrative in nature. Route with report.						
"I certify (or declare) under penalty of perjury pursuant to the law of the State of Idaho that the foregoing be true and correct"						
(Date of Affirmation)			(Officer's S	ignature	e)	
07/28/2023			1 My	/		

Admin
Officer(s) Reporting Ada No.
Matt Jones 616

Approved Supervisor Add

Lt. Kevin Wittmuss 8

				R	RD: 10	DR# 2023-312299
1. Incident Topic INFORMATION REPORT	Γ	2. Subje	ct/Victim's Name	2		
3. Address N 20TH ST , BOISE				4. Phone		
<u>5. Date Occurred</u> 07/26/2023	6. Time Occured 22:24	7. Route To	File	,	8. Divis	sion SRO
		•			•	
Narrative						
INITIAL RESPONS	SE/CONTACT:					
19th/State. At that	07-27-2023 at appro point, I relieved Off at the location, with เ	icer Di Leonar	do of her duty	y and I took	over ou	•
Nothing further.						
Route with main re	port.					
"I certify (or declare) unde	er penalty of perjury pursua	ant to the law of the	State of Idaho tha	at the foregoing	be true an	d correct"
(Date of Affirmation)				(Officer'	s Signatuı	re)
07/31/2023					h	

			RD	: 10	DR# 2023-312299
1. Incident Topic		2. Subject/Victim's Na	<u>me</u>		
INFORMATION REPORT					
3. Address			4. Phone		
N 20TH ST, BOISE					
5. Date Occurred	6. Time Occured	7. Route To		8. Divisio	<u>on</u>
07/26/2023	22:24	File			PERSONS
* Has Audio *					

N	arr	ativ	e	

ASSIGNMENT:

On 7/26/2023 at approximately 2319 hours, I was contacted at home by Detective P Jagosh. I learned that officers with the Boise Police Department had been involved in a critical incident and the Critical Incident Task Force was being activated. Det Jagosh asked that I responded to an assist the First Contact Team. I arrived at a contact Team on 7/27/2023 at approximately 0000 hours.

FIRST CONTACT TEAM:

In addition to myself, the First Contact Team consisted of:

Detective M Buie (ACSO)
Detective R Trejo (ACSO)
Detective I Wear (MPD)
Detective K Caygle (MPD)
Detective M Miraglia (BPD)

INVESTIGATION:

The First Contact Team was separated into two groups:

Det Wear, Det Caygle, and Det Miraglia. Det Buie, Det Trejo, and I.

I assisted Det Buie and Det Trejo as THEY made contact with Ofc J Howarth, Sgt K Rush, Ofc D Rogers, Ofc C Sousa, and Ofc C Fiddler. While Det Buie and Det Trejo were taking photographs of the officers, and collecting the relevant evidence, I was tasked with collecting each of the officer's body cameras. After collecting the cameras, they were promptly given to Lt C Smith and Lt J Ransom.

After all of the evidence was collected as a state of the property invoices at the Garden City Police Department.

INTERVIEWS:

On 7/31/2023, I assisted with Detective J Brumbaugh's (GCPD) interview of Officer R Pollard, and Detective E Stoffle's (MPD) interview of Ofc Howarth. The interviews took place at Strindberg, Scholnick, Birch, Hallam, Harstad, Thorne Employment and Labor Law Office, 1516 W Hays St Boise.

INVOLVED OFFICER INTERVIEW - Ofc R Pollard:

Admin		
Officer(s) Reporting	Ada No.	
Ofc. Matthew Canfield	844	
Approved Supervisor	Ada No	Approved Date
Sgt. Justin Kendall	623	08/01/2023 17:29

			RD:	10	DR# 2023-312299
1. Incident Topic		2. Subject/Victim's Nam	<u>1e</u>		
INFORMATION REPORT					
3. Address			4. Phone		
N 20TH ST, BOISE					
5. Date Occurred	6. Time Occured	7. Route To		8. Divisi	<u>ion</u>
07/26/2023	22:24	File			PERSONS
		* Has Audio *			
Det Brumbaugh inte	erviewed Ofc Pollar	d regarding this incident. C	ofc Pollard was	ioine	d by his counsel,

attorney Chard Johnson. I recorded the interview and it was uploaded to ITS.

INVOLVED WITNESS OFFICER INTERVIEW - Ofc J Howarth:

Det Stoffle interviewed Ofc Howarth regarding this incident. Ofc Howarth was joined by his counsel, attorney Guy Hallam. I recorded the interview and it was uploaded to ITS.

CONCLUSION:	
Route with report	
'I certify (or declare) under penalty of perjury pursuant to the law of the State of Idaho that the foregoing be true and correct"	

(Date of Affirmation)

(Officer's Signature)

07/31/2023

Admin

			RD:	: 10	DR# 2023-312299
1. Incident Topic		2. Subject/Victim's	s Name		
INFORMATION REPORT	•				
3. Address			4. Phone		
N 20TH ST, BOISE					
5. Date Occurred	6. Time Occured	7. Route To		8. Divisi	<u>on</u>
07/26/2023	22:24	File			PERSONS

Narrative	
	·

INITIAL RESPONSE/CONTACT:

On 7/26/2023 at approximately 2230 hours, I was contacted by AFC P. Jagosh and asked to respond to the area of N. 19th St. and W. Washington St. in Boise to observe and stand by while Garden City Police conducted their investigation and processed the scene.

When I arrived at the scene, the scene had already been taped off with crime scene tape and secured by multiple Boise Police officers. I noted numerous shell casings in the roadway and the suspect, later identified as Macey Juker, was laying on the ground on the north east corner of N. 19th St. and W. Washington St. near a marked Boise Police Patrol car. There was an AK-47 near Macey's body as well as packaging from medical items and a first aid kit that appeared to be from officers and medical personnel's attempt at life saving measures.

I remained on scene until the scene was processed, measured and evidence was collected.

CONCLUSION:

30.1132331.	
Route with original report.	
"I certify (or declare) under penalty of perjury pursuant to the law of the S	State of Idaho that the foregoing be true and correct"
(Date of Affirmation)	(Officer's Signature)
08/04/2023	De J

			RD:	: 10	DR# 2023-312299
1. Incident Topic		2. Subject/Victim's Name	2		
INFORMATION REPORT					
3. Address			4. Phone		
N 20TH ST, BOISE					
5. Date Occurred	6. Time Occured	7. Route To		8. Divisi	<u>on</u>
07/26/2023	22:24	File			PERSONS

Macey Juker Shooting Investigation.

Assignment: On 7-26-2023, Boise Police Officers were involved in a shooting near the intersection of 19th and Washington. I was activated as a member of the Critical Incident Task Force and assigned by AFC Jagosh to assist Garden City Detective Brumbaugh with first contact at I met with Lt. Ransom and learned there were 7 officers sequestered.

First Contact: Boise Detective Canfield and I assisted ACSO Detective Buie, ACSO Detective Wear, and Meridian Detective Caygle with the collection of photographs and firearms from the involved officers. See Det. Buie's report for further details.

Scene: Next, I responded to the scene of the shooting and was given an overview of what occurred by Det. Shofner. Following this, I left the scene and did not perform any other duties that night.

Involved Officer Interviews: On 8-2-2023, I met with ACSO Det. Casey Bryant at Attorney Guy Hallam's office, 1516 W Hays St, Boise, to assist in the interviews of Sgt. Rush and Officer Sousa. At the request of council, both Sgt. Rush and Officedr Sousa were provided a chance to review their body camera video prior to the interview.

Sgt. Rush: Sgt. Rush, Det. Bryant, Attorney Guy Hallam, Det. Shofner, and I were present. Det. Bryant went on record that morning at 0907 hours. Det. Bryant conducted the recorded interview of Sgt. Rush, Attorney Hallam and I asked clarifying questions when he was finished.

Officer Sousa: Officer Sousa, Det. Bryant, Attorney Chad Johnson, Det. Shofner, and I were present. Det. Bryant went on record that morning at 1033 hours. Det. Bryant conducted the recorded interview of Officer Sousa, Attorney Johnson and I asked clarifying questions when he was finished.

Disposition of evidence: See Det. Bryant's audio recordings and report for details.

Conclusion: Route to Garden City Detective Brumbaugh. Route with original report.

"I certify (or declare) under penalty of perjury pursuant to the law of the State of Idaho that the foregoing be true and correct"

Admin
Officer(s) Reporting Ada No.
Cpl. Michael Miraglia
Approved Supervisor Ada No.
Sgt. Justin Kendall 623

		• •	•	RD: 10	DR# 2023-312299
1. Incident Topic		2. Subject/	Victim's Name		
INFORMATION REPO	RT				
3. Address			4. Phor	<u>ne</u>	
N 20TH ST, BOIS	SE				
5. Date Occurred	6. Time Occured	7. Route To		8. Divi	<u>sion</u>
07/26/2023	22:24		File		PERSONS
(Date of Affirmation)				(Officer's Signatu	re)

08/08/2023

		o alb bronnennen i rob or r		_	
			RD): 10	DR# 2023-312299
1. Incident Topic		2. Subject/Victim's Nan	<u>ne</u>		
INFORMATION REPORT	Г				
3. Address			4. Phone		
N 20TH ST, BOISE					
5. Date Occurred	6. Time Occured	7. Route To	_	8. Divisio	<u>n</u>
07/26/2023	22:24	File			PERSONS

Narrative

On 7/28/23, shortly after 1600 hours, I responded to the area of 19th/Washington for administrative follow up. It came to my attention that bullets presumably fired by BPD officers had struck several buildings and possibly some vehicles. I received an email from Det. Brumbaugh listing several involved address and vehicle license plates.

I returned to the scene in an attempt to contact the homeowners or responsible parties associated with the following addresses:

1821 W. Washington

At 1821 Washington, I spoke with the owner of the computer business which occupies the premises, and that it was possibly caused by bullets fired by BPD officers. I offered him a Boise City Claim for Damages form, but he refused, stating he did not wish to pursue the matter. He indicated the bullet damage was not significant enough to him to warrant filing a claim.

I attempted to make contact at business card and a blank claim for damages form at each address.

It should be noted that there were several other residences with apparent bullet damage which I believed to have been caused by the suspect. These were as follows:



I did not attempt contact at any of these residences. I was unable to determine which vehicles were struck by BPD officers and which were struck by the suspect.

Nothing further at this time. Route with report.

"I certify (or declare) under penalty of perjury pursuant to the law of the State of Idaho that the foregoing be true and correct"

(Date of Affirmation) (Officer's Signature)

 Admin
 Ada No.

 Matt Jones
 616

 Approved Supervisor
 Ada No.

 Sgt. Sara Hill
 692

Approved Date **08/09/2023 19:39**

RD: 10 DR# **2023-312299** 1. Incident Topic 2. Subject/Victim's Name **INFORMATION REPORT** 3. Address 4. Phone N 20TH ST, BOISE 6. Time Occured 7. Route To 8. Division 5. Date Occurred 07/26/2023 22:24 File **PERSONS**

08/01/2023

 Admin
 Ada No.

 Matt Jones
 616

 Approved Supervisor
 Ada No.

 Sgt. Sara Hill
 692

			RD	: 10	DR# 2023-312299
1. Incident Topic		2. Subject/Victim's Name	2		
INFORMATION REPORT					
3. Address			4. Phone		
N 20TH ST, BOISE					
5. Date Occurred	6. Time Occured	7. Route To		8. Divisi	<u>on</u>
07/26/2023	22:24	File			SVU

INITIAL RESPONSE/CONTACT: I received information that there had been an Officer Involved Shooting (OIS) on Wednesday at 2256 hours. I started by sending out a group text message to the lieutenants of the Critical Incident Task Force (CITF) agencies informing them of the OIS and the location, which was reported to me as a remaining them. The information I had was there was one involved suspect who had been armed with a rifle.

I spoke with Captain Quakenbush on the phone and then called Captain Jones. Captain Jones informed me he was responding to the scene. I messaged Acting Field Supervisor (AFC) Jagosh and asked him where he needed me. As AFC for the Violent Crimes Unit (VCU) part of his responsibilities were to make initial assignments and I wanted to respond where I could be of the most assistance to him. AFC Jagosh asked me to respond to the CITF command post which had been established as the Garden City Police Department since they were the lead investigating agency in this incident.

Once at the command post I spoke with other CITF agency supervisors and helped coordinate information and response to the investigation. This work was all administrative in nature. While attending to these duties I realized that with six involved officers it would take time to get the body worn cameras up to the station and download the captured video. Typically detectives would collect these cameras as part of the first contact team and these collections could be delayed due to attorney's, evidence collection etc. Because of this I drove to

I was informed three of the body worn cameras had been collected so far. I was given body worn cameras in unsealed evidence envelopes with names written on the outside by members of the first contact team. The three envelopes were labeled "Howarth OBV", "Pollard" and "Pietrzak OBV". I drove to the Boise Police station and plugged the three cameras into their assigned docks. I then drove back to and was informed two more were ready. I was given the body worn cameras in unsealed evidence envelopes with names labeled "Rogers OBV" and "Rush OBV". I drove those cameras up to the Boise Police station and plugged them into their assigned docks.

Once completed I drove back to the command post. While there I pulled up the available video footage from the body worn cameras on Evidence.com to review the video footage with the other CITF supervisors. Due to having to leave within a few hours for an out of state trip I left the command post after this and went off duty. This concludes my involvement in the incident.

DISPOSITION OF PROPERTY/EVIDENCE/WEAPONS: I was given five of the body worn cameras from the first contact team to plug into their respective docking stations and allow the video to download. Specific actions detailed in above narrative.

CONCLUSION: Route with other reports.

"I certify (or declare) under penalty of perjury pursuant to the law of the State of Idaho that the foregoing be true and correct"

 Admin
 Ada No.

 Lt. Corey Smith
 847

 Approved Supervisor
 Ada No
 Approved Date

 Sgt. Sara Hill
 692
 08/09/2023 19:53

			•			
				RE): 10	DR# 2023-312299
1. Incident Topic		2. Subject	:/Victim's Name			
INFORMATION REPORT						
3. Address			4	4. Phone		
N 20TH ST, BOISE						
5. Date Occurred	6. Time Occured	7. Route To			8. Divi	<u>sion</u>
07/26/2023	22:24		File			SVU
(Date of Affirmation)				(Officer's	Signatu	ire)
08/07/2023				614	J	

			R	D: 10	DR# 2023-312299
1. Incident Topic		2. Subject/Victim's Nan	<u>ie</u>		
INFORMATION REPORT					
3. Address			4. Phone		
N 20TH ST, BOISE					
5. Date Occurred	6. Time Occured	7. Route To		8. Divis	<u>ion</u>
07/26/2023	22:24	File			PATROL
		* Has Video * Has PPI *			

	-	-	-	-	
ı	ШΤ	1	ΛI	DECDON	SE/CONTACT:

Narrative

On 7-26-23 at approximately 2243 I responded to the area of the radio that they could hear shots being fired from the suspect. As I was responding to the scene Officer's announced on the radio that a male subject approached them with an AK47. A short time later I heard on the radio that the subject was being given commands. Shortly after that Officer's announced that he was running and that shots were being fired. At one point and Officer keyed up on the radio and I could hear multiple rounds being fired. Prior to my arrival it was put out on the radio that the suspect was down, still had the rifle in his possession, and was non compliant.

When I got into the area I parked my patrol car at 21st/Ellis due to multiple patrol vehicles blocking the intersections. I retrieved my certified dual purpose K9, Rico. Rico was most recently POST certified on 9-1-22. I ran with Rico to the scene of the shooting at 19th/Washington. Due to the suspect laying on his back still with the rifle in his possession a plan was devised to use Rico on a 30 foot line to drag the suspect away from the firearm. I was told that the suspect was non compliant with commands after the shooting and that he had shot at Officer's. The suspect was also laying in the road with no cover close by. We opted to use a patrol car as moving cover to get myself and Rico close enough to the suspect that Rico could reach him on the leash without us leaving cover. Due to the circumstances, using Rico was the only viable option to separate the non compliant suspect from the rifle.

I moved up on the passenger side of the patrol car and we got within about 30 feet of the suspect. Cpl Viens deployed his 40MM launcher just prior to me deploying Rico. I gave Rico his bite command and sent him up to the suspect. Rico bit the suspect on his left thigh. Once Rico bit the suspect I began pulling on the leash. Doing this caused Rico to become dislodged from the bite. The suspect was still in possession of the rifle at this time so I gave Rico his bite command again. Rico then bit the suspect on his left foot. Myself and Sgt Miller drug the suspect back to the patrol car which in turn separated the suspect from the rifle. Once Rico and the suspect were back to us I removed Rico from the bite and took him back to my patrol car. I then moved my patrol car closer to 19th/Ressigue. I stood by until I was cleared from the scene.

Prior to deploying Rico I weighed the following:

SEVERITY OF THE CRIME:

The suspect had just attempted to shoot multiple police Officer's with a rifle.

IMMEDIATE RISK POSED TO OFFICERS AND OTHERS:

The suspect posed an extreme risk to Officer's and all of the citizens living in that area. The suspect was an active shooter firing off rifle rounds in a heavily populated neighborhood. Upon contact with police the

| Admin | Officer(s) Reporting | Ada No. | Off. Camron Johnson | 906 | Approved Supervisor | Ada No | Approved Date | Sgt. Sara Hill | 692 | 08/09/2023 19:55 |

			RD	: 10	DR# 2023-312299
1. Incident Topic		2. Subject/Victim's Name	2		
INFORMATION REPORT					
3. Address			4. Phone		
N 20TH ST, BOISE					
5. Date Occurred	6. Time Occured	7. Route To		8. Divisio	<u>on</u>
07/26/2023	22:24	File			PATROL
		* Has Video * Has PPI *			

suspect began shooting at them.

ACTIVELY RESISTING AND NON COMPLIANT:

I was told that the suspect was non compliant with commands following the shooting. I observed the suspect laying on his back in the street with the rifle on his chest making no attempt to separate himself from the rifle.

Using Rico was not only reasonable but it was the safest and most effective way to remove the rifle from the suspect as he just attempted to shoot Police Officer's and was now still in possession of the rifle.

08/03/2023	la An
(Date of Affirmation)	(Officer's Signature)
"I certify (or declare) under penalty of perjury pursuant to the law of the State of Idaho that the	foregoing be true and correct"
CONCLUSION: Route with report. See video.	
the suspect as he just attempted to shoot Police Officer's and was not	v still in possession of the rifle.

				RD: 10	DR# 2023-312299
1. Incident Topic INFORMATION REPORT		2. Subjec	t/Victim's Name		
3. Address N 20TH ST , BOISE			<u>4. F</u>	<u>Phone</u>	
<u>5. Date Occurred</u> 07/26/2023	6. Time Occured 22:24	7. Route To	File	<u>8. Divi</u>	<u>sion</u> SRO
		* Has Video	* Has PPI *		
Narrative					
On Wednesday, July 26 Involved Shooting.	th , 2023, at approxir	mately 22:53, I was c	lispatched to	, in ref	erence to an Officer
Upon arrival, I contacte At approximately 23:19 crime scene tape, I beg who was holding a peri), Officer Kolos, Logs an a crime scene log	sdon, and I secured t g. At around 03:00 (0	he crime scene at	. /	needed to be secured. After setting up the ne log to Officer Dozal
This concludes my invol	vement in this incic	dent.			
"I certify (or declare) under	penalty of perjury pur	rsuant to the law of the	State of Idaho that th	e foregoing be true a	nd correct"
(Date of Affirmation)				(Officer's Signatu	re)
07/28/2023				Contract Inspector	

Boise Police Department.

		Supplemental K	∌port		
			F	RD: 10	DR# 2023-312299
1. Incident Topic		2. Subject/Viction	n's Name		
INFORMATION REPORT	•		l. 5		
3. Address N 20TH ST , BOISE			4. Phone		
5. Date Occurred	6. Time Occured	7. Route To		8. Divis	ion
07/26/2023	22:24		ile	OI DIVIS	PERSONS
Narrative					
shooting that just o	E/CONTACT: On the courred. 6 Officers versions. I was the acting Section 1.	were involved, with	3 witnessing office	rs and t	he suspect was
ASSIGNMENTS: First contact	: Det Miraglia, I	Det Canfield			
Crime Scene: Det S	Shofner				
I drove to the comm	nand post at Garden	City Police Departr	nent and was give	n an ad	ditional brief.
	et. Braumbaugh with me scene personnel			ırs that v	were struck by
Once Officer's body view.	/ worn cameras had	been downloaded,	l emailed copies to) Garde	n City Detectives to
Route with report					
"I certify (or declare) unde	r penalty of perjury pursua	nt to the law of the State of	Idaho that the foregoing	be true an	d correct"
(Date of Affirmation)			(Officer	's Signatur	·e)

08/10/2023

Boise Police Department.

		Suppl	emental Report			
				R	D: 10	DR# 2023-312299
1. Incident Topic		2.	Subject/Victim's Name	<u>e</u>		
INFORMATION REPORT						
3. Address				4. Phone		
N 20TH ST , BOISE 5. Date Occurred	6. Time Occured	7. Route T			O Divis	ion
07/26/2023	22:24	7. Route 1	<u>o</u> File		8. Divis	SRO
0112012020	22.27		I IIC			UI(U
Narrative						
I am a uniformed So On the morning of 0 the previous night. the area to relieve of	07/27/2023, I learne Due to the need of	d of a cri additiona	tical incident that o	occurred in t t resources,	I was a	sked to respond to
relieved Officer Broat that time. I main entering and exiting	icer Broaddus who addus of his duties tained my position at the crime scene from me scene was reop	was assi from tha at that int om that s ened by	gned to an outer p t intersection and t ersection and doc pecific location on investigators. I as	perimeter po took over the umented an the crime s ssisted with	sition a e crime y law ei cene lo remova	t that intersection. I scene log from him nforcement officials g. I held that I of the crime scene
The crime scene log report.	g from the above int	ersection	n was turned into r	records to be	e downl	oaded into this
I'm requesting this s	supplement be route	ed along	with the original re	eport.		

"I certify (or declare) under penalty of perjury pursuant to the law of the State of Idaho that the foregoing be true and correct"

(Officer's Signature) (Date of Affirmation)

08/16/2023

Den Hara

				RD: 10	DR# 2023-312299
1. Incident Topic		2. Subj	ect/Victim's Name		
INFORMATION REPORT	•				
3. Address			4. Phone	2	
N 20TH ST, BOISE					
5. Date Occurred	6. Time Occured	'. Route To		8. Divis	<u>ion</u>
07/26/2023	22:24		File		PERSONS
Charres					
Charges Chg# Offense/Charge			Law Section		Severity
	TTERY UPON CERTAIN PE	RSONNEI	18-915		Severity
Contacts	TIERT OF ON OERTAINTE	ROOMNEE	10-010		
Suspect JUKER, MA	ACFY J	Race: W	Sex: M DOB:	Age:	29
			Ibs Hair Color: Blond	-	color: Blue
Address					
Occupation	Re	s Phone: () -	SSN:	Relations	ship: Stranger
Bus or School:	Ce	Il Phone:	OLN/St:	Injury T	
, ID	Bu	s Phone: () -		How Id	
Offense/Charge			Law Section	Counts	Severity
ASSAULT OR BATTERY	UPON CERTAIN PERSON Cited Cuffs Checked	===	18-915 Summons:	1	
Narrative					
needed to have a s	vas added to this re suspect and charge result of OIS, no pr	attached to	o it for accurate cri	ne stat repo	orting.
Route to file.					
"I certify (or declare) under	r penalty of perjury pursuant	to the law of th	e State of Idaho that the fore	going be true an	d correct"
(Date of Affirmation)			(0	Officer's Signatur	e)
10/04/2023			<u>Ģ</u>	itur Kadell	

Admin
Officer(s) Reporting
Sgt. Justin Kendall
Approved Supervisor
Sgt. Justin Kendall Ada No. 623 Ada No

623





Crime Scene Log

10	7 7 14	157	ATE			
Incident:		Date:			DR#:	
& CRISIS!		JUL	1 26,20	323	23-3122	99
Log Started By:	Time:	Relieve	d By:	Time:	Relieved By:	Time:
DILEONARDO 1009	2325					
Name & Agency	Time	Time		1	Reason	
WING 578 ADA EMS	In	Out 2325	MCD	ICAL		
ENG9 CAPT PAYNE	}	2330	11	T 2 -4 F	16	
FUG 9 DEN RUBGETS		2330	(,		**	
ENG 9 FF PATEICK		2330	"		11	
OFC. ROGERS		TIOU	ATINITA	LA	ESPONSE	
OFC. ADAMS 1051					OFFICER	
OFC. KOLOS 916	2247	0118	I WITH (_ RE	SOONSE	
OFC. MOSS	0121	0125	7NV6	5719	ATION EQU	IP.
DET. MIRAGUA 774	0245			TIG	TFIN	
C Stambaugh	0549	colb	FOOD		17-12-12-12-12-12-12-12-12-12-12-12-12-12-	
Domeni	Co5ilC1	0616	1/			
	 					
	ļ		/		U	
						h-**
	 		·			
						
	1					
		1				

Page 1 of ___





Crime Scene Log

Incident: RESSECTUE	E	Date:	6/23		DR#: 23-3122 9 9	
Log Started By:	Time:	Relieve	ed By:	Time:	Relieved By:	Time:
J. MARSHALL	2324					
Name & Agency	Time	Time			Reason	
	In	Out				
BAD JYMARSHACE	2325	0349				
BPID A. MACH AD		0349				
CPT JONES 616	7385					
PAPORTUO 575	2376	0019	FSCORT	5	SIST RUSH	
SCHULTZ 1078	2526					
BURCH 961	2326					
SUT LINN	2326					
LI BUTLER	2326					
CPT QUACKENBUSH	2326					
SISTIARIAN	2376	*	0049 Me	VECA	e0054	
E. 520VD 1071	2326	0308	HOLE	すから	WIAPON	SEC
PCOLE, 987	2376	Ofue				
PERF2.1080	234	040				
BARBER	2326	0208	WAI	ER 131	KEAL 0000 - 00	03
LTARDEN EXALSE	2326	238		-		
CAIPMINFIRE E9	7326	0006				
DRIVER ROBBES EG	2326	0006				
PATRICK EQ	2320	G00B				
FLOTO 1076	7386	0240				
TILLEDN	734c	0110				
BUT RUSH	2740	0019				
POLLARD	2325	00009		82		
POLITERS	2325	0019				
SOUSA	2525	0019				
FIEDLER	44 1	0019				
PETERZIL		0019	7			
J-LEE	2325	0019	10-19			

Page 1 of _____





Crime Scene Log

Incident:		Date:		DR#:		
		1/4	7/23		23-312299	,
Log Started By:	Time:	Relieve		Time:	Relieved By:	Time:
J. MARSHALL	0026	Str	odbeck	0205	G. niller	0745
Name & Agency	Time	Time			Reason	
	In	Out		94		
HOAWERTH	2325	0019				
SHOFNER 932	BBlo	054		ye.		
GARDEN O'GORMAN	003)					
40103		poio				
CTC COI VARGAS	0058					
BC CSI MITCHELL	00,58					
ADA COUNTY CAMPBELL	0088	0601				
1ACSO K-IOWELL	0058		7			
ACSO NEWMANN	as T					
SGT MILLER BPD	2340	0110				
S, TUCKER ASSA #435	0120					
B. Strollleck	0155	0750	Leliere	ed.		
A Warren ACCO	0207	0335	Body	mord	@ 0311	
	0226	0400				
R Riffle ALCO		0400				
St. T. niller	0319	0755	Ralie	422		
Shofner #932	0531					
5 Garess A(SO)	0607					
Pro Benz ACSU	0615	(see				
Per Huttaker ACD	0615	1000				
ACSO Be. C. Dryant	0708					
ALSO HERINK	0735					
5d 5 Hill	0730	0845				
C. Snodderly	0715					
6. Rawsin	0715					
6 Miles	6745	1015				
D. Presnell	0800	0822	,			

Page 1 of _____





Crime Scene Log

Incident: /Zesseguie		Date: 7/27/23			DR#: 23-3122 4 9		
Log Started By:	Time:	Relieve	ed By:	Time:	Relieved By:	Time:	
miller							
Name & Agency	Time	Time			Reason		
	In	Out					
Slater	081 <u>3</u> 0430	0802	·	··-··			
Slater Str. Hill	0430	4015	· · · · · · · · · · · · · · · · · · ·				
		-					

Page 1 of _____





Crime Scene Log

Lo	cation	8	to at we	rewind	ton			
Incident:			l Date:			DR#:		
			07/24/23			312299		
Log Started By:	Time:	Relieved By: Time:			Relieved By	: cena	Time:	
C BRODDENS 1066	2323	D.14	lacris_	07:40	18t &W	Ashington	11:40	
Name & Agency	Time	Time			Reason '	open to		
	ln	Out	Secre	Scene	@ 18th	& WASH	ingtou	
PARSONS ADA	7255	0031	PERIM	CTEL	18^{tr}	/was HI	UCTON	
NEWNMANN ADA	0102	0313	D6TECT	TIVE	·			
TUCKER ADA	0118	0313	DETECT	TIUE				
RIFFLE CORONER	0221	0402	CORONA	5 K				
BRETT HARDSUC CORONER								
WHEATLEY ADD			CRIME					
AUFFAKER ADD			CRIME					
BIENT Ada CSO	0614	9:59		SCENY				
BKYANT ADA	070G	8:27		PHOT	201			
D. Harris 857	7:40	11:40	Perimete			ing ton		
Washburn MPD 3099	7:40	8:06	Crime S	cesse				
Fuller MPD 3138	7:40	8:06	Come	scene				
Syt. Cortez ISP	7:56	10:11	11					
Sat Hoxie ISP	7:56	10:11	ı	(
Det Weinstein ISP	7:56	10:11	1	<u> </u>				
Det Formin ISP	7:56	10:11) (
U. Callin ISP	7:56	8:10		11				
cpl. Sly ISP	7:56	8-10		١,	·			
Det Millar ISP	7:56	9.37		11				
Det Szeles ISP	7:56			11		<u>.</u>		
Det. Pohanka ISP	7:56	10:11	<u> </u>	11				
Del Eller ISP	7:56	10:11		11				
Det Newland ISP	7:56	10:11		<u> </u>				
CSI WAGGS ECPU	8:04		Crime	Scen	e			
CSI Guess ALSO	8:26	11:39		ne Scen				
				·				

Page 1 of



BOISE POLICE DEPARTMENT



Crime Scene Log

Incident:	Date:			DR#:			
	7.2	6.23-7.7	7.23	23-3122	99		
Log Started By:	Time:	Relieve	ed By:	Time:	Relieved By:	Time:	
CORNA	0900	Frat	0500		Rawson	2 pm	
Name & Agency	Time In	Time Out			Reason		
	1225	1235	- 6(P) Do	iet +	A (1)	to see acc	
Cat. Dazier	1140	1523	40 Le	12	DE MUN IN	10 see her	
D And		1833	3D Sc				
13ryce Dirnz-HCS	2:25 pm	1523		K famil	y through Scen	e by S.t. Doz	
Rosen 13441	1330	1523	1 -		y Sgt. Dozier	, -	
Ofe. Wash burn	00 n25	1500	Meridia	n PD	Evidence (flection	
Ofc. Fuller	000 - GOO	1500	Merida	PD	evilone Co	Mection	
la.							

Page 1 of _____

0853

Crime Scene Log

Incident:		Date:	07/26/23	}	DR#: 23-312299			
Location:	9+							
Log Started By:	Time: 23:3 0				Relieved By:	Time:		
Name & Agency	Time In	Time Out			Reason			
Donce	23:04	04:43						
Miles		0804						
Britton	,	0808						
Dozal	V	07:00						
Schinnol								
Salvas	23:35	23:40						
Logsdon	03:30	03.30						
U 0550110	23:30	03:30						
Kolus Comis	23:30							
Tocke Comm	23.48	23.ub	her like that	oh Ce	Scured by Kulu	,		
•	23:48	23:48	work the	us ce	storked by Kol	ω5		
Vet. Tucker CAL County)	01:35	01:42						
Net. Neuman CAda county)	01:35	01:42						
Quintana	04:41	0807						
whentley (Ad county)	06:32							
Campbell CASh County	06:32							
Guers (Adm contr)	06:32							
authoronomany kinchloe	08042807							
HACINK	a 807							
Fratusco	0808							
Prespell	0812	0819						
Fuller muilian Police	0815							
Slater	0816	08 19						
WAShared Meridian Police	0823							
MOELLER (MELION)	0000							
BOYES (MÉRIDIAN)	0900							
DUZIER (GCPD)	0900							
IVAL ESSMAN	7261	125	NO DEASO		A Pargle 1 of			

THE WITH BOBS

BPD-389-P Revised 09/2020

OR#312297	DR# 2023-3
CRIME SCENE LOG - N Zoth STREET	
OFC/DET ADA TIME IN TIME OUT SALVAS 873 23:35 23:40	
00ZAL 1054 DANCE 1023	
MILES/ 925 BRITION SCHIMMEL	
LOCSDEN/ 952 VASSALLO 1065 23:30 3:26	
KOLOS 916	
N/A 23:48 23:48 - WALK THROUGH	
ESCORTER	BY

N/A 23:48 23:48 - WALK THROUGH OFFICER KOLOS DET. TuckiR 4253 1:35AM 1:42AM ADA COUNTY DET. 1:35AM 1:42AM NEWMANN 4992



BOISE POLICE DEPARTMENT



Information For Reporting Runaway Children

	CHOWLESS CENTE TO CE - 118 MILES TO THE
	RATURE PROJUTION X Date:
100	71 /2 71 /201/ 00 17:15 Time:
	07/15/23 = 07/160 JM P 0 M JM A A DR#: 130 DO
	Officer / Ada #:
27	SAVANS MILL TOTAL SEOS STATE SHALL SHOW CHANGE
8	O COFO 7417, STATAMIS ACCAMENTO CONTRATA UNINOUNTED NO NOCEST 701/
.03	Running away from parents/guardians is a Status Offense under Idaho Code 20-516. This means that this act is illegal only for those individuals under 18 years of age. The primary action the police may take is to return the child to the
	parent/guardian(s). Dake we all and s w/ Mark Colotic Merty (Court bence)
150	ALVIN BIRCH 3612 PORTE / 10 De De LES / GIND WARD
	When a member of the Boise Police Department completes a Runaway report, the information will be entered into the
-	National and Idaho Information Computers. If your child is contacted by a law enforcement officer and gives his/her correct name and date of birth, the officer will be alerted and can detain the child until he/she can be returned to the
	parent/guardian.
	Be will be the state of the sta
	Parents/guardians are encouraged to take the initiative in locating their child by contacting friends and acquaintances of the child and checking places the child frequents. If there are exceptional circumstances, notify the Boise Police
	Department at 208-377-6790 for assistance or to obtain assistance from other agencies.
	20 CAMPANADO
	To File a Runaway Report: N/1 N/1 CANOL ID
	The report should be made in person at the Boise Police Department (333N. Mark Stall Place Boise, Id 83704)
	or by calling Boise Police Department dispatch (208-377-6790) and requesting an officer.
7	A School Resource Officer will be assigned to the case.
-	Mary Oloman x
	You will be required to notify the Boise Police Department immediately upon the return of the child. To ensure the proper person is clearing the report, this notification should be made in person at the Boise Police
	Department or by calling Boise Police Department Records at 570-6000 and providing the following
	MI Ninformation: A Struckurt process to the structure of
	1. The name of the reporting party. 2. The name of the runaway child.
	MILDION B. The Report number (DR#).
	4. The name of the officer who took the report.
	5. The officers Ada number.
	Reporting Parties Email Address: Reporting Parties Phor
	13 01110181 DESE
	Sold Diviso Harant May 31 50 - 1976
	(All of the above information is required to clear a runaway report by telephone.)
18.4.4	Officer: Ada# Pate: 23/ 7000 Add Ada#

MUZI: F MAGE: T

BPD -274- P-2 WM MM Revised 08/19

Jolene Anderson

From: Jolene Anderson

Sent: Wednesday, October 4, 2023 7:34 PM recordsrequest@gardencitypolice.org

 Cc:
 Amber Boynton

 Subject:
 DR 2023-312299

 Attachments:
 DR 2023-312299.pdf

Attached, please find DR 2023-312299 for your review.

Thanks,



Jolene Anderson

Boise Police Records Assistant

CITY OF BOISE

Phone # (208) 570-6010 Fax # (208)570-6732

E-Mail – janderson@cityofboise.org



CONFIDENTIALITY NOTICE: You are receiving this confidential record because you have identified yourself as an employee of a qualified governmental agency. This record may be used by you and other members of your agency for official purposes. By accepting this release, you agree that you will not release or show this record to the public or to any individual that is not employed by your agency and acting in their official capacity without the express written permission of the Boise Police Department or in response to a court order. The unlawful release of this record or information contained in this record may subject you to civil or criminal penalties in accordance with Idaho and Federal law.

This email is intended only for the personal and confidential use of the individual(s) named as recipients and is covered by the Electronic Communications Privacy Act, 18 U.S.C. §§ 2510-2521. It may contain information that is privileged, confidential and/or protected from disclosure under applicable law. If you are not the intended recipient of this transmission, please notify the sender immediately by telephone. Do not deliver, distribute or copy this transmission, disclose its contents or take any action in reliance of the information it contains

Cindy Andrelis

From: Cindy Andrelis

Sent: Wednesday, October 25, 2023 11:34 AM

To: 'awarren@adacounty.id.gov'

Subject: DR 312299 80 PAGES CORONERS OFFICE

Attachments: 2023_312299 80 PAGES AWARREN.pdf; Ok email from Jagosh.pdf

Coroner's Office DR 312299 80 pages





Cindy Andrelis
Police Records Assistant
Boise Police Department
Office: (208)570-6000
candrelis@cityofboise.org

Creating a city for everyone.

CONFIDENTIALITY NOTICE: This email is intended only for the personal and confidential use of the individual(s) named as recipients and is covered by the Electronic Communications Privacy Act, 18 U.S.C. §§ 2510-2521. It may contain information that is privileged, confidential and/or protected from disclosure under applicable law. If you are not the intended recipient of this transmission, please notify the sender immediately by telephone. Do not deliver, distribute or copy this transmission, disclose its contents or take any action in reliance of the information it contains.



Garden City Police Dept.

301 EAST 50TH STREET GARDEN CITY, IDAHO 83714 (208)472-2950

Initial Incident Report

Incident									
Date & Time Occurred: End Date & Time:				Date & Time Reported:		Internal Incident Status:			
07/26/23 22:25	07/26/23 23:22			07/26/23 23:22		ACTIVE			
Location of Occurrence:				Location (commonplace name):					
N 19th St / Washington									
Apartment:			City:		State:	Zip:			
Bois			Boise	Idaho 83702					
Prosecuting Attorneys:			Call Number:						
	3								
	Case Status Date:								

Probable Cause

Critical Incident involving Boise Police Ada County DR# 23-7087 Boise Police DR# 23-312-299 Garden City Police DR# 23-001433 Meridian Police DR# 23-4787

Offense Control of the Control of th								
GCC-Officer Information Officer Information Report								
Felony/Misdemeanor:	Count:	Attempted/Completed:						
INFO		Completed						
Hate Crime:	Aggravated Circumstances:	Criminal Activity/Gang Info:						
NONE								
Location Type:	Method of Entry:	Points of Entry:						
Highway/Road/Alley/Street/Sidewalk								
Offender Suspected of Using:								
Drugs								
Security Devices								
Neighborhood Canvas								
Neighborhood Canvas:	Other Canvasing:							
Yes, Identifies in report								

Suspec	rt .															
JUKER,	MACEY JADE	N						Sex:	MALE	DOB:			Age:	28		
				Height:	600	Weight: 170			Eyes:	Blu	e					
					P.O. Box			Race:	WHITE				Ethnicity		NOT HISPANIC OR LATINO	
								Build:					Hair Colo		or Straw	berry
Injuries: Other Major Injury																
District:								Phone				SSN:				
								Phone:				DL#:				
Garden City Resident: Hair Style: Hair Length:				Facial Hair:			Glasses:		Demear	or:						
NON-RE			BALD													
Suspect Ar	rested:						Suspec	t Cited		Citation I	Number:					
		+		Seat Belte	d	П	-	ıffs Checke	d							
									u							
Suspect Of				nation O	ticer Inte	ormatio	n Repoi	rt								
	Marks & Ta	ttoos														
Type:										Loc	ation:				Active:	
Victim - POLICE OFFICER																
Sousa, C	Craig							Sex:		DOB:			Age:			
333 Mark Stall Pl					Height:		Weight:			Eyes:						
Boise, II	D 83704							Race:					Ethnicity:		UNKNOW	/N
Injuries:								Hair:								
Clothing																
Place of Bi	rth			Drug/Alcol	nol Use											
Related Ch	arges: Victim															
SMT:						Type:				Locati	on:				Active:	
										NCIC L	ocn:					
Victim	- POLICE O	FFICE	ER.													
Fiddler,								Sex:		DOB:			Age:			
	k Stall Pl							Height:		Weight:			Eyes:			
Boise, II	D 83704							Race:					Ethnicity:		UNKNOW	/N
Injuries:								Hair:								
Clothing																
Place of Birth Drug/Alcohol Use																
Related Charges: Victim																
SMT:						Type:				Location	on:				Active:	
										NCIC L						

Victim -	POLIC	E OFFICER										
Rogers (E	3PD 105	i0), Dominic			Sex:		DOB:		Age:			
333 Mark	Stall P				Height:		Weight:		Eyes:			
Boise, ID	83704				Race:				Ethnicity:	ı	JNKNO	WN
Injuries:					Hair:							
Clothing												
Place of Birt	h		Drug/Alcohol Use									
Related Cha	raes: Victi	m										
	3											
SMT:				Туре:			Locatio	n'			Active:	
Jill.				туре.						,	active.	
							NCIC Lo	cn:				
		E OFFICER										
Pietrzak,					Sex:		DOB:		Age:			
333 Mark		<u> </u>			Height:		Weight:		Eyes:			
Boise, ID	83704				Race:				Ethnicity:	NOT HIS	PANIC	OR LATINO
Injuries:					Hair:							
Clothing												
Place of Birt	h		Drug/Alcohol Use									
Related Cha	rges: Victi	m										
SMT:				Type:		Location:			Active:			
							NCIC Locn:					
Victim -	POLIC	E OFFICER										
Pollard (E	3PD 994	l), Ryan			Sex:		DOB:		Age:			
333 Mark					Height:		Weight:		Eyes:			
Boise, ID	83704				Race:				Ethnicity:	NOT HIS	PANIC	OR LATINO
Injuries:					Hair:							
Clothing												
Place of Birt	h		Drug/Alcohol Use									
Related Cha	rges: Victi	m										
SMT:			T					n·			Active:	
SMT: Type:					Locatio			/				
NCIC Locn:												
Victim - POLICE OFFICER												
RUSH, KIRK A				Sex:		DOB:		Age:	48			
			Height:		Weight:	0	Eyes:	NOT LITE	DANIC	OR LATINO		
Garden City	Resident				Race:	Race:		Hair Length	-		PANIC	Glasses
Garden City Resident						Hair Style Hair Len			ngth Facial Hair Glasses			J.433C3

UNKNOW	/N													
Injuries:	injuries:			Hair:										
Clothing														
Place of Birt	h		Drug/Alcohol Use											
Related Cha	rges: Victi	m												
SMT:				Туре:				Locatio	n:				Active:	
S				. урс.				NCIC Lo					71001701	
Victim -	POI TO	E OFFICER						NCIC LO	JCII:					
		ATHON IAN			Sex:			DOB:			Age:	22		
no wat	11, 5010				Height:		508	Weight:	1	130	Eyes:	Green	+	
					Race:		500		_	.50	Ethnicity:		SPANIC	OR LATINO
Injuries:					Hair:	Brow	vn					-		
					Phone:						SSN:			
					Phone:						DL#:			
Clothing													_	
Place of Birt	h		Drug/Alcohol Use											
Dolottod Cha	race Vieti													
Related Cha	rges: vicu	III												
				_										
SMT:				Туре:				Location:				Active:		
								NCIC Lo	ocn:					
OTHER														

Property							
Relationship to Evidence	Belongs To						
Property Status	Property Class						
	,						
Property Description							
Property Description 2: 40MM BLU FOAM PROJECTILE FOUND ON GROUND NEAR SUSPECT							
Recovered Value	Property Location						
\$0.00	Property Education						
Evidence Item Number							
Hold Reason							
EVIDENCE							
Related Charges: Property							
Property							
Relationship to Evidence	Belongs To						
Property Status	Property Class						
Property Description							
3: GRY TULAMMO 7.62X39 RIFLE CASING FOUND O	N GROUND NEAR SUSPECT						
Color	Quantity	Property Value					
Gray	1.0000	\$0.00					
Recovered Value	Property Location						
\$0.00							
Evidence Item Number							
Hold Reason							
EVIDENCE							
Related Charges: Property							
Property							
Relationship to Evidence	Belongs To						
Property Status	Property Class						
Property Description							
4: SUSPECTS CLOTHING FOUND ON GROUND UNDER SUSPECT							
\$0.00	Property Location						

Evidence Item Number						
Hold Reason						
EVIDENCE						
Related Charges: Property						
Property						
Relationship to Evidence	Belongs To					
Property Status	Property Class					
Property Description						
5: SIL COLORED 40MM CASING "EXACT IMPACT" FO	UND IN GUTTER NEAR BPD UNIT 015					
Make	Model	Serial				
EXACT IMPACT	40 MM PART NO 6325					
Color	Quantity Property Value					
Silver	1.0000 \$0.00					
Recovered Value	Property Location					
\$0.00						
Evidence Item Number						
Hold Reason						
EVIDENCE						
Related Charges: Property						
Property						
Relationship to Evidence	Belongs To					
Property Status	Property Class					
Property Description						
6: GRY TULAMMO 7.62X39 RIFLE CASING FOUND OF	N SIDEWALK N OF SU BODY					
Make	Model	Serial				
TULAMMO	7.62X36					
Color	Quantity	Property Value				
Gray	1.0000	\$0.00				
Recovered Value	Property Location					
\$0.00						
Evidence Item Number						
Hold Reason						

EVIDENCE							
Related Charges: Property							
Property							
Relationship to Evidence	Belongs To						
Property Status	Property Class						
Property Description							
7: GRY TULAMMO 7.62X39 RIFLE CASING FOUND IN STREET NEAR SU BODY							
Make	Model	Serial					
TULAMMO	7.62X39						
Color	Quantity	Property Value					
Gray	1.0000	\$0.00					
Recovered Value	Property Location						
\$0.00							
Evidence Item Number	'						
Hold Reason							
EVIDENCE							
Related Charges: Property							
Property							
Relationship to Evidence	Belongs To						
Property Status	Property Class						
Property Description							
8: GRY TULAMMO 7.62X39 RIFLE CASING FOUND IN	I STREET NEAR SU BODY						
Make	Model	Serial					
TULAMMO	7.62X39						
Color	Quantity	Property Value					
Gray	1.0000	\$0.00					
Recovered Value	Property Location	'					
\$0.00							
Evidence Item Number							
Hold Reason							
EVIDENCE							
Related Charges: Property							

Property		
Relationship to Evidence	Belongs To	
Property Status	Property Class	
Property Description	'	
9: GRY TULAMMO 7.62X39 RIFLE CASING FOUND IN	N STREET S OF 19TH ST NEAR JEEP	
Make	Model	Serial
TULAMMO	7.62X39	
Color	Quantity	Property Value
Gray	1.0000	\$0.00
Recovered Value	Property Location	
\$0.00		
Evidence Item Number	'	
Hold Reason		
EVIDENCE		
Related Charges: Property		
Property		
Relationship to Evidence	Belongs To	
Property Status	Property Class	
Property Description		
10: GRY TULAMMO 7.62X39 RIFLE CASING FOUND	IN STREET S OF 19TH ST NEAR JEEP	
Make	Model Serial	
TULAMMO	7.62X39	
Color	Quantity	Property Value
Gray	1.0000	\$0.00
Recovered Value	Property Location	
\$0.00		
Evidence Item Number		
Hold Reason		
EVIDENCE		
Related Charges: Property		
Property		
Relationship to Evidence	Belongs To	
Property Status	Property Class	

Property Description			
11: SIL SPEER 9MM LUGER HANDGUN CASING FOU	ND ON SIDEWALK NW OF 19TH ST AND WA	SHINGTON ST	
Make	Model	Serial	
SPEER	9MM LUGER		
Color	Quantity	Property Value	
Silver	1.0000	\$0.00	
Recovered Value	Property Location		
\$0.00			
Evidence Item Number			
Hold Reason			
EVIDENCE			
Related Charges: Property			
Property			
Relationship to Evidence	Belongs To		
Property Status	Property Class	Property Class	
Property Description			
12: SIL SPEER 9MM LUGER HANDGUN CASING FOU	ND ON SIDEWALK NW OF 19TH ST AND WA	SHINGTON ST	
Make	Model	Serial	
SPEER	9MM LUGER		
Color	Quantity	Property Value	
Silver	1.0000	\$0.00	
Recovered Value	Property Location		
\$0.00			
Evidence Item Number			
Hold Reason			
EVIDENCE			
Related Charges: Property			
Property			
Relationship to Evidence	Belongs To		
Property Status	Property Class		
Property Description			
13: SIL SPEER 9MM LUGER HANDGUN CASING FOUND IN ROCKS NEAR SIDEWALK NW OF 19TH ST AND WASHINGTON ST			

		DR: GPD25-001455
Make	Model	Serial
SPEER	9MM LUGER	
Color	Quantity	Property Value
Silver	1.0000	\$0.00
Recovered Value	Property Location	
\$0.00		
Evidence Item Number		
Hold Reason		
EVIDENCE		
Related Charges: Property		
Property		
Relationship to Evidence	Belongs To	
Property Status	Property Class	
Property Description		
14: SIL SPEER 9MM LUGER HANDGUN CASING FOU	ND IN ROCKS NEAR SIDEWALK NW OF 19T	H ST AND WASHINGTON ST
Make	Model	Serial
SPEER	9MM LUGER	
Color	Quantity	Property Value
Silver	1.0000	\$0.00
Recovered Value	Property Location	
\$0.00		
Evidence Item Number		
Hold Reason		
EVIDENCE		
Related Charges: Property		
Property		
Relationship to Evidence	Belongs To	
Property Status	Property Class	
Property Status	Property Class	
Property Status Property Description	Property Class	
		H ST AND WASHINGTON ST
Property Description		H ST AND WASHINGTON ST Serial
Property Description 15: SIL SPEER 9MM LUGER HANDGUN CASING FOU	ND IN ROCKS NEAR SIDEWALK NW OF 19T	

Silver	1.0000	\$0.00	
Recovered Value	Property Location		
\$0.00			
Evidence Item Number			
Hold Reason			
EVIDENCE			
Related Charges: Property			
Property			
Relationship to Evidence	Belongs To		
Property Status	Property Class		
Property Description			
16: SIL SPEER 9MM LUGER HANDGUN CASING FOUND IN STREET ON 19TH ST N OF WASHINGTON ST			
Make	Model	Serial	
SPEER	9MM LUGER		
Color	Quantity	Property Value	
Silver	1.0000	\$0.00	
Recovered Value	Property Location		
\$0.00			
Evidence Item Number			
Hold Reason			
EVIDENCE			
Related Charges: Property			
Property			
Relationship to Evidence	Belongs To		
Property Status	Property Class		
Property Description			
17: SIL SPEER 9MM LUGER HANDGUN CASING FOUND IN STREET ON 19TH ST N OF WASHINGTON ST			
Make	Model	Serial	
SPEER	9MM LUGER		
Color	Quantity	Property Value	
Silver	1.0000	\$0.00	
Recovered Value	Property Location	Property Location	
\$0.00			

Evidence Item Number			
Hold Reason			
EVIDENCE			
Related Charges: Property			
Property			
Relationship to Evidence	Belongs To		
Property Status	Property Class		
Property Description			
18: SIL BLAZER 9MM LUGER HANDGUN CASING FOU	JND IN STREET ON 19TH ST N OF WASHING	GTON ST	
Make	Model	Serial	
BLAZER	9MM LUGER		
Color	Quantity	Property Value	
Silver	1.0000	\$0.00	
Recovered Value	Property Location		
\$0.00			
Evidence Item Number			
Hold Reason			
EVIDENCE			
Related Charges: Property			
Property			
Relationship to Evidence	Belongs To		
Property Status	Property Class		
Property Description			
19: SIL SPEER 9MM LUGER HANDGUN CASING FOUND IN STREET ON 19TH ST N OF WASHINGTON ST			
Make	Model	Serial	
SPEER	9MM LUGER		
Color	Quantity	Property Value	
Silver	1.0000	\$0.00	
Recovered Value	Property Location		
\$0.00			
Evidence Item Number			
Hold Reason			

EVIDENCE		
Related Charges: Property		
Property		
Relationship to Evidence	Belongs To	
Property Status	Property Class	
Property Description		
20: SIL SPEER 9MM LUGER HANDGUN CASING FOU	ND IN STREET ON 19TH ST N OF WASHING	TON ST
Make	Model	Serial
SPEER	9MM LUGER	
Color	Quantity	Property Value
Silver	1.0000	\$0.00
Recovered Value	Property Location	'
\$0.00		
Evidence Item Number	'	
Hold Reason		
EVIDENCE		
Related Charges: Property		
. ceases on a geory in spanish		
Property		
Relationship to Evidence Belongs To		
Property Status	Property Class	
Property Description		
21: SIL REM 223 FC 22 RIFILE CASING FOUND IN S	TREET ON 19TH ST N OF WASHINGTON ST	
Make	Model	Serial
REMINGTON	223 FC 22	
Color	Quantity	Property Value
Silver	1.0000	\$0.00
Recovered Value	Property Location	
\$0.00		
Evidence Item Number		
Hold Reason		
EVIDENCE		
Related Charges: Property		

Property			
Relationship to Evidence	Belongs To		
Property Status	Property Class		
Property Description			
22: SIL SPEER 9MM LUGER HANDGUN CASING FOU	ND IN STREET ON 19TH ST N OF WASHING	TON ST	
Make	Model	Serial	
SPEER	9MM LUGER		
Color	Quantity	Property Value	
Silver	1.0000	\$0.00	
Recovered Value	Property Location		
\$0.00			
Evidence Item Number			
Hold Reason			
EVIDENCE			
Related Charges: Property			
Property			
Relationship to Evidence	Belongs To		
Property Status	Property Class		
Property Description			
23: SIL SPEER 9MM LUGER HANDGUN CASING FOU	ND IN STREET ON 19TH ST N OF WASHING	TON ST	
Make	Model	Serial	
SPEER	9MM LUGER		
Color	Quantity	Property Value	
Silver	1.0000	\$0.00	
Recovered Value	Property Location		
\$0.00			
Evidence Item Number			
Hold Reason			
EVIDENCE			
Related Charges: Property			
Property			
Relationship to Evidence	Belongs To		
Property Status	Property Class		

Property Description		
24: SIL SPEER 9MM LUGER HANDGUN CASING FOU	ND IN STREET ON 19TH ST N OF WASHING	TON ST
Make	Model	Serial
SPEER	9MM LUGER	
Color	Quantity	Property Value
Silver	1.0000	\$0.00
Recovered Value	Property Location	
\$0.00		
Evidence Item Number		
Hold Reason		
EVIDENCE		
Related Charges: Property		
Property		
Relationship to Evidence	Belongs To	
Property Status	Property Class	
Property Description		
25: SIL SPEER 9MM LUGER HANDGUN CASING FOU	ND IN STREET ON 19TH ST N OF WASHING	TON ST
Make	Model	Serial
SPEER	9MM LUGER	
Color	Quantity	Property Value
Silver	1.0000	\$0.00
Recovered Value	Property Location	
\$0.00		
Evidence Item Number		
Hold Reason		
EVIDENCE		
Related Charges: Property		
Property		
Relationship to Evidence	Belongs To	
Property Status	Property Class	
Property Description		
26: STI SPEER 9MM LUGER HANDGUN CASING FOU	ND IN STREET ON 19TH ST N OF WASHING	TON ST

		DK: GI D25 001455
Make	Model	Serial
SPEER	9MM LUGER	
Color	Quantity	Property Value
Silver	1.0000	\$0.00
Recovered Value	Property Location	
\$0.00		
Evidence Item Number		
Hold Reason		
EVIDENCE		
Related Charges: Property		
Property		
Relationship to Evidence	Belongs To	
Property Status	Property Class	
Property Description		
27: SIL SPEER 9MM LUGER HANDGUN CASING FOUR	ND IN STREET ON 19TH ST N OF WASHING	TON ST
Make	Model	Serial
SPEER	9MM LUGER	
Color	Quantity	Property Value
Silver	1.0000	\$0.00
Recovered Value	Property Location	
\$0.00		
Evidence Item Number		
Hold Reason		
EVIDENCE		
Related Charges: Property		
Property		
Relationship to Evidence	Belongs To	
Property Status	Property Class	
Property Description		
28: SIL REM 223 FC 22 RIFLE CASING FOUND IN STREET ON 19TH ST N OF WASHINGTON ST		
Make	Model	Serial
REMINGTON	223 FC 22	
Color	Quantity	Property Value
	- "	

Silver	1.0000	\$0.00
Recovered Value	Property Location	
\$0.00		
Evidence Item Number	I	
Hold Reason		
EVIDENCE		
Related Charges: Property		
<u> </u>		
Property		
Relationship to Evidence	Belongs To	
Property Status	Property Class	
Property Description		
29: SIL SPEER 9MM LUGER HANDGUN CASING FOU	ND IN STREET ON 19TH ST N OF WASHING	TON ST
Make	Model	Serial
SPEER	9MM LUGER	
Color	Quantity	Property Value
Silver	1.0000	\$0.00
Recovered Value	Property Location	
\$0.00		
Evidence Item Number		
Hold Reason		
EVIDENCE		
Related Charges: Property		
Property		
Relationship to Evidence	Belongs To	
Property Status	Property Class	
Property Description		
30: SIL SPEER 9MM LUGER HANDGUN CASING FOUND IN STREET ON 19TH ST N OF WASHINGTON ST		
Make	Model	Serial
SPEER	9MM LUGER	
Color	Quantity	Property Value
Silver	1.0000	\$0.00
Recovered Value \$0.00	Property Location	
\$0.00		

Evidence Item Number		
Hold Reason		
EVIDENCE		
Related Charges: Property		
Property		
Relationship to Evidence	Belongs To	
Property Status	Property Class	
Property Description		
31: SIL REM 223 FC 22 RIFLE CASING FOUND IN ST	REET ON 19TH ST N OF WASHINGTON ST	
Make	Model	Serial
REMINGTON	223 FC 22	
Color	Quantity	Property Value
Silver	1.0000	\$0.00
Recovered Value	Property Location	
\$0.00		
Evidence Item Number		
Hold Reason		
EVIDENCE		
Related Charges: Property		
Property		
Relationship to Evidence	Belongs To	
Property Status	Property Class	
Property Description		
32: SIL REM 223 FC 22 RIFLE CASING FOUND IN ST	REET ON 19TH ST N OF WASHINGTON ST	
Make	Model	Serial
REMINGTON	223 FC 22	
Color	Quantity	Property Value
Silver	1.0000	\$0.00
Recovered Value	Property Location	
\$0.00		
Evidence Item Number		
Hold Reason		

EVIDENCE			
Related Charges: Property			
Property			
Relationship to Evidence	Belongs To		
Property Status	Property Class		
Property Description			
33: SIL REM 223 FC 22 RIFLE CASING FOUND IN ST	REET ON 19TH ST N OF WASHINGTON ST		
Make	Model	Serial	
REMINGTON	223 FC 22		
Color	Quantity	Property Value	
Silver	1.0000	\$0.00	
Recovered Value	Property Location		
\$0.00			
Evidence Item Number			
Hold Reason			
EVIDENCE			
Related Charges: Property			
Topact,			
Property Property			
Relationship to Evidence	Belongs To		
Property Status	Property Class		
	,		
Property Description			
34: SIL SPEER 9MM LUGER HANDGUN CASING FOUR	ND IN STREET ON 19TH ST NEAR BLK NISS.	AN SUV	
Make	Model	Serial	
SPEER	9MM LUGER		
Color	Quantity	Property Value	
Silver	1.0000	\$0.00	
Recovered Value	Property Location	1 000	
\$0.00	Property Location		
Evidence Item Number			
Hold Reason			
EVIDENCE			
Related Charges: Property			

Property		
Relationship to Evidence	Belongs To	
Property Status	Property Class	
Property Description		
35: SIL SPEER 9MM LUGER HANDGUN CASING FOU	ND IN STREET ON 19TH ST NEAR BLK NISS.	AN SUV
Make	Model	Serial
SPEER	9MM LUGER	
Color	Quantity	Property Value
Silver	1.0000	\$0.00
Recovered Value	Property Location	
\$0.00		
Evidence Item Number		
Hold Reason		
EVIDENCE		
Related Charges: Property		
Property		
Relationship to Evidence	Belongs To	
Property Status	Property Class	
Property Description		
36: SIL SPEER 9MM LUGER HANDGUN CASING FOU	ND IN STREET ON 19TH ST NEAR BLK NISS	AN SUV
Make	Model	Serial
SPEER	9MM LUGER	
Color	Quantity	Property Value
Silver	1.0000	\$0.00
Recovered Value	Property Location	
\$0.00		
Evidence Item Number		
Hold Reason		
EVIDENCE		
Related Charges: Property		
Property		
Relationship to Evidence	Belongs To	
Property Status	Property Class	

Property Description		
37: SIL SPEER 9MM LUGER HANDGUN CASING FOU	ND IN STREET ON 19TH ST UNDER BLK NIS	SSAN SUV
Make	Model	Serial
SPEER	9MM LUGER	
Color	Quantity	Property Value
Silver	1.0000	\$0.00
Recovered Value	Property Location	
\$0.00		
Evidence Item Number		
Hold Reason		
EVIDENCE		
Related Charges: Property		
Property		
Relationship to Evidence	Belongs To	
Property Status	Property Class	
Property Description		
38: GRY TULAMMO 7.62X39 RIFLE CASING FOUND	IN GRASS IN FRONT OF	
Make	Model	Serial
TULAMMO	7.62X39	
Color	Quantity	Property Value
Gray	1.0000	\$0.00
Recovered Value	Property Location	
\$0.00		
Evidence Item Number		
Hold Reason		
EVIDENCE		
Related Charges: Property		
Property		
Relationship to Evidence	Belongs To	
Property Status	Property Class	
Property Description		
39: UNSPENT SPEER 9MM LUGER HANDGUN ROUND	FOUND IN GRASS IN FRONT OF	

		DK: GPD23-001433
Make	Model	Serial
SPEER	9MM LUGER	
Color	Quantity	Property Value
	1.0000	\$0.00
Recovered Value	Property Location	
\$0.00		
Evidence Item Number		
Hold Reason		
EVIDENCE		
Related Charges: Property		
Property		
Relationship to Evidence	Belongs To	
Property Status	Property Class	
Property Description		
40: SIL SPEER 9MM LUGER HANDGUN CASING FOU	ND IN GRASS IFO	IISSAN SUV
Make	Model	Serial
SPEER	9MM LUGER	
Color	Quantity	Property Value
Silver	1.0000	\$0.00
Recovered Value	Property Location	
\$0.00	0.00	
Evidence Item Number		
Hold Reason		
EVIDENCE		
Related Charges: Property		
Property		
Relationship to Evidence	Belongs To	
Property Status	Property Class	
Property Description		
projectile from front bedroom at		
Recovered Value	Property Location	
\$0.00		
40.00		

Related Charges: Property		
Property		
Relationship to Evidence	Belongs To	
Property Status	Property Class	
Property Description		
projectile from upstairs bathroom		
Recovered Value	Property Location	
\$0.00		
Evidence Item Number		
Related Charges: Property		
Property		
Relationship to Evidence	Belongs To	
Property Status	Property Class	
Property Description		
projectile from between window panes		
Recovered Value	Property Location	
\$0.00		
Evidence Item Number		
Related Charges: Property		
Property		
Relationship to Evidence	Belongs To	
Property Status	Property Class	
Property Description		
Projectile from inside home at		
Recovered Value	Property Location	
\$0.00		
Evidence Item Number		

Related Charges: Property		
Property		
Relationship to Evidence	Belongs To	
Property Status	Property Class	
Property Description		
USB drive of video from		
Recovered Value	Property Location	
\$0.00		
Evidence Item Number		
Related Charges: Property		
Property		
Relationship to Evidence	Belongs To	
Property Status	Property Class	
	OTHER	
Property Description		
Right Sock - Removed from suspect during autopsy		
Color	Quantity	Property Value
	1.0000	\$0.00
Recovered Value	Property Location	
\$0.00		
Evidence Item Number		
Hold Reason		
EVIDENCE		
Related Charges: Property		
Property	operty	
Relationship to Evidence	Belongs To	
Property Status	Property Class	
	OTHER	
Property Description		
Left Sock - removed from suspect during autopsy		
Color	Quantity	Property Value
Color	Quantity 1.0000	\$0.00

\$0.00		
Evidence Item Number		
Hold Reason		
EVIDENCE		
Related Charges: Property		
Property		
Relationship to Evidence	Belongs To	
Property Status	Property Class	
	OTHER	
Property Description		
Projectile from Left Back of Juker, Macey J		
Recovered Value	Property Location	
\$0.00		
Evidence Item Number		
Hold Reason		
EVIDENCE		
Related Charges: Property		
Property		
Relationship to Evidence	Belongs To	
Property Status	Property Class	
	OTHER	
Property Description		
Projectile from Left Buttocks of Juker, Macey J		
Recovered Value	Property Location	
\$0.00		
Evidence Item Number		
Related Charges: Property		
Property		
Property Relationship to Evidence	Belongs To	
	Belongs To	
	Belongs To Property Class	
Relationship to Evidence		

Projectile from Left Shoulder of Juker, Macey J		
Recovered Value	Property Location	
\$0.00		
Evidence Item Number		
Hold Reason		
EVIDENCE		
Related Charges: Property		
Property		
Relationship to Evidence	Belongs To	
Property Status	Property Class	
	OTHER	
Property Description		
Projectile from Head of Juker, Macey J		
Recovered Value	Property Location	
\$0.00		
Evidence Item Number		
Hold Reason		
EVIDENCE		
Related Charges: Property		
Property		
Relationship to Evidence	Belongs To	
Property Status	Property Class	
	OTHER	
Property Description		
Projectile from Right Abdomen of Juker, Macey J		
Recovered Value	Property Location	
\$0.00		
Evidence Item Number		
Hold Reason		
EVIDENCE		
Related Charges: Property		
Property		

Relationship to Evidence	Belongs To	
Property Status	Property Class	
	OTHER	
Property Description		
Projectile from Stomach of Juker, Macey J		
Recovered Value	Property Location	
\$0.00		
Evidence Item Number		
Hold Reason		
EVIDENCE		
Related Charges: Property		
Property		
Relationship to Evidence	Belongs To	
Property Status	Property Class	
	OTHER	
Property Description		
Projectile from Spine of Juker, Macey J		
Recovered Value	Property Location	
\$0.00		
Evidence Item Number		
Hold Reason		
EVIDENCE		
Related Charges: Property		
Property		
Relationship to Evidence	Belongs To	
Property Status	Property Class	
	OTHER	
Property Description		
Projectile from Deep Left Back of Juker, Macey J		
Recovered Value	Property Location	
\$0.00		
Evidence Item Number		
Hold Reason		

EVIDENCE		
Related Charges: Property		
Property		
Relationship to Evidence	Belongs To	
Property Status	Property Class	
	OTHER	
Property Description		
Fragments from Left Chest of Juker, Macey J		
Recovered Value	Property Location	
\$0.00		
Evidence Item Number		
Hold Reason		
EVIDENCE		
Related Charges: Property		
Property		
Relationship to Evidence	Belongs To	
Property Status	Property Class	
	OTHER	
Property Description		
Fragment from Left Lateral Chest of Juker, Macey J		
Recovered Value	Property Location	
\$0.00		
Evidence Item Number		
Hold Reason		
EVIDENCE		
Related Charges: Property		
Property		
Relationship to Evidence	Belongs To	
Property Status	Property Class	
	OTHER	
Property Description		
Fragment from Right Pectoralis of Juker, Macey J		
Recovered Value Property Location		
\$0.00		

Evidence Item Number		
Hold Reason		
EVIDENCE		
Related Charges: Property		
Property		
Relationship to Evidence	Belongs To	
Property Status	Property Class	
	OTHER	
Property Description		
Fragments from Head of Juker, Macey J		
Recovered Value	Property Location	
\$0.00		
Evidence Item Number		
Hold Reason		
EVIDENCE		
Related Charges: Property		
Property		
Relationship to Evidence	Belongs To	
Property Status	Property Class	
	OTHER	
Property Description		
Fragment from Peritoneum of Juker, Macey J		
Recovered Value	Property Location	
\$0.00		
Evidence Item Number		
Hold Reason		
EVIDENCE		
Related Charges: Property		
Property		
Relationship to Evidence	Belongs To	
Property Status	Property Class	
	OTHER	
Property Description		

Fragment from Right Chest of Juker, Macey J						
Recovered Value	Property Location					
\$0.00						
Evidence Item Number						
Hold Reason						
EVIDENCE						
Related Charges: Property						
Property						
Relationship to Evidence	Belongs To					
Property Status	Property Class					
	OTHER					
Property Description						
Gunshot Residue Kit collected from Juker, Macey J						
Recovered Value	Property Location					
\$0.00						
Evidence Item Number						
Hold Reason						
EVIDENCE						
Related Charges: Property						
Property						
Relationship to Evidence	Belongs To					
Property Status	Property Class					
	OTHER					
Property Description	'					
R Handbag from Juker, Macey J						
Recovered Value	Property Location					
\$0.00						
Evidence Item Number						
Hold Reason						
EVIDENCE						
Related Charges: Property						
Property						

Relationship to Evidence	Belongs To					
Property Status	Property Class					
	OTHER					
Property Description						
L Handbag from Juker, Macey J						
Recovered Value	Property Location					
\$0.00						
Evidence Item Number						
Hold Reason						
EVIDENCE						
Related Charges: Property						
Property						
Relationship to Evidence	Belongs To					
Property Status	Property Class					
	OTHER					
Property Description						
Body Bag Lock #069343						
Make	Model	Serial				
		069343				
Recovered Value	Property Location					
\$0.00						
Evidence Item Number						
Hold Reason						
EVIDENCE						
Related Charges: Property						
Property						
Relationship to Evidence	Belongs To					
Property Status	Property Class					
	FIREARMS/AMMUNITION					
Property Description						
Magazine from Rifle - 24 rounds						
Recovered Value	Property Location					
\$0.00						
Evidence Item Number						

Related Charges: Property							
Property							
Relationship to Evidence	Belongs To						
Property Status	Property Class						
	FIREARMS/AMMUNITION						
Property Description							
Round from Chamber of Officer Sousa's rifle							
Recovered Value	Property Location						
\$0.00							
Evidence Item Number							
Hold Reason							
EVIDENCE							
Related Charges: Property							
Property							
Relationship to Evidence	Belongs To						
Property Status	Property Class						
	FIREARMS/AMMUNITION						
Property Description							
Round from the chamber of Officer Fiddler's Glock G	17						
Recovered Value	Property Location						
\$0.00							
Evidence Item Number							
Hold Reason							
EVIDENCE							
Related Charges: Property							
and the state of t							
Property							
Relationship to Evidence	Belongs To						
Property Status	Property Class						
	FIREARMS/AMMUNITION						
Property Description							
Magazine from Officer Fiddler's Glock G17, containing	ng 17 rounds, collected by ACSO Trejo						
Recovered Value	Property Location						
	Property Education						
\$0.00	Property Eccasion						

Evidence Item Number							
Hold Reason							
EVIDENCE							
Related Charges: Property							
Property							
Relationship to Evidence	Belongs To						
Property Status	Property Class						
	FIREARMS/AMMUNITION						
Property Description							
2 Magazines from Ofcr Fiddler: 1 w/4 rounds, 1 w/1	7 rounds, collected by ACSO Trejo						
Recovered Value	Property Location						
\$0.00							
Evidence Item Number							
Hold Reason							
EVIDENCE							
Related Charges: Property							
Property							
Relationship to Evidence	Belongs To						
Property Status	Property Class						
FIREARMS/AMMUNITION							
Property Description							
Magazine with 11 rounds from Ofcr Rogers' G17 pist	tol, collected by ACSO Trejo						
Recovered Value	Property Location						
\$0.00							
Evidence Item Number							
Hold Reason							
EVIDENCE							
Related Charges: Property							
Property							
Relationship to Evidence	Belongs To						
Property Status	Property Class						
	FIREARMS/AMMUNITION						
Property Description							

Chambered round from Ofcr Rogers' pistol, collected by ACSO Trejo						
Recovered Value	Property Location					
\$0.00						
Evidence Item Number						
Hold Reason						
EVIDENCE						
Related Charges: Property						
Property						
Relationship to Evidence	Belongs To					
Property Status	Property Class					
	FIREARMS/AMMUNITION					
Property Description						
2 magazines with 17 rounds each, from Ofcr Rogers	, collected by ACSO Trejo					
Recovered Value	Property Location					
\$0.00						
Evidence Item Number						
Hold Reason						
EVIDENCE						
Related Charges: Property						
Property						
Relationship to Evidence	Belongs To					
Property Status	Property Class					
FIREARMS/AMMUNITION						
Property Description						
Chambered round from Sgt Pietrzak's G17 pistol, co	llected by ACSO Trejo					
Recovered Value	Property Location					
\$0.00						
Evidence Item Number						
Hold Reason						
EVIDENCE						
Related Charges: Property						
Property						

Relationship to Evidence	Belongs To					
Property Status	Property Class					
	FIREARMS/AMMUNITION					
Property Description						
Magazine with 17 rounds from Sgt Pietrzak's G17 pi	stol, collected by ACSO Trejo					
Recovered Value	Property Location					
\$0.00						
Evidence Item Number						
Hold Reason						
EVIDENCE						
Related Charges: Property						
Property						
Relationship to Evidence	Belongs To					
Property Status	Property Class					
	FIREARMS/AMMUNITION					
Property Description						
2 magazines: 1 with 17 rounds, 1 with 12 rounds, co	ollected by ACSO Trejo					
Recovered Value	Property Location					
\$0.00						
Evidence Item Number						
Hold Reason						
EVIDENCE						
Related Charges: Property						
Property						
Relationship to Evidence	Belongs To					
Property Status	Property Class					
FIREARMS/AMMUNITION						
Property Description						
Chambered round from Ofcr Pollard's pistol, collected	Chambered round from Ofcr Pollard's pistol, collected by MPD Wear					
Recovered Value	Property Location					
\$0.00						
Evidence Item Number						
Hold Reason						

Received the Evidence Received to Evidence Received Value Received Received Value	EVIDENCE						
Relationship to Evidence Belongs To Property Status Property Class FIREARMS/AMMUNITION Property Description Magazine w/17 rounds from Ofcr Pollard's G17 pistol, collected by MPD Wear Recovered Value Property Location St.0.00 Evidence Item Number Holds Reason FVIDENCE Related Changes: Property Relationship to Evidence Property Status Property Status Property Class FIREARMS/AMMUNITION Property Status Property Class FIREARMS/AMMUNITION Property Description 2 magazines: 1 with 15 rounds, 1 with 17 rounds, collected by MPD Wear Recovered Value Property Units Recovered Value Property Location St.0.00 Evidence Item Number Evidence Item Number Evidence Item Number Evidence Item Number	Related Charges: Property						
Relationship to Evidence Belongs To Property Status Property Class FIREARMS/AMMUNITION Property Class FIREARMS/AMMUNITION Magazine w/17 rounds from Ofcr Pollard's G17 pistol, collected by MPD Wear Recovered Value Property Location 8.0.00 Evidence Item Number Holds Reason EVIDENCE Related Changes: Property Property Relationship to Evidence Property Status Property Status Property Class FIREARMS/AMMUNITION Property Status Property Status Property Description 2 magazines: 1 with 15 rounds, 1 with 17 rounds, collected by MPD Wear Recovered Value Property Location St. 0.00 Evidence Item Number							
Property Status Property Class FREAMS/AMMUNITION Property Description Magazine w/17 rounds from Ofcr Pollard's G17 pistol, collected by MPD Wear Recovered Value Property Location 50.00 Evidence Rem Number Hold Reason EVIDENCE Related Charges Property Property Relationship to Evidence Property Status Property Class FIREARMS/AMMUNITION Property Status Property Class FIREARMS/AMMUNITION Property Description 2 magazines: 1 with 15 rounds, 1 with 17 rounds, collected by MPD Wear Recovered Value Property Location 50.00 Evidence Rem Number EVIDENCE Related Charges: Property Recovered Value Property Location Evidence Rem Number EVIDENCE Related Charges: Property	Property						
FIREARMS/AMMUNITION Property Description Magazine w/17 rounds from Ofcr Pollard's G17 pistol, collected by MPD Wear Recovered Value Property Location Evidence Item Number Hold Reason EVIDENCE Related Charges: Property Property Relationship to Evidence Property Status Property Class FIREARMS/AMMUNITION Property Description 2 magazines: 1 with 15 rounds, 1 with 17 rounds, collected by MPD Wear Recovered Value Property Location Eddence Item Number Hold Reason Evidence Item Number FIREARMS/AMMUNITION Property Description 2 magazines: 1 with 15 rounds, 1 with 17 rounds, collected by MPD Wear Recovered Value Property Location Eddence Item Number Hold Reason Evidence Item Number Related Charges: Property	Relationship to Evidence	Belongs To					
FIREARMS/AMMUNITION Property Description Magazine w/17 rounds from Ofcr Pollard's G17 pistol, collected by MPD Wear Recovered Value Property Location Evidence Item Number Hold Reason EVIDENCE Related Charges: Property Property Relationship to Evidence Property Status Property Class FIREARMS/AMMUNITION Property Description 2 magazines: 1 with 15 rounds, 1 with 17 rounds, collected by MPD Wear Recovered Value Property Location Eddence Item Number Hold Reason Evidence Item Number FIREARMS/AMMUNITION Property Description 2 magazines: 1 with 15 rounds, 1 with 17 rounds, collected by MPD Wear Recovered Value Property Location Eddence Item Number Hold Reason Evidence Item Number Related Charges: Property							
Property Description Magazine w/17 rounds from Ofcr Pollard's G17 pistol, collected by MPD Wear Recovered Value Property Location 5.0.00 Evidence Item Number Hold Reason EVTDENCE Related Charges: Property Relationship to Evidence Belongs To Property Status Property Class FIREARMS/AMMUNITION Property Description 2 magazines: 1 with 15 rounds, 1 with 17 rounds, collected by MPD Wear Recovered Value Property Location Evidence Item Number Hold Reason Evidence Item Number Recovered Value Property Class FIREARMS/AMMUNITION Property Description 2 magazines: 1 with 15 rounds, 1 with 17 rounds, collected by MPD Wear Recovered Value Property Location Evidence Item Number Hold Reason Evidence Item Number	Property Status	Property Class					
Magazine w/17 rounds from Ofcr Pollard's G17 pistol, collected by MPD Wear Recovered Value Property Location \$0.00 Evidence Item Number Hold Reason EVIDENCE Related Charges: Property Relationship to Evidence Property Status Property Class FIREARMS/AMMUNITION Property Description 2 magazines: 1 with 15 rounds, 1 with 17 rounds, collected by MPD Wear Recovered Value Property Location Evidence Item Number Hold Reason Evidence Item Number Recovered Value Property Location Evidence Item Number Hold Reason EVIDENCE Related Charges: Property Related Charges: Property Response Property Location Evidence Item Number Recovered Value Property Location Evidence Item Number Recovered Value Property Location Evidence Item Number Related Charges: Property Related Charges: Property		FIREARMS/AMMUNITION					
Recovered Value Property Location \$0.00 Evidence Item Number Hold Reason EVIDENCE Related Charges: Property Property Relationship to Evidence Belongs To Property Status Property class FIREARMS/AMMUNITION Property Description 2 magazines: 1 with 15 rounds, 1 with 17 rounds, collected by MPD Wear Recovered Value Property Location \$0.00 Evidence Item Number Hold Reason EVIDENCE Related Charges: Property Relationship to Evidence Belongs To FIREARMS/AMMUNITION Property Description 2 magazines: 1 with 15 rounds, 1 with 17 rounds, collected by MPD Wear Recovered Value Property Location \$0.00 Evidence Item Number	Property Description						
\$0.00 Evidence Item Number Hold Reason EVIDENCE Related Charges: Property Property Relationship to Evidence Belongs To Property Status Property Status Property Class FIREARMS/AMMUNITION Property Description 2 magazines: 1 with 15 rounds, 1 with 17 rounds, collected by MPD Wear Recovered Value Property Location \$0.00 Evidence Item Number Hold Reason EVIDENCE Related Charges: Property	Magazine w/17 rounds from Ofcr Pollard's G17 pisto	ol, collected by MPD Wear					
Evidence Item Number Hold Reason EVIDENCE Related Charges: Property Property Relationship to Evidence Belongs To Property Status Property Class FIREARMS/AMMUNITION Property Description 2 magazines: 1 with 15 rounds, 1 with 17 rounds, collected by MPD Wear Recovered Value Property Location \$0.00 Evidence Item Number EVIDENCE Related Charges: Property	Recovered Value	Property Location					
Hold Reason EVIDENCE Related Charges: Property Property Relationship to Evidence Belongs To Property Status Property Class FIREARMS/AMMUNITION Property Description 2 magazines: 1 with 15 rounds, 1 with 17 rounds, collected by MPD Wear Recovered Value Property Location \$0.00 Evidence Item Number Hold Reason EVIDENCE Related Charges: Property	\$0.00						
EVIDENCE Related Charges: Property Property Relationship to Evidence Belongs To Property Status Property Class FIREARMS/AMMUNITION Property Description 2 magazines: 1 with 15 rounds, 1 with 17 rounds, collected by MPD Wear Recovered Value Property Location \$0.00 Evidence Item Number Hold Reason EVIDENCE Related Charges: Property	Evidence Item Number						
EVIDENCE Related Charges: Property Property Relationship to Evidence Belongs To Property Status Property Class FIREARMS/AMMUNITION Property Description 2 magazines: 1 with 15 rounds, 1 with 17 rounds, collected by MPD Wear Recovered Value Property Location \$0.00 Evidence Item Number Hold Reason EVIDENCE Related Charges: Property							
EVIDENCE Related Charges: Property Property Relationship to Evidence Belongs To Property Status Property Class FIREARMS/AMMUNITION Property Description 2 magazines: 1 with 15 rounds, 1 with 17 rounds, collected by MPD Wear Recovered Value Property Location \$0.00 Evidence Item Number Hold Reason EVIDENCE Related Charges: Property	Hold Descen						
Related Charges: Property Property Relationship to Evidence Belongs To Property Status Property Class FIREARMS/AMMUNITION Property Description 2 magazines: 1 with 15 rounds, 1 with 17 rounds, collected by MPD Wear Recovered Value Property Location \$0.00 Evidence Item Number Hold Reason EVIDENCE Related Charges: Property							
Property Relationship to Evidence Belongs To Property Status Property Class FIREARMS/AMMUNITION Property Description 2 magazines: 1 with 15 rounds, 1 with 17 rounds, collected by MPD Wear Recovered Value Property Location \$0.00 Evidence Item Number EVIDENCE Related Charges: Property	-						
Relationship to Evidence Belongs To Property Status Property Class FIREARMS/AMMUNITION Property Description 2 magazines: 1 with 15 rounds, 1 with 17 rounds, collected by MPD Wear Recovered Value Property Location \$0.00 Evidence Item Number Hold Reason EVIDENCE Related Charges: Property	Related Charges: Property						
Relationship to Evidence Belongs To Property Status Property Class FIREARMS/AMMUNITION Property Description 2 magazines: 1 with 15 rounds, 1 with 17 rounds, collected by MPD Wear Recovered Value Property Location \$0.00 Evidence Item Number Hold Reason EVIDENCE Related Charges: Property	Survey state						
Property Status Property Class FIREARMS/AMMUNITION Property Description 2 magazines: 1 with 15 rounds, 1 with 17 rounds, collected by MPD Wear Recovered Value Property Location \$0.00 Evidence Item Number Fividence Item Number EVIDENCE Related Charges: Property		Delawa Ta					
FIREARMS/AMMUNITION Property Description 2 magazines: 1 with 15 rounds, 1 with 17 rounds, collected by MPD Wear Recovered Value Property Location \$0.00 Evidence Item Number Hold Reason EVIDENCE Related Charges: Property	Relationship to Evidence	Belongs to					
FIREARMS/AMMUNITION Property Description 2 magazines: 1 with 15 rounds, 1 with 17 rounds, collected by MPD Wear Recovered Value Property Location \$0.00 Evidence Item Number Hold Reason EVIDENCE Related Charges: Property							
Property Description 2 magazines: 1 with 15 rounds, 1 with 17 rounds, collected by MPD Wear Recovered Value Property Location \$0.00 Evidence Item Number Hold Reason EVIDENCE Related Charges: Property							
2 magazines: 1 with 15 rounds, 1 with 17 rounds, collected by MPD Wear Recovered Value Property Location \$0.00 Evidence Item Number Hold Reason EVIDENCE Related Charges: Property		FIREARMS/AMMUNITION					
Recovered Value Property Location \$0.00 Evidence Item Number Hold Reason EVIDENCE Related Charges: Property							
\$0.00 Evidence Item Number Hold Reason EVIDENCE Related Charges: Property	2 magazines: 1 with 15 rounds, 1 with 17 rounds, co	ollected by MPD Wear					
Evidence Item Number Hold Reason EVIDENCE Related Charges: Property	Recovered Value	Property Location					
Hold Reason EVIDENCE Related Charges: Property	\$0.00						
EVIDENCE Related Charges: Property	Evidence Item Number						
EVIDENCE Related Charges: Property							
Related Charges: Property	Hold Reason						
	EVIDENCE						
Property	Related Charges: Property						
Property							
	Property						
Relationship to Evidence Belongs To	Relationship to Evidence	Belongs To					
Property Status Property Class	Property Status	Property Class					
FIREARMS/AMMUNITION		FIREARMS/AMMUNITION					
Property Description	Property Description						
Magazine with 23 rounds from FN15 rifle collected from Sgt Rush by ACSO Trejo	Magazine with 23 rounds from FN15 rifle collected for	rom Sgt Rush by ACSO Trejo					
Recovered Value Property Location							
\$0.00	\$0.00						

Evidence Item Number	
Hold Reason	
EVIDENCE	
Related Charges: Property	
Property	
Relationship to Evidence	Belongs To
Property Status	Property Class
	FIREARMS/AMMUNITION
Property Description	
Chambered round from Sgt Rush's FN15 rifle, collect	ted by ACSO Trejo
Recovered Value	Property Location
\$0.00	
Evidence Item Number	
Hold Reason	
EVIDENCE	
Related Charges: Property	
Property	
Relationship to Evidence	Belongs To
Property Status	Property Class
	OTHER
Property Description	
Autopsy Photographs of Juker, Macey J from Ada Co	Coroner's Office
Recovered Value	Property Location
\$0.00	
Evidence Item Number	
Hold Reason	
EVIDENCE	
Related Charges: Property	

Gun								
Gun Class:		Gun Status:						
FIREARMS		SEIZED						
Gun Description:								
1: RUSSIAN MADE A	SSAULT RIFLE FOUND NE	AR MACEY AT SCEN	IE					
Gun Type:	Gun Make:	Gun Model:	Gun Caliber:	Gauge:		Gun Finish:		
RIFLE	IZHMASH	SAIGA	7.62X39					
Barrel Length:	Serial Number:	Value:	Value:					
	H09185170T	\$1.00						
Recovered Date:		Recovered Value:			Related To:			
				0				
Related Charges: Gun								
Gun								
Gun Class:		Gun Status:						
FIREARMS								
Gun Description:								
FN15 rifle from BPD	Ofcr Sousa & collected by	ACSO Det Trejo						
Gun Type:	Gun Make:	Gun Model:	Gun Caliber:	Gauge:		Gun Finish:		
RIFLE		FN15	.223					
Barrel Length:	Serial Number:	Value:						
	FNA020104	\$0.00						
Recovered Date:		Recovered Value:			Related To:			
				0				
Related Charges: Gun								
Gun								
Gun Class:		Gun Status:						
FIREARMS								
Gun Description:								
Glock G17, collected	from Officer Fiddler, by A	CSO Trejo						
Gun Type:	Gun Make:	Gun Model: Gun Caliber: Gauge:				Gun Finish:		
HANDGUN	GLOCK INC - AU	G17	9mm		BLUE STEEL			
Barrel Length:	Serial Number:	Value:						
	BTNE835	\$0.00						
Recovered Date:		Recovered Value:			Related To:			
		0						
Related Charges: Gun								

Gun									
Gun Class:		Gun Status:	Gun Status:						
FIREARMS									
Gun Description:									
Glock G17 collected	from Ofcr Rogers by ACSO) Trejo							
Gun Type:	Gun Make:	Gun Model:	Gun Caliber:	Gauge:		Gun Finish:			
HANDGUN	GLOCK INC - AU	G17	9mm			BLUE STEEL			
Barrel Length:	Serial Number:	Value:	Value:						
	BWRH880	\$0.00							
Recovered Date:		Recovered Value:			Related To:				
				0					
Related Charges: Gun									
Gun									
Gun Class:		Gun Status:							
FIREARMS									
Gun Description:									
Glock G17 pistol coll	ected from Sgt Pietrzak b	y ACSO Trejo							
Gun Type:	Gun Make:	Gun Model:	Gun Caliber:	Gauge:		Gun Finish:			
HANDGUN	GLOCK INC - AU	G17	G17 9mm			BLUE STEEL			
Barrel Length:	Serial Number:	Value:							
	BTNE829	\$0.00							
Recovered Date:		Recovered Value: Related To:							
Related Charges: Gun									
Gun									
Gun Class:		Gun Status:							
FIREARMS									
Gun Description:									
	ected from Ofcr Pollard b								
Gun Type:	Gun Make:	Gun Model: Gun Caliber: Gauge:				Gun Finish:			
HANDGUN	GLOCK INC - AU	G17	9mm		BLUE STEEL				
Barrel Length:	Serial Number:	Value:							
	BWRH864	\$0.00							
Recovered Date:		Recovered Value:			Related To:				
				0					
Related Charges: Gun									

Gun							
Gun Class:		Gun Status:	Gun Status:				
FIREARMS							
Gun Description:							
FN15 rifle collected	from Sgt Rush by ACSO Tr	ejo					
Gun Type:	Gun Make:	Gun Model:	Gun Model: Gun Caliber: Gauge: Gun Finish:				
RIFLE		FN15 .223					
Barrel Length:	Serial Number:	Value:					
	FNGR000519	\$0.00					
Recovered Date:		Recovered Value: Related To:					
				0			
Related Charges: Gun							

Narrative							
Audio Recording		PPI		Photos Taken		Digital Tape	
Officer Rosen, A (GP1344)							
Supplemental Report							

**INVESTIGATOR ASSIGNMENT**;

On July 27th, 2023, I was notified about an officer involved shooting the previous evening involving members of the Boise Police Department and the Ada County Critical Incident Taskforce was activated with Garden City Police Department serving as the lead agency.
 :

Sgt. Domeny requested my assistance drafting a search warrant for the suspects address and residence of in Boise, Ada County, Idaho. The search warrant was granted under seal by Judge Strong.

I brought the warrant to the address and CITF investigators entered the property to conduct a search for evidence related to the warrant. Numerous items of evidence were seized by Meridian Police Department CIFT investigators at retained at Meridian Police Department.

These items of note were recovered including:

- (1) Glock 22 GN4 pistol in .40 caliber with a serial number of TLV258.
- (1) Comarron Arms revolber in .22LR caliber with a serial number of U64744.
- (1) Colt .357 caliber revolver with a serial number of 13820.

•

• 7.9 grams of unknown brown/black substance

• 352 grams of unknown yellow waxy substance in a jar

• (1) Apple iPhone

:

See the property invoice related to Meridian Police Department case number 2023-00004787 by C. Boyes for the full list.

I stood by while the items were collected and assisted in leaving a copy of the search warrant on a weight bench within the residence.

&#13:

Once the search was completed investigators left the residence and I removed crime scene tape from around the area. The residence was turned over to family members by Sgt. Dozier.


The search warrant return was sent back August 1st, 2023.

:

Nothing further.

--//--

Officer Signature



Narrative State of the Control of th									
Audio Recording		PPI		Photos Taken		Digital Tape			
Officer	Officer Lythgoe, A (GP1251)								
Supplemental Report									

On July 28, 2023, at approximately 2048 hours, Garden City officers were dispatched to an injury crash at the intersection of Chinden and Kent.
 :

During the investigation, a male subject (later verbally identified as told me that he was involved in the Boise Police shooting that occurred a couple of days prior and he heard that Garden City Police were investigating the call. I confirmed that our detectives were handling the case.
 :

stated that his vehicle was hit by gunfire several times. The vehicle was processed but he found another spent round inside his vehicle. He showed me a tin with the bullet inside. I had him pour the bullet into a latex glove that I had on my person. He stated that he found the round on the passenger side floorboard. He did not know exactly where it came from \$\cdot \pi\$13; \$\cdot \pi\$13:

I told him that I would let our detectives know that he found another round and that they would contact him at a later time.

:

I booked the spent round into Evidence.

:

No further.

&#13;

Note: This report was orginally written under DR 2023-001435. It was copied and pasted over. Evidence was moved by Evidence Technician Mitchell.

Officer Signature

Narrative State of the Control of th										
Audio Recording		PPI		Photos Taken		Digital Tape				
Officer	Officer Faulkner, T (GP1331)									
Supplemental Report										

Supplemental Report

On July 26th, 2023, at 2254 hours, I responded to the area of 19th St. & Washington in Boise to assist Boise City Officers due to gun shots being fired (called out over the radio by Officers).

I parked my patrol vehicle on 19th St. just south of Washington and north of the alleyway to block any incoming traffic. I assisted on the scene by putting up crime scene tape within a 2-3 block radius. I was cleared from the scene at approximately 2337 hours.

Nothing further.

Officer Signature

Narrative Narrative														
Audio Recording		PPI		Photos Taken		Digital Tape								
Officer	Officer Mitchell, L (GP1493)													
Supplemental Report														

CRIMINAL INVESTIGATIONS UNIT SUPPLMENTAL REPORT

At 2308 hours on Wednesday, July 26, 2023, I received a call from CIU Sgt. Domeny requesting that I respond to the station in relation to an officer involved shooting that had just occurred. He advised that the incident involved Boise Police Department personnel and that Garden City Police would be the lead investigative agency.

I responded to the station where I gathered equipment and prepared for a response. I was soon joined by GCPD CSI Vargas who was also called out to assist with processing the scene. We were instructed to wait at the station to attend a pending incident briefing. Prior to the start of the briefing, Ada County Sheriff's Office Crime Lab personnel CSI Lori Kidwell, and CSI Heather Campbell arrived to assist and sit in on the briefing.

During the briefing, we received some preliminary information relating to the incident and that there were approximately six law enforcement officers involved. We also learned that the suspect was deceased and still on scene near the intersection of 19th Street and Washington Street in Boise, Idaho. Once the briefing was concluded, CSI Vargas and I drove to the scene.

CSI Vargas and I arrived on scene at 19th Street and Washington St, Boise at 0058 hours on Thursday, July 27, 2003. We were joined by ACSO CSI Kidwell and ACSO CSI Campbell who each drove separate vehicles. We met up with GCPD Sgt. O'Gorman and BPD Sgt. Shofner who were on scene prior to our arrival.

GCPD Sgt. O'Gorman then provided us with a walk-through of the scene. He directed our attention to several white tented cards scattered throughout the scene. Sgt. O'Gorman stated the tented cards were placed next to casings found throughout the scene that had been identified prior to our arrival. As we walked east on Washington St., we were directed to the deceased body of a partially clothed male laying in the street, the body was surrounded by medical waste from emergency personnel. There was a white sheet propped up by two traffic cones which was constructed by officers and positioned near the body as a privacy screen. There was a blood trail leading from the body to a rifle

lying in the street several feet away. We were advised that a K9 asset was deployed which had dragged the male from where the rifle was, to his current spot in the roadway.

Sgt. O'Gorman also pointed out that several homes and vehicles were struck by bullets, but due to the darkness it was hard to tell which ones or how many. CSI Vargas would photo document defects once there was sufficient daylight.

Initial CSI Assignments: ACSO CSI Campbell was assigned with taking overall crime scene photos to include the area of 19th Street and Washington St, with ACSO CSI Kidwell assisting. GCPD CSI Vargas was assigned to take detailed scene photos of the same area to include items of evidence and involved homes and vehicles. While the initial photos were being taken, I continued the search of the scene for additional items of evidence that had not already been identified.

Once the photos were completed, we walked the scene, and I placed yellow tented evidence markers next to each item identified to be collected. Since the rifle lying on the street (evidence marker #1) had not been moved or cleared, I decided that it be immediately documented and collected for scene safety. The rifle was outlined with reflective chalk for placement reference. GCPD Sgt. O'Gorman then cleared the rifle as GCPD CSI Vargas took photos. During the clearing of the rifle, it was discovered that there was one Tulammo 7.62x39 round in the chamber, which he ejected. There were also unspent rounds in the magazine which were not removed or counted on scene. The rifle, magazine, and unspent round were placed in a rifle box and secured in the GCPD CSI vehicle at the scene.

The following items of evidence were identified during the initial search:

EVID#	DESCRIPTION	LOCATION
2 SUSPE	40MM BLU FOAM PROJECTILE CT	ON GROUND NEAR
3 SUSPE	GRY TULAMMO 7.62X39 RIFLE CASING CT	ON GROUND NEAR
4 SUSPE	SUSPECTS CLOTHING CT	ON GROUND UNDER
5 #015	SIL COLORED 40 MM "EXACT IMPACT" CASING	IN GUTTER NEAR BPD UNIT
6 BODY	GRY TULAMMO 7.62X39 RIFLE CASING	ON SIDEWALK N OF SU
7	GRY TULAMMO 7.62X39 RIFLE CASING	IN STREET NEAR SU BODY

		DR: GPD23-001433
8	GRY TULAMMO 7.62X39 RIFLE CASING	IN STREET NEAR SU BODY
9 NEAR	GRY TULAMMO 7.62X39 RIFLE CASING JEEP	IN STREET S OF 19TH ST
10 NEAR	GRY TULAMMO 7.62X39 RIFLE CASING JEEP	IN STREET S OF 19TH ST
11 ST/WA	SIL SPEER 9MM LUGER HANDGUN CASING ST	ON SIDEWALK NW OF 19TH
12 ST/WA	SIL SPEER 9MM LUGER HANDGUN CASING ST	ON SIDEWALK NW OF 19TH
_	SIL SPEER 9MM LUGER HANDGUN CASING 19th ST/WA ST	IN ROCKS NEAR SIDEWALK
	SIL SPEER 9MM LUGER HANDGUN CASING 19TH ST/WA ST	IN ROCKS NEAR SIDEWALK
_	SIL SPEER 9MM LUGER HANDGUN CASING 19TH/WA ST	IN ROCKS NEAR SIDEWALK
16 WA ST	SIL SPEER 9MM LUGER HANDGUN CASING	IN STREET ON 19TH ST N OF
17 WA ST	SIL SPEER 9MM LUGER HANDGUN CASING	IN STREET ON 19TH ST N OF
18 WA ST	SIL BLAZER 9MM LUGER HANDGUN CASING	IN STREET ON 19TH ST N OF
19 WA ST	SIL SPEER 9MM LUGER HANDGUN CASING	IN STREET ON 19TH ST N OF
20 WA ST	SIL SPEER 9MM LUGER HANDGUN CASING	IN STREET ON 19TH ST N OF
21 OF WA	SIL REM 223 FC22 RIFLE CASING A ST	IN STREET ON 19TH ST N
22 WA ST	SIL SPEER 9MM LUGER HANDGUN CASING	IN STREET ON 19TH ST N OF
23 WA ST	SIL SPEER 9MM LUGER HANDGUN CASING	IN STREET ON 19TH ST N OF
24 WA ST	SIL SPEER 9MM LUGER HANDGUN CASING	IN STREET ON 19TH ST N OF
25 WA ST	SIL SPEER 9MM LUGER HANDGUN CASING	IN STREET ON 19TH ST N OF
26	SIL SPEER 9MM LUGER HANDGUN CASING	IN STREET ON 19TH ST N OF

١	٨	ı	Δ	S	т
v	١.		_	.)	

27 SIL SPEER 9MM LUGER HANDGUN CASING WA ST	IN STREET ON 19TH ST N OF
28 SIL REM 223 FC22 RIFLE CASING OF WA ST	IN STREET ON 19TH ST N
29 SIL SPEER 9MM LUGER HANDGUN CASING WA ST	IN STREET ON 19TH ST N OF
30 SIL SPEER 9MM LUGER HANDGUN CASING WA ST	IN STREET ON 19TH ST N OF
31 SIL REM 223 FC22 RIFLE CASING OF WA ST	IN STREET ON 19TH ST N
32 SIL REM 223 FC22 RIFLE CASING OF WA ST	IN STREET ON 19TH ST N
33 SIL REM 223 FC22 RIFLE CASING OF WA ST	IN STREET ON 19TH ST N
34 SIL SPEER 9MM LUGER HANDGUN CASING NEAR BLK NISSAN SUV	IN STREET ON 19TH ST
35 SIL SPEER 9MM LUGER HANDGUN CASING NEAR BLK NISSAN SUV	IN STREET ON 19TH ST
36 SIL SPEER 9MM LUGER HANDGUN CASING NEAR BLK NISSAN SUV	IN STREET ON 19TH ST
37 SIL SPEER 9MM LUGER HANDGUN CASING UNDER BLK NISSAN SUV	IN STREET ON 19TH ST
38 GRY TULLAMO 7.62X39 RIFLE CASING	IN GRASS IN FRONT OF

A request was then made for the Ada County Coroner's Office to respond to remove the body. A short time later, Ada County Coroner Rich Riffle, Brett Harding, and Autumn Warren arrived on scene. The Ada County Coroner's Office staff took scene photos, and then removed the remaining clothing items and examined and photographed the body. GCPD CSI Vargas took photos during the examination as well. Once completed, the body was placed in a black transport bag and a red seal bearing (SEALED 069343) was attached, locking the outer zipper in place. ACCO staff loaded the body onto a gurney and removed it from the scene at approximately 0327 hours. The clothing remained at the scene and was then photographed by GCPD CSI Vargas.

During the next few hours, the following activities took place as we waited for daylight to take additional photos with evidence still in place. Also, during this time, GCPD CSI Vargas marked and photographed defects to houses and vehicles located within the scene.

0555: ACSO CSI Wheatley and Guess arrived on scene to assist.

0615: ACSO Recon Bryce Bienz and Michael Huffacker arrived on scene to diagram the scene.

0708: ACSO Casey Bryant arrived to capture drone footage of the scene.

0730: ACSO CSI Herink arrived on scene to assist.

Also occurring during this time and throughout the processing of the scene, metal detectors were used by on-scene CSI personnel to locate additional bullet fragments and casings. The following items were located during this search:

EVID#	DESCRIPTION	LOCATION
39	UNSPECT SPEER 9MM LUGER HANDGUN ROUND	IN GRASS IN FRONT OF
40	SIL SPEER 9MM LUGER HANDGUN CASING NEAR BLK NISSAN SUV	IN GRASS IN FRONT OF

Once the Recon Team was finished and the drone footage was captured, there was sufficient daylight for GCPD CSI Vargas to take additional scene photos.

I then used the same camera as GCPD CSI Vargas to photograph and collect all items of evidence at the scene. ACSO CSI Kidwell followed along, acting as a scribe as I collected and packaged the evidence.

It should be noted that the medical waste surrounding the suspect's body was placed in a red biohazard bag for disposal. The trauma kit bag, scissors, and package of gauze were placed inside BPD unit #015 at their request.

I secured all equipment and evidence in the GCPD Evidence vehicle and prepared to leave the scene with the following plan in place.

The scene was turned over to ACSO CSI Herink to perform any necessary trajectory examination/documentation, recovery of projectiles, and photos of defects to property on scene.

I was advised that a search warrant was being requested for the suspects residence located at and would handle that search. I never went to that residence, and the search warrant, to my knowledge, had not yet been obtained at the time I left the scene.

ACSO CSI Kidwell, GCPD CSI Vargas, and I left the scene at approximately 0959 hours. GCPD CSI Vargas and I arrived back at the station at approximately 1010 hours where we secured all evidence in the Evidence Room. I placed the suspect's clothing in the forensic drying locker and turned on the fan.

All photos taken were downloaded to the case media folder.

Nothing further.

Officer Signature

Narrative State of the Control of th									
Audio Recording		PPI		Photos Taken		Digital Tape			
Officer	Officer Vargas, S (GP1501)								
Supplemental Report									

CRIMINAL INVESTIGATIONS UNIT SUPPLEMENTAL

On Wednesday July 26, 2023 I received a phone call from Sergeant Domeny at approximately 2310 hours requesting I respond to the Garden City Police Department for a CITF activation. Upon arrival I was advised that Boise Police had been involved in an officer involved shooting with one subject at in Boise and that after briefing CSI Mitchell and myself were to respond to the scene. During briefing it was learned that there was one suspect that was deceased and there were six Boise officers that had fired their weapons. CSI Mitchell and I gathered our equipment and responded to N. 19th and W. Washington Street in Boise at approximately 2447 hours.

Upon arrival at the corner of N. 19th and W. Washington Street we met with ACSO CSI Kidwell and ACSO CSI Campbell who were assigned to help process the crime scene. Sergeant O'Gorman escorted us into the scene and walked us through describing the chain of events. Sergeant O'Gorman advised us that the following address had been struck by projectiles during the incident:

- 1. (3 apparent bullet holes to the upper part of the residence that faces N 19th Street)
- 2. (5 apparent bullet holes 3 to the front of the house that faces W. Washington Street and 2 to the side that faces N 19th Street)
- 3. (1 apparent bullet hole to the upper right corner of the front of the house that faces W. Washington Street)

Three vehicles were also located that had been struck by projectiles.

- 1. White Jeep ID license plate (2 apparent bullet holes to passenger front quarter panel and rear passenger tire flattened from impact)
- 2. White Nissan Altima ID license plate (4 apparent bullet holes to driver side of vehicle)
- 3. White Ford F150 ID license plate passenger door) (2 apparent bullet holes to driver side back

Within the scene were two police units, one unmarked Ford SUV and one marked Dodge Charger that had arrived to assist and were not involved in the initial incident. The deceased suspect was still on scene located in the street at the corner of N. 19th and W. Washington, and the coroner had already been notified and was in route. Prior to arriving, Officers on scene had placed sticky notes, and pieces of crime scene tape next to spent bullet casings that were initially located throughout the scene.

I was tasked with taking over all photos of the scene. Due to the lack of light my photos were not able to capture the entirety of the scene. Sergeant O'Gorman cleared the suspect's rifle which I photographed then places in an evidence rifle box along with the magazine. The bullets were packaged separately and all was secured in the evidence vehicle. Once the coroner arrived on scene I photographed the suspect as they processed the body. I placed lettered sticker scales near the bullet holes on the vehicles and residences that had been impacted to exclude Street due to the height of the impacts. CSI Mitchell placed evidence markers and once the sun rose I proceeded to photograph the scene. The ACSO CSI's, CSI Mitchell and I continued to look for spent shell casings due to not having an accurate round count reported to us. At this time the other members of the ACSO's Crime Scene team arrived on scene and assisted with metal detectors. We were ultimately able to recover thirty five spent casings and one full 9mm bullet. While searching it was found that the residence at had also been struck with a projectile. I assisted in collecting all items marked as evidence and cleaned up all the medical waste placing it into a biohazard bag for destruction. All evidence items were secured within the evidence vehicle. CSI Mitchell and I cleared the scene at 0947 hours on Thursday July 27th, 2023 and transported all the evidence to the Garden City Police Department.

ACSO CSI's were assigned to process all the residences and vehicles that had been struck by projectiles. Meridian CSI's were assigned to the suspect's residence to process that scene once a search warrant had been obtained.

At approximately 1010 hours we returned to the Garden City Police Department and secured all the packaged evidence within the evidence room. I had Corporal Barghoorn assist me with placing butcher paper on a table in the training room then I retrieved the suspects rifle to photograph. Once the rifle and ammunition was documented I secured the rifle in a evidence box and the ammunition was packaged in an envelope. Both items were booked into evidence and all photos were uploaded into the secured system. Nothing further.

Officer Signature

Narrative State of the Control of th										
Audio Recording		PPI		Photos Taken		Digital Tape				
Officer	Officer Thorndyke, J (GP1313)									
Supplemental Report										

Garden City Police Department

Critical Incident Task Force

N. 20th St., Boise, Ada County, Idaho

Prepared by:

Detective Josh Thorndyke #1313

Date:

July 26, 2023

DR#'s:

Boise Police Department 312-299, Ada County Sheriff's Office 23-7087, Meridian Police Department 23-4787, Garden City Police Department 23-1433.

Suspect:

Macey Jaden Juker,

Involved Officers:

Ryan Pollard (Boise Police)

Dominic Rogers (Boise Police)

Chase Fiddler (Boise Police)

Jason Pietrzak (Boise Police)

Kirk Rush (Boise Police)

Craig Sousa (Boise Police)

Jonathon Howarth (Boise Police)

Follow Up:

On August 1, 2023, I was tasked with Officer Involved Interviews for Sergeant Pietrzak and Officer Rogers.

Interview:

Name: Dominic Rogers:

On August 1, 2023, at about 1030 hours, Detective Wirshing, Detective Krueger and I conducted the interview with Dominic Rogers at his attorney's office. Dominic was represented by Chad Johnson and Chad was present during the interview. The interview was recorded.

Full name: Dominic Rogers

Age: 41

Rank: Officer

Badge number: 1050

Radio designator: 3454

Vehicle number: 406

Date of employment: July 18, 2022

Years of LE experience: 8 years

Prior LE experience: Torrance, CA and San Bernardino, CA

Assignment: Patrol (ID, CA) and School Resource Officer (CA)

Shift and work hours:

Specialized training and background:

Make: Glock

Model: 17

Caliber: 9mm

Modifications: rail light and RMR (Holosun 507)

How many rounds were in weapon at time of incident? 17+1

Why do you load a certain way, and explain number rounds carried? Patrol ready

Was this a personal or department weapon / ammunition? Department Issued

Describe clothing worn at the time of incident: Boise Police Patrol uniform; Blue pants, Blue shirt, external vest with equipment and markings identifying himself as a Police Officer..

Markings that identify officer as a law enforcement officer: Police badge, Police markings front and back

What events occurred prior to this incident, the general nature of call, and the general description of activity level: Assigned himself to a P1 call but never went to it when he saw the Crisis call.

Were you aware of other past crimes of this or similar nature in this area, or specific location? No, it's not his patrol area.

THE FOLLOWING IS A SUMMARY OF OFFICER ROGER'S DETAILED STATEMENT ABOUT THE INCIDENT

- -Preempted off of his call and attached to the crisis call.
- -Had a conversation with Officer Lee about crisis calls and the nature of them. Officers met up at Albertsons off State St. to make a game plan.
- -Officer Lee was on phone with male and he heard gun shots.
- -Officer's rolled code 3 to the area of the incident.
- -Parked at 21st and Ellis and could hear gun shots in the neighborhood.
- -Heard on radio that there was a male at gunpoint.
- -Officer Rogers arrived at Ellis and 19th St. when he observed the male being contacted by law enforcement.
- -Officer Rogers took cover behind a tree while another officer gave verbal commands.
- -Suspect took off running and grabbed something off the car.
- -Officer Rogers assumed it was a weapon.
- -Foot pursuit towards Washington and 19th St.
- -Suspect stopped running, raised a mussel of a firearm.
- -Officer Rogers took cover behind a tree and returned fire at the suspect.
- -Officer Rogers believed he fired 3-5 shots in total.
- -Suspect dropped firearm and no further shots were fired by law enforcement.
- -Sergeant Miller took Incident Command and extracted the suspect from the weapon.
- -Officer Rogers assisted in a search of a residence to make sure there were no other victims.
- -Officer Rogers was sequestered for CITF protocols.

What verbal commands did you officer or other officers give to the suspect prior to the incident? Stop was the only command Officer Rogers remembered saying since he was not having verbals with suspect.

Identify number of commands, voice tone and volume used. Loud and Directive

Have the officer identify what other officers they were aware of that were at the scene. Pollard, Sousa, Fiddler, Lee, Howarth, Miller, and Pietrzak.

What crimes the suspect had committed prior to use of deadly force? Unlawful Discharge of Firearm, Resist & Obstruct Delay and Officer, Aggravated Assault with Deadly Weapon.

Were you aware of crimes of this nature in the area? No

Did you know the suspect prior to this incident? No

Did anything make you feel threatened? Yes

What thoughts did you have about your life, the life of other officers or citizens being in danger? Officer Rogers though about his family, his kids, follow officers, and the neighborhood when the suspect was discharging his weapon.

Can you estimate the number of shots fired and location(s) of you when you fired? 3-5

Did you do anything deliberately or accidentally to alter the crime scene? If so, why? No

Describe the lighting and how, or if that affected this incident. Dark, minimal street lighting

Describe the weather conditions and how, or if that affected this incident. Clear summer night

Could the suspect have given up or stopped this incident at any time prior to use of deadly force? If so, how and when? Yes, the suspect could have given up numerous times to include when was on his knees complying to officers, when he was running and told to stop.

Do you or your attorney have any questions? Officer Rogers was asked by his legal counsel about how the barrel was raised and Officer Rogers said the barrel was raised and he recognized it as a gun in the direction of where officers were located.

The interview was concluded at about 1053 hours. I downloaded the audio to the case file.

 :

Name: Jason Pietrzak:

On August 2, 2023, at about 1422 hours, Detective Wirshing, Officer Hartjie and I conducted the interview with Jason Pietrzak at his attorney's office. Jason was represented by T. Guy Hallam and Guy was present during the interview. The interview was recorded.

:

Full name: Jason Pietrzak

Age: 51

Rank: Sergeant Badge number: 753 Radio designator: 4610 Vehicle number: 98

Date of employment: March 2007
 Years of LE experience: 27 years

Prior LE experience: Jerome County Sheriffs, Meridian Police, Garden City Police, Private training,

Coast Guard, Wisconsin Department of Corrections

Assignment: Night STEP

Shift and work hours:

Specialized training and background:

POST,

&#13;

Make: Glock Model: 17 Caliber: 9mm

Modifications: rail light (Streamlight) and RMR (Holosun 507)
 How many rounds were in weapon at time of incident? 17+1

Why do you load a certain way, and explain number rounds carried? Patrol ready

Was this a personal or department weapon / ammunition? Department Issued

Describe clothing worn at the time of incident: Boise Police Patrol uniform; Blue pants, Blue shirt, hard badge, name plate.

Markings that identify officer as a law enforcement officer: Police badge and shoulder patches
 What events occurred prior to this incident, the general nature of call, and the general description of activity level: Was assigned to a recruitment video at Hyde Park when he heard radio traffic about shots fired call.:

Were you aware of other past crimes of this or similar nature in this area, or specific location? No

:

THE FOLLOWING IS A SUMMARY OF SERGEANT PIETRZAK'S DETAILED STATEMENT ABOUT THE INCIDENT

- -Ada County Dispatch advised of shots fired when he was southbound on 15th Street, Sergeant Pietrzak located the CRISIS call and drove to the area it was reported.
- -Sergeant Pietrzak parked at 19th and Resseguie street and met up with Sergeant Rush.
- -Sergeant Pietrzak only knew Sergeant Rush was there but there were other officers present.
- -Saw suspect on his knees with hands over head.
- Suspect was approximately 20-25 yards from Sqt. Rush and Sqt. Pietrzak
- -Sergeant Pietrzak knew the suspect was not going to be cooperative based on what he was seeing from the suspect, who was looking around/through officers.
- -Suspect got up and started running south when he was ordered to stop.
- -Suspect picked up an AK47 which was located approximately 10-15 yards south of him and shot the gun upwards at 11:00.
- -Sergeant Rush was on the right side of Sergeant Pietrzak.
- -Sergeant Pietrzak went to the eastside of the street to try and stop the suspect from getting into a residence. :
- -Suspect started shooting towards officers who were on the west side of 19th :
- Street to the right of Sergeant Pietrzak. Seeing that the suspect was firing at officers and into residences on 19th Street, Sergeant Pietrzak shot at the suspect 2 times.
- -Verbal commands were given by law enforcement to stop.
- -Sergeant Pietrzak saw muzzle flash of the AK47 and then the suspect ran south and stopped in the intersection of 19th and Washington. The suspect started shooting again at law enforcement.
- -Suspect fell to the ground and Sergeant Pietrzak could see him continue to hold his head up and look for officers. The suspect did not surrender or make any verbal statements of wanting to comply with officers. The suspect shot in the direction of officers. Sergeant Pietrzak shot twice, while continuing to give verbal commands for the suspect to drop the gun, which he refused even after Sergeant Pietrzak believed he struck him with rounds.
- -The suspect stopped shooting but the rifle remained on his chest.

:

What verbal commands did you officer or other officers give to the suspect prior to the incident? Drop the gun multiple times, identified themselves as Police, Suspect knew they were police he was initially compliant with them.

Identify number of commands, voice tone and volume used. Direct with suspect to drop the gun throughout the situation.

Have the officer identify what other officers they were aware of that were at the scene. Rush and other unknown officers

What crimes the suspect had committed prior to use of deadly force? Unlawful Discharge of Firearm, Resist & Obstruct Delay and Officer, Aggravated Assault with Deadly Weapon.

Were you aware of crimes of this nature in the area? No

Did you know the suspect prior to this incident? No

Did anything make you feel threatened? Yes, absolutely he could see the suspect was serious, had a threatening look to him, appeared to be looking to run, immediately started firing shots at law enforcement once he got the AK 47.

What thoughts did you have about your life, the life of other officers or citizens being in danger? Sergeant Pietrzak knew what AK47 rounds did when they penetrated walls and with all the shooting and yelling, neighbors could wake up and start looking out their windows and/or coming out of their residences, Officers had no cover due to the foot pursuit and suspect using an AK47 bullet which will penetrate through most vehicles, residential exterior and interior walls and most ballistic shields.

Can you estimate the number of shots fired and location(s) of you when you fired? 4
 Did you do anything deliberately or accidentally to alter the crime scene? If so, why? No
 Describe the lighting and how, or if that affected this incident. Dark, minimal street lighting, had to use flashlights

Describe the weather conditions and how, or if that affected this incident. Clear summer night, 80 degrees

Could the suspect have given up or stopped this incident at any time prior to use of deadly force? If so, how and when? Yes, the suspect could have given up numerous times to include when was on his knees complying with officers, when he was running and told to stop, when he was being shot at by police, after he was shot by police initially. The suspect fought till the end and never made an attempt to give up.

Do you or your attorney have any questions? Detective Wirshing asked about the suspect holding the AK47 at 11:00 and Sergeant Pietrzak described the barrel of the AK47 pointing in an upwards direction initially firing his rounds as if he had a possible AD in the air but afterwards the muzzle went towards law enforcement. Sergeant Pietrzak knew the sound to not be of an Air Soft rifle but of an AK47.

&#13;

Legal counsel asked questions related to the suspect threat not ending until the police K9 removed the AK47 from the suspect's possession. The suspect never complied to any law enforcement commands once he ran away. Sergeant Pietrzak estimated the suspect shot 5-8 times initially at law enforcement then 4-5 more time prior to the fatal shot by law enforcement.

The interview was concluded at about 1444 hours. The audio was downloaded to the case file.

Disposition:

Add to current case file.

Officer Signature

Narrative											
Audio Recording		PPI	Photos Taken		Digital Tape						
Officer	Dozier, J (GP1328	3)									
	Supplemental Report										
INITIAL INFO			0620 haum			d by Cat OlCarman and Cat Damany					
•		•				d by Sgt. O'Gorman and Sgt. Domeny he crime scenes at 19th and					
Washington a			ng. i was c			imits of Boise, ID.					
INITIAL SCE	NE APPRAIS	AL:	i !								
•	•					ington Alley and 19th St. I was brough					
						s been located and what had been					
•	•			•		the crime scene members. They					
count" conduc			•	ullet ca	asıngs lett	on scene based on the initial "round					
	cied by illsi c	Oniaci. X	#13,								
•	spoke with S	Sat. Dome	ny and arr	anged	to watch S	Sgt. Pietrzak's on body video. This					
	•	-	•	-		area than was initially told to us. After					
•					_	one spend bullet casing near a tree					
between the s		19th St.			n front of	but almost to the					
property line	of			i I							
 Additionally, ι	ınite wara un	abla ta m	aka cantac	st with	tha racida	nt at					
conducted an						. I spoke with					
						the residence. said he was not					
		•		•		ter would be at the residence on					
•	•	_				sitter to find and collect any evidence					
	would be late	er conduc	ted by me.	See th	ne subseq	uent section on this examination.					
	d+iv					ovaloined he					
l also spoke v		ther office	are lunknou	wn wha	an or with	explained he whom), but his vehicle had been					
damaged by						units to look underneath the hood of					
						ectiles. During this examination I noted					
	•		_	•		e. Additionally, two defects were					
		•	•			ne defect in the quarter panel					
						rforate the material. The section defec					
						clear the projectile had perforated the					
						s battery. See supplemental reports of Grand Cherokee.					
%#13;	ne members	ioi iuitile	i iiiiOiiiiall	ווט ווע	ne seeh G	arana Onerokee. a#13,					
\A/I=!I=====	المتعالمة			:. <u>.</u>	£ 40	01 Madainatan Ot I alaa ahaamad tha					

While on scene I noticed several people going in and out of 1821 Washington St. I also observed the security cameras posted in several locations on the property. The business located there was Northwind Computers. As I walked up to the front door someone stepped outside and met me. I asked about the functionality of the cameras, and I was told they already had the video downloaded onto a thumb drive. At 1135 hours, they handed over the USB drive and advised that the Idaho State Police officers who had completed the area canvas had requested it. I facilitated contact with ISP and advised them I had the USB drive, and they did not need to come back and get it.

DR: GPD23-001433 : No other items of evidence were located by me. I continued to supervise the crime scene until the completion of the processing. See other members of the crime scene team's supplemental reports for further. This crime scene was closed at 1143 hours and all roads were opened up at that time. N 20TH ST CRIME SCENE:: In order to conduct an analysis of the scene at , a search warrant was applied for by Detective Rosen. While that was being done, I assembled several crime scene personnel and detectives from Meridian Police Department to conduct the search if a warrant was granted. **&**#13: While waiting for the search warrant to be presented to a judge I relocated to this scene. I was apprised of several projectile casings on the driveway of The casings were below a balcony that was above the detached garage. The garage faced to the south, toward an ally. Additionally, I was made aware of several defects to a garbage can, the concrete, and siding of the rear residence of **&**#13: : These areas were marked, photographed and evidence was collected while waiting to hear if the search warrant was granted. : During this intermittent time, I was given two names by a Boise Police Department perimeter unit. (no audio or video available). When The first name was was contacted, she advised at approximately 2230-2240 hours she heard a vehicle "speed up" the road near her residence. She said it was dark gray or black in color. She did not see anything specific to the shooting or the preceding actions. : The second name given to me was (no audio or video available). When Previously, Macy had come contacted, he stated he was helping to renovate out of his residence and yelled obscenities at the workers. He often complained about the amount of noise they were making and how the smell from the port-a-potty was horrendous. Nothing physical ever took place. No further information was gathered from : At approximately 1300 hours I was contacted by a male identifying himself as He stated he understood a search warrant was being applied for and nobody was allowed in the residence. However, he wanted to try and get an approximate time frame for when he could get into the residence and secure it. I asked him to come back in an hour and I would have a better idea. He agreed. That contact is detailed in the following section. ****: After the search warrant was signed, Detective Rosen brought it to the scene. The warrant was for the main residence as well as any outbuildings, sheds, etc. : After reviewing the search warrant, it was executed by the personnel on scene. The main residence did not yield any items of evidentiary value. The loft above the garage held most of the evidence. Multiple items were photographed and/or collected. Please refer to the Meridian Police Department's supplement reports for further information. **&**#13: **CONTACT WITH** : Upon their re-arrival at 1425 hours, I received permission from Sgt Domeny to allow the family back

from the alleyway, into the back yard, and directed them to the damaged area I noted. They were brought through the back fence due to a news crew being out front recording. They expressed a desire to me not to be seen on the new cameras and did not want to do any interviews. :

into the main residence. At that time, I walked

through the back gate

GPD23-001433 DR: asked if the family would be able to obtain Macy's keys to the residence and his cell phone. I explained we would be taking any cell phones for possible forensic analysis. However, we had no known need for the keys. The keys would eventually be located on a side table near the entrance of Macy's loft. They were left there, and the family was notified of their location. also inquired about the gun Macy had. I explained the gun would be held as evidence for a time period. When Garden City was advised they could release the gun it would be released to the owner, which said was her. also provided the following information: • She was the only resident of the main house. Macy was the only resident of the loft above the detached garage. • • did not reside on the property. &bull: added that Macy lived in the main residence "for a time" before he did some sort of work with the Junipers and sage grouse. After Macy was done with the job. said she "let him move" into the loft. &bull: After the short conversation, I spoke with them for several minutes about resources for grief and counseling. After their request for resources, I had TIP notified and they contacted telephone. After the search was completed, I made contact again and told them we were finished, and they could maneuver throughout the property again. I explained a property invoice would be left with a copy of the search warrant. Those would be found on the weight bench in the loft of Macy's residence. The family had several questions regarding the events that unfolded the previous evening. I explained that their answers would hopefully be able to be answered in time, but at this early stage, they probably had more information regarding Macy's mindset than we would. commented that it did not make sense because "that was not the path he was on." Given the situation, I did not question them any further at the time. The family had some questions about why they were never called into the coroner's office to identify Macy. I explained the tactics of having a family member identify a decedent is not the preferred method and the coroner would utilize other tactics, using family as a last resort due to the potential emotional toll it would add to the family. Near the end of my conversation, I explained that someone from Garden City would be calling in the near future in an attempt to interview them. After they asked if they had to interview, I explained they were not required to, but it would probably be helpful in helping us determine Macy's mindset and the actions he had taken leading up to the shooting. This concluded my contacts with the family on scene. EVIDENCE FROM . ID: On July 29, 2023, at approximately 1330 hours I responded to I was met by the who allowed me inside the residence. This was also confirmed with house sitter, prior to my arrival.: Once inside the residence I went to the upstairs bedroom located on the eastern side of the house. This was the room effected by the bullet defects. I photographed the area and was able to locate one expended bullet in the bathroom adjacent to the bedroom, in a linen closet. I noted the following inside the residence: Three bullets appeared to pierce through the exterior siding and into the residence. &bull: One bullet entered approximately six feet above the floor of the room. It perforated the &bull:

o The bullet perforated that poster, the angled wall, and the adjacent wall.

somewhat away from a wall that was at a 45-degree angle to the roofline. & #13;

o It continued with a slight upper trajectory by perorating the drywall above the closet on the north wall. It then punctured the drywall on the inside wall.

exterior and interior wall and a wall poster. The bullet appeared to continue through a poster hanging

o I was unable to recover this bullet.

• A second bullet perforated the exterior siding and the interior wall approximately one foot above the floor of the bedroom.

- o Almost immediately is struck a leg of a small table near the wall, glancing off the leg and continuing in a somewhat flat trajectory to the north. The bullet perforated the closet door on the north wall, the back wall of the closet, and entered the adjacent bathroom.
- o The bullet continued, perforating the bathroom wall and came to rest in some towels in the linen closet of the bathroom.
- o This bullet was recovered and booked into evidence.
- A third bullet appeared to perforate the exterior and interior walls, a television, the back seat of a futon, and the northeastern interior and exterior wall.
- o The bullet continued before striking the asphalt shingles of a lower-level roof on the north side of the residence. The bullet did not puncture the shingles. The bullet was not found during a subsequent search of the property.
 :

ATTEMPTS TO INTERVIEW

::

Between July 31, 2023, and September 28, 2023 I attempted to make contact with

I was unable to speak directly with them on the phone. had a voicemail that stated his name. I left a message on his voicemail asking for a return call regarding their desire to speak with detectives about Macey's past and hope that it may provide some insight into the events leading up to the incident. :

As of September 28, 2023, I have not received a return call.
 :

NO FURTHER

Officer Signature

Narrative State of the Control of th										
Audio Recording		PPI		Photos Taken		Digital Tape				
Officer	Officer Brumbaugh, J (GP1246)									
Initial Report										

Garden City Police Department
Critical Incident Task Force
N 19th St / W Washington St

Prepared by: Detective John Brumbaugh #1246

Date of Incident: July 26, 2023

DR#s: Ada County Sheriff's Office 23-7087

Boise City Police Department 312-200

Garden City Police Department 23-1433

Idaho State Police M23000114

Meridian Police Department 23-4787

Suspect: Juker, Macey Jaden

Involved Agencies: Boise Police Department

Involved Officers: Officer C Fiddler

Sergeant J Pietrzak

Officer R Pollard

Officer D Rogers

Sergeant K Rush

Officer C Sousa

Officer Howarth

Involved Witness: Officer C Johnson (K9)

Officer AJ Viens (40mm)

Officer J Lee

Related Reports: Ada County Coroner #230727-208

Initial Assignment:

On July 26, 2023, at approximately 2305 hrs, while at home, I was notified by Detective Sergeant Domeny that Boise Police Department had been involved in an Officer Involved Shooting in the area of N 20th Street, in Boise. The shooting resulted in the death of a subject identified as Macey Jaden Juker (No. 1). No officers or civilians had been injured. Garden City Police Department was to be the Lead Agency for the Critical Incident Task Force and I was designated as the Lead Investigator.

Investigation Summary

Over the course of this investigation, information was obtained from a variety of sources, to include statements by involved officers, statements from witnesses, On Body Video (OBV) recordings produced by involved officers, crime scene evidence and documentation, private party video recordings, dispatch logs and recordings, and medical examiner information. The following is a summary of events based upon available information.

On July 26, 2023, at approximately 2224 hrs, Macey Jaden Juker telephoned Ada County Dispatch via the 9-1-1 emergency line from Records were later found connecting this number to Juker. Juker reported subjects attempting to force entry into his residence for the purpose of killing him. He reported, "Radiation is melting my brain." His responses to questions were very slow and he told Officer Lee that he was very drunk and had obtained heroin.

Juker informed Dispatch that he was in possession of an assault rifle, and gunshots could be heard over the phone and in open air while he was speaking with Officer Lee.

Juker walked up behind responding officers Sergeant Rush and Officer Pollard in the 600 block of N 19th Street. Juker was armed with a rifle at that time but complied with their directions to put it down and with directions to kneel in the street with his hands on his head.

As additional officers arrived, Juker's compliance ended. He got up, ran to his rifle, retrieved it, and ran away from the officers. As he neared the intersection with W Washington Street, he turned and brought the rifle up towards officers and started shooting.

Officers responded by shooting at Juker, hitting him multiple times. Juker ended up lying on his back in the middle of W Washington Street but failed to comply with continued commands to relinquish the weapon. Instead, he raised and fired additional rounds, prompting additional shots being fired by officers.

Juker was separated from the weapon and taken into custody with the assistance of a 40mm less-lethal munition deployment and a K9 deployment. Once in custody, officers and then emergency medical responders began providing medical assistance. Juker succumbed to his wounds and was pronounced deceased at the scene.

Documentation of the incident and interactions leading up to it include Dispatch recordings and logs, officers' on-body video recordings, private citizen recordings, and witnesses. All information provided consistent corroboration and/or establishment of the above-described events.

Alcohol, marijuana (and/or related substances), and a substance that appeared consistent with heroin were located during the execution of a search warrant for Juker's residence. There was evidence that he had fired the rifle from that location towards the garage of a neighboring residence.

During interviews, officers described Juker's actions causing them to fear for their own safety, the safety of other officers, and/or the safety of citizens/residents in the area. All of the officers described multiple avenues Juker could have taken to avoid and/or stop the use of deadly force against him but chose not to.

Abbreviated timeline:

2224 hrs: Juker contacted Ada County Dispatch.

2240 hrs Officer Lee reported hearing shots fired over the phone and in open air

2245 hrs: (Approx) Juker walked up to Sergeant Rush and Officer Pollard initiating their contact with him. He is compliant, disarms himself, and is detained on his knees.

224737 hrs: Juker gets up and runs, retrieving his rifle.

224747 hrs: Juker's first shot / Officer Fiddler almost simultaneously shoots

224824 hrs: Juker is supine in the street and shoots three more times.

224827 hrs: Final shot of the incident is fired.

231149 hrs: EMS pronounces Juker deceased at the scene.

Multiple residences and vehicles were struck by projectiles during the incident. However, there were no reported or known injuries to officers or citizens.

Investigation

Scene Debrief:

I initially responded to the scene. I entered the scene from the area of N 19th and Ressigue Streets. I was provided with a briefing with preliminary information regarding the incident. I learned that the following officers were identified as having discharged their weapons during the incident:

• Officer C Fiddler

• Sergeant J Pietrzak

• Officer R Pollard

• Officer D Rogers

• Sergeant K Rush

• Officer Sousa

Sergeant Rush and Officer Sousa had deployed patrol rifles. Sergeant Pietrzak and Officers Fiddler, Pollard, and Rogers had utilized pistols.

Officers C Johnson and Officer AJ Viens utilized force, 40mm direct impact rounds and K9 deployment, respectively, to take Juker into custody after the shooting.

Officer Howarth was identified as being believed to have been a victim of Juker shooting at him, but he had not discharged his weapon.

Officer J Lee had been the primary officer on the initial call and had been in telephonic contact with Juker prior to the shooting with officers.

Officer Lee had been dispatched to a report of subjects at the door of was modified to a Crisis call based upon the information Juker was providing to Ada County Dispatch and directly to Officer Lee when Officer Lee spoke telephonically with him.

Officer Lee had staged near N 16th and State Streets to contact Juker telephonically. During that conversation, Juker told him that he (Juker) was drunk and had drugs. Officer Lee heard what sounded to be multiple gun shots. He was able to hear these shots directly and over the telephone. He had requested additional units to the area for shots being actively fired.

It was reported that Juker had approached Officer Pollard and Sergeant Rush on foot on N 19th Street. Juker was in possession of an AK47 style rifle as he approached, was addressed by officers, and was initially compliant with their directions. Juker set the rifle on the trunk or bumper of a parked car, moved away from it, and got onto his knees in the middle of the street at the officers' direction. Juker then got up and ran southbound, retrieved the rifle, and started shooting rounds. Officers then shot Juker.

Command Post:

After being briefed at the scene, I responded to the Command Post, which had been established at the Garden City Police Department. The following initial assignments were made:

1st Contact Lead: Ada County Detective Buie

Crime Scene Lead: Garden City Sergeant O'Gorman

First Contact

First Contact: Detective Buie

Ada County Detective Buie coordinated efforts of the 1st Contact Team to collect evidence from the involved officers. Once collected, the evidence was brought to the Garden City Police Department, where it was processed and then turned over to me to book into Evidence. Evidence that was collected from the officers consisted of duty weapons and ammunition.

Evidence from First Contact:

Sergeant Pietrzak: Collected by Ada County Detective Trejo

1. Glock Model 17 pistol SN: BTNE829

Round removed from chamber of item 1

- b. Magazine from item 1 containing 17 rounds
- 2. 2 Magazines
- a. 17 rounds
- b. 12 rounds

Sergeant Rush: Collected by Ada County Detective Trejo

1. FN15 rifle SN: FNGR000519

- a. Magazine from item 1 with 23 rounds
- b. Round from the chamber of item 1

Officer Fiddler: Collected by Ada Couty Detective Trejo

1. Glock Model 17 pistol SN: BTNE835

- a. Round from the chamber of item 1
- b. Magazine from item 1 with 17 rounds
- 2. 2 magazines
- a. 4 rounds
- b. 17 rounds

Officer Pollard: Collected by Meridian Police Detective Wear

1. Glock Model 17 pistol SN: BWRH864

- a. Round from the chamber of item 1
- b. Magazine from item 1 with 17 rounds
- 2. 2 magazines
- a. 15 rounds
- b. 17 rounds

Officer Sousa: Collected by Ada County Detective Trejo

1. FN15 rifle SN: FNA020104

a. Magazine from item 1 with 24 rounds

b. Round from chamber of item 1

Officer Rogers: Collected by Ada County Detective Trejo

1. Glock Model 17 pistol SN: BWRH880

- a. Magazine from item 1 with 11 rounds
- B. Round from chamber of item 1
- 2. 2 magazines
- a. 17 rounds
- b. 17 rounds

Glock 17 pistols fire 9mm Luger ammunition. The magazines associated with these weapons have a capacity of 17 rounds. The FN15 rifles fire .223 caliber ammunition. The magazines that were associated with these particular weapons have a capacity of 30 rounds. However, neither Sergeant Rush nor Officer Sousa load their rifle magazines to capacity, but rather to 28 rounds. Additionally, Sergeant Rush noted that it was possible his magazine might have been short another round from clearing the weapon after a previous incident in which he deployed it and/or that he might have dropped a couple of rounds from the magazine while on scene.

Based upon this information, each officer discharged rounds as follows:

1.	Sergeant Pietrzak	5 rounds	9mm	
2.	Sergeant Rush	4 rounds	.223	(with above caveat)
3.	Officer Fiddler	13 rounds	9mm	
4.	Officer Pollard	2 rounds	9mm	
5.	Officer Sousa	3 rounds	.223	
6.	Officer Rogers	6 rounds	9mm	

This accounted for 26 rounds of 9mm being fired and approximately 7 rounds of .223 being fired by officers.

The officers were inspected for any injury, damage to their uniforms, or biological transfer. No further evidence was collected.

See supplemental reports from Ada County Detectives Buie and Trejo, and Meridian Detective Wear for further details.

Crime Scenes

Crime Scene	es: Sergeants O'G	orman and Dozier							
where Juker over the gard Streets inclu- two scenes t was the Crim Scene Invest	and law enforcement officers eage of The solded multiple buildings and vehicook a substantial amount of times Scene Lead initially and later	scenes: The area of N 19th and W Washington Streets schanged gunfire and Juker's residence, an apartment ope of the scene around N 19th and W Washington cles being struck by projectiles. As such processing these and personnel. Garden City Police Sergeant O'Gorman relieved by Garden City Police Sergeant Dozier. Crime y, Ada County, and Meridian, and other personnel,							
Scene 1:	N 19th and W Washington St	reets:							
Washington Scene Investigation for the control of t	The primary crime scene consisted of the area around the intersection of N 19th Street and W Washington Street and extending north through the 600 block of N 19th Street. Prior to the Crime Scene Investigators (CSIs) arriving on seen, casings had been marked with tented cards and a privacy screen' consisting of a white sheet propped by traffic cones had been created to shield the Juker's body from public view.								
While proces	ssing the scene, the following d	amage was identified:							
• residenc	ce facing N 19th Street	3 bullet holes upper part of							
		valuated the residence at and and ere. This was due to the homeowners being unavailable							
• Washing	gton, 2 facing N 19th	5 bullet holes 3 facing W Street							
• corner o	f front of house facing	1 bullet hole upper right y W Washington							
•		1 projectile hit							
•	White Jeep	2 bullet holes passenger							

DR:	GPD23-	001433
-----	--------	--------

front quarter panel & rear passenger tire flat

• White Nissan Altima 4 bullet holes to driver side of vehicle

• White Ford F150 2 bullet holes to driver side back door

During the processing of this scene 23 expended 9mm casings, 1 unspent 9mm cartridge, and five .223 caliber casings, were collected. These items were consistent with, and therefore attributed to, law enforcement.

Also collected was the Izhmash Saiga rifle used by Juker during the incident. This weapon was chambered in 7.62x39. There were 12 rounds of Tulammo ammunition in the magazine and 1 round in the chamber. Seven (7) Tulammo 7.62x39 casings were located at the scene. The capacity of the magazine has not been established.

Ada County Sheriff's Deputy Bienz responded to the scene and used a 3D Scanner to create a digital image of the scene with measurable points at the time of the scan. Deputy Bienz booked a thumb drive containing that data into Evidence at the Ada County Sheriff's Office. I was provided with a copy of that data, which I transferred to the case file on the Garden City Police Department server.

Ada County Sheriff's Deputy Detective Bryant responded to the scene and used a drone to take aerial photographs and video of the scene. Detective Bryant attached the image files to his report and transferred video files to Evidence.com. I was provided with a copy of the image and video files, which I transferred to the case file on the Garden City Police Department server.

On July 28, 2023, Garden City patrol officers were working traffic crash investigation at Chinden Blvd and Kent Streets. While at that location, contacted officers and advised that he was involved in the Boise Police Department involved shooting. He reported his vehicle had been struck by gunfire during the incident and that it had been processed at that time. However, he found another projectile in his vehicle. He turned the projectile over to Sergeant Lythgoe, who booked it into Evidence.

Scene 2: N 20th Street:

Detective Rosen applied for, and was granted, a search warrant authorizing the search of Street, to include the residence, outbuildings, sheds, etc. Detective Sergeant Dozier oversaw the execution of that warrant.

Suspected bullet strikes at neighboring residence garbage can, garage damage likely from concrete debris.

No items of evidentiary value were identified in the primary residence, and it was learned that Juker no longer lived in the residential structure, but in the loft apartment over the garage. Numerous items of evidentiary value and/or investigative interest were identified. Related supplemental reports, property invoices, and photographs should be reviewed for more complete details, but identified items included the following:

• Book about sobriety entryway

• Door to garage area sealed with spray foam

• Empty Coors cans in boxes and strewn about / open bottle of Rum / cellphone

• Empty bullet casings on the balcony

• Empty bullet casings on the driveway

• A large hole in ceiling above balcony door that appeared to be from a golf club

• AK47 magazine w/live rounds consistent with casings found on balcony and driveway

• Possible controlled substances (black tar-like substance) in bathroom in drawer

• Multiple handguns of differing types, makes, and calibers.

Casings and ammunition at the residence were consistent with ammunition and casings from Juker's rifle at the primary crime scene.
 :

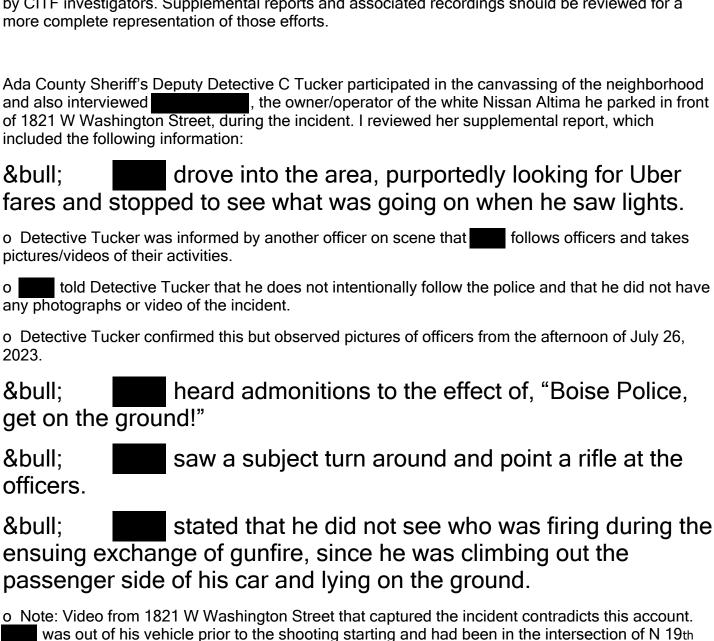
Controlled Substance Analysis:

Meridian Police Department investigators submitted items suspected of being controlled substances that were collected from Juker's residence were submitted to the Idaho State Police Forensic Services for analysis. No controlled substances were detected/identified during analysis of the black tar-like substance. Tetrahydrocannabinol (THC) and Marijuana and/or resins were identified from other items collected.:

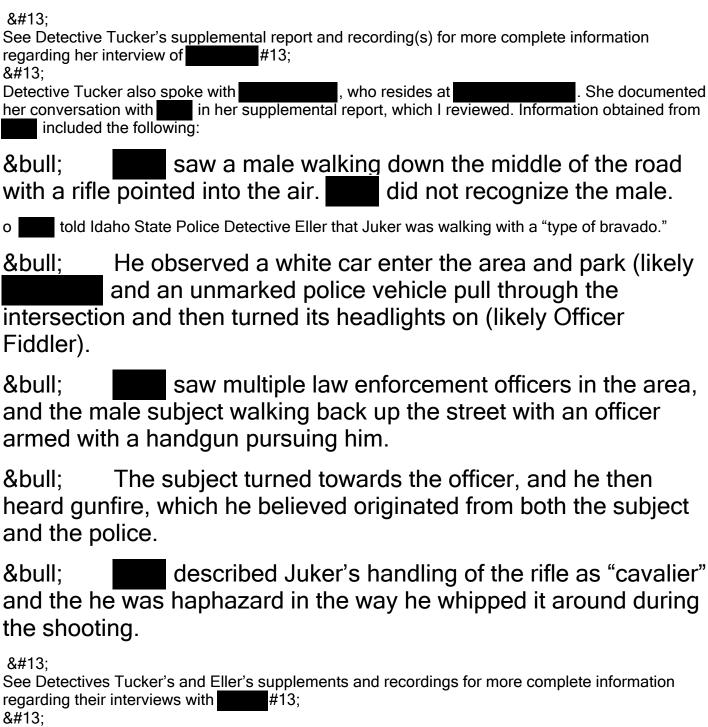
Firearms Bureau of Alcohol, Tobacco, Firearms and Explosives (ATF) Trace:
 Information from all firearms collected from Juker and his residence was submitted to the Federal Bureau of Alcohol, Tobacco, Firearms, and Explosives (ATF/ATFE) for purchase trace information. None of the firearms were reported as stolen, nor did purchase information suggest that any of the guns were obtained illegally.

Canvas Information

Boise Police Officers conducted a canvas of the area around the shooting to ensure no one needed medical attention, to start to identify damage, to identify witnesses, and to start to identify potential private video surveillance that might have captured relevant activity. These efforts were followed up by CITF investigators. Supplemental reports and associated recordings should be reviewed for a more complete representation of those efforts.



and W Washington when the shooting began.



Idaho State Police (ISP) detectives spoke with numerous residents in the area as part of the canvas. The majority of the information from those contacts was comprised of hearing gunshots, often perceived as fireworks. Some heard and saw police presence, but statements did not provide additional information that obtained and referred to elsewhere in this report.

As a part of the canvas, investigators checked for the existence of security camera systems that might have captured any portion of the incident. The majority of camera systems found did not capture the incident. However, investigators learned of a camera system at 1821 W Washington

GPD23-001433 DR: Street, that captured a significant portion of the incident. This video was turned over to Sergeant Dozier, and later provided to me. Its content is described later in this report. \$\&\pm\$#13; , a resident at , later provided ISP Detective Szeles a recording from her Ring Camera system. This provided some audio of the initial contact officers had with Juker. It did not provide visual coverage of the incident. Suspect Information As noted, the decedent in this investigation was identified as Macey Jaden Juker, born . Using databases available to law enforcement and/or the general public, I learned the following historical information. Juker has a criminal record that includes the following offenses: Use of Tobacco by a Minor: Possession, Purchase, or Consumption of Alcohol Under 21 years of age; and Public Intoxication. There was no record of prior CRISIS calls for service with law enforcement. The telephone number shows to be a mobile phone number associated with Juker.

On July 25, 2023, at 1004 hrs, Juker's was not on scene but reported Juker was in his residence above the garage at Emergency services (no law enforcement) responded and found the residence was secured. From call logs, it does not appear contact was made with Juker.

Autopsy

Autopsy: Juker, Macey J

Ada County Coroner Report #: 230727-208

On July 27, 2023, the autopsy was performed on Juker at the Ada County Coroner's Office, 5550 W Morris Hill Road, in Boise. During the autopsy, staff took photographs and collected items. The following items were collected and transferred to me.

- 1. Right sock
- 2. Left sock
- 3. Projectile from left back

- 4. Projectile from left buttocks
- 5. Projectile from left shoulder
- 6. Projectile from head
- 7. Projectile from right abdomen
- 8. Fragments from left chest
- 9. Fragment from left lateral chest
- Fragment from right pectoralis
- 11. Fragments from head
- 12. Projectile from stomach
- 13. Projectile from spine
- 14. Projectile from deep left back
- 15. Fragment from peritoneum
- 16. Fragment from right chest
- 17. GSR kit
- 18. Right Handbag
- 19. Left Handbag
- 20. Body bag lock 069343

I transported these items to the Garden City Police Department and booked them into Evidence.

Video Evidence

On Body Video Camera Review:

Sergeants Pietrzak and Rush and Officers Fiddler, Pollard, Rogers, Sousa, and Howarth had On Body Video (OBV) cameras on them and had video recordings related to the incident. The actual videos should be reviewed for the full available information contained within them.

Officer Fiddler (Axon Body3 X60A44155):

Duration: Eleven minutes, twelve seconds (11:12)

Time Stamp - Initial: 2023-07-26 22:46:54 -0600

Time Stamp - Final: 2023-07-26 22:47:00 -600

Officer Fiddler's OBV is activated while he was in the space between the open driver's door and the driver's seat of his vehicle. He and his vehicle are facing northbound, and lights are seen shining in his direction. Officer Fiddler moves across the street and the audio initiates while he is doing so (approximately 25 seconds into the video. While crossing the street, Juker can be seen kneeling in the street, facing north, with his hands atop his head. Officer Fiddler's handgun can be seen directed in Juker's general direction and he activates the weapon mounted light.

As Officer Fiddler moves north on the west side of the street, Juker turns and looks back in Officer Fiddler's direction, and Officer Fiddler moves to the driver's side A-pillar of a car parked on the street. Juker looks again towards Office Fiddler, who appears to be positioned at Juker's '7 o'clock. He looks back towards the officers to his north for a moment, and then starts standing up (00:44).

Juker runs southbound, with Officer Fiddler paralleling him. Juker can be seen reaching the rear of the sedan where the rifle was (00:48 / 22:47:41). Juker continues southbound, but on the sidewalk past the passenger side of Officer Fiddler's vehicle. The light from Officer Fiddler's weapon light illuminates Juker and the rifle is visible (00:51 / 22:47:46). Juker, now past the white Jeep, turns counterclockwise, places his left hand on the rifle's stock and starts raising the weapon towards the pursuing officers. Officer Fiddler starts shooting (00:53 / 24:47:47) and moves back the cover of his vehicle. While doing so, muzzle flashes can be seen from Juker's weapon.

Officer Fiddler's vehicle blocks his camera's view for the remainder of the shooting. Officer Fiddler appears to fire thirteen (13) times during the incident. There is an additional flash that appears like he fired another round, however, his weapon did not move, suggesting that it was the muzzle flash of another gun reflecting off of the gun smoke in front of Officer Fiddler's weapon. Officer Fiddler's final shot occurs at 22:48:28 (01:34)

An unknown/identified vehicle travels north on N 19th Street from the area of State Street towards the officers. Several officers can be heard telling the driver to stop, but the vehicle turns east onto W Washington Street and drives out of the area. The car drove past/around Juker, who was lying in the middle of W Washington Street.

Officer Fiddler was part of the team of officers who secured Juker. Announcements could be heard that the 40mm less-lethal launcher was going to be deployed. A single shot was fired and appeared to strike one of Juker's legs.

K9 was then deployed to drag Juker away from the rifle towards officers. Juker was secured in handcuffs, and officers began retrieving medical kits and attempting to render aid to Juker and

notified medical units that the scene was safe for them to enter.

Juker did not react to either the impact munition strike or being bitten and dragged by the K9.

Officer Howarth: (Axon Body 3 X60A4638A):

Duration: Thirty-eight minutes, forty-three seconds (38:43)

Time Stamp - Initial: 2023-07-26 22:45:07 -0600

Time Stamp - Final: 2023-07-26 23:18:48 -0600

Officer Howarth's video starts with him on foot. He goes to a patrol vehicle and moves it into the intersection of 21st Street / Ellis. He and other officers start running down Ellis. His audio activates twenty-nine (29) seconds into the video (22:45:36). At the end of the block, they come to additional patrol vehicles with their lights activated.

While running down another block, yelling and then gunfire can be heard (02:40 / 22:47:48). Officer Howarth runs to, and crouches behind, a tree (02:43 / 22:47:52). He then gets up and starts running in the direction of the preceding gunfire, after approximately ten (10) seconds and during the secondary volleys of gunfire.

Sergeant Pietrzak (Axon Body 3 X60A43896)

Duration: Twelve minutes, twenty-four seconds (12:24)

Time Stamp - Initial: 2023-07-26 22:46:35 -0600

Time Stamp - Final: 2023-07-26 22:58:51 -0600

Sergeant Pietrzak's video begins with him walking south to Sergeant Rush's position. Juker can be seen further south, on his knees, facing north. Lights from another vehicle (Officer Fiddler's) are shining north from behind Juker. Sergeant Pietrzak uses a handheld flashlight, better illuminating Juker. Officer Fiddler's lights then get turned off.

Sergeant Rush updates Sergeant Pietrzak that Juker had a "long gun", that had been set on the sedan behind him (Juker). Sergeant Rush further advises that he heard gunfire as he (Sgt Rush) was coming into the area. While they are talking, Juker gets up and turns counterclockwise to start running south on 19th Street (01:02 / 22:47:37).

Sergeants Pietrzak and Rush, and an officer to their left (Officer Pollard) begin pursuing Juker while issuing commands including "Don't!", "Stop!", and "Stop now! Police!" Gunfire then ensues. Due to Sergeant Pietrzak's movements, I was unable to discern in this video who was shooting, or from where.

Sergeant Pietrzak continued moving south while moving to the sidewalk and houses on the east side of the street. He moves close to the southwest corner of the southernmost residence on the block (). From this vantage point, Juker is visible on the ground in the street on W Washington Street. Behind him is a white car and a residential structure. Sergeant Pietrzak continued issuing commands for him to "drop the gun!"

During the following seconds, Sergeant Pietrzak discharges his weapon in the direction of Juker, and other gun shots can be heard as well. A flash occurs to his right that would appear to be from another officer discharging their weapon.

One minute, fifty seconds into the recording (01:50 / 22:48:24), the muzzle flash is visible from Juker's rifle, followed by, what appears to be, the fired round deflecting off the pavement. One second later this is repeated, and Sergeant Pietrzak fires his weapon at Juker, again. Another second after the second round, Juker's rifle is fired again in the same manner. These shots taken by Juker appear to have all occurred while he was on his back in the street. After the third shot from Juker's rifle, Sergeant Pietrzak continues to issue commands for him to "Drop the gun!", but there is no further movement from Juker. The final shot was fired at 22:48:27.

Sergeant Pietrzak calls for a K9, and officers can be heard beginning to check themselves to ensure no officers.

A car can be seen traveling north on N 19th Street (03:05 / 22:49:41). Upon reaching W Washington, the car turns to the east and drives past Juker to the south of him.

Sergeant Pietrzak's video continues to record all the way through Juker being secured, though he was not directly involved in that process. Once Juker was secured, Sergeant Pietrzak contacted a male lying in the lawn of 1821 W Washington Street (10:35 / 22:57:11). This subject was identified as

identified himself as possessing the white car parked on W Washington Street to the south of where Juker was lying. Stated that he is an Uber driver who was in the area. He stopped and saw the man with the gun. He talked about obeying officers orders during the incident, but did not really speak to the actions of Juker or the officers at this point.

Another officer approaches, and Sergeant Pietrzak turns starts to sequester himself and ends the recording.

identification to that officer and

Officer Pollard (Axon Body 3 X60A2462S)

Duration: Seven minutes, one second (07:01)

Time Stamp - Initial: 2023-07-26 22:49:04 -0600

Time Stamp - Final: 2023-07-26 22:56:00 -0600

Officer Pollard's camera is activated after the shooting has ended. His video does show that he swapped the magazine in his gun with one of his spares.

Officer Rogers (Axon Body 3 X60A4331J)

Duration: Eleven minutes, twelve seconds (11:12)

Time Stamp - Initial: 2023-07-26 22:48:15 -0600

Time Stamp - Final: 2023-07-26 22:58:23 -0600

Officer Rogers' camera is activated while he is on foot, north of W Washington Street, on the west side of N 19th Street. Sergeant Pietrzak is across the street. Officer Rogers' camera is obstructed by a tree, but Juker is in the street on W Washington, and commands are being given for him to drop his gun. Officer Rogers' gun appears to be fired once before the shooting ends.

Sergeant Rush (Axon Body 3 X60A42846)

Duration: Twelve minutes, forty-three seconds (12:24)

Time Stamp - Initial: 2023-07-26 22:45:22 -0600

Time Stamp - Final: 2023-07-26 22:56:38 -0600

Sergeant Rush's camera starts as he is retrieving his rifle from the backseat of his vehicle. Commands to "drop the gun" and "get your hands above your head" can be heard as Sergeant Rush charges the rifle, 'clears the air' on the radio, and advises that they are in contact with a subject possessing a "long gun". Juker can be seen complying with these directives and walking northbound on N 19th Street with his hands raised.

Juker is instructed to get onto his knees, and he complies. Sergeant Pietrzak arrives, and Sergeant Rush briefs him. While this is occurring, Sergeant Rush's hand is blocking the view of the camera. At 22:47:37 Sergeants Rush and Pietrzak can be heard reacting to Juker's movements (as established by other OBV).

Sergeant Rush moves south along the west curb of N 19th Street. Commands to stop can be heard and gunshots can be heard while Sergeant Rush is moving south. Gun fire continues to be heard while Sergeant Rush moves across the street. By the time he reaches the vehicles on the east side of the street, Juker can be seen lying in the road on W Washington Street.

Orders are being given by other officers for Juker to drop the gun. Intermittent gun shots from officers can be heard and Juker is seen moving after one of the shots. Sergeant Rush appears to shoot (03:00 / 22:48:22) four times in total.

At 22:50:48, Sergeant Rush assumes Incident Command and advises as much on the radio. Sergeant Rush's camera was deactivated after Juker was secured.

Officer Sousa (Axon Body 3 X60A4333D)

Duration: Eight minutes, fifty seconds (08:50)

Time Stamp - Initial: 2023-07-26 22:47:12 -0600

Time Stamp - Final: 2023-07-26 22:55:34 -0600

Officer Sousa's camera is activated while he is on foot. He is running while multiple gunshots can be heard and approaches the location of the shooting southbound on N 19th Street. I could not discern where he discharged his rifle, but appeared it was possibly while positioned at the hood of (possibly) Officer Fiddler's vehicle. After the shooting is concluded, he joins Sergeant Pietrzak.

Private Citizen Video:

Boise Police Officers conducted a canvas of the area around the shooting to ensure no one needed medical attention, to start to identify damage, to identify witnesses, and to start to identify potential private video surveillance that might have captured relevant activity. These efforts were followed up by CITF investigators. Supplemental reports and associated recordings should be reviewed for a more complete representation of those efforts.

Video Evidence: 1821 W Washington Street:

Video footage was obtained from 1821 W Washington Street, Northwind Computers. Two camera

angles were provided, and from viewing them, it appears the cameras are positioned near the peak of the roof, with one camera (ch5) labeled as "Washington NE" facing predominantly north and the other camera (ch1) labeled as "Washington NW" facing predominantly east. The fields of view cross/overlap over the entrance to the building.

The ch5 video captured a significant portion of the encounter between Juker and law enforcement and has audio. The ch1 did not provide much information of any significance. The following descriptions/timelines relate to that interaction itself:

File Name: N842A8 ch5 main 20230726224224 2023072630000.day

File Size: 153 MB

Duration: Seventeen minutes, 35 seconds (17:35)

Time Stamp - Initial: 07-26-2023 10:42:23 PM

Time Stamp - Final: 07/26/2023 10:59:58 PM

This video is from a camera positioned near the peak of the room of 1821 W Washington Street, facing north/northwest. The video has a 'watermark' in the lower left corner that reads, "Washington NE", and a date/time stamp in the upper right corner. The timestamp on the screen coincides with the date/times utilized as part of the file name. The video is in black and white, or a night mode, and has sound. From the video, the following is observed:

- 02:20 (duration) / 10:44:43 PM (timestamp): A Boise police SUV proceeds north through the intersection (2:20 / 10:44:43 PM). It does not have emergency lights or sirens activated but, does have normal vehicle lighting (head and taillights). Those are extinguished as it is exiting the intersection. Another SUV that is 'blacked out' (no headlights or taillights). Based off other investigative information, these would have been Officer Pollard and Sergeant Rush, respectively.
- 02:26 / 10:44:49: While they are traveling north, what sounds like a gunshot is heard, and both vehicles proceed to come to a stop.
- 02:41 / 10:45:04: Juker is seen walking in the middle of the road, northbound on N 19th Street, through the intersection. The rifle is being held in his right hand, with the muzzle directed skyward. He appears to be wearing a 'hoodie' type sweatshirt. This was preceded by what sound like verbal statements, but they were undiscernible. As he exits the intersection, both hands a raised, and something else is said. It is possible he was calling out "Friendly!" as he was approaching the stopped officers.
- 02:59 / 10:45:22: A light is activated near the police cars, followed by clearly audible commands, "Drop the gun, now! Drop the gun!" The lighting changes, and Juker is illuminated. He no longer has the gun in his hand and his hands are raised. He follows directions as more commands are given.
- 03:21 / 10:45:44: A white Nissan Altima, determined to be driven by approaches the intersection, traveling the same path that the officers and Juker had. The vehicle stops prior to entering the intersection, pauses, then turns onto W Washington St

and parks in front of 1821 W Washington. gets out of his car and stands by it.

03:40 / 10:46:03: A dark SUV travels north on N 19th, coming up behind the Altima prior to it turning. This is subsequently learned to be Officer Fiddler. Officer Fiddler positions and repositions his vehicle. Can be heard telling someone he would have to call them back, and begins walking out to the intersection.

- 05:17 / 10:47:40: Officers can be heard addressing Juker. See the accounting of OBVs above for the verbiage, but this coincides with Juker starting to get up off his knees (not visible in this video).
- 05:25 / 10:47:48: Juker has retrieved the rifle and is at the sidewalk intersection on the northeast corner of 19th and W Washington, he has turned back towards officers that have been pursuing him and issuing orders. It appears that there is a muzzle flash from his rifle.
- 05:32 / 10:47:55: Juker is on the ground. Numerous shots were fired from officers and from Juker. Juker continued to shoot as he backed into the roadway before going to the ground. When the shooting started, moved to the passenger side of his car and got on the ground.
- 05:43 / 10:48:06: Juker is on his back with his head to the east and his feet to the west. He raises the rifle from the side or over his head in an arcing motion to bring the barrel westward, possibly towards Officer Rodgers' or west down W Washington Street. Officers have been heard ordering him to drop the gun and identifying themselves verbally as police.
- 06:03 / 10:48:26: Juker discharges the rifle three times and is then motionless. Orders for him to drop the gun continue.
- 07:05 / 10:49:28: A patrol car is driven into the scene from the north on N 19th Street.
- 07:31 / 10:49:54: A car drives north on N 19th St and turns east onto W Washington and drives between car and Juker. gets up and starts running to the south and is ordered to the ground by officers.
- 13:21 / 10:55:44: Patrol car starts moving up towards Juker with officers on foot with it.
- 13:59 / 10:56:22: 40mm Less-Lethal is announced and discharged. No response from Juker.
- 14:02 / 10:56:25: K9 on lead makes contact with Juker. No response from Juker. The K9 is used to pull Juker towards the officers and away from the rifle. He is placed in custody and officers begin to address his injuries. Other officers begin checking the area, including contacting
- 16:15 / 10:58:38: Fire arrives on scene.
- 17:35 / 10:59:58: Recording ends.

****:

File Name: N842A8_ch5_main_20230726230000_20230726233003.dav

File Size: 669 MB

File Duration: Thirty minutes, two seconds (30:02)

Timestamp - Initial: 07-26-2023 11:00:00 PM
 Timestamp - Final: 07-26-2023 11:30:00 PM

****:

This video is from the same camera and is a continuation of the previous video.

- 01:18 / 11:01:17: Ambulance / EMS arrive on scene, entering the scene on W
 Washington St, westbound in the 1800 block.
- 15:51 / 11:15:30: (Approximate) Emergency Service Personnel / Fire have stopped attending to Juker. Collecting gear and departing.

• 18:16 / 11:18:05: is being walked west along on the sidewalk accompanied by two officers. They cross N 19th Street and leave the view of the camera. They reemerge crossing W Washington Street northbound and continue north on the sidewalk.

• 27:28 / 11:27:27: An officer goes to the car that was used to approach Juker and turns off some of its lights. They appear to be looking for something, as the interior lights get turned on while they are in the car.

Another video, N842A8_ch5_main_20230726224139_20230726224224.dav, precedes the contact with law enforcement. It does not show any activity, but starting at approximately 00:28 / 10:42:06, the sound of multiple apparent gunshots can be heard.
 :

Video Evidence: - Ring Camera:

The residence at has a Ring Doorbell camera system. Video recorded by the system was provided to ISP Detective Szeles. I received a copy of the video and reviewed it. The video did not provide any direct visual documentation of the shootings. The audio from the recording did capture audio of orders being given to Juker by Officer Pollard.
 :

Officer Interviews

:

Officer Interview: Pollard, R #994

Recording: Brumbaugh - Pollard(1)

Brumbaugh - Pollard(2)

On July 31, 2023, at approximately 1005 hrs, Boise Police Detective M Canfield and I met with Officer Pollard and his attorney, Chad Johnson, at Mr. Johnson's office, located at 1516 W Hays Street, in Boise. My contact with Officer Pollard was audio recorded, and those files were later transferred to the folder associated with this incident on the designated server at the Garden City Police Department.

After being admonished that we were conducting a criminal investigation of the shooting that occurred on N 19th Street, and therefore he was not required to speak with us, Officer Pollard agreed to speak with us. The interview was guided by the CITF prepared questions for involved officers. At the conclusion of the initial interview, Officer Pollard and Mr. Johnson reviewed Officer Pollard's On Body Video, and then rejoined Detective Canfield and I to finish the interview. Note: Mr. Johnson was provided with a thumb drive which contained Officer Pollard's OBV. Mr. Johnson and Officer Pollard were instructed not to make any copies of the video and that I would need the thumb drive returned when they were done with it. Neither Detective Canfield nor I were present for their protected review and discussion of the video.

&#13:

Officer Information: & #13;

 Name:
 Ryan Pollard

 Age:
 27 years old

 Rank:
 Officer

 Badge Number:
 994

 Radio Designator:
 2316

 Vehicle Number:
 078

Date of Employment: March 2020

Years of LE Experience: Over three years

Prior LE Experience: None Assignment: Patrol

Shift and Work Hours:

Specialized Training and Background: POST Academy,

****;

Weapon Information: & #13:

Make: Glock

Model: 5th Generation Glock G17

Caliber: 9mm Finish: Blued

Modification: Red Dot sights

Ammunition Used: & #13;

Number of rounds in the weapon: 17 + 1 in the chamber

Reason for carrying as such: Full capacity of magazine/weapon
 Personal or Department Issued: Department issued ammunition

&#13;

Uniform / Dress:

Officer Pollard was wearing his department issued uniform, Exterior Ballistic Vest/Carrier and Duty Belt with duty gear distributed across both platforms, and a Boise Police Department hat. The carrier has the Bosie Police Department (badge) patch, with "Police" patch below it, name on the opposing side on the front, with "Boise Police" in large writing on the back. The hat has the department badge design on the front of it.

:

Ante-Incident Events:

The evening had been busy. Officer Pollard was assigned to "
- however, the suspect vehicle in a Hit-and-Run report he had taken was located in Ann Morrison Park, so he had been there preceding the call involving Juker. While processing the vehicle, an aggravated assault call came out at Ann Morrison Park, and he responded/assisted with that.

:

Following the aggravated assault in Ann Morrison Park, Officer Pollard was en route to the Downtown Substation, when the call involving Juker came out.

&#13;

Officer Pollard was not aware of any similar crimes being previously committed in the area of the call.

:

Statement Regarding the Incident:

I asked Officer Pollard to walk me through the call from his point of view. He provided information that included the following information. However, the audio recording should be reviewed for the exact details of his statement.

The call came out while he was eastbound on Main Street driving to the substation near 15th Street. He was intending to initiate some report face sheets and use the restroom. As he was approaching the substation, Officer Pollard heard Officer Lee say something to the effect of, "3455, my subject is actively firing rounds," on the radio.

Officer Pollard "immediately" accessed Officer Lee's call, using his Mobile Data Terminal (MDT), saw that it was a Crisis call, assigned himself to the call, mapped the location, and found that he was "a few blocks away" from it. Officer Pollard drove N 15th Street to State Street and then west on State

Street.:

&#13;

Officer Pollard was "on scene" prior to receiving any updated information on the radio. Officer Pollard noted that he was lacking information: whether Officer Lee was on scene and actively being fired upon or if Officer Lee was nearby and hearing gunfire. As such, Officer Pollard did not know what was actually occurring.

While approaching N 19th Street, he noticed another unit behind him, and recognized that at least one other officer was with him. This unit was later identified by Officer Pollard as being Sergeant Rush. From the map, it appeared that the call was near the intersection of 20th and W Washington Streets, or "a little north" from that location. Upon reaching N 19th Street, Officer Pollard turned north and turned off his lights, proceeding "blacked out". Sergeant Rush followed suit.
 :

He looked to his left (west) as he passed through the intersection of N 19th and W Washington but did not see or hear anything (his windows were open slightly). He then parked on the west side of N 19th Street, between W Washington and Resseguie, closer to Resseguie. (Note: Resseguie turns into Ellis Avenue at N Harrison Blvd, so what Officer Pollard was referring to as Resseguie was most likely a reference to Ellis.) Sergeant Rush parked directly behind him, and they both opened their doors.:

As they were getting out of their vehicles, Sergeant Rush said something to the effect of, "He's right behind us. He's got a long gun." Officer Pollard could not see south on N 19th Street because his line of sight was obstructed by Sergeant Rush's car. However, with the information from Sergeant Rush, he exited his car with his duty weapon drawn.

&#13;

Sergeant Rush's car door was left open, and Officer Pollard thought Sergeant Rush moved to the rear of his (Sergeant Rush's) vehicle, presumably to retrieve his "long gun" (patrol rifle). Officer Pollard believed, but was not certain, that Sergeant Rush was driving a lieutenant vehicle, which would not have had a rifle rack in the "cab".
 .

Officer Pollard's "first thought" was to provide Sergeant Rush with cover and he moved to the front passenger side corner of Sergeant Rush's vehicle. He saw a subject (Juker) with an AK-47 walking towards them on N 19th Street from W Washington Street. Juker was approximately 25 to 30 yards away at that time and walking towards them.
 :

Officer Pollard activated his weapon light (a flashlight mounted to his handgun) and pointed it south on N 19th Street to provide light. He could not recall if he identified himself specifically as "Boise Police", but that it is standard for him to do so in such instances (training, scenarios, calls that necessitate such announcements), and started issuing commands to "Drop the gun".

Juker complied by turning and placing the rifle on the hood of a parked car.

He issued commands for Juker to keep his hands above his head, and Juker complied. Juker complied with all of his commands at this point.
 :

Officer Pollard had Juker continue walking until he was near the closest parked car on the east side of the street. However, Sergeant Rush instructed him to have Juker move closer to them in order to increase his separation from the gun.

Officer Pollard explained that his thought process at the time was that Juker was being compliant and

had relinquished the weapon, he assumed that Juker knew that they were police officers, that hopefully being the police would be a sign of help for Juker, given that it was a Crisis call, and was concerned that Juker had access to additional weapons, such as a pistol. Because of those concerns, Officer Pollard wanted to maintain a certain amount of distance between Juker and them. :

:

He directed Juker to the middle of N 19th Street, approximately 10 to 15 yards from both officers and the rifle, had him get down on his knees, and interlace his hands on the top of his head. Juker complied with all of these directions, too.
 :

Once Juker was on his knees, Officer Pollard instructed Juker to not move and asked him if he understood the instructions. Juker mumbled a response that was "gibberish" and longer than a yesno response.

Officer Pollard provided an update on the radio the effect of, "2316, Clear the air, we have a subject that approached us with an AK47, he's dropped the gun, he's compliant at this time, he's on his knees, we're at N 19th and W Washington, or just north of that intersection". Officer Pollard said, "and I specifically gave out directions, "Do not come in from the south" due to crossfire issues."

At that time another "blacked out" (no lights on) Ford Explorer was pulling in from the south and parked on the east side of N 19th Street, south of Juker. This was occupied by Officer Fiddler, who got out and moved to the west side of the street and moved north to mitigate the crossfire effect.

:

When Officer Fiddler neared being perpendicular to Juker on the sidewalk, Juker turned looked towards Officer Fiddler and then "immediately, hands on the ground, popped up, into a full standing position, turns and sprinted directly away from us... in the direction of where he put the gun." All three officers issued multiple commands for Juker to stop.
 :

Officer Pollard observed Juker run to the first parked car in the line of cars parked on the east side of N 19th Street. Juker paused there and Officer Pollard believed he was looking for the gun. Juker then went to the next car in line and moved behind the first. Officer Pollard lost sight of him. This was where Officer Pollard remembered him to have left the gun when previously ordered to drop it.

Officer Pollard ran diagonally towards those cars, roughly maintaining the distance of 10 to 15 yards between them. He paused when he lost sight of Juker. Officer Pollard did not see Juker pick up the gun, but next saw him near the intersection of N 19th and W Washington Streets where Juker turned back towards them, moving backwards and "opened fire" at them. Officer Pollard saw multiple muzzle flashes from Juker's weapon.

Due to the pause, Officer Pollard estimated his distance to be approximately 25 yards from Juker as Juker was entering the intersection. He noted that the muzzle flashes did not appear to be aimed north up N 19th Street, but rather in a northwest direction towards where Officer Fiddler and Sergeant Rush had been. Officer Pollard believed that Juker was shooting directly at them. Officer Pollard remembered seeing three muzzle flashes from Juker's weapon.
 :

Officer Pollard raised his weapon and "put the dot on the subject in the middle of the street, fired the first round". He remembered the "recoil coming back" and seeing Juker still standing with the rifle in his hands and Officer Pollard fired a second time. He said that he remembered the dot being higher for the second shot.:

:

Juker was falling to the ground as the gun returned into position from the recoil of the second shot. And had the rifle on his chest. Officer Pollard remembered seeing two more muzzle flashes from Juker's weapon while he was on the ground. Officer Pollard again lost most of his ability to see Juker due to the cars between them.

:

Officer Pollard estimated between 20 and 30 shots were fired during the exchange, and noted that he fired two, himself.

:

Officer Pollard realized that Officer Sousa had come up to him and Officer Pollard observed that he had a rifle. With Officer Sousa present with him, Officer Pollard intended to provide updated information on the radio. When he keyed his microphone, he saw Juker roll over towards them and fire another round. This round was fired into the "concrete" but towards Sergeant Rush and Officer Fiddler. Officer Sousa then fired his gun. Officer Pollard believed that Officer Sousa fired twice at that point.

Juker fell back on the ground and appeared "lifeless", but still had the rifle on his chest. Prior to that he had been moving about.

****:

Officer Pollard then provided an update on the radio regarding Juker being down and needing units for traffic control. It was at this point that he became aware of Sergeant Pietrzak's presence to his left. Sergeant Pietrzak began giving commands and they started handling items such as accounting for the officers on scene and ensuring none were injured, traffic concerns, and requests for a K9 unit and a 40mm to assist in taking Juker into custody.

Officer Pollard utilized a shield to provide cover. They utilized a patrol car to move a team up to Juker and a "life check" was performed and Juker was the secured. Officer Pollard was then segregated as part of the CITF protocols and Officer Strodbeck arrived and acted as his escort officer.
 :

Following this narrative, follow up questions were asked of Officer Pollard.
 :

Verbal Commands Given: "Stop" when Juker turned to run. He did not remember other specifics. He yelled these commands and believed that they were clear.

Officers On Scene: Officers that Officer Pollard was aware of at the scene during the shooting and/or leading up to Juker being secured, consisted of the following:

- Sergeants Rush, Pieterzak, and Miller.
- Officers Pollard, Fiddler, Sousa, Rogers, Lee, Howarth, Viens, Stace, Strodbeck, and Mackie Barber and her trainee.
- Lieutenant Butler

:

Crimes: Crimes that Juker had committed, was believed to have committed, or was suspected of committing prior to deadly force being utilized against him consisted of:

Prior to his arrival on scene:

Discharge of Firearm Within City Limits

Possibly Discharge of a Firearm into an Occupied Dwelling

Use of a Firearm in the Commission of a Crime

On Scene Conduct:

Resisting by failing to comply with commands to stop

Attempted Homicide

Aggravated Assault

****:

Officer Pollard was unaware of prior crimes of this nature in the area prior to responding to the call. Additionally, he did not know Juker prior to the call. It should be noted that he stated that he still did not know who the suspect was at the time of the interview.

Feelings of Being Threatened: Officer Pollard noted the following actions taken by Juker that made him feel threatened: #13;

Juker had been firing rounds in the city

Juker approached them with rifle in a "low-ready" position

Juker fleeing in order to retrieve the rifle

Juker retrieving the rifle and firing it

Thoughts Regarding His Life, the Lives of Officers, and/or Civilians Being in Danger:
 While en route to the call, Officer Pollard was concerned for the lives of civilians in the area and for the life of Officer Lee.:

When Juker retrieved the rifle and fired it towards Sergeant Rush and Officer Fiddler, that gave Officer Pollard concern for their lives.

Officer Pollard had been in the middle of the street, and while not directly aimed at him, Juker's gunfire was towards the north where he also was.

Shots Fired and Location Fired From: Officer Pollard stated that he fired two rounds during the incident and fired them while in the middle of N 19th Street, between W Washington and Resseguie (Ellis).

&#13;

Alterations to Crime Scene, Whether Intended or Not: Officer Pollard did not alter the scene.

Lighting Conditions During the Incident: Officer Pollard stated that the area was not well lit. The majority of the lighting was generated by officers' weapon mounted lights, or other light that officers provided. He did not recall a bright street lights, or things of that nature.

Officer Pollard did not believe the lighting conditions affected the incident, either positively or adversely. He felt that Juker must have been able to see him proceed through the intersection of N 19th and W Washington when he was arriving. He felt that Juker had to have identified them as law enforcement officers at that time, and that that was why he had been approaching them. As such, he did not feel that the lighting conditions negatively affected the incident or its outcome.

Even though it was not daylight conditions, Officer Pollard felt he was able to see the weapon clearly and that he was able to clearly see Juker as he was walking up the road towards Sergeant Rush and

him. After his initial approach, Juker was bathed in lighting from law enforcement, so the conditions did not adversely affect the contact from the law enforcement side of the equation, either. :

Weather Conditions During the Incident: The weather conditions at the time of the incident as clear and warm with no other factors. He did not believe weather conditions played a role in the incident. :

:

Could the Suspect Have Given Up or Stopped the Incident at Any Time Prior to the Use of Deadly Force: & #13:

Juker could have continued to comply with law enforcement directions. He could have remained in the position he had been in while they were awaiting other officers. :

****;

I asked Officer Pollard additional questions that arose during his responses to that point.

I asked where the mapping program was taking him to. He explained that the computer generates a route to the call. He had intended to park a block or so away from that location and then get further information. He did not know specifically where the address of the call was.

Due to the emergency response to the call, he did not obtain any information from the CAD • (Computer Aided Dispatch) system, other than it being a Crisis call.

• Juker did not make any statements that Officer Pollard was aware of after the mumbling response he received, and which is documented above.:

Life Check: Examples of a Life Check, as Officer Pollard referred to earlier in the interview &bull: include a K9 being used to pull a suspect away from their weapon, and the use of Less Lethal 40mm munitions to prompt a reaction from the suspect that still has access to the weapon before officers approach the subject. In this instance, Officer Pollard heard the deployment of the 40mm, but did not see it.

Officer Pollard did not have any contact with the suspect once he was in custody. &bull:

Following my additional questions, Mr. Johnson asked some clarifying questions of his own. From these questions, the following information was obtained:

&bull: When Juker first started firing towards Sergeant Rush and Officer Fiddler, Officer Pollard had moved. However, the direction Juker was shooting would have been the area from which Officer Pollard had been giving his command from, prior to moving.

&bull: Officer Pollard does not typically activate his OBV while en route to a call. Rather he activates it when getting out of his car, after his arrival. Due to Sergeant Rush's warning that they were being approached by Juker carrying a "long gun", activating his camera was not his first priority. Drawing his weapon and using both hands for that prevented him from activating his camera initially, and then he became "hyper-focused" on the events that were occurring and did not activate his camera until after the shooting when he realized he was not recording.:

&bull: Officer Sousa and he both performed tactical reloads after the initial shooting. It was during this time that Officer Pollard realized his camera was not activated. \$\%\#13\$;

&bull: Officer Pollard's camera is supposed to activate when his weapon is drawn from its holster. It is also supposed to activate if a nearby officer unholsters their weapon. Neither of these things activated his camera. However, the two closest officers to him, Sergeant Rush and Officer Sousa, were both utilizing rifles, so their handguns were not drawn. **&**#13:

I followed up with Officer Pollard after Mr. Johnson finished his questions. In doing so, I learned:

&bull: Officer Pollard's OBV did not work as it was designed to and that this not uncommon. There have been instances of officers' cameras not activating when they should and of activating

when they should not (for example, rocking against his holstered pistol while sitting in his car).
 • The camera system has two modes: "Ready Mode" and "Sleep Mode". In Ready Mode, the camera, when activated, will record 30 seconds of video prior to activation, with audio starting at the time it of the activation. Officers are ordered to use Sleep Mode when in the station or bathroom to avoid inadvertent recording occurring from automatic activations.

• Officer Pollard did not know which mode his camera was in at the time of the incident. However, immediately prior to responding to the call, Officer Pollard had been intending to both go to a station and to use the lavatory. As such, it was possible that he had switched his camera to Sleep Mode in anticipation of going into the substation.
 :

We then took a break while Officer Pollard and Mr. Johnson reviewed Officer Pollard's OBV. After they returned to the conference room, I asked if reviewing the video prompted any memories or brought any items needing clarification to Officer Pollard's attention.

• From reviewing the video, it was determined that it was in Ready Mode at the time of the incident.:

• Cars parked on the east side of N 19th Street consisted of two vehicles, Officer Fiddler's vehicle, and a white Jeep (in that order going from north to south). Officer Pollard had positioned himself by Officer Fiddler's vehicle during the shooting, and that was most likely where he fired from.

After discussing those points, we concluded the interview. The recordings should be reviewed for the full and exact details of the interview.

Officer Interview: Sousa, C #995

Interviewers: Detectives Bryant (ACSO), Schofner (BPD), and Miraglia (BPD)

On July 28, 2023, Officer Sousa was interviewed by Ada County Sheriff's Deputy Detective Bryant and Boise Police Detectives Schofner and Miraglia. I reviewed Detective Bryant's report documenting the interview, which included the following:

• Officer Sousa deployed his assigned .223 caliber FN15, short-barrel rifle during the incident.

• His magazines are loaded with 28 rounds.

• Officer Sousa deployed the rifle due to the nature of the call and his belief that he was responding to an active shooter.

• He was wearing a Boise Police unform with markings identifying him as a law enforcement officer, and he was driving a marked police vehicle.

• Officer Sousa's fears:

o Juker was possibly having a mental health issue.

- o Juker was firing rounds from his residence.
- o Juker was moving through the neighborhood and shooting placing officers and citizens at risk.

• Officer Sousa believed that Juker could have stopped the incident prior to deadly force being used:

o Juker had been reported to have been "proned-out" and compliant at one point.

Detective Bryant's supplemental report and recordings of the interview should be reviewed for more complete details.

Officer Interview: Howarth, J #1061

Interviewers: Detectives Stoffle (MDP) and M Canfield (BPD)

On July 29, 2023, Officer Howarth was interviewed by Meridian Police Detective Stoffle and Boise Police Detective Canfield. I reviewed Detective Stoffle's report documenting the interview, which included the following:

• Officer Howarth was wearing a Boise Police uniform with markings identifying him as a law enforcement officer.

• He deployed, but did not discharge, his department issued 9mm Glock 17 pistol.

• Officer Howarth was present while Officer Lee spoke telephonically with Juker. He described Juker as "just having some complications speaking, disclosed to us that he's drunk and had ingested heroin."

• During the call, Officer Howarth heard five gunshots, which changed his perspective to believe that Juker was homicidal.

• When Officer Howarth was in the area of N 19th and Resseguie, he heard officers yelling and saw their flashlights moving southbound.

• Officer Howarth believed that multiple rounds went by him as he heard "rounds kind of whizzing near [him]". He believed that three or four bullets came near him over his head.

• He believed that Juker had committed the following crimes prior to deadly force being used: Unlawful Discharge of a Firearm in City Limits, Shooting into an Occupied Dwelling, Aggravated Assault on Officers, and Resisting and Obstructing [Officers].

• Officer Howarth felt that Juker had numerous times during which he could have ended the incident, to include: complying with officers' directives, dropped the weapon at any point, stayed at his home, and to have left the firearm alone.

Detective Stoffle's supplemental report and recordings of the interview should be reviewed for more complete details.

Officer Interview: Rogers, D #1050

Interviewers: Detectives Thorndyke (GCPD), Wirshing (BPD), and Krueger (BPD)

On August 1, 2023, Officer Rogers was interviewed by Garden City Police Detective Thorndyke and Boise Police Detectives Wirshing and Krueger. I reviewed Detective Thorndyke's report documenting the interview, which included the following:

• Officer Rogers deployed his department issued 9mm Glock 17 pistol during the incident.

• His magazines were fully loaded with 17 rounds each, with an additional round in the chamber.

• He was wearing a Boise Police uniform with markings identifying him as a law enforcement officer.

• Officer Rogers believed that Unlawful Discharge of a Firearm, Resist & Obstruct Officers, and Aggravated Assault had been committed prior to him utilizing deadly force.

• He thought of his family, his kids, fellow officers, and the neighborhood when Juker was shooting.

• Officer Rogers believed Juker could have stopped the incident prior to deadly force being used by complying while on his knees or while he was running and told to stop.

Detective Thorndyke's supplemental report and recordings of the interview should be reviewed for more complete details.

Officer Interview: Fiddler. C #971:

Interviewers: Detectives Stoffle (MPD) and Wirshing (BPD)

On August 1, 2023, Officer Fiddler was interviewed by Meridian Police Detective Stoffle and Boise Police Detective Wirshing. I reviewed Detective Stoffle's report documenting the interview, which included the following: \$\%\pi\$13:

• Officer Fiddler deployed is department issued 9mm Glock 17 pistol during the incident.

• His magazines were fully loaded with 17 rounds each, with an additional round in the chamber.:

• He was wearing a Boise Police uniform with markings identifying him as a law

enforcement officer.

• Officer Fiddler identified the following crimes committed by Juker: Discharge of Firearm in City Limits, Aggravated Assault upon Certain Personnel, and possibly Shooting into an Occupied Dwelling.

• Juker running from them caused him concern, those concerns elevated after he retrieved the rifle because it seemed Juker's intentions were more than simply to escape, and he feared for the lives of other officers and he when Juker started shooting. He further felt Juker was intent upon causing harm to officers and/or citizens.

• Officer Fiddler felt that Juker could have remained compliant while on his knees, could have stopped when ordered to do so after he started running, could have stopped after retrieving the rifle, could have stopped and separated himself from the rifle after the shooting started.
 :

Detective Stoffle's report and recordings of the interview should be reviewed for more complete details.:

:

Officer Interview: Pietrzak, J #753

Interviewers: Detectives Thorndyke (GCPD) and Wirshing (BPD) and Officer Hartje

On August 2, 2023, Sergeant Pietrzak was interviewed by Garden City Police Detective Thorndyke, Boise Police Detective Wirshing, and Boise Police Officer Hartje. I reviewed Detective Thorndyke's report documenting the interview, which included the following:

• Sergeant Pietrzak deployed his department issued 9mm Glock 17 pistol during the incident.

• His magazines were fully loaded with 17 rounds each, with an additional round in the chamber.

• He was wearing a Boise Police unform with markings identifying him as a law enforcement officer.

• Sergeant Pietrzak felt threatened during the incident. Juker appeared serious, had a threatening look, and immediately started shooting once retrieving his rifle.

• Sergeant Pietrzak had safety concerns based on his knowledge that the rifle rounds being fired were capable of penetrating walls, vehicles, and most ballistic shields. He was concerned the commotion would draw residents into positions of harm.

• Juker could have prevented the use of deadly force by remaining compliant while on his knees or by complying with orders to stop and could have stopped it when law enforcement started shooting or after being initially shot. Rather, Juker continued fighting until the end.
 :

Detective Thorndyke's supplemental report and recordings of the interview should be reviewed for more complete details.

&#13:

Officer Interview: Rush, K #710

Interviewers: Detectives Bryant (ACSO), Schofner (BPD), and Miraglia (BPD)

On August 2, 2023, Sergeant Rush was interviewed by Ada County Sheriff's Deputy Detective Bryant and Boise Police Detectives Schofner and Miraglia. I reviewed Detective Bryant's report documenting the interview, which included the following:

• Sergeant Rush deployed his department issued .223 caliber FN15 patrol rifle.

• The rifle was loaded with department issued ammunition, but he did not know if there were 27 or 28 rounds in loaded in the magazine during the incident.

• He was wearing a Boise police uniform with markings identifying him as a law enforcement officer.

• Sergeant Rush believed Juker had committed Aggravated Assault on Law Enforcement and Unlawful Discharge of a Firearm prior to using deadly force against Juker.

• Sergeant Rush felt threatened due to Juker actively shooting at officers. Additionally, he heard a gunshot that he thought was at him and when parked his vehicle, he thought he would be killed while sitting in the vehicle. Furthermore, he was concerned for the safety of citizens in the area, too.

• The threat that Juker presented with the rifle was heightened due to the superior firepower in comparison to his 9mm handgun. This prompted him to deploy his patrol rifle.

• Sergeant Rush believed Juker could have given up multiple times. He felt that Juker was feigning surrender when initially complying by placing the rifle down and getting onto his knees as directed.

Detective Bryant's supplemental report and recordings of the interview should be reviewed for more complete details.

Conclusion/Disposition:

Summary

Over the course of this investigation, information was obtained from a variety of sources, to include statements by involved officers, statements from witnesses, On Body Video (OBV) recordings produced by involved officers, crime scene evidence and documentation, private party video recordings, dispatch logs and recordings, and medical examiner information. The following is a summary of events based upon available information.

On July 26, 2023, at approximately 2224 hrs, Macey Jaden Juker telephoned Ada County Dispatch via the 9-1-1 emergency line from Records were later found connecting this number to Juker. Juker reported subjects attempting to force entry into his residence for the purpose of killing him. He reported, "Radiation is melting my brain." His responses to questions were very slow and he told Officer Lee that he was very drunk and had obtained heroin.

Juker informed Dispatch that he was in possession of an assault rifle, and gunshots could be heard over the phone and in open air while he was speaking with Officer Lee.

Juker walked up behind responding officers Sergeant Rush and Officer Pollard in the 600 block of N 19th Street. Juker was armed with a rifle at that time but complied with their directions to put it down and with directions to kneel in the street with his hands on his head.

As additional officers arrived, Juker's compliance ended. He got up, ran to his rifle, retrieved it, and ran away from the officers. As he neared the intersection with W Washington Street, he turned and brough the rifle up towards officers and started shooting.

Officers responded by shooting at Juker, hitting him multiple times. Juker ended up lying on his back in the middle of W Washington Street but failed to comply with continued commands to relinquish the weapon. Instead, he raised and fired additional rounds, prompting additional shots being fired by officers.

Juker was separated from the weapon and taken into custody with the assistance of a 40mm less-lethal munition deployment and a K9 deployment. Once in custody, officers and then emergency medical responders began providing medical assistance. Juker succumbed to his wounds and was pronounced deceased at the scene.

Documentation of the incident and interactions leading up to it include Dispatch recordings and logs, officers' on-body video recordings, private citizen recordings, and witnesses. All information provided consistent corroboration and/or establishment of the above-described events.

Alcohol, marijuana (and/or related substances), and a substance that appeared consistent with heroin were located during the execution of a search warrant for Juker's residence. There was evidence that he had fired the rifle from that location towards the garage of a neighboring residence.

During interviews, officers described Juker's actions causing them to fear for their own safety, the safety of other officers, and/or the safety of citizens/residents in the area. All of the officers described multiple avenues Juker could have taken to avoid and/or stop the use of deadly force against him, but chose not to.

Abbreviated timeline:

2224 hrs: Juker contacted Ada County Dispatch.

2240 hrs Officer Lee reported hearing shots fired over the phone and in open air

2245 hrs: (Approx) Juker walked up to Sergeant Rush and Officer Pollard initiating their contact with him. He is compliant, disarms himself, and is detained on his knees.

224737 hrs: Juker gets up and runs, retrieving his rifle.

224747 hrs: Juker's first shot / Officer Fiddler almost simultaneously shoots

224824 hrs: Juker is supine in the street and shoots three more times.

224827 hrs: Final shot of the incident is fired.

231149 hrs: EMS pronounces Juker deceased at the scene.

Multiple residences and vehicles were struck by projectiles during the incident. However,

there were no reported or known injuries to officers or citizens.

A final report from the Ada County Coroner's Office is still pending. Therefore, Juker's toxicology results are not yet known.

Disposition:

This report is being routed to the Ada County Prosecutor's Office for review and final disposition.

SEE RELATED SUPPLEMENT REPORTS AND DOCUMENTATION FOR FURTHER INFORMATION

Officer Signature

"I have affixed my digital electronic signature to this document as proof that I declare under penalty of perjury pursuant to the law of the State of Idaho, that the information contained in this document and attached reports and documents that may be included herein is true and correct to the best of my information and belief."

Officer(s)		
Involvment Type:	Officer Name:	Date:
Reporting	Faulkner, Tysend GP1331	07/27/2023 19:32
Approving	Faulkner, Tysend GP1331	07/27/2023 19:33
#Error	Rosen, Aaron S GP1344	08/01/2023 13:05
Approving	Dozier, Jayme GP1328	08/02/2023 11:21
Assisting	Lythgoe, Angela GP1251	08/06/2023 23:49
Approving	Lythgoe, Angela GP1251	08/06/2023 23:54
Reporting	Faulkner, Tysend GP1331	08/10/2023 14:32
Approving	Terrall, Tom L GP1502	08/10/2023 14:34
#Error	Mitchell, Lisa M GP1493	07/28/2023 09:00
Approving	Canfield, Andrew GP1330	08/31/2023 15:42
Assisting	Vargas, Samantha GP1501	07/28/2023 09:27
Approving	Canfield, Andrew GP1330	08/31/2023 15:47
Assigned To	Thorndyke, Joshua GP1313	08/01/2023 09:17
Approving	Canfield, Andrew GP1330	09/15/2023 09:43
Assisting	Dozier, Jayme GP1328	07/29/2023 14:57
Approving	Patterson, Tom GP1255	10/03/2023 13:09
Assigned To	Brumbaugh, John GP1246	07/27/2023 17:03
Approving	Dozier, Jayme GP1328	12/26/2023 07:01



Garden City Police Dept.

301 EAST 50TH STREET GARDEN CITY, IDAHO 83714 (208)472-2950

Initial Incident Report

Incident									
Date & Time Occurred: End Date & Time:				Date & Time Reported:		Internal Incident Status:			
07/26/23 22:25	07/26/23	3 23:22		07/26/23 23:22	ACTIVE				
Location of Occurrence:			Location (commonplace name):						
N 19th St / Washington									
Apartment:			City:		State:	Zip:			
Bois			Boise		Idaho	83702			
Prosecuting Attorneys:			Call Number:						
		23-0237393	I						
Case Status Date:									

Probable Cause

Critical Incident involving Boise Police Ada County DR# 23-7087 Boise Police DR# 23-312-299 Garden City Police DR# 23-001433 Meridian Police DR# 23-4787

Offense Control of the Control of th										
GCC-Officer Information Officer Information Report										
Felony/Misdemeanor:	Count:	Attempted/Completed:								
INFO		Completed								
Hate Crime:	Aggravated Circumstances:	Criminal Activity/Gang Info:								
NONE										
Location Type:	Method of Entry:	Points of Entry:								
Highway/Road/Alley/Street/Sidewalk										
Offender Suspected of Using:										
Drugs										
Security Devices										
Neighborhood Canvas										
Neighborhood Canvas:	Other Canvasing:									
Yes, Identifies in report										

Suspec	t															
JUKER, MACEY JADEN						Sex:	MALE	DOB:			Age:	28				
					Height:	600	Weight:		.70	Eyes:	Blue					
				P.O. Box			Race:	WHITE				Ethnicity:	NOT HI	SPANIC	OR	
							Build:					Hair Color:	_	r Straw	berry	
Injuries:	Other Major Inju	ıry														
District:							Phone				SSN:					
							Phone:				DL#:					
Garden City	y Resident:	Hair Style	:		Hair Leng	th:		Facial Hair:			Glasses:		Demeano	r:		
NON-RE	SIDENT	BALD														
Suspect Ar	rested:					Suspec	t Cited		Citation I	Number:						
			Seat Belte	d		Handcu	iffs Checke	d								
Suspect Of	fense: GCC-Offic	er Infori	nation O	fficer Inf	ormation	n Repoi	rt									
Scars, I	Marks & Tattoo	s														
Type:									Loc	ation:				Active:		
Victim	- POLICE OFFIC	CED														
Sousa, C		JLN					Sex:	DOB:			Age:					
	k Stall Pl						Height:		Weight:			Eyes:				
Boise, II							Race:		vvcigric.			Ethnicity:	L	UNKNOWN		
Injuries:							Hair:									
Clothing								1								
Place of Bir	th		Drug/Alco	hol Use												
Related Ch	arges: Victim															
SMT:					Type:				Locati	on:			Α	ctive:		
- '					7,5				NCIC L					-		
Victim	- POLICE OFFIC	CER								- 3						
Fiddler,							Sex:		DOB:			Age:				
	k Stall Pl						Height:		Weight:			Eyes:				
Boise, II							Race:			Treight.			UNKNOWN		'N	
Injuries:						Hair:										
Clothing																
Place of Birth Drug/Alcohol Use																
Related Ch	arges: Victim															
SMT:					Type:				Locati	on:			А	ctive:		
									NCIC L	ocn:			- '			

Victim -	POLIC	E OFFICER										
Rogers (BPD 1050), Dominic							DOB:		Age:			
333 Mark	Stall P				Height:		Weight:		Eyes:			
Boise, ID	83704				Race:				Ethnicity:	ı	JNKNO	WN
Injuries:					Hair:							
Clothing												
Place of Birt	h		Drug/Alcohol Use									
Related Cha	raes: Victi	m										
	J											
SMT:				Type:			Locatio	n:			Active:	
				7,4			NCIC Lo					
Victim -	DOI TO	E OFFICER					Neie zo					
Pietrzak,		L OITICER			Sex:		DOB:		Age:			
333 Mark		•										
					Height: Race:		Weight:		Eyes:	NOT LITE	DANIC	OR LATINO
Boise, ID Injuries:	63/04				Hair:				Ethnicity:	NOI HIS	PANIC	OK LATINO
Clothing					Tiuii.							
Clothing												
			l									
Place of Birt	h		Drug/Alcohol Use									
Related Cha	rges: Victi	m										
SMT:				Type:			Locatio	n:		Į.	Active:	
							NCIC Lo	cn:				
Victim -	POLIC	E OFFICER										
Pollard (E	3PD 994	l), Ryan			Sex:		DOB:		Age:			
333 Mark					Height:		Weight:		Eyes:			
Boise, ID	83704				Race:							OR LATINO
Injuries:					Hair:							
Clothing												
Place of Birt	h		Drug/Alcohol Use									
Related Cha	rges: Victi	m										
SMT:				Type:			Locatio	n:			Active:	
этт.							NCIC Lo					
Victim	DOI TO	E OFFICER										
RUSH, KI		LOFFICER			Sex:		DOB:		Age:	48		
NOSH, KI	AN A							C		70		
					Height: Race:		Weight:	0	Eyes: Ethnicity:	NOT LITE	DANTO	OR LATINO
Garden City	Resident				nace.	Hair Style		Hair Length	Ethnicity: NOT HISPANIC OR LATINO Facial Hair Glasses			
						,						~

UNKNOWN													
Injuries:					Hair:								
Clothing													
Place of Birtl	h		Drug/Alcohol Use										
Related Charges: Victim													
SMT:				Type:				Locatio	n:			Active:	
								NCIC Lo	cn:				
Victim -	POLIC	CE OFFICER											
HOWART	H, JON	ATHON IAN			Sex:			DOB:		Age:	22		
					Height:		508	Weight:	130	Eyes:	Green		
					Race:					Ethnicity:	NOT HI	SPANIC	OR LATINO
Injuries:					Hair:	Bro	own						
					Phone:					SSN:			
					Phone:					DL#:			
Clothing													
Place of Birtl	h		Drug/Alcohol Use										
Related Chai	rges: Vict	tim											
SMT:				Type:				Locatio	n:			Active:	
								NCIC Lo	cn:				

		DRi	GPD23-001433
Property			
Relationship to Evidence	Belongs To		
OWNER	JUKER, MACEY JADEN		
Property Status	Property Class		
	OTHER		
Property Description	1		
Right Sock - Removed from suspect during autopsy			
Color	Quantity	Property Value	
		\$0.00	
Recovered Value	Property Location	•	
\$0.00			
Evidence Item Number	<u> </u>		
Lynderice Item Number			
Hold Reason			
EVIDENCE			
Related Charges: Property			
Property			
Relationship to Evidence	Belongs To		
OWNER	JUKER, MACEY JADEN		
Property Status	Property Class		
	OTHER		
Property Description			
Left Sock - removed from suspect during autopsy			
Color	Quantity	Property Value	
	1.0000	\$0.00	
Recovered Value	Property Location		
\$0.00			
Evidence Item Number			
Hold Reason			
EVIDENCE			
Related Charges: Property			
Property			
Relationship to Evidence			
SUSPECT	JUKER, MACEY JADEN		
Property Status	Property Class		
	OTHER		
Property Description			
Projectile from Left Back of Juker, Macey J			
Recovered Value			
NECOVERED VALUE	rioperty Location		

\$0.00		
Evidence Item Number		
Hold Reason		
EVIDENCE		
Related Charges: Property		
Property		
Relationship to Evidence	Belongs To	
	,	
Property Status	Property Class	
	OTHER	
Property Description		
Projectile from Left Buttocks of Juker, Macey J		
Recovered Value	Property Location	
\$0.00		
Evidence Item Number		
Related Charges: Property		
Property		
Relationship to Evidence	Belongs To	
	,	
Property Status	Property Class	
	OTHER	
Property Description		
Projectile from Left Shoulder of Juker, Macey J		
Recovered Value	Property Location	
\$0.00		
Evidence Item Number		
Hold Reason		
EVIDENCE		
Related Charges: Property		
Property		
Relationship to Evidence	Belongs To	
	,	
Property Status	Property Class	
	OTHER	
Property Description		

Projectile from Head of Juker, Macey J		
Recovered Value	Property Location	
\$0.00		
Evidence Item Number		
Hold Reason		
EVIDENCE		
Related Charges: Property		
Property		
Relationship to Evidence	Belongs To	
	,	
Property Status	Property Class	
	OTHER	
Property Description		
Projectile from Right Abdomen of Juker, Macey J		
Recovered Value	Property Location	
\$0.00		
Evidence Item Number		
Hold Reason		
EVIDENCE		
Related Charges: Property		
Property		
Relationship to Evidence	Belongs To	
	,	
Property Status	Property Class	
	OTHER	
Property Description		
Projectile from Stomach of Juker, Macey J		
Recovered Value	Property Location	
\$0.00		
Evidence Item Number		
Hold Reason		
EVIDENCE		
Related Charges: Property		
Property		

Relationship to Evidence	Belongs To	
	,	
Property Status	Property Class	
	OTHER	
Property Description		
Projectile from Spine of Juker, Macey J		
Recovered Value	Property Location	
\$0.00		
Evidence Item Number		
Hold Reason		
EVIDENCE		
Related Charges: Property		
Property		
Relationship to Evidence	Belongs To	
	,	
Property Status	Property Class	
	OTHER	
Property Description		
Projectile from Deep Left Back of Juker, Macey J		
Recovered Value Property Location		
\$0.00		
Evidence Item Number		
Hold Reason		
EVIDENCE		
Related Charges: Property		
Property		
Relationship to Evidence	Belongs To	
	,	
Property Status	Property Class	
	OTHER	
Property Description		
Fragments from Left Chest of Juker, Macey J		
Recovered Value	Property Location	
\$0.00		
Evidence Item Number		
Hold Reason		

EVIDENCE		
Related Charges: Property		
Property		
Relationship to Evidence	Belongs To	
	,	
Property Status	Property Class	
	OTHER	
Property Description		
Fragment from Left Lateral Chest of Juker, Macey J		
Recovered Value	Property Location	
\$0.00		
Evidence Item Number		
Hold Reason		
EVIDENCE		
Related Charges: Property		
Property		
Relationship to Evidence	Belongs To	
	,	
Property Status	Property Class	
	OTHER	
Property Description		
Fragment from Right Pectoralis of Juker, Macey J		
Recovered Value	Property Location	
\$0.00		
Evidence Item Number		
Hold Reason		
EVIDENCE		
Related Charges: Property		
Property		
Relationship to Evidence	Belongs To	
	,	
Property Status	Property Class	
OTHER		
Property Description		
Fragments from Head of Juker, Macey J		
ecovered Value Property Location		
\$0.00		

Evidence Item Number		
Hold Reason		
EVIDENCE		
Related Charges: Property		
Property		
Relationship to Evidence	Belongs To	
	,	
Property Status	Property Class	
	OTHER	
Property Description		
Fragment from Peritoneum of Juker, Macey J		
Recovered Value	Property Location	
\$0.00		
Evidence Item Number		
Hold Reason		
EVIDENCE		
Related Charges: Property		
Property		
Relationship to Evidence Belongs To		
	,	
Property Status	Property Class	
	OTHER	
Property Description		
Fragment from Right Chest of Juker, Macey J		
Recovered Value	Property Location	
\$0.00		
Evidence Item Number		
Hold Reason		
EVIDENCE		
Related Charges: Property		
Property		
Relationship to Evidence	Belongs To	
	,	
Property Status	Property Class	
	OTHER	
Property Description		

Gunshot Residue Kit collected from Juker, Macey J		
Recovered Value	Property Location	
\$0.00		
Evidence Item Number		
Hold Reason		
EVIDENCE		
Related Charges: Property		
Property		
Relationship to Evidence	Belongs To	
	,	
Property Status	Property Class	
	OTHER	
Property Description		
R Handbag from Juker, Macey J		
Recovered Value	Property Location	
\$0.00		
Evidence Item Number		
Hold Reason		
EVIDENCE		
Related Charges: Property		
Property		
Relationship to Evidence	Belongs To	
	,	
Property Status	Property Class	
	OTHER	
Property Description		
L Handbag from Juker, Macey J		
Recovered Value	Property Location	
\$0.00		
Evidence Item Number		
Hold Reason		
EVIDENCE		
Related Charges: Property		
Property		

		DK: GPD25-001455	
Relationship to Evidence	Belongs To		
	,		
Property Status	Property Class		
	OTHER		
Property Description			
Body Bag Lock #069343			
Make	Model	Serial	
		069343	
Recovered Value	Property Location	1	
\$0.00			
Evidence Item Number			
Hold Reason			
EVIDENCE			
Related Charges: Property			
Property			
Relationship to Evidence	Belongs To		
OWNER	Sousa, Craig		
Property Status	Property Class		
	FIREARMS/AMMUNITION		
Property Description			
Magazine from Rifle - 24 rounds			
Recovered Value			
\$0.00			
Evidence Item Number			
Evidence Yelli Hambel			
Related Charges: Property			
-			
Property	D		
Relationship to Evidence	Belongs To		
OWNER	Sousa, Craig		
Property Status	Property Class		
	FIREARMS/AMMUNITION		
Property Description			
Round from Chamber of Officer Sousa's rifle			
Recovered Value	Property Location		
\$0.00	.00		
Evidence Item Number			
Hold Reason			
sec reason			

EVIDENCE		
Related Charges: Property		
Property		
Relationship to Evidence	Belongs To	
OWNER	Fiddler, Chase	
Property Status	Property Class	
	FIREARMS/AMMUNITION	
Property Description		
Round from the chamber of Officer Fiddler's Glock G	17	
Recovered Value	Property Location	
\$0.00		
Evidence Item Number		
Hold Reason		
EVIDENCE		
Related Charges: Property		
Property		
Relationship to Evidence	Belongs To	
OWNER	Fiddler, Chase	
Property Status	Property Class	
	FIREARMS/AMMUNITION	
Property Description		
Magazine from Officer Fiddler's Glock G17, containing	ng 17 rounds, collected by ACSO Trejo	
Recovered Value	Property Location	
\$0.00		
Evidence Item Number		
Hold Reason		
EVIDENCE		
Related Charges: Property		
Property		
Relationship to Evidence	Belongs To	
OWNER	Fiddler, Chase	
Property Status	Property Class	
	FIREARMS/AMMUNITION	
Property Description		
2 Magazines from Ofcr Fiddler: 1 w/4 rounds, 1 w/17 rounds, collected by ACSO Trejo		
covered Value Property Location		
\$0.00		

	DK. GI D23 001+33	
Evidence Item Number		
Hold Reason		
EVIDENCE		
Related Charges: Property		
Property		
Relationship to Evidence	Belongs To	
OWNER	Rogers (BPD 1050), Dominic	
Property Status	Property Class	
	FIREARMS/AMMUNITION	
Property Description		
Magazine with 11 rounds from Ofcr Rogers' G17 pist	tal. callected by ACSO Treio	
Recovered Value	Property Location	
\$0.00	Troperty Economic	
Evidence Item Number		
Hold Reason		
EVIDENCE		
Related Charges: Property		
Property		
Relationship to Evidence	Belongs To	
OWNER	Rogers (BPD 1050), Dominic	
Property Status	Property Class	
	FIREARMS/AMMUNITION	
Property Description		
Chambered round from Ofcr Rogers' pistol, collected	d by ACSO Trejo	
Recovered Value	Property Location	
\$0.00		
Evidence Item Number		
Hold Reason		
EVIDENCE		
Related Charges: Property		
Notice Charges, Froperty		
Property		
Relationship to Evidence	Belongs To	
OWNER	Rogers (BPD 1050), Dominic	
Property Status	Property Class	
	FIREARMS/AMMUNITION	
Property Description		

2 magazines with 17 rounds each, from Ofcr Rogers, collected by ACSO Trejo		
Recovered Value	Property Location	
\$0.00		
Evidence Item Number		
Hold Reason		
EVIDENCE		
Related Charges: Property		
Property		
Relationship to Evidence	Belongs To	
OWNER	Pietrzak, Jason	
Property Status	Property Class	
	FIREARMS/AMMUNITION	
Property Description		
Chambered round from Sgt Pietrzak's G17 pistol, co	llected by ACSO Trejo	
Recovered Value	Property Location	
\$0.00		
Evidence Item Number		
Hold Reason		
EVIDENCE		
Related Charges: Property		
Property		
Relationship to Evidence	Belongs To	
OWNER	Pietrzak, Jason	
Property Status	Property Class	
	FIREARMS/AMMUNITION	
Property Description		
Magazine with 17 rounds from Sgt Pietrzak's G17 pistol, collected by ACSO Trejo		
Recovered Value	Property Location	
\$0.00		
Evidence Item Number		
Hold Reason		
EVIDENCE		
Related Charges: Property		
Property		

	DR. GPD25-001433
Relationship to Evidence	Belongs To
OWNER	Pietrzak, Jason
Property Status	Property Class
	FIREARMS/AMMUNITION
Property Description	
	alliant alliant along Tartis
2 magazines: 1 with 17 rounds, 1 with 12 rounds, or	
Recovered Value	Property Location
\$0.00	
Evidence Item Number	
Hold Reason	
EVIDENCE	
Related Charges: Property	
Property	
Relationship to Evidence	Belongs To
OWNER	Pollard (BPD 994), Ryan
	Property Class
Property Status	
	FIREARMS/AMMUNITION
Property Description	
Chambered round from Ofcr Pollard's pistol, collecte	ed by MPD Wear
Recovered Value	Property Location
\$0.00	
Evidence Item Number	
Hold Reason	
EVIDENCE	
Related Charges: Property	
Property	Palence T.
Relationship to Evidence	Belongs To
OWNER	Pollard (BPD 994), Ryan
Property Status	Property Class
	FIREARMS/AMMUNITION
Property Description	
Magazine w/17 rounds from Ofcr Pollard' s G17 pistol, collected by MPD Wear	
Recovered Value	Property Location
\$0.00	
Evidence Item Number	
Joid Dances	
Hold Reason	

	DR. GI D25 001433							
EVIDENCE								
Related Charges: Property	Related Charges: Property							
Property								
Relationship to Evidence	Belongs To							
OWNER	Pollard (BPD 994), Ryan							
Property Status	Property Class							
	FIREARMS/AMMUNITION							
Property Description								
2 magazines: 1 with 15 rounds, 1 with 17 rounds, co	llected by MPD Wear							
Recovered Value	Property Location							
\$0.00								
Evidence Item Number								
Hold Reason								
EVIDENCE								
Related Charges: Property								
, , ,								
Property								
	Belongs To							
OWNER	RUSH, KIRK A							
Property Status	Property Class							
	FIREARMS/AMMUNITION							
Property Description								
Magazine with 23 rounds from FN15 rifle collected fr	rom Sat Rush by ACSO Treio							
Recovered Value	Property Location							
\$0.00								
Evidence Item Number								
Hold Reason								
EVIDENCE								
Related Charges: Property								
Property Relationship to Evidence	Delegar To							
Relationship to Evidence	Belongs To							
OWNER	RUSH, KIRK A							
Property Status	Property Class							
Provide Description	FIREARMS/AMMUNITION							
Property Description								
Chambered round from Sgt Rush's FN15 rifle, collect								
Recovered Value	Property Location							
\$0.00								

Evidence Item Number										
Hold Reason										
EVIDENCE										
Related Charges: Property										
Property										
Relationship to Evidence		Belongs To								
SUSPECT		JUKER, MA	JUKER, MACEY JADEN							
Property Status		Property Class								
		OTHER								
Property Description										
Autopsy Photograph	s of Juker, Macey J from A	Ada Co Coroner's C	Office							
Recovered Value		Property Locat	ion							
\$0.00										
Evidence Item Number										
Hold Reason										
EVIDENCE										
Related Charges: Property										
Gun										
Gun Class:		Gun Status:								
FIREARMS										
Gun Description:										
FN15 rifle from BPD	Ofcr Sousa & collected by	ACSO Det Trejo								
Gun Type:	Gun Make:	Gun Model: Gun Caliber: Gauge: Gun Finish:								
RIFLE		FN15	.223							
Barrel Length:	Serial Number:	Value:								
	FNA020104	\$0.00								
Recovered Date:		Recovered Value:	overed Value:			Related To:				
Related Charges: Gun					ı					

Gun									
Gun Class:		Gun Status:							
FIREARMS									
Gun Description:									
Glock G17, collected	from Officer Fiddler, by A	CSO Trejo							
Gun Type:	Gun Make:	Gun Model:	un Model: Gun Caliber: Gauge: Gun Finish:						
HANDGUN	GLOCK INC - AU	G17	9mm			BLUE STEEL			
Barrel Length:	Serial Number:	Value:	/alue:						
	BTNE835	\$0.00							
Recovered Date:		Recovered Value:			Related To:				
				0					
Related Charges: Gun									
Gun									
Gun Class:		Gun Status:							
FIREARMS									
Gun Description:									
Glock G17 collected	from Ofcr Rogers by ACSO) Trejo							
Gun Type:	Gun Make:	Gun Model:	Gun Caliber:	Gauge:		Gun Finish:			
HANDGUN	GLOCK INC - AU	G17 9mm				BLUE STEEL			
Barrel Length:	Serial Number:	Value:							
	BWRH880	\$0.00							
Recovered Date:		Recovered Value:			Related To:	Related To:			
		0							
Related Charges: Gun									
Gun									
Gun Class:		Gun Status:							
FIREARMS									
Gun Description:									
Glock G17 pistol coll	ected from Sgt Pietrzak b	y ACSO Trejo							
Gun Type:	Gun Make:	Gun Model:	Gun Caliber:	Gauge:		Gun Finish:			
HANDGUN	GLOCK INC - AU	G17	9mm		BLUE STEEL				
Barrel Length:	Serial Number:	Value:							
	BTNE829	\$0.00							
Recovered Date: Recovered Value:				Related To:					
		0							
Related Charges: Gun									

Gun									
Gun Class:		Gun Status:							
FIREARMS									
Gun Description:									
Glock G17 pistol collected from Ofcr Pollard by MPD Wear									
Gun Type:	Gun Make:	Gun Model: Gun Caliber: Gauge: Gun Finish:							
HANDGUN	GLOCK INC - AU	G17	9mm			BLUE STEEL			
Barrel Length:	Serial Number:	Value:							
	BWRH864	\$0.00							
Recovered Date:		Recovered Value:			Related To:				
				0					
Related Charges: Gun									
Gun									
Gun Class:		Gun Status:							
FIREARMS									
Gun Description:									
FN15 rifle collected f	from Sgt Rush by ACSO Tr	ejo							
Gun Type:	Gun Make:	Gun Model: Gun Caliber: Gauge: Gun Finish:							
RIFLE		FN15 .223							
Barrel Length:	Serial Number:	Value:							
	FNGR000519	\$0.00							
Recovered Date:		Recovered Value:			Related To:				
				0					
Related Charges: Gun									

Narrative State of the Control of th							
Audio Recording		PPI		Photos Taken		Digital Tape	
Officer Brumbaugh, J (GP1246)							
Initial Report							

Garden City Police Department

Critical Incident Task Force

N 19th St / W Washington St

Prepared by: Detective John Brumbaugh #1246

Date of Incident: July 26, 2023

DR#s: Ada County Sheriff's Office 23-7087

Boise City Police Department 312-200

Garden City Police Department 23-1433

Idaho State Police M23000114

Meridian Police Department 23-4787

Suspect: Juker, Macey Jaden

Involved Agencies: Boise Police Department

Involved Officers: Officer C Fiddler

Sergeant J Pietrzak

Officer R Pollard

Officer D Rogers

Sergeant K Rush

Officer C Sousa

Officer Howarth

Involved Witness: Officer C Johnson (K9)

Officer AJ Viens (40mm)

Officer J Lee

Related Reports: Ada County Coroner #230727-208

Initial Assignment:

On July 26, 2023, at approximately 2305 hrs, while at home, I was notified by Detective Sergeant Domeny that Boise Police Department had been involved in an Officer Involved Shooting in the area of N 20th Street, in Boise. The shooting resulted in the death of a subject identified as Macey Jaden Juker N. No officers or civilians had been injured. Garden City Police Department was to be the Lead Agency for the Critical Incident Task Force and I was designated as the Lead Investigator.

Investigation Summary

Over the course of this investigation, information was obtained from a variety of sources, to include statements by involved officers, statements from witnesses, On Body Video (OBV) recordings produced by involved officers, crime scene evidence and documentation, private party video recordings, dispatch logs and recordings, and medical examiner information. The following is a summary of events based upon available information.

On July 26, 2023, at approximately 2224 hrs, Macey Jaden Juker telephoned Ada County Dispatch via the 9-1-1 emergency line from Records were later found connecting this number to Juker. Juker reported subjects attempting to force entry into his residence for the purpose of killing him. He reported, "Radiation is melting my brain." His responses to questions were very slow and he told Officer Lee that he was very drunk and had obtained heroin.

Juker informed Dispatch that he was in possession of an assault rifle, and gunshots could be heard over the phone and in open air while he was speaking with Officer Lee.

Juker walked up behind responding officers Sergeant Rush and Officer Pollard in the 600 block of N 19th Street. Juker was armed with a rifle at that time but complied with their directions to put it down and with directions to kneel in the street with his hands on his head.

As additional officers arrived, Juker's compliance ended. He got up, ran to his rifle, retrieved it, and ran away from the officers. As he neared the intersection with W Washington Street, he turned and brought the rifle up towards officers and started shooting.

Officers responded by shooting at Juker, hitting him multiple times. Juker ended up lying on his back in the middle of W Washington Street but failed to comply with continued commands to relinquish the weapon. Instead, he raised and fired additional rounds, prompting additional shots being fired by officers.

Juker was separated from the weapon and taken into custody with the assistance of a 40mm less-lethal munition deployment and a K9 deployment. Once in custody, officers and then emergency medical responders began providing medical assistance. Juker succumbed to his wounds and was pronounced deceased at the scene.

Documentation of the incident and interactions leading up to it include Dispatch recordings and logs, officers' on-body video

recordings, private citizen recordings, and witnesses. All information provided consistent corroboration and/or establishment of the above-described events.

Alcohol, marijuana (and/or related substances), and a substance that appeared consistent with heroin were located during the execution of a search warrant for Juker's residence. There was evidence that he had fired the rifle from that location towards the garage of a neighboring residence.

During interviews, officers described Juker's actions causing them to fear for their own safety, the safety of other officers, and/or the safety of citizens/residents in the area. All of the officers described multiple avenues Juker could have taken to avoid and/or stop the use of deadly force against him but chose not to.

Abbreviated timeline:

2224 hrs: Juker contacted Ada County Dispatch.

2240 hrs Officer Lee reported hearing shots fired over the phone and in open air

2245 hrs: (Approx) Juker walked up to Sergeant Rush and Officer Pollard initiating their contact with him. He is compliant, disarms himself, and is detained on his knees.

224737 hrs: Juker gets up and runs, retrieving his rifle.

224747 hrs: Juker's first shot / Officer Fiddler almost simultaneously shoots

224824 hrs: Juker is supine in the street and shoots three more times.

224827 hrs: Final shot of the incident is fired.

231149 hrs: EMS pronounces Juker deceased at the scene.

Multiple residences and vehicles were struck by projectiles during the incident. However, there were no reported or known injuries to officers or citizens.

Investigation

Scene Debrief:

I initially responded to the scene. I entered the scene from the area of N 19th and Ressigue Streets. I was provided with a briefing with preliminary information regarding the incident. I learned that the following officers were identified as having discharged their weapons during the incident:

- Officer C Fiddler
- Sergeant J Pietrzak
- Officer R Pollard
- Officer D Rogers
- Sergeant K Rush
- · Officer Sousa

Sergeant Rush and Officer Sousa had deployed patrol rifles. Sergeant Pietrzak and Officers Fiddler, Pollard, and Rogers had utilized pistols.

Officers C Johnson and Officer AJ Viens utilized force, 40mm direct impact rounds and K9 deployment, respectively, to take Juker into custody after the shooting.

Officer Howarth was identified as being believed to have been a victim of Juker shooting at him, but he had not discharged his weapon.

Officer J Lee had been the primary officer on the initial call and had been in telephonic contact with Juker prior to the shooting with officers.

Officer Lee had been dispatched to a report of subjects at the door of based upon the information Juker was providing to Ada County Dispatch and directly to Officer Lee when Officer Lee spoke telephonically with him.

Officer Lee had staged near N 16th and State Streets to contact Juker telephonically. During that conversation, Juker told him that he (Juker) was drunk and had drugs. Officer Lee heard what sounded to be multiple gun shots. He was able to hear these shots directly and over the telephone. He had requested additional units to the area for shots being actively fired.

It was reported that Juker had approached Officer Pollard and Sergeant Rush on foot on N 19th Street. Juker was in possession of an AK47 style rifle as he approached, was addressed by officers, and was initially compliant with their directions. Juker set the rifle on the trunk or bumper of a parked car, moved away from it, and got onto his knees in the middle of the street at the officers' direction. Juker then got up and ran southbound, retrieved the rifle, and started shooting rounds. Officers then shot Juker.

Command Post:

After being briefed at the scene, I responded to the Command Post, which had been established at the Garden City Police Department. The following initial assignments were made:

1st Contact Lead: Ada County Detective Buie

Crime Scene Lead: Garden City Sergeant O'Gorman

First Contact

First Contact: Detective Buie

Ada County Detective Buie coordinated efforts of the 1st Contact Team to collect evidence from the involved officers. Once collected, the evidence was brought to the Garden City Police Department, where it was processed and then turned over to me to book into Evidence. Evidence that was collected from the officers consisted of duty weapons and ammunition.

Evidence from First Contact:

Sergeant Pietrzak: Collected by Ada County Detective Trejo

1. Glock Model 17 pistol SN: BTNE829

- a. Round removed from chamber of item 1
- b. Magazine from item 1 containing 17 rounds
- 2. 2 Magazines
- a. 17 rounds
- b. 12 rounds

Sergeant Rush: Collected by Ada County Detective Trejo

1. FN15 rifle SN: FNGR000519

- a. Magazine from item 1 with 23 rounds
- b. Round from the chamber of item 1

Officer Fiddler: Collected by Ada Couty Detective Trejo

- 1. Glock Model 17 pistol SN: BTNE835
- a. Round from the chamber of item 1
- b. Magazine from item 1 with 17 rounds
- 2. 2 magazines
- a. 4 rounds
- b. 17 rounds

Officer Pollard: Collected by Meridian Police Detective Wear

- 1. Glock Model 17 pistol SN: BWRH864
- a. Round from the chamber of item 1
- b. Magazine from item 1 with 17 rounds
- 2. 2 magazines
- a. 15 rounds
- b. 17 rounds

Officer Sousa: Collected by Ada County Detective Trejo

1. FN15 rifle SN: FNA020104

- a. Magazine from item 1 with 24 rounds
- b. Round from chamber of item 1

Officer Rogers: Collected by Ada County Detective Trejo

1. Glock Model 17 pistol SN: BWRH880

- a. Magazine from item 1 with 11 rounds
- b. Round from chamber of item 1
- 2. 2 magazines
- a. 17 rounds
- b. 17 rounds

Glock 17 pistols fire 9mm Luger ammunition. The magazines associated with these weapons have a capacity of 17 rounds. The FN15 rifles fire .223 caliber ammunition. The magazines that were associated with these particular weapons have a capacity of 30 rounds. However, neither Sergeant Rush nor Officer Sousa load their rifle magazines to capacity, but rather to 28 rounds. Additionally, Sergeant Rush noted that it was possible his magazine might have been short another round from clearing the weapon after a previous incident in which he deployed it and/or that he might have dropped a couple of rounds from the magazine while on scene.

Based upon this information, each officer discharged rounds as follows:

1.	Sergeant Pietrzak	5 rounds	9mm	
2.	Sergeant Rush	4 rounds	.223	(with above caveat)
3.	Officer Fiddler	13 rounds	9mm	
4.	Officer Pollard	2 rounds	9mm	
5.	Officer Sousa	3 rounds	.223	
6.	Officer Rogers	6 rounds	9mm	

This accounted for 26 rounds of 9mm being fired and approximately 7 rounds of .223 being fired by officers.

The officers were inspected for any injury, damage to their uniforms, or biological transfer. No further evidence was collected.

See supplemental reports from Ada County Detectives Buie and Trejo, and Meridian Detective Wear for further details.

Crime Scenes

Crime Scenes: Sergeants O'Gorman and Dozier

This event incorporated two separate crime scenes: The area of N 19th and W Washington Streets where Juker and law enforcement officers exchanged gunfire and Juker's residence, an apartment over the garage of N 19th and W Washington Streets included multiple buildings and vehicles being struck by projectiles. As such processing these two scenes took a substantial amount of time and personnel. Garden City Police Sergeant O'Gorman was the Crime Scene Lead initially

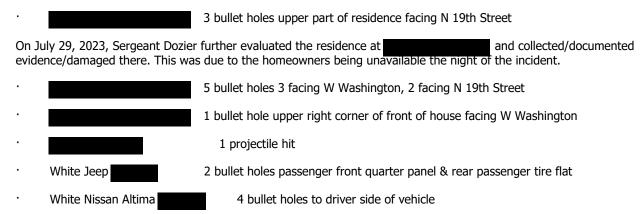
and later relieved by Garden City Police Sergeant Dozier. Crime Scene Investigators (CSIs) from Garden City, Ada County, and Meridian, and other personnel, worked to process the scenes.

Scene 1: N 19th and W Washington Streets:

White Ford F150

The primary crime scene consisted of the area around the intersection of N 19th Street and W Washington Street and extending north through the 600 block of N 19th Street. Prior to the Crime Scene Investigators (CSIs) arriving on seen, casings had been marked with tented cards and a 'privacy screen' consisting of a white sheet propped by traffic cones had been created to shield the Juker's body from public view.





2 bullet holes to driver side back door

During the processing of this scene 23 expended 9mm casings, 1 unspent 9mm cartridge, and five .223 caliber casings, were collected. These items were consistent with, and therefore attributed to, law enforcement.

Also collected was the Izhmash Saiga rifle used by Juker during the incident. This weapon was chambered in 7.62x39. There were 12 rounds of Tulammo ammunition in the magazine and 1 round in the chamber. Seven (7) Tulammo 7.62x39 casings were located at the scene. The capacity of the magazine has not been established.

Ada County Sheriff's Deputy Bienz responded to the scene and used a 3D Scanner to create a digital image of the scene with measurable points at the time of the scan. Deputy Bienz booked a thumb drive containing that data into Evidence at the Ada County Sheriff's Office. I was provided with a copy of that data, which I transferred to the case file on the Garden City Police Department server.

Ada County Sheriff's Deputy Detective Bryant responded to the scene and used a drone to take aerial photographs and video of the scene. Detective Bryant attached the image files to his report and transferred video files to Evidence.com. I was provided with a copy of the image and video files, which I transferred to the case file on the Garden City Police Department server.

On July 28, 2023, Garden City patrol officers were working traffic crash investigation at Chinden Blvd and Kent Streets. While at that location, contacted officers and advised that he was involved in the Boise Police Department involved shooting. He reported his vehicle had been struck by gunfire during the incident and that it had been processed at that time. However, he found another projectile in his vehicle. He turned the projectile over to Sergeant Lythgoe, who booked it into Evidence.

Detective Rosen applied for, and was granted, a search warrant authorizing the search of outbuildings, sheds, etc. Detective Sergeant Dozier oversaw the execution of that warrant.

Suspected bullet strikes at neighboring residence : ground, concrete, 2 holes in garbage can, garage damage likely from concrete debris.

No items of evidentiary value were identified in the primary residence, and it was learned that Juker no longer lived in the residential structure, but in the loft apartment over the garage. Numerous items of evidentiary value and/or investigative interest were identified. Related supplemental reports, property invoices, and photographs should be reviewed for more complete details, but identified items included the following:

- Book about sobriety entryway
- · Door to garage area sealed with spray foam
- · Empty Coors cans in boxes and strewn about / open bottle of Rum / cellphone
- Empty bullet casings on the balcony
- Empty bullet casings on the driveway
- A large hole in ceiling above balcony door that appeared to be from a golf club
- AK47 magazine w/live rounds consistent with casings found on balcony and driveway
- Possible controlled substances (black tar-like substance) in bathroom in drawer
- Multiple handguns of differing types, makes, and calibers.

Casings and ammunition at the residence were consistent with ammunition and casings from Juker's rifle at the primary crime scene.

Controlled Substance Analysis:

Meridian Police Department investigators submitted items suspected of being controlled substances that were collected from Juker's residence were submitted to the Idaho State Police Forensic Services for analysis. No controlled substances were detected/identified during analysis of the black tar-like substance. Tetrahydrocannabinol (THC) and Marijuana and/or resins were identified from other items collected.

Firearms Bureau of Alcohol, Tobacco, Firearms and Explosives (ATF) Trace:

Information from all firearms collected from Juker and his residence was submitted to the Federal Bureau of Alcohol, Tobacco, Firearms, and Explosives (ATF/ATFE) for purchase trace information. None of the firearms were reported as stolen, nor did purchase information suggest that any of the guns were obtained illegally.

Canvas Information

Boise Police Officers conducted a canvas of the area around the shooting to ensure no one needed medical attention, to start to identify damage, to identify witnesses, and to start to identify potential private video surveillance that might have captured relevant activity. These efforts were followed up by CITF investigators. Supplemental reports and associated recordings should be reviewed for a more complete representation of those efforts.

Ada County Sheriff's Deputy Detective C Tucker participated in the canvassing of the neighborhood and also interviewed

DR: GPD23-001433 the owner/operator of the white Nissan Altima he parked in front of 1821 W Washington Street, during the incident. I reviewed her supplemental report, which included the following information: drove into the area, purportedly looking for Uber fares and stopped to see what was going on when he saw lights. o Detective Tucker was informed by another officer on scene that follows officers and takes pictures/videos of their activities. told Detective Tucker that he does not intentionally follow the police and that he did not have any photographs or video of the incident. o Detective Tucker confirmed this but observed pictures of officers from the afternoon of July 26, 2023. heard admonitions to the effect of, "Boise Police, get on the ground!" saw a subject turn around and point a rifle at the officers. stated that he did not see who was firing during the ensuing exchange of gunfire, since he was climbing out the passenger side of his car and lying on the ground. o Note: Video from 1821 W Washington Street that captured the incident contradicts this account. was out of his vehicle prior to the shooting starting and had been in the intersection of N 19th and W Washington when the shooting began. See Detective Tucker's supplemental report and recording(s) for more complete information regarding her interview of Detective Tucker also spoke with She documented her conversation with , who resides at in her supplemental report, which I reviewed. Information obtained from included the following: saw a male walking down the middle of the road with a rifle pointed into the air. did not recognize the male. told Idaho State Police Detective Eller that Juker was walking with a "type of bravado." 0 He observed a white car enter the area and park (likely and an unmarked police vehicle pull through the intersection and then turned its headlights on (likely Officer Fiddler). saw multiple law enforcement officers in the area, and the male subject walking back up the street with an officer armed with a handgun pursuing him. The subject turned towards the officer, and he then heard gunfire, which he believed originated from both the subject and the

police.

described Juker's handling of the rifle as "cavalier" and the he was haphazard in the way he whipped it around during the shooting

See Detectives Tucker's and Eller's supplements and recordings for more complete information regarding their interviews with



Idaho State Police (ISP) detectives spoke with numerous residents in the area as part of the canvas. The majority of the information from those contacts was comprised of hearing qunshots, often perceived as fireworks. Some heard and saw police presence, but statements did not provide additional information that obtained and referred to elsewhere in this report.

As a part of the canvas, investigators checked for the existence of security camera systems that might have captured any portion of the incident. The majority of camera systems found did not capture the incident. However, investigators learned of a camera system at 1821 W Washington Street, that captured a significant portion of the incident. This video was turned over to Sergeant Dozier, and later provided to me. Its content is described later in this report.

, later provided ISP Detective Szeles a recording from her Ring Camera system. This , a resident at provided some audio of the initial contact officers had with Juker. It did not provide visual coverage of the incident.

As noted, the decedent in this investigation was identified as Macey Jaden Juker, born law enforcement and/or the general public, I learned the following historical information.

Juker has a criminal record that includes the following offenses: Use of Tobacco by a Minor; Possession, Purchase, or Consumption of Alcohol Under 21 years of age; and Public Intoxication. There was no record of prior CRISIS calls for service with law enforcement.

The telephone number shows to be a mobile phone number associated with Juker.

On July 25, 2023, at 1004 hrs, Juker's was in his residence above the garage at was not on scene but reported Juker was in his residence above the garage at the services (no law enforcement) responded and found the residence was secured. From call logs, it does not appear contact was made with Juker.

Autopsy

Autopsy: Juker, Macey J

Ada County Coroner Report #: 230727-208

On July 27, 2023, the autopsy was performed on Juker at the Ada County Coroner's Office, 5550 W Morris Hill Road, in Boise. During the autopsy, staff took photographs and collected items. The following items were collected and transferred to me.

- 1. Right sock
- 2. Left sock
- Projectile from left back
- Projectile from left buttocks
- 5. Projectile from left shoulder
- 6. Projectile from head
- 7. Projectile from right abdomen
- 8. Fragments from left chest
- 9. Fragment from left lateral chest
- 10. Fragment from right pectoralis
- 11. Fragments from head
- 12. Projectile from stomach
- 13. Projectile from spine
- 14. Projectile from deep left back
- 15. Fragment from peritoneum
- 16. Fragment from right chest

- 17. GSR kit
- 18. Right Handbag
- 19. Left Handbag
- 20. Body bag lock 069343

I transported these items to the Garden City Police Department and booked them into Evidence.

Video Evidence

On Body Video Camera Review:

Sergeants Pietrzak and Rush and Officers Fiddler, Pollard, Rogers, Sousa, and Howarth had On Body Video (OBV) cameras on them and had video recordings related to the incident. The actual videos should be reviewed for the full available information contained within them.

Officer Fiddler (Axon Body3 X60A44155):

Duration: Eleven minutes, twelve seconds (11:12)

Time Stamp – Initial: 2023-07-26 22:46:54 -0600

Time Stamp – Final: 2023-07-26 22:47:00 -600

Officer Fiddler's OBV is activated while he was in the space between the open driver's door and the driver's seat of his vehicle. He and his vehicle are facing northbound, and lights are seen shining in his direction. Officer Fiddler moves across the street and the audio initiates while he is doing so (approximately 25 seconds into the video. While crossing the street, Juker can be seen kneeling in the street, facing north, with his hands atop his head. Officer Fiddler's handgun can be seen directed in Juker's general direction and he activates the weapon mounted light.

As Officer Fiddler moves north on the west side of the street, Juker turns and looks back in Officer Fiddler's direction, and Officer Fiddler moves to the driver's side A-pillar of a car parked on the street. Juker looks again towards Office Fiddler, who appears to be positioned at Juker's '7 o'clock. He looks back towards the officers to his north for a moment, and then starts standing up (00:44).

Juker runs southbound, with Officer Fiddler paralleling him. Juker can be seen reaching the rear of the sedan where the rifle was (00:48 / 22:47:41). Juker continues southbound, but on the sidewalk past the passenger side of Officer Fiddler's vehicle. The light from Officer Fiddler's weapon light illuminates Juker and the rifle is visible (00:51 / 22:47:46). Juker, now past the white Jeep, turns counterclockwise, places his left hand on the rifle's stock and starts raising the weapon towards the pursuing officers. Officer Fiddler starts shooting (00:53 / 24:47:47) and moves back the cover of his vehicle. While doing so, muzzle flashes can be seen from Juker's weapon.

Officer Fiddler's vehicle blocks his camera's view for the remainder of the shooting. Officer Fiddler appears to fire thirteen (13) times during the incident. There is an additional flash that appears like he fired another round, however, his weapon did not move, suggesting that it was the muzzle flash of another gun reflecting off of the gun smoke in front of Officer Fiddler's weapon. Officer Fiddler's final shot occurs at 22:48:28 (01:34)

An unknown/identified vehicle travels north on N 19th Street from the area of State Street towards the officers. Several officers can be heard telling the driver to stop, but the vehicle turns east onto W Washington Street and drives out of the area. The car drove past/around Juker, who was lying in the middle of W Washington Street.

Officer Fiddler was part of the team of officers who secured Juker. Announcements could be heard that the 40mm less-lethal launcher was going to be deployed. A single shot was fired and appeared to strike one of Juker's legs.

K9 was then deployed to drag Juker away from the rifle towards officers. Juker was secured in handcuffs, and officers began retrieving medical kits and attempting to render aid to Juker and notified medical units that the scene was safe for them to enter.

Juker did not react to either the impact munition strike or being bitten and dragged by the K9.

Officer Howarth: (Axon Body 3 X60A4638A):

Duration: Thirty-eight minutes, forty-three seconds (38:43)

Time Stamp - Initial: 2023-07-26 22:45:07 -0600

Time Stamp - Final: 2023-07-26 23:18:48 -0600

Officer Howarth's video starts with him on foot. He goes to a patrol vehicle and moves it into the intersection of 21st Street / Ellis. He and other officers start running down Ellis. His audio activates twenty-nine (29) seconds into the video (22:45:36). At the end of the block, they come to additional patrol vehicles with their lights activated.

While running down another block, yelling and then gunfire can be heard (02:40 / 22:47:48). Officer Howarth runs to, and crouches behind, a tree (02:43 / 22:47:52). He then gets up and starts running in the direction of the preceding gunfire, after approximately ten (10) seconds and during the secondary volleys of gunfire.

Sergeant Pietrzak (Axon Body 3 X60A43896)

Duration: Twelve minutes, twenty-four seconds (12:24)

Time Stamp - Initial: 2023-07-26 22:46:35 -0600

Time Stamp - Final: 2023-07-26 22:58:51 -0600

Sergeant Pietrzak's video begins with him walking south to Sergeant Rush's position. Juker can be seen further south, on his knees, facing north. Lights from another vehicle (Officer Fiddler's) are shining north from behind Juker. Sergeant Pietrzak uses a handheld flashlight, better illuminating Juker. Officer Fiddler's lights then get turned off.

Sergeant Rush updates Sergeant Pietrzak that Juker had a "long gun", that had been set on the sedan behind him (Juker). Sergeant Rush further advises that he heard gunfire as he (Sgt Rush) was coming into the area. While they are talking, Juker gets up and turns counterclockwise to start running south on 19th Street (01:02 / 22:47:37).

Sergeants Pietrzak and Rush, and an officer to their left (Officer Pollard) begin pursuing Juker while issuing commands including "Don't!", "Stop!", and "Stop now! Police!" Gunfire then ensues. Due to Sergeant Pietrzak's movements, I was unable to discern in this video who was shooting, or from where.

Sergeant Pietrzak continued moving south while moving to the sidewalk and houses on the east side of the street. He moves close to the southwest corner of the southernmost residence on the block visible on the ground in the street on W Washington Street. Behind him is a white car and a residential structure. Sergeant Pietrzak continued issuing commands for him to "drop the qun!"

During the following seconds, Sergeant Pietrzak discharges his weapon in the direction of Juker, and other gun shots can be heard as well. A flash occurs to his right that would appear to be from another officer discharging their weapon.

One minute, fifty seconds into the recording (01:50 / 22:48:24), the muzzle flash is visible from Juker's rifle, followed by, what appears to be, the fired round deflecting off the pavement. One second later this is repeated, and Sergeant Pietrzak fires his weapon at Juker, again. Another second after the second round, Juker's rifle is fired again in the same manner. These shots taken by Juker appear to have all occurred while he was on his back in the street. After the third shot from Juker's rifle, Sergeant Pietrzak continues to issue commands for him to "Drop the gun!", but there is no further movement from Juker. The final shot was fired at 22:48:27.

Sergeant Pietrzak calls for a K9, and officers can be heard beginning to check themselves to ensure no officers.

A car can be seen traveling north on N 19th Street (03:05 / 22:49:41). Upon reaching W Washington, the car turns to the east and drives past Juker to the south of him.

Sergeant Pietrzak's video continues to record all the way through Juker being secured, though he was not directly involved in that process. Once Juker was secured, Sergeant Pietrzak contacted a male lying in the lawn of 1821 W Washington Street (10:35 / 22:57:11). This subject was identified as

identified himself as possessing the white car parked on W Washington Street to the south of where Juker was lying. stated that he is an Uber driver who was in the area. He stopped and saw the man with the gun. He talked about obeying officers orders during the incident, but did not really speak to the actions of Juker or the officers at this point.

Another officer approaches, and Sergeant Pietrzak turns identification to that officer and starts to sequester himself and ends the recording.

Officer Pollard (Axon Body 3 X60A2462S)

Duration: Seven minutes, one second (07:01)

Time Stamp - Initial: 2023-07-26 22:49:04 -0600

Time Stamp - Final: 2023-07-26 22:56:00 -0600

Officer Pollard's camera is activated after the shooting has ended. His video does show that he swapped the magazine in his gun with one of his spares.

Officer Rogers (Axon Body 3 X60A4331J)

Duration: Eleven minutes, twelve seconds (11:12)

Time Stamp - Initial: 2023-07-26 22:48:15 -0600

Time Stamp - Final: 2023-07-26 22:58:23 -0600

Officer Rogers' camera is activated while he is on foot, north of W Washington Street, on the west side of N 19th Street. Sergeant Pietrzak is across the street. Officer Rogers' camera is obstructed by a tree, but Juker is in the street on W Washington, and commands are being given for him to drop his gun. Officer Rogers' gun appears to be fired once before the shooting ends.

Sergeant Rush (Axon Body 3 X60A42846)

Duration: Twelve minutes, forty-three seconds (12:24)

Time Stamp – Initial: 2023-07-26 22:45:22 -0600

Time Stamp – Final: 2023-07-26 22:56:38 -0600

Sergeant Rush's camera starts as he is retrieving his rifle from the backseat of his vehicle. Commands to "drop the gun" and "get your hands above your head" can be heard as Sergeant Rush charges the rifle, 'clears the air' on the radio, and advises that they are in contact with a subject possessing a "long gun". Juker can be seen complying with these directives and walking northbound on N 19th Street with his hands raised.

Juker is instructed to get onto his knees, and he complies. Sergeant Pietrzak arrives, and Sergeant Rush briefs him. While this is occurring, Sergeant Rush's hand is blocking the view of the camera. At 22:47:37 Sergeants Rush and Pietrzak can be heard reacting to Juker's movements (as established by other OBV).

Sergeant Rush moves south along the west curb of N 19th Street. Commands to stop can be heard and gunshots can be heard while Sergeant Rush is moving south. Gun fire continues to be heard while Sergeant Rush moves across the street. By the time he reaches the vehicles on the east side of the street, Juker can be seen lying in the road on W Washington Street.

Orders are being given by other officers for Juker to drop the gun. Intermittent gun shots from officers can be heard and Juker is seen moving after one of the shots. Sergeant Rush appears to shoot (03:00 / 22:48:22) four times in total.

At 22:50:48, Sergeant Rush assumes Incident Command and advises as much on the radio. Sergeant Rush's camera was deactivated after Juker was secured.

Officer Sousa (Axon Body 3 X60A4333D)

Duration: Eight minutes, fifty seconds (08:50)

Time Stamp - Initial: 2023-07-26 22:47:12 -0600

Time Stamp - Final: 2023-07-26 22:55:34 -0600

Officer Sousa's camera is activated while he is on foot. He is running while multiple gunshots can be heard and approaches the location of the shooting southbound on N 19th Street. I could not discern where he discharged his rifle, but appeared it was possibly while positioned at the hood of (possibly) Officer Fiddler's vehicle. After the shooting is concluded, he joins Sergeant Pietrzak.

Private Citizen Video:

Boise Police Officers conducted a canvas of the area around the shooting to ensure no one needed medical attention, to start to identify damage, to identify witnesses, and to start to identify potential private video surveillance that might have captured relevant activity. These efforts were followed up by CITF investigators. Supplemental reports and associated recordings should be reviewed for a more complete representation of those efforts.

Video Evidence: 1821 W Washington Street:

Video footage was obtained from 1821 W Washington Street, Northwind Computers. Two camera angles were provided, and from viewing them, it appears the cameras are positioned near the peak of the roof, with one camera (ch5) labeled as "Washington NE" facing predominantly north and the other camera (ch1) labeled as "Washington NW" facing predominantly east. The fields of view cross/overlap over the entrance to the building.

The ch5 video captured a significant portion of the encounter between Juker and law enforcement and has audio. The ch1 did not provide much information of any significance. The following descriptions/timelines relate to that interaction itself:

File Name: N842A8_ch5_main_20230726224224_2023072630000.dav

File Size: 153 MB

Duration: Seventeen minutes, 35 seconds (17:35)

Time Stamp - Initial: 07-26-2023 10:42:23 PM

Time Stamp - Final: 07/26/2023 10:59:58 PM

This video is from a camera positioned near the peak of the room of 1821 W Washington Street, facing north/northwest. The video has a 'watermark' in the lower left corner that reads, "Washington NE", and a date/time stamp in the upper right corner. The timestamp on the screen coincides with the date/times utilized as part of the file name. The video is in black and white, or a night mode, and has sound. From the video, the following is observed:

- 02:20 (duration) / 10:44:43 PM (timestamp): A Boise police SUV proceeds north through the intersection (2:20 / 10:44:43 PM). It does not have emergency lights or sirens activated but, does have normal vehicle lighting (head and taillights). Those are extinguished as it is exiting the intersection. Another SUV that is 'blacked out' (no headlights or taillights). Based off other investigative information, these would have been Officer Pollard and Sergeant Rush, respectively.
- 02:26 / 10:44:49: While they are traveling north, what sounds like a gunshot is heard, and both vehicles proceed to come to a stop.
- 02:41 / 10:45:04: Juker is seen walking in the middle of the road, northbound on N 19th Street, through the intersection. The rifle is being held in his right hand, with the muzzle directed skyward. He appears to be wearing a 'hoodie' type sweatshirt. This was preceded by what sound like verbal statements, but they were undiscernible. As he exits the intersection, both hands a raised, and something else is said. It is possible he was calling out "Friendly!" as he was approaching the stopped officers.

- 02:59 / 10:45:22: A light is activated near the police cars, followed by clearly audible commands, "Drop the gun, now! Drop the gun!" The lighting changes, and Juker is illuminated. He no longer has the gun in his hand and his hands are raised. He follows directions as more commands are given.
- 03:21 / 10:45:44: A white Nissan Altima, determined to be driven by traveling the same path that the officers and Juker had. The vehicle stops prior to entering the intersection, pauses, then turns onto W Washington St and parks in front of 1821 W Washington.
- 03:40 / 10:46:03: A dark SUV travels north on N 19th, coming up behind the Altima prior to it turning. This is subsequently learned to be Officer Fiddler. Officer Fiddler positions and repositions his vehicle. can be heard telling someone he would have to call them back, and begins walking out to the intersection.
- 05:17 / 10:47:40: Officers can be heard addressing Juker. See the accounting of OBVs above for the verbiage, but this coincides with Juker starting to get up off his knees (not visible in this video).
- 05:25 / 10:47:48: Juker has retrieved the rifle and is at the sidewalk intersection on the northeast corner of 19th and W Washington, he has turned back towards officers that have been pursuing him and issuing orders. It appears that there is a muzzle flash from his rifle.
- 05:32 / 10:47:55: Juker is on the ground. Numerous shots were fired from officers and from Juker. Juker continued to shoot as he backed into the roadway before going to the ground. When the shooting started, moved to the passenger side of his car and got on the ground.
- 05:43 / 10:48:06: Juker is on his back with his head to the east and his feet to the west. He raises the rifle from the side or over his head in an arcing motion to bring the barrel westward, possibly towards Officer Rodgers' or west down W Washington Street. Officers have been heard ordering him to drop the gun and identifying themselves verbally as police.
- 06:03 / 10:48:26: Juker discharges the rifle three times and is then motionless. Orders for him to drop the gun continue.
- 07:05 / 10:49:28: A patrol car is driven into the scene from the north on N 19th Street.
- 07:31 / 10:49:54: A car drives north on N 19th St and turns east onto W Washington and drives between gets up and starts running to the south and is ordered to the ground by officers.
- 13:21 / 10:55:44: Patrol car starts moving up towards Juker with officers on foot with it.
- 13:59 / 10:56:22: 40mm Less-Lethal is announced and discharged. No response from Juker.
- 14:02 / 10:56:25: K9 on lead makes contact with Juker. No response from Juker. The K9 is used to pull Juker towards the officers and away from the rifle. He is placed in custody and officers begin to address his injuries. Other officers begin checking the area, including contacting
- 16:15 / 10:58:38: Fire arrives on scene.

17:35 / 10:59:58: Recording ends.

File Name: N842A8_ch5_main_20230726230000_20230726233003.dav

File Size: 669 MB

File Duration: Thirty minutes, two seconds (30:02)

Timestamp – Initial: 07-26-2023 11:00:00 PM Timestamp – Final: 07-26-2023 11:30:00 PM

This video is from the same camera and is a continuation of the previous video.

- 01:18 / 11:01:17: Ambulance / EMS arrive on scene, entering the scene on W Washington St, westbound in the 1800 block.
- 15:51 / 11:15:30: (Approximate) Emergency Service Personnel / Fire have stopped attending to Juker. Collecting gear and departing.
- 18:16 / 11:18:05: is being walked west along on the sidewalk accompanied by two officers. They cross N 19th Street and leave the view of the camera. They reemerge crossing W Washington Street northbound and continue north on the sidewalk.
- 27:28 / 11:27:27: An officer goes to the car that was used to approach Juker and turns off some of its lights. They appear to be looking for something, as the interior lights get turned on while they are in the car.

Another video, N842A8_ch5_main_20230726224139_20230726224224.dav, precedes the contact with law enforcement. It does not show any activity, but starting at approximately 00:28 / 10:42:06, the sound of multiple apparent gunshots can be heard.

Video Evidence:

— Ring Camera:

The residence at the second page 2 Ping Deephall of the second page 3 Ping Deephall of t

The residence at has a Ring Doorbell camera system. Video recorded by the system was provided to ISP Detective Szeles. I received a copy of the video and reviewed it. The video did not provide any direct visual documentation of the shootings. The audio from the recording did capture audio of orders being given to Juker by Officer Pollard.

Officer Interviews

Officer Interview: Pollard, R #994

Recording: Brumbaugh – Pollard(1)
Brumbaugh – Pollard(2)

On July 31, 2023, at approximately 1005 hrs, Boise Police Detective M Canfield and I met with Officer Pollard and his attorney, Chad Johnson, at Mr. Johnson's office, located at 1516 W Hays Street, in Boise. My contact with Officer Pollard was audio recorded, and those files were later transferred to the folder associated with this incident on the designated server at the Garden City Police Department.

After being admonished that we were conducting a criminal investigation of the shooting that occurred on N 19th Street, and therefore he was not required to speak with us, Officer Pollard agreed to speak with us. The interview was guided by the CITF prepared questions for involved officers. At the conclusion of the initial interview, Officer Pollard and Mr. Johnson reviewed Officer Pollard's On Body Video, and then rejoined Detective Canfield and I to finish the interview. *Note: Mr. Johnson was provided with a thumb drive which contained Officer Pollard's OBV. Mr. Johnson and Officer Pollard were instructed not to make any copies of the video and that I would need the thumb drive returned when they were done with it. Neither Detective Canfield nor I were present for their protected review and discussion of the video.*

Officer Information:

Ryan Pollard Name: Age: 27 years old Rank: Officer Badge Number: 994 Radio Designator: 2316 Vehicle Number: 078 Date of Employment: March 2020 Years of LE Experience: Over three years

Prior LE Experience: None Assignment: Patrol

Shift and Work Hours:

Specialized Training and Background: POST Academy,

Weapon Information:

Make: Glock

Model: 5th Generation Glock G17

Caliber: 9mm
Finish: Blued
Modification: Red Dot sights

Ammunition Used:

Number of rounds in the weapon: 17 + 1 in the chamber

Reason for carrying as such: Full capacity of magazine/weapon Personal or Department Issued: Department issued ammunition

Uniform / Dress:

Officer Pollard was wearing his department issued uniform, Exterior Ballistic Vest/Carrier and Duty Belt with duty gear distributed across both platforms, and a Boise Police Department hat. The carrier has the Bosie Police Department (badge) patch, with "Police" patch below it, name on the opposing side on the front, with "Boise Police" in large writing on the back. The hat has the department badge design on the front of it.

Ante-Incident Events:

The evening had been busy. Officer Pollard was assigned to — however, the suspect vehicle in a Hit-and-Run report he had taken was located in Ann Morrison Park, so he had been there preceding the call involving Juker. While processing the vehicle, an aggravated assault call came out at Ann Morrison Park, and he responded/assisted with that.

Following the aggravated assault in Ann Morrison Park, Officer Pollard was en route to the Downtown Substation, when the call involving Juker came out.

Officer Pollard was not aware of any similar crimes being previously committed in the area of the call.

Statement Regarding the Incident:

I asked Officer Pollard to walk me through the call from his point of view. He provided information that included the following information. However, the audio recording should be reviewed for the exact details of his statement.

The call came out while he was eastbound on Main Street driving to the substation near 15th Street. He was intending to initiate some report face sheets and use the restroom. As he was approaching the substation, Officer Pollard heard Officer Lee say something to the effect of, "3455, my subject is actively firing rounds," on the radio.

Officer Pollard "immediately" accessed Officer Lee's call, using his Mobile Data Terminal (MDT), saw that it was a Crisis call, assigned himself to the call, mapped the location, and found that he was "a few blocks away" from it. Officer Pollard drove N 15th Street to State Street and then west on State Street.

Officer Pollard was "on scene" prior to receiving any updated information on the radio. Officer Pollard noted that he was lacking information: whether Officer Lee was on scene and actively being fired upon or if Officer Lee was nearby and hearing gunfire. As such, Officer Pollard did not know what was actually occurring.

While approaching N 19th Street, he noticed another unit behind him, and recognized that at least one other officer was with him. This unit was later identified by Officer Pollard as being Sergeant Rush. From the map, it appeared that the call was near the intersection of 20th and W Washington Streets, or "a little north" from that location. Upon reaching N 19th Street, Officer Pollard turned north and turned off his lights, proceeding "blacked out". Sergeant Rush followed suit.

He looked to his left (west) as he passed through the intersection of N 19th and W Washington but did not see or hear anything (his windows were open slightly). He then parked on the west side of N 19th Street, between W Washington and Resseguie, closer to Resseguie. (*Note: Resseguie turns into Ellis Avenue at N Harrison Blvd, so what Officer Pollard was referring to as Resseguie was most likely a reference to Ellis.*) Sergeant Rush parked directly behind him, and they both opened their doors.

As they were getting out of their vehicles, Sergeant Rush said something to the effect of, "He's right behind us. He's got a long gun." Officer Pollard could not see south on N 19th Street because his line of sight was obstructed by Sergeant Rush's car. However, with the information from Sergeant Rush, he exited his car with his duty weapon drawn.

Sergeant Rush's car door was left open, and Officer Pollard thought Sergeant Rush moved to the rear of his (Sergeant Rush's) vehicle, presumably to retrieve his "long gun" (patrol rifle). Officer Pollard believed, but was not certain, that Sergeant Rush was driving a lieutenant vehicle, which would not have had a rifle rack in the "cab".

Officer Pollard's "first thought" was to provide Sergeant Rush with cover and he moved to the front passenger side corner of Sergeant Rush's vehicle. He saw a subject (Juker) with an AK-47 walking towards them on N 19th Street from W Washington Street. Juker was approximately 25 to 30 yards away at that time and walking towards them.

Officer Pollard activated his weapon light (a flashlight mounted to his handgun) and pointed it south on N 19th Street to provide light. He could not recall if he identified himself specifically as "Boise Police", but that it is standard for him to do so in such instances (training, scenarios, calls that necessitate such announcements), and started issuing commands to "Drop the gun".

Juker complied by turning and placing the rifle on the hood of a parked car.

He issued commands for Juker to keep his hands above his head, and Juker complied. Juker complied with all of his commands at this point.

Officer Pollard had Juker continue walking until he was near the closest parked car on the east side of the street. However, Sergeant Rush instructed him to have Juker move closer to them in order to increase his separation from the gun.

Officer Pollard explained that his thought process at the time was that Juker was being compliant and had relinquished the weapon, he assumed that Juker knew that they were police officers, that hopefully being the police would be a sign of help for Juker, given that it was a Crisis call, and was concerned that Juker had access to additional weapons, such as a pistol. Because of those concerns, Officer Pollard wanted to maintain a certain amount of distance between Juker and them.

He directed Juker to the middle of N 19th Street, approximately 10 to 15 yards from both officers and the rifle, had him get down on his knees, and interlace his hands on the top of his head. Juker complied with all of these directions, too.

Once Juker was on his knees, Officer Pollard instructed Juker to not move and asked him if he understood the instructions. Juker mumbled a response that was "gibberish" and longer than a yes-no response.

Officer Pollard provided an update on the radio the effect of, "2316, Clear the air, we have a subject that approached us with an AK47, he's dropped the gun, he's compliant at this time, he's on his knees, we're at N 19th and W Washington, or just north of that

intersection". Officer Pollard said, "and I specifically gave out directions, "Do not come in from the south" due to crossfire issues."

At that time another "blacked out" (no lights on) Ford Explorer was pulling in from the south and parked on the east side of N 19th Street, south of Juker. This was occupied by Officer Fiddler, who got out and moved to the west side of the street and moved north to mitigate the crossfire effect.

When Officer Fiddler neared being perpendicular to Juker on the sidewalk, Juker turned looked towards Officer Fiddler and then "immediately, hands on the ground, popped up, into a full standing position, turns and sprinted directly away from us... in the direction of where he put the gun." All three officers issued multiple commands for Juker to stop.

Officer Pollard observed Juker run to the first parked car in the line of cars parked on the east side of N 19th Street. Juker paused there and Officer Pollard believed he was looking for the gun. Juker then went to the next car in line and moved behind the first. Officer Pollard lost sight of him. This was where Officer Pollard remembered him to have left the gun when previously ordered to drop it.

Officer Pollard ran diagonally towards those cars, roughly maintaining the distance of 10 to 15 yards between them. He paused when he lost sight of Juker. Officer Pollard did not see Juker pick up the gun, but next saw him near the intersection of N 19th and W Washington Streets where Juker turned back towards them, moving backwards and "opened fire" at them. Officer Pollard saw multiple muzzle flashes from Juker's weapon.

Due to the pause, Officer Pollard estimated his distance to be approximately 25 yards from Juker as Juker was entering the intersection. He noted that the muzzle flashes did not appear to be aimed north up N 19th Street, but rather in a northwest direction towards where Officer Fiddler and Sergeant Rush had been. Officer Pollard believed that Juker was shooting directly at them. Officer Pollard remembered seeing three muzzle flashes from Juker's weapon.

Officer Pollard raised his weapon and "put the dot on the subject in the middle of the street, fired the first round". He remembered the "recoil coming back" and seeing Juker still standing with the rifle in his hands and Officer Pollard fired a second time. He said that he remembered the dot being higher for the second shot.

Juker was falling to the ground as the gun returned into position from the recoil of the second shot. And had the rifle on his chest. Officer Pollard remembered seeing two more muzzle flashes from Juker's weapon while he was on the ground. Officer Pollard again lost most of his ability to see Juker due to the cars between them.

Officer Pollard estimated between 20 and 30 shots were fired during the exchange, and noted that he fired two, himself.

Officer Pollard realized that Officer Sousa had come up to him and Officer Pollard observed that he had a rifle. With Officer Sousa present with him, Officer Pollard intended to provide updated information on the radio. When he keyed his microphone, he saw Juker roll over towards them and fire another round. This round was fired into the "concrete" but towards Sergeant Rush and Officer Fiddler. Officer Sousa then fired his gun. Officer Pollard believed that Officer Sousa fired twice at that point.

Juker fell back on the ground and appeared "lifeless", but still had the rifle on his chest. Prior to that he had been moving about.

Officer Pollard then provided an update on the radio regarding Juker being down and needing units for traffic control. It was at this point that he became aware of Sergeant Pietrzak's presence to his left. Sergeant Pietrzak began giving commands and they started handling items such as accounting for the officers on scene and ensuring none were injured, traffic concerns, and requests for a K9 unit and a 40mm to assist in taking Juker into custody.

Officer Pollard utilized a shield to provide cover. They utilized a patrol car to move a team up to Juker and a "life check" was performed and Juker was the secured. Officer Pollard was then segregated as part of the CITF protocols and Officer Strodbeck arrived and acted as his escort officer.

Following this narrative, follow up questions were asked of Officer Pollard.

<u>Verbal Commands Given:</u> "Stop" when Juker turned to run. He did not remember other specifics. He yelled these commands and believed that they were clear.

Officers On Scene: Officers that Officer Pollard was aware of at the scene during the shooting and/or leading up to Juker being secured, consisted of the following:

- Sergeants Rush, Pieterzak, and Miller.
- Officers Pollard, Fiddler, Sousa, Rogers, Lee, Howarth, Viens, Stace, Strodbeck, and Mackie Barber and her trainee.
- Lieutenant Butler

<u>Crimes:</u> Crimes that Juker had committed, was believed to have committed, or was suspected of committing prior to deadly force being utilized against him consisted of:

Prior to his arrival on scene:

Discharge of Firearm Within City Limits

Possibly Discharge of a Firearm into an Occupied Dwelling

Use of a Firearm in the Commission of a Crime

On Scene Conduct:

Resisting by failing to comply with commands to stop

Attempted Homicide

Aggravated Assault

Officer Pollard was unaware of prior crimes of this nature in the area prior to responding to the call. Additionally, he did not know Juker prior to the call. It should be noted that he stated that he still did not know who the suspect was at the time of the interview.

<u>Feelings of Being Threatened:</u> Officer Pollard noted the following actions taken by Juker that made him feel threatened:

Juker had been firing rounds in the city

Juker approached them with rifle in a "low-ready" position

Juker fleeing in order to retrieve the rifle

Juker retrieving the rifle and firing it

Thoughts Regarding His Life, the Lives of Officers, and/or Civilians Being in Danger:

While en route to the call, Officer Pollard was concerned for the lives of civilians in the area and for the life of Officer Lee. When Juker retrieved the rifle and fired it towards Sergeant Rush and Officer Fiddler, that gave Officer Pollard concern for their lives. Officer Pollard had been in the middle of the street, and while not directly aimed at him, Juker's gunfire was towards the north where he also was.

Shots Fired and Location Fired From: Officer Pollard stated that he fired two rounds during the incident and fired them while in the middle of N 19th Street, between W Washington and Ressequie (Ellis).

Alterations to Crime Scene, Whether Intended or Not: Officer Pollard did not alter the scene.

<u>Lighting Conditions During the Incident:</u> Officer Pollard stated that the area was not well lit. The majority of the lighting was generated by officers' weapon mounted lights, or other light that officers provided. He did not recall a bright street lights, or things of that nature.

Officer Pollard did not believe the lighting conditions affected the incident, either positively or adversely. He felt that Juker must have been able to see him proceed through the intersection of N 19th and W Washington when he was arriving. He felt that Juker had to have identified them as law enforcement officers at that time, and that that was why he had been approaching them. As such, he did not feel that the lighting conditions negatively affected the incident or its outcome.

Even though it was not daylight conditions, Officer Pollard felt he was able to see the weapon clearly and that he was able to clearly see Juker as he was walking up the road towards Sergeant Rush and him. After his initial approach, Juker was bathed in lighting from law enforcement, so the conditions did not adversely affect the contact from the law enforcement side of the equation, either.

<u>Weather Conditions During the Incident:</u> The weather conditions at the time of the incident as clear and warm with no other factors. He did not believe weather conditions played a role in the incident.

Could the Suspect Have Given Up or Stopped the Incident at Any Time Prior to the Use of Deadly Force:

Juker could have continued to comply with law enforcement directions. He could have remained in the position he had been in while they were awaiting other officers.

I asked Officer Pollard additional questions that arose during his responses to that point.

- I asked where the mapping program was taking him to. He explained that the computer generates a route to the call. He had intended to park a block or so away from that location and then get further information. He did not know specifically where the address of the call was.
- Due to the emergency response to the call, he did not obtain any information from the CAD (Computer Aided Dispatch) system, other than it being a Crisis call.
- Juker did not make any statements that Officer Pollard was aware of after the mumbling response he received, and which is documented above.
- Life Check: Examples of a Life Check, as Officer Pollard referred to earlier in the interview include a K9 being used to pull a suspect away from their weapon, and the use of Less Lethal 40mm munitions to prompt a reaction from the suspect that still has access to the weapon before officers approach the subject. In this instance, Officer Pollard heard the deployment of the 40mm, but did not see it.
- · Officer Pollard did not have any contact with the suspect once he was in custody.

Following my additional questions, Mr. Johnson asked some clarifying questions of his own. From these questions, the following information was obtained:

- When Juker first started firing towards Sergeant Rush and Officer Fiddler, Officer Pollard had moved. However, the direction Juker was shooting would have been the area from which Officer Pollard had been giving his command from, prior to moving.
- Officer Pollard does not typically activate his OBV while en route to a call. Rather he activates it when getting out of his car, after his arrival. Due to Sergeant Rush's warning that they were being approached by Juker carrying a "long gun", activating his camera was not his first priority. Drawing his weapon and using both hands for that prevented him from activating his camera initially, and then he became "hyper-focused" on the events that were occurring and did not activate his camera until after the shooting when he realized he was not recording.
- · Officer Sousa and he both performed tactical reloads after the initial shooting. It was during this time that Officer Pollard realized his camera was not activated.
- · Officer Pollard's camera is supposed to activate when his weapon is drawn from its holster. It is also supposed to activate if a nearby officer unholsters their weapon. Neither of these things activated his camera. However, the two closest officers to him, Sergeant Rush and Officer Sousa, were both utilizing rifles, so their handguns were not drawn.

I followed up with Officer Pollard after Mr. Johnson finished his questions. In doing so, I learned:

- · Officer Pollard's OBV did not work as it was designed to and that this not uncommon. There have been instances of officers' cameras not activating when they should and of activating when they should not (for example, rocking against his holstered pistol while sitting in his car).
- The camera system has two modes: "Ready Mode" and "Sleep Mode". In Ready Mode, the camera, when activated, will record 30 seconds of video prior to activation, with audio starting at the time it of the activation. Officers are ordered to use Sleep Mode when in the station or bathroom to avoid inadvertent recording occurring from automatic activations.
- · Officer Pollard did not know which mode his camera was in at the time of the incident. However, immediately prior to responding to the call, Officer Pollard had been intending to both go to a station and to use the lavatory. As such, it was possible that he had switched his camera to Sleep Mode in anticipation of going into the substation.

We then took a break while Officer Pollard and Mr. Johnson reviewed Officer Pollard's OBV. After they returned to the conference room, I asked if reviewing the video prompted any memories or brought any items needing clarification to Officer Pollard's attention.

- From reviewing the video, it was determined that it was in Ready Mode at the time of the incident.
- · Cars parked on the east side of N 19th Street consisted of two vehicles, Officer Fiddler's vehicle, and a white Jeep (in that order going from north to south). Officer Pollard had positioned himself by Officer Fiddler's vehicle during the shooting, and that was most likely where he fired from.

After discussing those points, we concluded the interview. The recordings should be reviewed for the full and exact details of the interview.

Officer Interview: Sousa, C #995

Interviewers: Detectives Bryant (ACSO), Schofner (BPD), and Miraglia (BPD)

On July 28, 2023, Officer Sousa was interviewed by Ada County Sheriff's Deputy Detective Bryant and Boise Police Detectives Schofner and Miraglia. I reviewed Detective Bryant's report documenting the interview, which included the following:

Officer Sousa deployed his assigned .223 caliber FN15, short-barrel rifle during the incident.

- · His magazines are loaded with 28 rounds.
- · Officer Sousa deployed the rifle due to the nature of the call and his belief that he was responding to an active shooter.
- He was wearing a Boise Police unform with markings identifying him as a law enforcement officer, and he was driving a marked police vehicle.
- Officer Sousa's fears:
- o Juker was possibly having a mental health issue.
- o Juker was firing rounds from his residence.
- o Juker was moving through the neighborhood and shooting placing officers and citizens at risk.
- Officer Sousa believed that Juker could have stopped the incident prior to deadly force being used:
- o Juker had been reported to have been "proned-out" and compliant at one point.

Detective Bryant's supplemental report and recordings of the interview should be reviewed for more complete details.

Officer Interview: Howarth, J #1061

Interviewers: Detectives Stoffle (MDP) and M Canfield (BPD)

On July 29, 2023, Officer Howarth was interviewed by Meridian Police Detective Stoffle and Boise Police Detective Canfield. I reviewed Detective Stoffle's report documenting the interview, which included the following:

- Officer Howarth was wearing a Boise Police uniform with markings identifying him as a law enforcement officer.
- He deployed, but did not discharge, his department issued 9mm Glock 17 pistol.
- Officer Howarth was present while Officer Lee spoke telephonically with Juker. He described Juker as "just having some complications speaking, disclosed to us that he's drunk and had ingested heroin."
- During the call, Officer Howarth heard five gunshots, which changed his perspective to believe that Juker was homicidal.
- When Officer Howarth was in the area of N 19th and Resseguie, he heard officers yelling and saw their flashlights moving southbound.
- · Officer Howarth believed that multiple rounds went by him as he heard "rounds kind of whizzing near [him]". He believed that three or four bullets came near him over his head.
- He believed that Juker had committed the following crimes prior to deadly force being used: Unlawful Discharge of a Firearm in City Limits, Shooting into an Occupied Dwelling, Aggravated Assault on Officers, and Resisting and Obstructing [Officers].
- Officer Howarth felt that Juker had numerous times during which he could have ended the incident, to include: complying with officers' directives, dropped the weapon at any point, stayed at his home, and to have left the firearm alone.

Detective Stoffle's supplemental report and recordings of the interview should be reviewed for more complete details.

Officer Interview: Rogers, D #1050

Interviewers: Detectives Thorndyke (GCPD), Wirshing (BPD), and Krueger (BPD)

On August 1, 2023, Officer Rogers was interviewed by Garden City Police Detective Thorndyke and Boise Police Detectives Wirshing and Krueger. I reviewed Detective Thorndyke's report documenting the interview, which included the following:

- · Officer Rogers deployed his department issued 9mm Glock 17 pistol during the incident.
- · His magazines were fully loaded with 17 rounds each, with an additional round in the chamber.
- He was wearing a Boise Police uniform with markings identifying him as a law enforcement officer.
- Officer Rogers believed that Unlawful Discharge of a Firearm, Resist & Obstruct Officers, and Aggravated Assault had been committed prior to him utilizing deadly force.
- He thought of his family, his kids, fellow officers, and the neighborhood when Juker was shooting.
- · Officer Rogers believed Juker could have stopped the incident prior to deadly force being used by complying while on his knees or while he was running and told to stop.

Detective Thorndyke's supplemental report and recordings of the interview should be reviewed for more complete details.

Officer Interview: Fiddler, C #971

Interviewers: Detectives Stoffle (MPD) and Wirshing (BPD)

On August 1, 2023, Officer Fiddler was interviewed by Meridian Police Detective Stoffle and Boise Police Detective Wirshing. I reviewed Detective Stoffle's report documenting the interview, which included the following:

- Officer Fiddler deployed is department issued 9mm Glock 17 pistol during the incident.
- His magazines were fully loaded with 17 rounds each, with an additional round in the chamber.
- He was wearing a Boise Police uniform with markings identifying him as a law enforcement officer.
- Officer Fiddler identified the following crimes committed by Juker: Discharge of Firearm in City Limits, Aggravated Assault upon Certain Personnel, and possibly Shooting into an Occupied Dwelling.
- Juker running from them caused him concern, those concerns elevated after he retrieved the rifle because it seemed Juker's intentions were more than simply to escape, and he feared for the lives of other officers and he when Juker started shooting. He further felt Juker was intent upon causing harm to officers and/or citizens.
- Officer Fiddler felt that Juker could have remained compliant while on his knees, could have stopped when ordered to do so after he started running, could have stopped after retrieving the rifle, could have stopped and separated himself from the rifle after the shooting started.

Detective Stoffle's report and recordings of the interview should be reviewed for more complete details.

Officer Interview: Pietrzak, J #753

Interviewers: Detectives Thorndyke (GCPD) and Wirshing (BPD) and Officer Hartje

On August 2, 2023, Sergeant Pietrzak was interviewed by Garden City Police Detective Thorndyke, Boise Police Detective Wirshing, and Boise Police Officer Hartje. I reviewed Detective Thorndyke's report documenting the interview, which included the following:

- Sergeant Pietrzak deployed his department issued 9mm Glock 17 pistol during the incident.
- His magazines were fully loaded with 17 rounds each, with an additional round in the chamber.
- He was wearing a Boise Police unform with markings identifying him as a law enforcement officer.
- Sergeant Pietrzak felt threatened during the incident. Juker appeared serious, had a threatening look, and immediately started shooting once retrieving his rifle.
- Sergeant Pietrzak had safety concerns based on his knowledge that the rifle rounds being fired were capable of penetrating walls, vehicles, and most ballistic shields. He was concerned the commotion would draw residents into positions of harm.
- Juker could have prevented the use of deadly force by remaining compliant while on his knees or by complying with orders to stop and could have stopped it when law enforcement started shooting or after being initially shot. Rather, Juker continued fighting until the end.

Detective Thorndyke's supplemental report and recordings of the interview should be reviewed for more complete details.

Officer Interview: Rush, K #710

Interviewers: Detectives Bryant (ACSO), Schofner (BPD), and Miraglia (BPD)

On August 2, 2023, Sergeant Rush was interviewed by Ada County Sheriff's Deputy Detective Bryant and Boise Police Detectives Schofner and Miraglia. I reviewed Detective Bryant's report documenting the interview, which included the following:

- Sergeant Rush deployed his department issued .223 caliber FN15 patrol rifle.
- The rifle was loaded with department issued ammunition, but he did not know if there were 27 or 28 rounds in loaded in the magazine during the incident.
- He was wearing a Boise police uniform with markings identifying him as a law enforcement officer.
- Sergeant Rush believed Juker had committed Aggravated Assault on Law Enforcement and Unlawful Discharge of a Firearm prior to using deadly force against Juker.
- Sergeant Rush felt threatened due to Juker actively shooting at officers. Additionally, he heard a gunshot that he thought was at him and when parked his vehicle, he thought he would be killed while sitting in the vehicle. Furthermore, he was concerned for the safety of citizens in the area, too.
- The threat that Juker presented with the rifle was heightened due to the superior firepower in comparison to his 9mm handgun. This prompted him to deploy his patrol rifle.
- Sergeant Rush believed Juker could have given up multiple times. He felt that Juker was feigning surrender when initially complying by placing the rifle down and getting onto his knees as directed.

Detective Bryant's supplemental report and recordings of the interview should be reviewed for more complete details.

Conclusion/Disposition:

Summary

Over the course of this investigation, information was obtained from a variety of sources, to include statements by involved officers, statements from witnesses, On Body Video (OBV) recordings produced by involved officers, crime scene evidence and documentation, private party video recordings, dispatch logs and recordings, and medical examiner information. The following is a summary of events based upon available information.

On July 26, 2023, at approximately 2224 hrs, Macey Jaden Juker telephoned Ada County Dispatch via the 9-1-1 emergency line from Records were later found connecting this number to Juker. Juker reported subjects attempting to force entry into his residence for the purpose of killing him. He reported, "Radiation is melting my brain." His responses to questions were very slow and he told Officer Lee that he was very drunk and had obtained heroin.

Juker informed Dispatch that he was in possession of an assault rifle, and gunshots could be heard over the phone and in open air while he was speaking with Officer Lee.

Juker walked up behind responding officers Sergeant Rush and Officer Pollard in the 600 block of N 19th Street. Juker was armed with a rifle at that time but complied with their directions to put it down and with directions to kneel in the street with his hands on his head.

As additional officers arrived, Juker's compliance ended. He got up, ran to his rifle, retrieved it, and ran away from the officers. As he neared the intersection with W Washington Street, he turned and brough the rifle up towards officers and started shooting.

Officers responded by shooting at Juker, hitting him multiple times. Juker ended up lying on his back in the middle of W Washington Street but failed to comply with continued commands to relinquish the weapon. Instead, he raised and fired additional rounds, prompting additional shots being fired by officers.

Juker was separated from the weapon and taken into custody with the assistance of a 40mm less-lethal munition deployment and a K9 deployment. Once in custody, officers and then emergency medical responders began providing medical assistance. Juker succumbed to his wounds and was pronounced deceased at the scene.

Documentation of the incident and interactions leading up to it include Dispatch recordings and logs, officers' on-body video recordings, private citizen recordings, and witnesses. All information provided consistent corroboration and/or establishment of the above-described events.

Alcohol, marijuana (and/or related substances), and a substance that appeared consistent with heroin were located during the execution of a search warrant for Juker's residence. There was evidence that he had fired the rifle from that location towards the garage of a neighboring residence.

During interviews, officers described Juker's actions causing them to fear for their own safety, the safety of other officers, and/or the safety of citizens/residents in the area. All of the officers described multiple avenues Juker could have taken to avoid and/or stop the use of deadly force against him, but chose not to.

Abbreviated timeline:

2224 hrs: Juker contacted Ada County Dispatch.

2240 hrs Officer Lee reported hearing shots fired over the phone and in open air

2245 hrs: (Approx) Juker walked up to Sergeant Rush and Officer Pollard initiating their contact with him. He is compliant, disarms himself, and is detained on his knees.

224737 hrs: Juker gets up and runs, retrieving his rifle.

224747 hrs: Juker's first shot / Officer Fiddler almost simultaneously shoots

224824 hrs: Juker is supine in the street and shoots three more times.

224827 hrs: Final shot of the incident is fired.

231149 hrs: EMS pronounces Juker deceased at the scene.

Multiple residences and vehicles were struck by projectiles during the incident. However, there were no reported or known injuries to officers or citizens.

A final report from the Ada County Coroner's Office is still pending. Therefore, Juker's toxicology results are not yet known.

Disposition:

This report is being routed to the Ada County Prosecutor's Office for review and final disposition.

SEE RELATED SUPPLEMENT REPORTS AND DOCUMENTATION FOR FURTHER INFORMATION

Officer Signature

"I have affixed my digital electronic signature to this document as proof that I declare under penalty of perjury pursuant to the law of the State of Idaho, that the information contained in this document and attached reports and documents that may be included herein is true and correct to the best of my information and belief."

Officer(s)		
Involvment Type:	Officer Name:	Date:
Assigned To	Brumbaugh, John GP1246	07/27/2023 17:03
Approving	Dozier, Jayme GP1328	12/26/2023 07:01



MERIDIAN POLICE DEPARTMENT

PROPERTY INVOICE



Date/Time: 07/28/2023 18:51 DR No: 2023-00004787

Officer: Christy Boyes (3255)

Pkg. No.	Item No.	Qty	Property Description	Serial No.
001	1	1	(1) GLOCK, INC. AU 22 - PISTOL, GLOCK 22 GEN 4 40 CAL (TLV258)	TLV258
002	2	1	(1) CIMARRON ARMS US PJR35 - REVOLVER, CIMARRON, PJR 35, 22 LR 10 SHOT (U64744)	U64744
003	3	1	(1) COLT/COLTSMAN US 357 - REVOLVER, COLT 357 MAG CTG (13820)	13820
004	4	10	(10) DOSAGE UNITS/ ITEMS (PIL) OTHER DRUGS -	
005	5	7.900	(7.900) GRAM (TPW) UNKNOWN - 7.9 GM TPW UNKNOWN BROWN/BLACK SUSBSTANCE, NEG NIK FOR MJ, FENTANYL, OR HEROIN (ITEM 35)	
006	6	0.4	(0.4) GRAM (TPW) UNKNOWN - FILTER PAPER WITH UNKNOWN SUBSTANCE (ITEM 38) NEG MDT TEST FOR ANYTHING	
007	7	352.0	(352.0) GRAM (TPW) UNKNOWN - JAR WITH UNKNOWN YELLOW WAXY SUBSTANCE, (ITEM 39) NEG NIK E TEST, MDT POSS AMPHET/ ECTASY	
010	8	1	(1) N/A NA - BULLET FRAGMENT IN FRONT OF GARAGE (ITEM 11) ()	
011	9	4	(4) NA NA - BULLET FRAGMENTS (4) FROM DIRT NEAR TRASHCAN (ITEM 12) ()	
012	10	1	(1) UNKNOWN NA - BULLET FRAGMENT (1) FROM ON TOP OF TARP (ITEM 13) ()	
013	11	1	(1) APPLE IPHONE - PHONE, APPLE IPHONE ()	
014	12	1	(1) TAPCO UNKN - MAGAZINE, TAPCO ()	
015	13	5	(5) TUIAMMO 7.62X39 - CASINGS (5) FROM DRIVEWAY SUSPECTS RES (ITEMS 1-5) ()	
016	14	9	(9) UNKNOWN NA - CASINGS (9) FROM BALCONY SUSPECTS RESIDENCE (ITEM 16-24) ()	
017	15	13	(13) SMITH AND WESSON 4040 SMITH & WESSON AMMO (13) ()	
017	16	5	(5) UNKN NA - AMMUNITION .38 SPECIAL (5) INC TWO SNAKE ROUNDS ()	
017	17	15	(15) TUIAMMO 7.62X39 - AMMUNITION, TUIAMMO 7.62X39 (15) ()	
018	18	3	EMPTY SYRINGE W/ MARIJUANA RESIDUE AND METAL SCRAPING TOOLS (ITEM 37)	
019	19	5	(5) DOSAGE UNITS/ ITEMS (TPW) MARIJUANA - MARIJUANA EXTRACT, DR JOLLY 72.79 THC 100 SERVINGS (ITEM 34C)	
019	20	5.000	(5.000) DOSAGE UNITS/ ITEMS (TPW) MARIJUANA - MJ DR. JOLLY EDIBLE 100 SERVING PER CONTAINER .01 EA SERVING (ITEM 34B)	
019	21	4	(4) DOSAGE UNITS/ ITEMS (TPW) MARIJUANA - MJ EXTRACT SYRINGE MAMA LOU, 792MG (ITEM 34A)	
020	22	1	(1) GRAM (NET) MARIJUANA - MARIJUANA DABS, 1.0 GM NET WITH (3) EMPTY PACKAGES (ITEM 36)	

CB 3255		

Released By Released To

CASE PROGRESS REPORT

DR#; 23-001433

Assigned: 07/24/2023

Investigator: Brunspirat

Offense:	$_{c}$	Date of Report: 07/26/2023
Victim(s):	(×
Suspect(s)	: کان	KAR, MACEY JADAN
Date:	Time:	Actions Take
07/20/23		CALLON
07/27/23		AUTORSU
0/28/23	1160	Bries
01/28/23	1254	
Lula	1849	
07/3/3		OFER LYNN POLLARD W/BRD CAMPIELD
08/01/203	1242	AUTOPSY PHOTOS FROM CONONER
F-1		

6 SWOOT: POLLAND PZAX
ROSARS KRUSH R
FIDER SOUSA R
19 CAM DOHNSON 40 VIENS
40 VIENS
J. LEE IN OR IN WIT. Parm ON CRIKIS
 - Amount 1
 Ne STATE & CONT ON PHONE
 D DK/100 BOBBLE
 HEARS MULT. SHOTS
POLARD - D WALK DR S/AKY? @ WALK RESSIGUE
12 Combuant
· RUNNING S ON 19.
· SHOTS FIRED
 RUSIN NB 19/WASH - HEARS SHOT THINKS TAKING FRE
 19/ MRSIG - EXIT CAR
· Russ Ext - Sees A w/ Core
 A SETS RIGHT ON BUMPER/TRUNK
A MONES UP ON ILNESS.
 Compli
D RUNS 8B. GETS (LAR.
 , SHOKING RUNDS

× -

	RUSH SUG D ON GROUND @ 19/WASI
	RUSH 2 RDS & GETTING GON
91	OFER- SOSE
) NE
	PZAK ON 13th
	Hears SHOT ON A.R
	19/RESI &.
	W/ROSH
	WHISP PLAN TO RUSH
	SEES D POINTING GUD & SHOOTS
	19/40 - POST SHOOT
	- MONR A FROM GUN
	0
11	A 2,
je.	

- 19th/leashing ton Vehicles 1821 w hashington

INTREVIEWS. OFCR
Family - Nowloop
" WITHES - UBREDRIVER
· Canvos(2)
SW @ HOUSE - JAYGOSH
, DBV From APTER OCCUERS - JAYGOSH FACILITATING
- 1246
· WAM NO PROMEZ.
, 2 33 RDS

CIT PASP

1130 (SOCKETE) CASELLE

CASES CBRYANT CA -10.GOY

+ ABORESS

Monday

1000

_ · CANFIELD

1130 STOFFIR CANFIELD

18/05 e1100 BRIEFIX

@ 1344 BOD MICAGUA RE: SHIRLD

C HIS MESSAGE FROM

RE: VIDED TO MEDIA

(MSG LEFT W/DOZIER FOOD> DOMERNY FOOD> ME)

@ 1755 LL No Answer. Mscleef

@ 1848 LL RR. VIDGO TO MEDIA QUESTIONIS

	40MM . 1 F6	on Direct IMPACT ? CASINX	
		H HAT HET HET III (1)	
		π	5
	TULAMNO 7.62:	· 39 LUT 11	
		RUSH AR (28)23+1	
		Douza AR -3 (28)	
		Fig -13	
		Por -2	
		Proc -6	
		Park -6 Rosers -6	
		17 +1 1	
		12+1/ 7 CASINGS	
		/ + CASINGS	<u></u>
0			=

John Brumbaugh

From: Sent:	John Brumbaugh Sunday, July 30, 2023 10:57 AM
То:	Tyler Domeny; Josh Thorndyke; cbryant@adacounty.id.gov; Paul Jagosh; BPD M Canfield; mmiraglia@cityofboise.org; cwirshing@cityofboise.org; jshofner@cityofboise.org; ahartje@cityofboise.org
Subject:	23-001433 CITF Officer Interviews
Gentlemen –	
Hallam (TGH) String	assisting with the officer interviews for the CITF. I have the lineup below. Representing attorneys are Guand Chad Johnson (CJ). Interviews will be held at their offices, located at: Iberg Schonick Birhc Hallam Harstad Thorne
1516 Boise	W Hays St
	36-1788
Boise will hav	e OBV video, as will we.
Monday	1000 – Pollard Interview (CJ)
	GCPD Brumbaugh or Domeny / BPD Canfield
	1130 - Howarth Interview (TGH)
	MPD Stoffle / BPD Canfield
Tuesday	0900 – Fiddler Interview (TGH)
	MPD Stoffle / BPD Wirshing
	1030 - Rogers Interview (CI)

Wednesday

0900 - Rush Interview (TGH)

ACSO Bryant / BPD Miraglia (Schofner observe)

GCPD Thorndyke / BPD Jagosh (Krueger observe)

1030 - Sousa Interview (CJ)

ACSO Bryant / BPD Miraglia (Schofner observe)

1400 - Pietrzak Interview (TGH)

GCPD Thorndyke / BPD Jagosh (Hartjie observe)

Paul, I do not have emails for Krueger or Shofner, so please ensure they are aware (I'm sure they knew before I, but just in case).

Please let me know if you have any questions, comments, or concerns as soon as possible. I can be reached at this email address or on my cell — anytime. Thank you, again.

Respectfully,

John

Property/Evidence Release Form Ada County Coroner

Name: Macey J. Juker

Date of Birth: Date of Death: 07/26/2023

Case number: 230727-208

Date of Examination: 07/27/2023

Pathologist: Christina Di Loreto

County of Death: Ada

Describe items	recovered:	Origin:	Item #:
Socks	R. sock	Autopsy	
Socks	L. sock	Autopsy	
Projectile	Projectile from left back	Autopsy	
Projectile	Projectile from left buttocks	Autopsy	
Projectile	Projectile from left shoulder	Autopsy	
Projectile	Projectile from head	Autopsy	
Projectile	Projectile from right abdomen	Autopsy	
Projectile	Fragments from left chest	Autopsy	
Projectile	Fragment from left lateral chest	Autopsy	
Projectile	Fragment from right pectoralis	Autopsy	
Projectile	Fragments from head	Autopsy	
Projectile	Projectile from stomach	Autopsy	
Projectile	Projectile from spine	Autopsy	
Projectile	Projectile from deep left back	Autopsy	
Projectile	Fragment from peritoneum	Autopsy	
Projectile	Fragment from right chest	Autopsy	
Other	GSR kit	Autopsy	
Other	R. Handbag	Autopsy	
Other	L. Handbag	Autopsy	
Other	Body Bag lock #069343	Autopsy	

RELEASED BY:

Name:

Collin Lapp

Date: 07/27/2023 16:15

RELEASED TO:

Name:

Detective John Brumbaugh

00-C39K

Relationship: Law Enforcement
Affiliation: Garden City Police
Date: 07/27/2023 16:15



Garden City Police Dept.

301 EAST 50TH STREET GARDEN CITY, IDAHO 83714 (208)472-2950

Supplemental Report

Incident						
Date & Time Occurred: End Date & Time:			Date & Time Reported:			Internal Incident Status:
Location of Occurrence:			Location (commonplace nam	ne):		
Apartment:		City:	City:		Zip:	
Prosecuting Attorneys:		Call Number:	Call Number:			
Case Status D		tatus Date:				

Property		
Relationship to Evidence	Belongs To	
Property Status	Property Class	
Property Description		
2: 40MM BLU FOAM PROJECTILE FOUND ON GROUND NEAR SUSPECT		
Recovered Value	Property Location	
\$0.00		
Evidence Item Number		
Hold Reason		
EVIDENCE		
Related Charges: Property		

Property		
Relationship to Evidence	Belongs To	
Property Status	Property Class	
Property Description		
3: GRY TULAMMO 7.62X39 RIFLE CASING FOUND O	N GROUND NEAR SUSPECT	
Color	Quantity	Property Value
Gray	1.0000	\$0.00
Recovered Value	Property Location	
\$0.00		
Evidence Item Number		
Hold Reason		
EVIDENCE		
Related Charges: Property		
Property		
Relationship to Evidence	Belongs To	
Property Status	Property Class	
Property Description		
4: SUSPECTS CLOTHING FOUND ON GROUND UNDER SUSPECT		
Recovered Value	Property Location	
\$0.00		
Evidence Item Number		
Hold Reason		
EVIDENCE		
Related Charges: Property		
Property		
Relationship to Evidence	Belongs To	
Property Status	Property Class	
Property Description		
5: SIL COLORED 40MM CASING "EXACT IMPACT" FOUND IN GUTTER NEAR BPD UNIT 015		
Make	Model Serial	
EXACT IMPACT	40 MM PART NO 6325	
Color	Quantity	Property Value

Silver	1.0000	\$0.00	
Recovered Value	Property Location		
\$0.00	Topers Eccation		
Evidence Item Number			
Evidence real Number			
Hold Dances			
Hold Reason EVIDENCE			
Related Charges: Property			
neaded charges. Troperty			
Property			
Relationship to Evidence	Belongs To		
Property Status	Property Class		
Property Description	1		
6: GRY TULAMMO 7.62X39 RIFLE CASING FOUND O	N SIDEWALK N OF SU BODY		
Make	Model	Serial	
TULAMMO	7.62X36		
Color	Quantity	Property Value	
Gray	1.0000	\$0.00	
Recovered Value	Property Location		
\$0.00			
Evidence Item Number			
Hold Reason			
EVIDENCE			
Related Charges: Property			
Property			
Relationship to Evidence	Belongs To		
Property Status	Property Class		
Property Description			
7: GRY TULAMMO 7.62X39 RIFLE CASING FOUND IN STREET NEAR SU BODY			
Make	Model	Serial	
TULAMMO	7.62X39	5 . W.	
Color	Quantity	Property Value	
Gray	\$0.00		
Recovered Value	Property Location		
\$0.00	\$0.00		

Evidence Item Number			
Hold Reason			
EVIDENCE			
Related Charges: Property			
Property			
Relationship to Evidence	Belongs To		
Property Status	Property Class		
Property Description			
8: GRY TULAMMO 7.62X39 RIFLE CASING FOUND IN	STREET NEAR SU BODY		
Make	Model	Serial	
TULAMMO	7.62X39		
Color	Quantity	Property Value	
Gray	1.0000	\$0.00	
Recovered Value	Property Location		
\$0.00			
Evidence Item Number			
Hold Reason			
EVIDENCE			
Related Charges: Property			
Property			
Relationship to Evidence	Belongs To		
Property Status	Property Class		
Property Description			
9: GRY TULAMMO 7.62X39 RIFLE CASING FOUND IN STREET S OF 19TH ST NEAR JEEP			
Make	Model	Serial	
TULAMMO	7.62X39		
Color	Quantity	Property Value	
Gray	1.0000	\$0.00	
covered Value Property Location			
\$0.00			
Evidence Item Number			
Hold Reason			

EVIDENCE		
Related Charges: Property		
Property		
Relationship to Evidence	Belongs To	
Property Status	Property Class	
Property Description		
10: GRY TULAMMO 7.62X39 RIFLE CASING FOUND I	IN STREET S OF 19TH ST NEAR JEEP	
Make	Model	Serial
TULAMMO	7.62X39	
Color	Quantity	Property Value
Gray	1.0000	\$0.00
Recovered Value	Property Location	
\$0.00		
Evidence Item Number		
Hold Reason		
EVIDENCE		
Related Charges: Property		
Property		
Relationship to Evidence	ationship to Evidence Belongs To	
Property Status	Property Class	
Property Description		
11: SIL SPEER 9MM LUGER HANDGUN CASING FOU	ND ON SIDEWALK NW OF 19TH ST AND WA	SHINGTON ST
Make	Model	Serial
SPEER	9MM LUGER	
Color	Quantity	Property Value
Silver	1.0000	\$0.00
Recovered Value	Property Location	
\$0.00		
Evidence Item Number		
Hold Reason		
EVIDENCE		
Related Charges: Property		

Property			
Relationship to Evidence	Belongs To		
Property Status	Property Class	Property Class	
Property Description			
12: SIL SPEER 9MM LUGER HANDGUN CASING FOU	ND ON SIDEWALK NW OF 19TH ST AND WA	SHINGTON ST	
Make	Model	Serial	
SPEER	9MM LUGER		
Color	Quantity	Property Value	
Silver	1.0000	\$0.00	
Recovered Value	Property Location		
\$0.00			
Evidence Item Number	I		
Hold Reason			
EVIDENCE			
Related Charges: Property			
Property			
Relationship to Evidence	Belongs To		
Property Status	Property Class		
Property Description			
13: SIL SPEER 9MM LUGER HANDGUN CASING FOU	ND IN ROCKS NEAR SIDEWALK NW OF 19T	H ST AND WASHINGTON ST	
Make	Model	Serial	
SPEER	9MM LUGER		
Color	Quantity	Property Value	
Silver	1.0000	\$0.00	
Recovered Value	Property Location		
\$0.00			
Evidence Item Number			
Hold Reason			
EVIDENCE			
Related Charges: Property			
Property			
Relationship to Evidence	Belongs To		
Property Status	Property Class		

Property Description	,		
14: SIL SPEER 9MM LUGER HANDGUN CASING FOUND IN ROCKS NEAR SIDEWALK NW OF 19TH ST AND WASHINGTON ST			
Make	Model	Serial	
SPEER	9MM LUGER		
Color	Quantity	Property Value	
Silver	1.0000	\$0.00	
Recovered Value	Property Location		
\$0.00			
Evidence Item Number			
Hold Reason			
EVIDENCE			
Related Charges: Property			
Property			
Relationship to Evidence	Belongs To		
Property Status	Property Class		
Property Description			
15: SIL SPEER 9MM LUGER HANDGUN CASING FOU	ND IN ROCKS NEAR SIDEWALK NW OF 19T	H ST AND WASHINGTON ST	
Make	Model	Serial	
SPEER	9MM LUGER		
Color	Quantity	Property Value	
Silver	1.0000	\$0.00	
Recovered Value	Property Location		
\$0.00			
Evidence Item Number	'		
Hold Reason			
EVIDENCE			
Related Charges: Property			
Property			
Relationship to Evidence	Belongs To		
Property Status	Property Class		
Property Description	1		
16: STI SPEER 9MM LUGER HANDGUN CASING FOUL	ND IN STREET ON 19TH ST N OF WASHING	TON ST	

		DK: GI D25 001455
Make	Model	Serial
SPEER	9MM LUGER	
Color	Quantity	Property Value
Silver	1.0000	\$0.00
Recovered Value	Property Location	
\$0.00		
Evidence Item Number		
Hold Reason		
EVIDENCE		
Related Charges: Property		
Property		
Relationship to Evidence	Belongs To	
Property Status	Property Class	
Property Description		
17: SIL SPEER 9MM LUGER HANDGUN CASING FOU	ND IN STREET ON 19TH ST N OF WASHING	TON ST
Make	Model	Serial
SPEER	9MM LUGER	
Color	Quantity	Property Value
Silver	1.0000	\$0.00
Recovered Value	Property Location	
\$0.00		
Evidence Item Number		
Hold Reason		
EVIDENCE		
Related Charges: Property		
Property		
Relationship to Evidence	Belongs To	
Property Status	Property Class	
Property Description		
18: SIL BLAZER 9MM LUGER HANDGUN CASING FOUND IN STREET ON 19TH ST N OF WASHINGTON ST		
Make	Model	Serial
BLAZER	9MM LUGER	
Color	Quantity	Property Value

Silver	1.0000	\$0.00	
Recovered Value	Property Location	l'	
\$0.00			
Evidence Item Number	I		
Hold Reason			
EVIDENCE			
Related Charges: Property			
, , ,			
Property			
Relationship to Evidence	Belongs To		
Property Status	Property Class		
Property Description			
19: SIL SPEER 9MM LUGER HANDGUN CASING FOU	ND IN STREET ON 19TH ST N OF WASHING	TON ST	
Make	Model	Serial	
SPEER	9MM LUGER		
Color	Quantity	Property Value	
Silver	1.0000	\$0.00	
Recovered Value	Property Location		
\$0.00			
Evidence Item Number			
Hold Reason			
EVIDENCE			
Related Charges: Property			
Property			
Relationship to Evidence	Belongs To		
Property Status	Property Class		
Property Description			
20: SIL SPEER 9MM LUGER HANDGUN CASING FOUND IN STREET ON 19TH ST N OF WASHINGTON ST			
Make	Model	Serial	
SPEER	9MM LUGER	Drangati i Valua	
Color	Quantity	Property Value	
Silver Recovered Value	1.0000 \$0.00		
\$0.00	Property Location		
\$0.00			

Evidence Item Number			
Hold Reason			
EVIDENCE			
Related Charges: Property			
Property			
Relationship to Evidence	Belongs To		
Property Status	Property Class		
Property Description			
21: SIL REM 223 FC 22 RIFILE CASING FOUND IN S	TREET ON 19TH ST N OF WASHINGTON ST		
Make	Model	Serial	
REMINGTON	223 FC 22		
Color	Quantity	Property Value	
Silver	1.0000	\$0.00	
Recovered Value	Property Location		
\$0.00			
Evidence Item Number			
Hold Reason			
EVIDENCE			
Related Charges: Property			
Property			
Relationship to Evidence	Belongs To		
Property Status	Property Class		
Property Description			
22: SIL SPEER 9MM LUGER HANDGUN CASING FOUND IN STREET ON 19TH ST N OF WASHINGTON ST			
Make	Model	Serial	
SPEER	9MM LUGER		
Color	Quantity	Property Value	
Silver	1.0000	\$0.00	
Recovered Value	Value Property Location		
\$0.00			
Evidence Item Number			
Hold Reason			

EVIDENCE		
Related Charges: Property		
Property		
Relationship to Evidence	Belongs To	
Property Status	Property Class	
Property Description		
23: SIL SPEER 9MM LUGER HANDGUN CASING FOU	ND IN STREET ON 19TH ST N OF WASHING	TON ST
Make	Model	Serial
SPEER	9MM LUGER	
Color	Quantity	Property Value
Silver	1.0000	\$0.00
Recovered Value	Property Location	
\$0.00		
Evidence Item Number	'	
Hold Reason		
EVIDENCE		
Related Charges: Property		
. ceases stranged in specify		
Property		
Relationship to Evidence	Belongs To	
Property Status	Property Class	
Property Description		
24: SIL SPEER 9MM LUGER HANDGUN CASING FOU	ND IN STREET ON 19TH ST N OF WASHING	TON ST
Make	Model Serial	
SPEER	9MM LUGER	
Color	Quantity	Property Value
Silver	1.0000	\$0.00
Recovered Value	Property Location	
\$0.00		
Evidence Item Number		
Hold Reason		
EVIDENCE		
Related Charges: Property		

Property			
Relationship to Evidence	Belongs To	Belongs To	
Property Status	Property Class		
Property Description			
25: SIL SPEER 9MM LUGER HANDGUN CASING FOU	ND IN STREET ON 19TH ST N OF WASHING	TON ST	
Make	Model	Serial	
SPEER	9MM LUGER		
Color	Quantity	Property Value	
Silver	1.0000	\$0.00	
Recovered Value	Property Location		
\$0.00			
Evidence Item Number			
Hold Reason			
EVIDENCE			
Related Charges: Property			
Property			
Relationship to Evidence	Belongs To		
Property Status	Property Class		
Property Description			
26: SIL SPEER 9MM LUGER HANDGUN CASING FOU	ND IN STREET ON 19TH ST N OF WASHING	TON ST	
Make	Model	Serial	
SPEER	9MM LUGER		
Color	Quantity	Property Value	
Silver	1.0000 \$0.00		
Recovered Value	Property Location		
\$0.00			
Evidence Item Number			
Hold Reason			
EVIDENCE			
Related Charges: Property			
Property			
Relationship to Evidence	Belongs To		
Property Status	Property Class		

Property Description				
27: SIL SPEER 9MM LUGER HANDGUN CASING FOUND IN STREET ON 19TH ST N OF WASHINGTON ST				
Make	Model	Serial		
SPEER	9MM LUGER			
Color	Quantity	Property Value		
Silver	1.0000	\$0.00		
Recovered Value	Property Location			
\$0.00				
Evidence Item Number				
Hold Reason				
EVIDENCE				
Related Charges: Property				
Property				
Relationship to Evidence	Belongs To			
Property Status	Property Class	Property Class		
Property Description				
28: SIL REM 223 FC 22 RIFLE CASING FOUND IN ST	REET ON 19TH ST N OF WASHINGTON ST			
Make	Model	Serial		
REMINGTON	223 FC 22			
Color	Quantity	Property Value		
Silver	1.0000	\$0.00		
Recovered Value	Property Location			
\$0.00				
Evidence Item Number				
Hold Reason				
EVIDENCE				
Related Charges: Property				
Property				
Relationship to Evidence	Belongs To			
Property Status	Property Class			
Property Description				
29: SIL SPEER 9MM LUGER HANDGUN CASING FOUND IN STREET ON 19TH ST N OF WASHINGTON ST				

Make	Model	Serial				
SPEER	9MM LUGER					
Color	Quantity	Property Value				
Silver	1.0000	\$0.00				
Recovered Value	Property Location					
\$0.00						
Evidence Item Number						
Hold Reason						
EVIDENCE						
Related Charges: Property						
Property						
Relationship to Evidence	Belongs To					
Property Status	Property Class					
Property Description	'					
30: SIL SPEER 9MM LUGER HANDGUN CASING FOU	ND IN STREET ON 19TH ST N OF WASHING	TON ST				
Make	Model	Serial				
SPEER	9MM LUGER					
Color	Quantity	Property Value				
Silver	1.0000	\$0.00				
Recovered Value	Property Location					
\$0.00						
Evidence Item Number						
Hold Reason						
EVIDENCE						
Related Charges: Property						
. 5						
Property	Property					
Relationship to Evidence	Belongs To					
Property Status	Property Class					
	4.4					
Property Description						
31: SIL REM 223 FC 22 RIFLE CASING FOUND IN STREET ON 19TH ST N OF WASHINGTON ST						
Make	Model Serial					
REMINGTON	223 FC 22					
Color	Quantity	Property Value				

Silver	1.0000	\$0.00					
Recovered Value	Property Location						
\$0.00	Property Editation						
Evidence Item Number							
Evidence real Number							
Hold Dances							
Hold Reason							
EVIDENCE Deleted Character Deserted							
Related Charges: Property							
Property							
Relationship to Evidence	Belongs To						
Property Status	Property Class						
Property Description	1						
32: SIL REM 223 FC 22 RIFLE CASING FOUND IN ST	REET ON 19TH ST N OF WASHINGTON ST						
Make	Model	Serial					
REMINGTON	223 FC 22						
Color	Quantity	Property Value					
Silver	1.0000 \$0.00						
Recovered Value	Property Location						
\$0.00							
Evidence Item Number							
Hold Reason							
EVIDENCE							
Related Charges: Property							
Property							
Relationship to Evidence	Belongs To						
Property Status	Property Class						
Property Description							
33: SIL REM 223 FC 22 RIFLE CASING FOUND IN STREET ON 19TH ST N OF WASHINGTON ST							
Make	Model Serial						
REMINGTON	223 FC 22						
Color	Quantity	Property Value					
Silver	1.0000 \$0.00						
Recovered Value	Property Location						
\$0.00							

Evidence Item Number						
Hold Reason						
EVIDENCE						
Related Charges: Property						
Property						
Relationship to Evidence	Belongs To					
Property Status	Property Class					
Property Description						
34: SIL SPEER 9MM LUGER HANDGUN CASING FOUR	ND IN STREET ON 19TH ST NEAR BLK NISS	AN SUV				
Make	Model	Serial				
SPEER	9MM LUGER					
Color	Quantity Property Value					
Silver	1.0000 \$0.00					
Recovered Value	Property Location					
\$0.00						
Evidence Item Number						
Hold Reason						
EVIDENCE						
Related Charges: Property						
Property						
Relationship to Evidence	Belongs To					
Property Status	Property Class					
Property Description						
35: SIL SPEER 9MM LUGER HANDGUN CASING FOUND IN STREET ON 19TH ST NEAR BLK NISSAN SUV						
Make	Model	Serial				
SPEER	9MM LUGER					
Color	Quantity Property Value					
Silver	1.0000 \$0.00					
Recovered Value	Property Location					
\$0.00						
Evidence Item Number						
Hold Reason						

EVIDENCE						
Related Charges: Property						
Property						
Relationship to Evidence	Belongs To					
Property Status	Property Class					
Property Description						
36: SIL SPEER 9MM LUGER HANDGUN CASING FOUR	ND IN STREET ON 19TH ST NEAR BLK NISS	AN SUV				
Make	Model Serial					
SPEER	9MM LUGER					
Color	Quantity	Property Value				
Silver	1.0000	\$0.00				
Recovered Value	Property Location	10.00				
\$0.00						
Evidence Item Number	I .					
Hold Reason						
EVIDENCE						
Related Charges: Property						
Related Charges. Property						
Property						
Property telationship to Evidence Belongs To						
Property Status	Property Class					
Troporty Status	Troperty class					
Property Description	NO IN CIDET ON 10TH CT UNDER BLV NIC	CAN CITY				
37: SIL SPEER 9MM LUGER HANDGUN CASING FOUR						
Make	Model Serial					
SPEER	9MM LUGER					
Color	Quantity Property Value					
Silver	1.0000 \$0.00					
Recovered Value	Property Location					
\$0.00						
Evidence Item Number						
Hold Reason						
EVIDENCE						
Related Charges: Property						

Property						
Relationship to Evidence	Belongs To	Belongs To				
Property Status	Property Class					
Property Description	'					
38: GRY TULAMMO 7.62X39 RIFLE CASING FOUND 1	IN GRASS IN FRONT OF					
Make	Model Serial					
TULAMMO	7.62X39					
Color	Quantity Property Value					
Gray	\$0.00					
Recovered Value	Property Location					
\$0.00						
Evidence Item Number						
Hold Reason						
EVIDENCE						
Related Charges: Property						
Property						
Relationship to Evidence	Belongs To					
Property Status	Property Class					
Property Description						
39: UNSPENT SPEER 9MM LUGER HANDGUN ROUND	FOUND IN GRASS IN FRONT OF					
Make	Model	Serial				
SPEER	9MM LUGER					
Color	Quantity	Property Value				
	1.0000 \$0.00					
Recovered Value	Property Location					
\$0.00						
Evidence Item Number						
Hold Reason						
EVIDENCE						
Related Charges: Property						
Property						
Relationship to Evidence	Belongs To					
Property Status	Property Class					

Property Description								
40: SIL SPEER 9MM LUGER HANDGUN CASING FOUND IN GRASS IFO NEAR BLK NISSAN SUV								
Make		Model	Model			Serial		
SPEER		9MM LUGER	1					
Color		Quantity			Property V	Property Value		
Silver		1.0000			\$0.00	\$0.00		
Recovered Value		Property Location	on					
\$0.00								
Evidence Item Number								
Hold Reason								
EVIDENCE								
Related Charges: Property								
Gun								
Gun Class:		Gun Status:						
FIREARMS		SEIZED						
Gun Description:								
1: RUSSIAN MADE ASSAULT RIFLE FOUND NEAR MACEY AT SCENE								
Gun Type:	Gun Make:	Gun Model:	Gun Caliber:	Gauge:		Gun Finish:		
RIFLE	IZHMASH	SAIGA	7.62X39					
Barrel Length:	Serial Number:	Value:						
	H09185170T	\$1.00	1.00					
Recovered Date:		Recovered Value:	Recovered Value: Related To:					
				0				
Related Charges: Gun								

Narrative							
Audio Recording		PPI		Photos Taken		Digital Tape	
Officer Mitchell, L (GP1493)							
Supplemental Report							

CRIMINAL INVESTIGATIONS UNIT SUPPLMENTAL REPORT

At 2308 hours on Wednesday, July 26, 2023, I received a call from CIU Sgt. Domeny requesting that I respond to the station in relation to an officer involved shooting that had just occurred. He advised that the incident involved Boise Police Department personnel and that Garden City Police would be the lead investigative agency.

I responded to the station where I gathered equipment and prepared for a response. I was soon joined by GCPD CSI Vargas who was also called out to assist with processing the scene. We were instructed to wait at the station to attend a pending incident briefing. Prior to the start of the briefing, Ada County Sheriff's Office Crime Lab personnel CSI Lori Kidwell, and CSI Heather Campbell arrived to assist and sit in on the briefing.

During the briefing, we received some preliminary information relating to the incident and that there were approximately six law enforcement officers involved. We also learned that the suspect was deceased and still on scene near the intersection of 19th Street and Washington Street in Boise, Idaho. Once the briefing was concluded, CSI Vargas and I drove to the scene.

CSI Vargas and I arrived on scene at 19th Street and Washington St, Boise at 0058 hours on Thursday, July 27, 2003. We were joined by ACSO CSI Kidwell and ACSO CSI Campbell who each drove separate vehicles. We met up with GCPD Sgt. O'Gorman and BPD Sgt. Shofner who were on scene prior to our arrival.

GCPD Sgt. O'Gorman then provided us with a walk-through of the scene. He directed our attention to several white tented cards scattered throughout the scene. Sgt. O'Gorman stated the tented cards were placed next to casings found throughout the scene that had been identified prior to our arrival. As we walked east on Washington St., we were directed to the deceased body of a partially clothed male laying in the street, the body was surrounded by medical waste from emergency personnel. There was a white sheet propped up by two traffic cones which was constructed by officers and positioned near the body as a privacy screen. There was a blood trail leading from the body to a rifle lying in the street several feet away. We were advised that a K9 asset was deployed which had dragged the male from where the rifle was, to his current spot in the roadway.

Sgt. O'Gorman also pointed out that several homes and vehicles were struck by bullets, but due to the darkness it was hard to tell which ones or how many. CSI Vargas would photo document defects once there was sufficient daylight.

Initial CSI Assignments: ACSO CSI Campbell was assigned with taking overall crime scene photos to include the area of 19th Street and Washington St, with ACSO CSI Kidwell assisting. GCPD CSI Vargas was assigned to take detailed scene photos of the same area to include items of evidence and involved homes and vehicles. While the initial photos were being taken, I continued the search of the scene for additional items of evidence that had not already been identified.

Once the photos were completed, we walked the scene, and I placed yellow tented evidence markers next to each item identified to be collected. Since the rifle lying on the street (evidence marker #1) had not been moved or cleared, I decided that it be immediately documented and collected for scene safety. The rifle was outlined with reflective chalk for placement reference. GCPD Sgt. O'Gorman then cleared the rifle as GCPD CSI Vargas took photos. During the clearing of the rifle, it was discovered that there was one Tulammo 7.62x39 round in the chamber, which he ejected. There were also unspent rounds in the magazine which were not removed or counted on scene. The rifle, magazine, and unspent round were placed in a rifle box and secured in the GCPD CSI vehicle at the scene.

The following items of evidence were identified during the initial search:

EVID#	DESCRIPTION	LOCATION
2	40MM BLU FOAM PROJECTILE	ON GROUND NEAR SUSPECT
3	GRY TULAMMO 7.62X39 RIFLE CASING	ON GROUND NEAR SUSPECT
4	SUSPECTS CLOTHING	ON GROUND UNDER SUSPECT
5	SIL COLORED 40 MM "EXACT IMPACT" CASING	IN GUTTER NEAR BPD UNIT #015
6	GRY TULAMMO 7.62X39 RIFLE CASING	ON SIDEWALK N OF SU BODY
7	GRY TULAMMO 7.62X39 RIFLE CASING	IN STREET NEAR SU BODY
8	GRY TULAMMO 7.62X39 RIFLE CASING	IN STREET NEAR SU BODY
9	GRY TULAMMO 7.62X39 RIFLE CASING	IN STREET S OF 19TH ST NEAR JEEP
10	GRY TULAMMO 7.62X39 RIFLE CASING	IN STREET S OF 19TH ST NEAR JEEP
11	SIL SPEER 9MM LUGER HANDGUN CASING	ON SIDEWALK NW OF 19TH ST/WA ST
12	SIL SPEER 9MM LUGER HANDGUN CASING	ON SIDEWALK NW OF 19TH ST/WA ST
13	SIL SPEER 9MM LUGER HANDGUN CASING	IN ROCKS NEAR SIDEWALK NW OF 19TH ST/WA ST
14	SIL SPEER 9MM LUGER HANDGUN CASING	IN ROCKS NEAR SIDEWALK NW OF 19TH ST/WA ST
15	SIL SPEER 9MM LUGER HANDGUN CASING	IN ROCKS NEAR SIDEWALK NW OF 19TH/WA ST
16	SIL SPEER 9MM LUGER HANDGUN CASING	IN STREET ON 19TH ST N OF WA ST
17	SIL SPEER 9MM LUGER HANDGUN CASING	IN STREET ON 19TH ST N OF WA ST

18	SIL BLAZER 9MM LUGER HANDGUN CASING	IN STREET ON 19TH ST N OF WA ST
19	SIL SPEER 9MM LUGER HANDGUN CASING	IN STREET ON 19TH ST N OF WA ST
20	SIL SPEER 9MM LUGER HANDGUN CASING	IN STREET ON 19TH ST N OF WA ST
21	SIL REM 223 FC22 RIFLE CASING	IN STREET ON 19TH ST N OF WA ST
22	SIL SPEER 9MM LUGER HANDGUN CASING	IN STREET ON 19TH ST N OF WA ST
23	SIL SPEER 9MM LUGER HANDGUN CASING	IN STREET ON 19TH ST N OF WA ST
24	SIL SPEER 9MM LUGER HANDGUN CASING	IN STREET ON 19TH ST N OF WA ST
25	SIL SPEER 9MM LUGER HANDGUN CASING	IN STREET ON 19TH ST N OF WA ST
26	SIL SPEER 9MM LUGER HANDGUN CASING	IN STREET ON 19TH ST N OF WA ST
27	SIL SPEER 9MM LUGER HANDGUN CASING	IN STREET ON 19TH ST N OF WA ST
28	SIL REM 223 FC22 RIFLE CASING	IN STREET ON 19TH ST N OF WA ST
29	SIL SPEER 9MM LUGER HANDGUN CASING	IN STREET ON 19TH ST N OF WA ST
30	SIL SPEER 9MM LUGER HANDGUN CASING	IN STREET ON 19TH ST N OF WA ST
31	SIL REM 223 FC22 RIFLE CASING	IN STREET ON 19TH ST N OF WA ST
32	SIL REM 223 FC22 RIFLE CASING	IN STREET ON 19TH ST N OF WA ST
33	SIL REM 223 FC22 RIFLE CASING	IN STREET ON 19TH ST N OF WA ST
34	SIL SPEER 9MM LUGER HANDGUN CASING	IN STREET ON 19TH ST NEAR BLK NISSAN SUV
35	SIL SPEER 9MM LUGER HANDGUN CASING	IN STREET ON 19TH ST NEAR BLK NISSAN SUV
36	SIL SPEER 9MM LUGER HANDGUN CASING	IN STREET ON 19TH ST NEAR BLK NISSAN SUV
37	SIL SPEER 9MM LUGER HANDGUN CASING	IN STREET ON 19TH ST UNDER BLK NISSAN SUV
38	GRY TULLAMO 7.62X39 RIFLE CASING	IN GRASS IN FRONT OF

A request was then made for the Ada County Coroner's Office to respond to remove the body. A short time later, Ada County Coroner Rich Riffle, Brett Harding, and Autumn Warren arrived on scene. The Ada County Coroner's Office staff took scene photos, and then removed the remaining clothing items and examined and photographed the body. GCPD CSI Vargas took photos during the examination as well. Once completed, the body was placed in a black transport bag and a red seal bearing (SEALED 069343) was attached, locking the outer zipper in place. ACCO staff loaded the body onto a gurney and removed it from the scene at approximately 0327 hours. The clothing remained at the scene and was then photographed by GCPD CSI Vargas.

During the next few hours, the following activities took place as we waited for daylight to take additional photos with evidence still in place. Also, during this time, GCPD CSI Vargas marked and photographed defects to houses and vehicles located within the scene.

0555: ACSO CSI Wheatley and Guess arrived on scene to assist.

0615: ACSO Recon Bryce Bienz and Michael Huffacker arrived on scene to diagram the scene.

0708: ACSO Casey Bryant arrived to capture drone footage of the scene.

0730: ACSO CSI Herink arrived on scene to assist.

Also occurring during this time and throughout the processing of the scene, metal detectors were used by on-scene CSI personnel to locate additional bullet fragments and casings. The following items were located during this search:

EVID#	DESCRIPTION	LOCATION	
39	UNSPECT SPEER 9MM LUGER HANDGUN ROUND	IN GRASS IN FRONT OF	
40	SIL SPEER 9MM LUGER HANDGUN CASING	IN GRASS IN FRONT OF	NEAR BLK NISSAN SUV

Once the Recon Team was finished and the drone footage was captured, there was sufficient daylight for GCPD CSI Vargas to take additional scene photos.

I then used the same camera as GCPD CSI Vargas to photograph and collect all items of evidence at the scene. ACSO CSI Kidwell followed along, acting as a scribe as I collected and packaged the evidence.

It should be noted that the medical waste surrounding the suspect's body was placed in a red bio-hazard bag for disposal. The trauma kit bag, scissors, and package of gauze were placed inside BPD unit #015 at their request.

I secured all equipment and evidence in the GCPD Evidence vehicle and prepared to leave the scene with the following plan in place.

The scene was turned over to ACSO CSI Herink to perform any necessary trajectory examination/documentation, recovery of projectiles, and photos of defects to property on scene.

I was advised that a search warrant was being requested for the suspects residence located at that Meridian Police Department CSI personnel would be responding and would handle that search. I never went to that residence, and the search warrant, to my knowledge, had not yet been obtained at the time I left the scene.

ACSO CSI Kidwell, GCPD CSI Vargas, and I left the scene at approximately 0959 hours. GCPD CSI Vargas and I arrived back at the station at approximately 1010 hours where we secured all evidence in the Evidence Room. I placed the suspect's clothing in the forensic drying locker and turned on the fan.

All photos taken were downloaded to the case media folder.

Nothing further.

Officer Signature

Officer(s)		
Involvment Type:	Officer Name:	Date:
#Error	Mitchell, Lisa M GP1493	07/28/2023 09:00
Approving	Canfield, Andrew GP1330	08/31/2023 15:42



Garden City Police Dept.

301 EAST 50TH STREET GARDEN CITY, IDAHO 83714 (208)472-2950

Supplemental Report

Incident							
Date & Time Occurred: End Date & Time:		Date & Time Reported:				Internal Incident Status:	
Location of Occurrence:				Location (commonplace name):			
Apartment:			City:		State:	Zip:	
Prosecuting Attorneys:			Call Number:				
Case Status Date:							

Narrative State of the Control of th								
Audio Recording		PPI		Photos Taken		Digital Tape		
Officer	Officer Vargas, S (GP1501)							
Supplemental Report								

CRIMINAL INVESTIGATIONS UNIT SUPPLEMENTAL

On Wednesday July 26, 2023 I received a phone call from Sergeant Domeny at approximately 2310 hours requesting I respond to the Garden City Police Department for a CITF activation. Upon arrival I was advised that Boise Police had been involved in an officer involved shooting with one subject at the scene. During briefing it was learned that there was one suspect that was deceased and there were six Boise officers that had fired their weapons. CSI Mitchell and I gathered our equipment and responded to N. 19th and W. Washington Street in Boise at approximately 2447 hours.

Upon arrival at the corner of N. 19th and W. Washington Street we met with ACSO CSI Kidwell and ACSO CSI Campbell who were assigned to help process the crime scene. Sergeant O'Gorman escorted us into the scene and walked us through describing the chain of events. Sergeant O'Gorman advised us that the following address had been struck by projectiles during the incident:

- 1. (3 apparent bullet holes to the upper part of the residence that faces N 19th Street)
- 2. (5 apparent bullet holes 3 to the front of the house that faces W. Washington Street and 2 to the side that faces N 19th Street)
- 3. Washington Street) (1 apparent bullet hole to the upper right corner of the front of the house that faces W.

Three vehicles were also located that had been struck by projectiles.

- 1. White Jeep ID license plate (2 apparent bullet holes to passenger front quarter panel and rear passenger tire flattened from impact)
- 2. White Nissan Altima ID license plate (4 apparent bullet holes to driver side of vehicle)
- 3. White Ford F150 ID license plate (2 apparent bullet holes to driver side back passenger door)

Within the scene were two police units, one unmarked Ford SUV and one marked Dodge Charger that had arrived to assist and were not involved in the initial incident. The deceased suspect was still on scene located in the street at the corner of N. 19th and W. Washington, and the coroner had already been notified and was in route. Prior to arriving, Officers on scene had placed sticky notes, and pieces of crime scene tape next to spent bullet casings that were initially located throughout the scene.

I was tasked with taking over all photos of the scene. Due to the lack of light my photos were not able to capture the entirety of the scene. Sergeant O'Gorman cleared the suspect's rifle which I photographed then places in an evidence rifle box along with the magazine. The bullets were packaged separately and all was secured in the evidence vehicle. Once the coroner arrived on scene I photographed the suspect as they processed the body. I placed lettered sticker scales near the bullet holes on the vehicles and residences that had been impacted to exclude due to the height of the impacts. CSI Mitchell placed evidence markers and once the sun rose I proceeded to photograph the scene. The ACSO CSI's, CSI Mitchell and I continued to look for spent shell casings due to not having an accurate round count reported to us. At this time the other members of the ACSO's Crime Scene team arrived on scene and assisted with metal detectors. We were ultimately able to recover thirty five spent casings and one full 9mm bullet. While searching it was found that the residence at a large large had also been struck with a projectile. I assisted in collecting all items marked as evidence and cleaned up all the medical waste placing it into a biohazard bag for destruction. All evidence items were secured within the evidence vehicle. CSI Mitchell and I cleared the scene at 0947 hours on Thursday July 27th, 2023 and transported all the evidence to the Garden City Police Department.

ACSO CSI's were assigned to process all the residences and vehicles that had been struck by projectiles. Meridian CSI's were assigned to the suspect's residence to process that scene once a search warrant had been obtained.

At approximately 1010 hours we returned to the Garden City Police Department and secured all the packaged evidence within the evidence room. I had Corporal Barghoorn assist me with placing butcher paper on a table in the training room then I retrieved the suspects rifle to photograph. Once the rifle and ammunition was documented I secured the rifle in a evidence box and the ammunition was packaged in an envelope. Both items were booked into evidence and all photos were uploaded into the secured system. Nothing further.

Officer Signature

Officer(s)		
Involvment Type:	Officer Name:	Date:
Assisting	Vargas, Samantha GP1501	07/28/2023 09:27
Approving	Canfield, Andrew GP1330	08/31/2023 15:47



Garden City Police Dept.

301 EAST 50TH STREET GARDEN CITY, IDAHO 83714 (208)472-2950

Supplemental Report

Incident							
Date & Time Occurred: End Date & Time:		Date & Time Reported				Internal Incident Status:	
Location of Occurrence:				Location (commonplace name):			
Apartment:			City:		State:	Zip:	
Prosecuting Attorneys:			Call Number:	I Number:			
Case Status Date:							

OTHER	

Property	
Relationship to Evidence	Belongs To
Property Status	Property Class
Property Description	
projectile from front bedroom at	
Recovered Value	Property Location
\$0.00	
Evidence Item Number	
Related Charges: Property	
Property	
Relationship to Evidence	Belongs To
Property Status	Property Class
Property Description	
projectile from upstairs bathroom	
Recovered Value	Property Location
\$0.00	
Evidence Item Number	
Related Charges: Property	
Property	
Relationship to Evidence	Belongs To
Property Status	Property Class
Property Description	
projectile from between window panes	
Recovered Value	Property Location
\$0.00	
Evidence Item Number	
Related Charges: Property	
Property	
Relationship to Evidence	Belongs To

Property Status	Property Class			
Property Description				
Projectile from inside home at				
Recovered Value	Property Location			
\$0.00				
Evidence Item Number				
Related Charges: Property				
Property				
Relationship to Evidence	Belongs To			
Property Status	Property Class			
Property Description				
USB drive of video from 1821 Washington				
Recovered Value	Property Location			
\$0.00				
Evidence Item Number				
Related Charges: Property				

						DR: GPL	723-001433
Narrative							
Audio Recording		PPI	Photos Taken		Digital Tape		
Officer	Dozier, J (GP1328	3)					
			Supp	olementa	l Report		
INITIAL INFORM On July 27, 2023, shooting. I was as Boise, ID.	at approximately					and Sgt. Domeny regarding the residence of the books and the second seco	ne officer involved ot in the city limits of
O'Gorman, and he	ked my vehicle ne showed me wha ene members. The	it has been ey advised t	located and wha	at had b	een done up	th St. I was brought onto the s to that point. After an initial w bullet casings left on scene b	walk through I spoke
	ghtly different are	ea than was	initially told to	us. Afte	r searching th	ody video. This showed the ar he area for a considerable amo was in front of	
Additionally, units and located a num the residence. Saturday, and I co-conducted by me.	said he was nould go through the	eowner, ot back in t he residenc	. I spoke own until Sunda e with the house	e with ly July 2 e sitter t	0, 2 <mark>023. Hov</mark>	. I conducted rermined nobody was home, a vever, a house sitter would be ollect any evidence needed. Th	at the residence on
at least one defect quarter panel of the material. The sect	when or with when the hood of the tin the outer wal ne vehicle. One do not penetrated so only penetrated so	White Jeer I of the bac efect in the o obvious pe several laye	is vehicle had be o Grand Cheroke k driver's side ti quarter panel a erforation. Once rs of the vehicle	ee for da re. Addi ppeared the hoo	amage and positionally, two did to barely grood was opene	explained he had already sp fire. unlocked the vehicle ossibly projectiles. During this defects were observed in the raze the edge of the quarter pe ed it was clear the projectile had emental reports of the crime s	for crime scene units examination I noted passenger side anel and perforate the ad perforated the
several locations of stepped outside are onto a thumb drive	on the property. T nd met me. I ask e. At 1135 hours, a canvas had req	The busines ed about th , they hand	s located there versions in the second second the second s	was Nor of the ca drive a	thwind Comp imeras, and I nd advised th	also observed the security caputers. As I walked up to the factor was told they already had the nat the Idaho State Police officied them I had the USB drive	ront door someone e video downloaded cers who had
	the crime scene					e scene until the completion of ime scene was closed at 1143	
In order to conduc	embled several cr					s applied for by Detective Rose an Police Department to cond	
on the driveway of	f	The casings	were below a b	alcony t	that was abo	scene. I was apprised of seve ve the detached garage. The age can, the concrete, and sid	garage faced to the

During this intermittent time, I was given two names by a Boise Police Department perimeter unit. The first name was

These areas were marked, photographed and evidence was collected while waiting to hear if the search warrant was granted.

DR: GPD23-001433 (no audio or video available). When was contacted, she advised at approximately 2230-2240 hours she heard a vehicle "speed up" the road near her residence. She said it was dark gray or black in color. She did not see anything specific to the shooting or the preceding actions. The second name given to me was (no audio or video available). When was contacted, he stated he was helping . Previously, Macy had come out of his residence and yelled obscenities at the workers. He often complained about the amount of noise they were making and how the smell from the port-a-potty was horrendous. Nothing physical ever took place. No further information was gathered from At approximately 1300 hours I was contacted by a male identifying himself as . He stated he understood a search warrant was being applied for and nobody was allowed in the residence. However, he wanted to try and get an approximate time frame for when he could get into the residence and secure it. I asked him to come back in an hour and I would have a better idea. He agreed. That contact is detailed in the following section. After the search warrant was signed, Detective Rosen brought it to the scene. The warrant was for the main residence as well as any outbuildings, sheds, etc. After reviewing the search warrant, it was executed by the personnel on scene. The main residence did not yield any items of evidentiary value. The loft above the garage held most of the evidence. Multiple items were photographed and/or collected. Please refer to the Meridian Police Department's supplement reports for further information. CONTACT WITH Upon their re-arrival at 1425 hours, I received permission from Sgt Domeny to allow the family back into the main residence. At that through the back gate from the alleyway, into the back yard, and directed them to the time, I walked damaged area I noted. They were brought through the back fence due to a news crew being out front recording. They expressed a desire to me not to be seen on the new cameras and did not want to do any interviews. asked if the family would be able to obtain Macy's keys to the residence and his cell phone. I explained we would be taking any cell phones for possible forensic analysis. However, we had no known need for the keys. The keys would eventually be located on a side table near the entrance of Macy's loft. They were left there, and the family was notified of their location. also inquired about the gun Macy had. I explained the gun would be held as evidence for a time period. When Garden City was advised they could release the gun it would be released to the owner, which said was her. also provided the following information: She was the only resident of the main house. Macy was the only resident of the loft above the detached garage. did not reside on the property. added that Macy lived in the main residence "for a time" before he did some sort of work with the Junipers and sage grouse. After Macy was done with the job, said she "let him move" into the loft. After the short conversation, I spoke with them for several minutes about resources for grief and counseling. After their request for resources, I had TIP notified and they contacted via telephone. After the search was completed, I made contact again and told them we were finished, and they could maneuver throughout the property again. I explained a property invoice would be left with a copy of the search warrant. Those would be found on the weight bench in the loft of Macy's residence. The family had several questions regarding the events that unfolded the previous evening. I explained that their answers would

The family had several questions regarding the events that unfolded the previous evening. I explained that their answers would hopefully be able to be answered in time, but at this early stage, they probably had more information regarding Macy's mindset than we would. Commented that it did not make sense because "that was not the path he was on."

Given the situation, I did not question them any further at the time.

The family had some questions about why they were never called into the coroner's office to identify Macy. I explained the tactics of having a family member identify a decedent is not the preferred method and the coroner would utilize other tactics, using family as a

having a family member identify a decedent is not the preferred method and the coroner would utilize other tactics, using family as a last resort due to the potential emotional toll it would add to the family.

Near the end of my conversation, I explained that someone from Garden City would be calling in the near future in an attempt to interview them. After they asked if they had to interview, I explained they were not required to, but it would probably be helpful in helping us determine Macy's mindset and the actions he had taken leading up to the shooting.

This concluded my contacts with the family on scene.

EVIDENCE FROM

On July 29, 2023, at approximately 1330 hours I responded to a linear prior to my arrival.

I was met by the house sitter, who allowed me inside the residence. This was also confirmed with a linear prior to my arrival.

Once inside the residence I went to the upstairs bedroom located on the eastern side of the house. This was the room effected by the bullet defects. I photographed the area and was able to locate one expended bullet in the bathroom adjacent to the bedroom, in a linen closet.

I noted the following inside the residence:

- Three bullets appeared to pierce through the exterior siding and into the residence.
- One bullet entered approximately six feet above the floor of the room. It perforated the exterior and interior wall and a wall

poster. The bullet appeared to continue through a poster hanging somewhat away from a wall that was at a 45-degree angle to the roofline.

- o The bullet perforated that poster, the angled wall, and the adjacent wall.
- o It continued with a slight upper trajectory by perorating the drywall above the closet on the north wall. It then punctured the drywall on the inside wall.
- o I was unable to recover this bullet.
- A second bullet perforated the exterior siding and the interior wall approximately one foot above the floor of the bedroom.
- o Almost immediately is struck a leg of a small table near the wall, glancing off the leg and continuing in a somewhat flat trajectory to the north. The bullet perforated the closet door on the north wall, the back wall of the closet, and entered the adjacent bathroom.
- o The bullet continued, perforating the bathroom wall and came to rest in some towels in the linen closet of the bathroom.
- o This bullet was recovered and booked into evidence.

As of September 28, 2023, I have not received a return call.

- A third bullet appeared to perforate the exterior and interior walls, a television, the back seat of a futon, and the northeastern interior and exterior wall.
- o The bullet continued before striking the asphalt shingles of a lower-level roof on the north side of the residence. The bullet did not puncture the shingles. The bullet was not found during a subsequent search of the property.

ATTEMPTS TO INTERVIEW	:	
Between July 31, 2023, and September 28, 20	023 I attempted to make contact with	. I was unable to speak
directly with them on the phone.	had a voicemail that stated his name.	I left a message on his voicemail asking for a
return call regarding their desire to speak with	n detectives about Macey's past and h	ope that it may provide some insight into the
events leading up to the incident.		

NO FURTHER

Officer Signature

Officer(s)		
Involvment Type:	Officer Name:	Date:
Assisting	Dozier, Jayme GP1328	07/29/2023 14:57
Approving	Patterson, Tom GP1255	10/03/2023 13:09



Garden City Police Dept.

301 EAST 50TH STREET GARDEN CITY, IDAHO 83714 (208)472-2950

Supplemental Report

Incident							
Date & Time Occurred:	End Date &	Time:		Date & Time Reported:			Internal Incident Status:
						ACTIVE	
Location of Occurrence:				Location (commonplace nam	ie):		
Apartment:			City:		State:	Zip:	
Prosecuting Attorneys: Call N		Call Number:	call Number:				
		Case Status I	Date:				

GPD23-001433 DR:

Narrative							
Audio Recording		PPI		Photos Taken		Digital Tape	
Officer Thorndyke, J (GP1313)							
Supplemental Report							

Garden City Police Department

Critical Incident Task Force							
	I						
	-						

Date:

July 26, 2023

Prepared by:

DR#'s:

Boise Police Department 312-299, Ada County Sheriff's Office 23-7087, Meridian Police Department 23-4787, Garden City Police Department 23-1433.

Suspect:

Macey Jaden Juker,

Detective Josh Thorndyke #1313

Involved Officers:

Ryan Pollard (Boise Police)

Dominic Rogers (Boise Police)

Chase Fiddler (Boise Police)

Jason Pietrzak (Boise Police)

Kirk Rush (Boise Police)

Craig Sousa (Boise Police)

Jonathon Howarth (Boise Police)

Follow Up:

On August 1, 2023, I was tasked with Officer Involved Interviews for Sergeant Pietrzak and Officer Rogers.

Interview:

Name: Dominic Rogers:

On August 1, 2023, at about 1030 hours, Detective Wirshing, Detective Krueger and I conducted the interview with Dominic Rogers at his attorney's office. Dominic was represented by Chad Johnson and Chad was present during the interview. The interview was recorded.

Full name: Dominic Rogers

Age: 41

Rank: Officer

Badge number: 1050

Radio designator: 3454

Vehicle number: 406

Date of employment: July 18, 2022

Years of LE experience: 8 years

Prior LE experience: Torrance, CA and San Bernardino, CA

Assignment: Patrol (ID, CA) and School Resource Officer (CA)

Shift and work hours:

Specialized training and background:

Make: Glock

Model: 17

Caliber: 9mm

Modifications: rail light and RMR (Holosun 507)

How many rounds were in weapon at time of incident? 17+1

Why do you load a certain way, and explain number rounds carried? Patrol ready

Was this a personal or department weapon / ammunition? Department Issued

Describe clothing worn at the time of incident: Boise Police Patrol uniform; Blue pants, Blue shirt, external vest with equipment and markings identifying himself as a Police Officer..

Markings that identify officer as a law enforcement officer: Police badge, Police markings front and back

What events occurred prior to this incident, the general nature of call, and the general description of activity level: Assigned himself to a P1 call but never went to it when he saw the Crisis call.

Were you aware of other past crimes of this or similar nature in this area, or specific location? No, it's not his patrol area.

THE FOLLOWING IS A SUMMARY OF OFFICER ROGER'S DETAILED STATEMENT ABOUT THE INCIDENT

-Preempted off of his call and attached to the crisis call.

-Had a conversation with Officer Lee about crisis calls and the nature of them. Officers met up at Albertsons off State St. to make a game plan.

- -Officer Lee was on phone with male and he heard gun shots.
- -Officer's rolled code 3 to the area of the incident.
- -Parked at 21st and Ellis and could hear gun shots in the neighborhood.
- -Heard on radio that there was a male at gunpoint.
- -Officer Rogers arrived at Ellis and 19th St. when he observed the male being contacted by law enforcement.
- -Officer Rogers took cover behind a tree while another officer gave verbal commands.
- -Suspect took off running and grabbed something off the car.
- -Officer Rogers assumed it was a weapon.
- -Foot pursuit towards Washington and 19th St.
- -Suspect stopped running, raised a mussel of a firearm.
- -Officer Rogers took cover behind a tree and returned fire at the suspect.
- -Officer Rogers believed he fired 3-5 shots in total.
- -Suspect dropped firearm and no further shots were fired by law enforcement.
- -Sergeant Miller took Incident Command and extracted the suspect from the weapon.
- -Officer Rogers assisted in a search of a residence to make sure there were no other victims.
- -Officer Rogers was sequestered for CITF protocols.

What verbal commands did you officer or other officers give to the suspect prior to the incident? Stop was the only command Officer Rogers remembered saying since he was not having verbals with suspect.

Identify number of commands, voice tone and volume used. Loud and Directive

Have the officer identify what other officers they were aware of that were at the scene. Pollard, Sousa, Fiddler, Lee, Howarth, Miller, and Pietrzak.

What crimes the suspect had committed prior to use of deadly force? Unlawful Discharge of Firearm, Resist & Obstruct Delay and Officer, Aggravated Assault with Deadly Weapon.

Were you aware of crimes of this nature in the area? No

Did you know the suspect prior to this incident? No

Did anything make you feel threatened? Yes

What thoughts did you have about your life, the life of other officers or citizens being in danger? Officer Rogers though about his family, his kids, follow officers, and the neighborhood when the suspect was discharging his weapon.

Can you estimate the number of shots fired and location(s) of you when you fired? 3-5

Did you do anything deliberately or accidentally to alter the crime scene? If so, why? No

Describe the lighting and how, or if that affected this incident. Dark, minimal street lighting

Describe the weather conditions and how, or if that affected this incident. Clear summer night

Could the suspect have given up or stopped this incident at any time prior to use of deadly force? If so, how and

when? Yes, the suspect could have given up numerous times to include when was on his knees complying to officers, when he was running and told to stop.

Do you or your attorney have any questions? Officer Rogers was asked by his legal counsel about how the barrel was raised and Officer Rogers said the barrel was raised and he recognized it as a gun in the direction of where officers were located.

The interview was concluded at about 1053 hours. I downloaded the audio to the case file.

Name: Jason Pietrzak:

On August 2, 2023, at about 1422 hours, Detective Wirshing, Officer Hartjie and I conducted the interview with Jason Pietrzak at his attorney's office. Jason was represented by T. Guy Hallam and Guy was present during the interview. The interview was recorded.

Full name: Jason Pietrzak

Age: 51

Rank: Sergeant Badge number: 753 Radio designator: 4610 Vehicle number: 98

Date of employment: March 2007 **Years of LE experience:** 27 years

Prior LE experience: Jerome County Sheriffs, Meridian Police, Garden City Police, Private training, Coast Guard, Wisconsin

Department of Corrections **Assignment:** Night STEP **Shift and work hours:**

Specialized training and background:

, POST,

Make: Glock Model: 17 Caliber: 9mm

Modifications: rail light (Streamlight) and RMR (Holosun 507) How many rounds were in weapon at time of incident? 17+1

Why do you load a certain way, and explain number rounds carried? Patrol ready Was this a personal or department weapon / ammunition? Department Issued

Describe clothing worn at the time of incident: Boise Police Patrol uniform; Blue pants, Blue shirt, hard badge, name plate.

Markings that identify officer as a law enforcement officer: Police badge and shoulder patches

What events occurred prior to this incident, the general nature of call, and the general description of activity level:

Was assigned to a recruitment video at Hyde Park when he heard radio traffic about shots fired call.

Were you aware of other past crimes of this or similar nature in this area, or specific location? No

THE FOLLOWING IS A SUMMARY OF SERGEANT PIETRZAK'S DETAILED STATEMENT ABOUT THE INCIDENT

- -Ada County Dispatch advised of shots fired when he was southbound on 15th Street, Sergeant Pietrzak located the CRISIS call and drove to the area it was reported.
- -Sergeant Pietrzak parked at 19th and Resseguie street and met up with Sergeant Rush.
- -Sergeant Pietrzak only knew Sergeant Rush was there but there were other officers present.
- -Saw suspect on his knees with hands over head.

Suspect was approximately 20-25 yards from Sgt. Rush and Sgt. Pietrzak

- -Sergeant Pietrzak knew the suspect was not going to be cooperative based on what he was seeing from the suspect, who was looking around/through officers.
- -Suspect got up and started running south when he was ordered to stop.
- -Suspect picked up an AK47 which was located approximately 10-15 yards south of him and shot the gun upwards at 11:00.
- -Sergeant Rush was on the right side of Sergeant Pietrzak.
- -Sergeant Pietrzak went to the eastside of the street to try and stop the suspect from getting into a residence.
- -Suspect started shooting towards officers who were on the west side of 19th

Street to the right of Sergeant Pietrzak. Seeing that the suspect was firing at officers and into residences on 19th Street, Sergeant Pietrzak shot at the suspect 2 times.

- -Verbal commands were given by law enforcement to stop.
- -Sergeant Pietrzak saw muzzle flash of the AK47 and then the suspect ran south and stopped in the intersection of 19th and

Washington. The suspect started shooting again at law enforcement.

-Suspect fell to the ground and Sergeant Pietrzak could see him continue to hold his head up and look for officers. The suspect did not surrender or make any verbal statements of wanting to comply with officers. The suspect shot in the direction of officers. Sergeant Pietrzak shot twice, while continuing to give verbal commands for the suspect to drop the gun, which he refused even after Sergeant Pietrzak believed he struck him with rounds.

-The suspect stopped shooting but the rifle remained on his chest.

What verbal commands did you officer or other officers give to the suspect prior to the incident? Drop the gun multiple times, identified themselves as Police, Suspect knew they were police he was initially compliant with them.

Identify number of commands, voice tone and volume used. Direct with suspect to drop the gun throughout the situation. **Have the officer identify what other officers they were aware of that were at the scene.** Rush and other unknown officers **What crimes the suspect had committed prior to use of deadly force?** Unlawful Discharge of Firearm, Resist & Obstruct Delay and Officer, Aggravated Assault with Deadly Weapon.

Were you aware of crimes of this nature in the area? No

Did you know the suspect prior to this incident? No

Did anything make you feel threatened? Yes, absolutely he could see the suspect was serious, had a threatening look to him, appeared to be looking to run, immediately started firing shots at law enforcement once he got the AK 47.

What thoughts did you have about your life, the life of other officers or citizens being in danger? Sergeant Pietrzak knew what AK47 rounds did when they penetrated walls and with all the shooting and yelling, neighbors could wake up and start looking out their windows and/or coming out of their residences, Officers had no cover due to the foot pursuit and suspect using an AK47 bullet which will penetrate through most vehicles, residential exterior and interior walls and most ballistic shields.

Can you estimate the number of shots fired and location(s) of you when you fired? 4

Did you do anything deliberately or accidentally to alter the crime scene? If so, why? No

Describe the lighting and how, or if that affected this incident. Dark, minimal street lighting, had to use flashlights **Describe the weather conditions and how, or if that affected this incident.** Clear summer night, 80 degrees

Could the suspect have given up or stopped this incident at any time prior to use of deadly force? If so, how and when? Yes, the suspect could have given up numerous times to include when was on his knees complying with officers, when he was running and told to stop, when he was being shot at by police, after he was shot by police initially. The suspect fought till the end and never made an attempt to give up.

Do you or your attorney have any questions? Detective Wirshing asked about the suspect holding the AK47 at 11:00 and Sergeant Pietrzak described the barrel of the AK47 pointing in an upwards direction initially firing his rounds as if he had a possible AD in the air but afterwards the muzzle went towards law enforcement. Sergeant Pietrzak knew the sound to not be of an Air Soft rifle but of an AK47.

Legal counsel asked questions related to the suspect threat not ending until the police K9 removed the AK47 from the suspect's possession. The suspect never complied to any law enforcement commands once he ran away. Sergeant Pietrzak estimated the suspect shot 5-8 times initially at law enforcement then 4-5 more time prior to the fatal shot by law enforcement.

The interview was concluded at about 1444 hours. The audio was downloaded to the case file.

Disposition:

Add to current case file.

Officer Signature

Assigned To	Thorndyke, Joshua GP1313	08/01/2023 09:17
Involvment Type:	Officer Name:	Date:
Officer(s)		

Approving	Canfield, Andrew GP1330	09/15/2023 09:43



Garden City Police Dept.

301 EAST 50TH STREET GARDEN CITY, IDAHO 83714 (208)472-2950

Supplemental Report

Incident								
Date & Time Occurred: End Date & Time:				Date & Time Reported:			Internal Incident Status:	
Location of Occurrence:				Location (commonplace nam	e):			
Apartment:			City:		State:	Zip:		
Prosecuting Attorneys:			Call Number:	Number:				
Case Status Date:								

Narrative							
Audio Recording		PPI		Photos Taken		Digital Tape	
Officer Rosen, A (GP1344)							
Supplemental Report							

INVESTIGATOR ASSIGNMENT

On July 27th, 2023, I was notified about an officer involved shooting the previous evening involving members of the Boise Police Department and the Ada County Critical Incident Taskforce was activated with Garden City Police Department serving as the lead agency.

Sgt. Domeny requested my assistance drafting a search warrant for the suspects address and residence of Boise, Ada County, Idaho. The search warrant was granted under seal by Judge Strong.



I brought the warrant to the address and CITF investigators entered the property to conduct a search for evidence related to the warrant. Numerous items of evidence were seized by Meridian Police Department CIFT investigators at retained at Meridian Police Department.

These items of note were recovered including:

- (1) Glock 22 GN4 pistol in .40 caliber with a serial number of TLV258.
- (1) Comarron Arms revolber in .22LR caliber with a serial number of U64744.
- (1) Colt .357 caliber revolver with a serial number of 13820.
- •
- 7.9 grams of unknown brown/black substance
- · 352 grams of unknown yellow waxy substance in a jar
- (1) Apple iPhone

See the property invoice related to Meridian Police Department case number 2023-00004787 by C. Boyes for the full list. I stood by while the items were collected and assisted in leaving a copy of the search warrant on a weight bench within the residence.

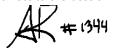
Once the search was completed investigators left the residence and I removed crime scene tape from around the area. The residence was turned over to family members by Sgt. Dozier.

The search warrant return was sent back August 1st, 2023.

Nothing further.

--//--

Officer Signature



Officer(s)								
Involvment Type:	Officer Name:	Date:						
#Error	Rosen, Aaron S GP1344	08/01/2023 13:05						
Approving	Dozier, Jayme GP1328	08/02/2023 11:21						



Garden City Police Dept.

301 EAST 50TH STREET GARDEN CITY, IDAHO 83714 (208)472-2950

Supplemental Report

Incident								
Date & Time Occurred:	End Date & Time:			Date & Time Reported:			Internal Incident Status:	
Location of Occurrence:				Location (commonplace nam	e):			
Apartment:			City:		State:	Zip:		
Prosecuting Attorneys: Ca			Call Number:					
gpd23-00143			33					
		Case Status I	Date:					

Narrative							
Audio Recording		PPI		Photos Taken		Digital Tape	
Officer Lythgoe, A (GP1251)							
Supplemental Report							

On July 28, 2023, at approximately 2048 hours, Garden City officers were dispatched to an injury crash at the intersection of Chinden and Kent.

During the investigation, a male subject (later verbally identified as approached me. approached me. told me that he was involved in the Boise Police shooting that occurred a couple of days prior and he heard that Garden City Police were investigating the call. I confirmed that our detectives were handling the case.

stated that his vehicle was hit by gunfire several times. The vehicle was processed but he found another spent round inside his vehicle. He showed me a tin with the bullet inside. I had him pour the bullet into a latex glove that I had on my person. He stated that he found the round on the passenger side floorboard. He did not know exactly where it came from.

I told him that I would let our detectives know that he found another round and that they would contact him at a later time.

I booked the spent round into Evidence.

No further.

Note: This report was originally written under DR 2023-001435. It was copied and pasted over. Evidence was moved by Evidence Technician Mitchell.

Officer Signature

Officer(s)					
Involvment Type:	Officer Name:	Date:			
Assisting	Lythgoe, Angela GP1251	08/06/2023 23:49			
Approving	Lythgoe, Angela GP1251	08/06/2023 23:54			



Garden City Police Dept.

301 EAST 50TH STREET GARDEN CITY, IDAHO 83714 (208)472-2950

Supplemental Report

Incident								
Date & Time Occurred: End Date & Time:			Date & Time Reported:			Internal Incident Status:		
Location of Occurrence:				Location (commonplace nam	Location (commonplace name):			
Apartment:			City:	State: Zip:				
Prosecuting Attorneys: Call Number:								
Case Status Da		Date:						

Narrative Section 1987							
Audio Recording		PPI		Photos Taken		Digital Tape	
Officer	Faulkner, T (GP1331)						
Supplemental Report							

Supplemental Report

On July 26th, 2023, at 2254 hours, I responded to the area of 19th St. & Washington in Boise to assist Boise City Officers due to gun shots being fired (called out over the radio by Officers).

I parked my patrol vehicle on 19th St. just south of Washington and north of the alleyway to block any incoming traffic. I assisted on the scene by putting up crime scene tape within a 2-3 block radius. I was cleared from the scene at approximately 2337 hours.

Nothing further.

Officer Signature

Officer(s)					
Involvment Type:	Officer Name:	Date:			
Reporting	Faulkner, Tysend GP1331	08/10/2023 14:32			
Approving	Terrall, Tom L GP1502	08/10/2023 14:34			



MERIDIAN POLICE DEPARTMENT

PROPERTY INVOICE



Date/Time: 07/28/2023 18:51 DR No: 2023-00004787

Officer: Christy Boyes (3255)

Pkg. No.	Item No.	Qty	Property Description	Serial No.
001	1	1	(1) GLOCK, INC. AU 22 - PISTOL, GLOCK 22 GEN 4 40 CAL (TLV258)	TLV258
002	2	1	(1) CIMARRON ARMS US PJR35 - REVOLVER, CIMARRON, PJR 35, 22 LR 10 SHOT (U64744)	U64744
003	3	1	(1) COLT/COLTSMAN US 357 - REVOLVER, COLT 357 MAG CTG (13820)	13820
004	4	10	(10) DOSAGE UNITS/ ITEMS (PIL) OTHER DRUGS -	
005	5	7.900	(7.900) GRAM (TPW) UNKNOWN - 7.9 GM TPW UNKNOWN BROWN/BLACK SUSBSTANCE, NEG NIK FOR MJ, FENTANYL, OR HEROIN (ITEM 35)	
006	6	0.4	(0.4) GRAM (TPW) UNKNOWN - FILTER PAPER WITH UNKNOWN SUBSTANCE (ITEM 38) NEG MDT TEST FOR ANYTHING	
007	7	352.0	(352.0) GRAM (TPW) UNKNOWN - JAR WITH UNKNOWN YELLOW WAXY SUBSTANCE, (ITEM 39) NEG NIK E TEST, MDT POSS AMPHET/ ECTASY	
010	8	1	(1) N/A NA - BULLET FRAGMENT IN FRONT OF GARAGE (ITEM 11) ()	
011	9	4	(4) NA NA - BULLET FRAGMENTS (4) FROM DIRT NEAR TRASHCAN (ITEM 12) ()	
012	10	1	(1) UNKNOWN NA - BULLET FRAGMENT (1) FROM ON TOP OF TARP (ITEM 13) ()	
013	11	1	(1) APPLE IPHONE - PHONE, APPLE IPHONE ()	
014	12	1	(1) TAPCO UNKN - MAGAZINE, TAPCO ()	
015	13	5	(5) TUIAMMO 7.62X39 - CASINGS (5) FROM DRIVEWAY SUSPECTS RES (ITEMS 1-5) ()	
016	14	9	(9) UNKNOWN NA - CASINGS (9) FROM BALCONY SUSPECTS RESIDENCE (ITEM 16-24) ()	
017	15	13	(13) SMITH AND WESSON 4040 SMITH & WESSON AMMO (13) ()	
017	16	5	(5) UNKN NA - AMMUNITION .38 SPECIAL (5) INC TWO SNAKE ROUNDS ()	
017	17	15	(15) TUIAMMO 7.62X39 - AMMUNITION, TUIAMMO 7.62X39 (15) ()	
018	18	3	EMPTY SYRINGE W/ MARIJUANA RESIDUE AND METAL SCRAPING TOOLS (ITEM 37)	
019	19	5	(5) DOSAGE UNITS/ ITEMS (TPW) MARIJUANA - MARIJUANA EXTRACT, DR JOLLY 72.79 THC 100 SERVINGS (ITEM 34C)	
019	20	5.000	(5.000) DOSAGE UNITS/ ITEMS (TPW) MARIJUANA - MJ DR. JOLLY EDIBLE 100 SERVING PER CONTAINER .01 EA SERVING (ITEM 34B)	
019	21	4	(4) Dosage Units/ Items (TPW) Marijuana - mj extract syringe mama Lou, 792mg (Item 34a)	
020	22	1	(1) GRAM (NET) MARIJUANA - MARIJUANA DABS, 1.0 GM NET WITH (3) EMPTY PACKAGES (ITEM 36)	

CB 3255		

Released By Released To

CIT.

CASE PROGRESS REPORT

DR#; 23-001433

Assigned: 07/24/2023

Investigator: Bauranut

Offense:	CI	TF Date of Report:
Victim(s):		× ×
Suspect(s)	ال	CRR, MACEY JADRA
Transport	E 5 0 0	
Date:	Time:	Actions Take
7/20/23	2305	CAUOUT
57/27/23		AUTOPSU
1/28/23	1100	Brief
1/28/23	1754	
11	1849	
12/3/13	1000	OFER LUTYW POLLARD W/BOD CARFIELD
8/01/623	1242	AUTOPSY PHOTOS FROM CORONAR

6 SWOOT: POLLAND PZAX
ROSARS KRUSH R
FIDER SOUSA R
19 Cam JUHUSON 40 VIENS
40 VIENS
J. LEE INV OR IN WIT. Parm on CRIKIS
 - Haword I
 Ne STATE & CONT ON PHONE
 D DK/100 BOBBLE
HEARS MULT. SHOTS
 POLARD - D WALK DR D/AKY? @ WALK RESSIGUE
 12 Combuant
 · RUNNING S ON 19.
 · SHOTS FIRED
 RUSIN NB 19/WASH - HEARS SHOT THINKS TAKING FRE
 19/ MRSIG - EXIT CAR
· Russ Ext - Sees A w/ Core
 A SETS RIGHT ON BUMPER/TRUNK
A MONES UP ON ILNESS.
 Compli
D RUNS 80. GETS (LAR.
 , SHOKING RUNDS

× -

	RUSH SUG D ON GROUND @ 19/WASIL
	RUSH 2 RDS & GETTING GON
91	OFER- SOSE
) NE
	PZAK ON 13th
	Hears SHOT ON A.R
	19/RESI &.
	w/Rost
	WHISP PLAN TO RUSH
	SEES D POINTING GUD & SHOOTS
	19/40 - POST SHOOT
	- MONR A FROM GUN
11	$X = X_{1}, \dots, X_{n}$
je.	

- 19th/leashing ton Vehicles 1821 le hasnington

INTREVIEWS. OFCR
' Family - Nowloop
" WITHES - UBREDRIVER
· Canvos(2)
SW @ HOUSE - JAYGOSH
, DBV From APRECE OCCUERS - JAYGOSH FACILITATING
- AUTOPSY - 1246
· WAM NO PROME ?
. 2 33 RDS

CIT PASP

1130 (SOCKETE) CASELLE

CASES CBRYANT CA -10.GOY

+ ABORESS

Monday

1000

_ · CANFIELD

1130 STOFFIR CANFIELD

125/25 e1100 BOLEFIE

@ 1344 BOD MICHGUA RE: SHIELD IMAGES SELT

C HIS MESSAGE FROM 19/WASH

RE: VIDED TO MEDIA

(MSG LEFT W/DOZIER FOOD> DOMERNY FOOD> ME)

@ 1755 LL No Answer. Mscleef

C 1848 LL RR. VIDGO TO MEDIA QUESTIONIS

40MM . 1 F6	ON DIRECT IMPACT ? CASING	
	H WH WT WT III (1)	
	т	5
TULAMNO 7.62:	·39 LUTI	
	RUSH AR (28)23+1	
	· Possess	
	Douza AR -3 (28)	
	F10 -13	
	Por -2	
	Park -6 Rosers -6	1.5
	12+1/	
	7 CASINGS	
		1

John Brumbaugh

From:

John Brumbaugh

Sent:

Sunday, July 30, 2023 10:57 AM

To:

Tyler Domeny; Josh Thorndyke; cbryant@adacounty.id.gov; Paul Jagosh; BPD M

Canfield; mmiraglia@cityofboise.org; cwirshing@cityofboise.org;

jshofner@cityofboise.org; ahartje@cityofboise.org

Subject:

23-001433 CITF Officer Interviews

Gentlemen -

Thank you for assisting with the officer interviews for the CITF. I have the lineup below. Representing attorneys are Guy Hallam (TGH) and Chad Johnson (CJ). Interviews will be held at their offices, located at:

Strindberg Schonick Birhc Hallam Harstad Thorne

1516 W Hays St

Boise, ID

208-336-1788

Boise will have OBV video, as will we.

Monday

1000 - Pollard Interview (CJ)

GCPD Brumbaugh or Domeny / BPD Canfield

1130 - Howarth Interview (TGH)

MPD Stoffle / BPD Canfield

Tuesday

0900 – Fiddler Interview (TGH) MPD Stoffle / BPD Wirshing

1030 - Rogers Interview (CJ)

GCPD Thorndyke / BPD Jagosh (Krueger observe)

Wednesday

0900 - Rush Interview (TGH)

ACSO Bryant / BPD Miraglia (Schofner observe)

1030 - Sousa Interview (CJ)

ACSO Bryant / BPD Miraglia (Schofner observe)

1400 - Pietrzak Interview (TGH)

GCPD Thorndyke / BPD Jagosh (Hartjie observe)

Paul, I do not have emails for Krueger or Shofner, so please ensure they are aware (I'm sure they knew before I, but just in case).

Please let me know if you have any questions, comments, or concerns as soon as possible. I can be reached at this email address or on my cell — anytime. Thank you, again.

Respectfully,

John

Property/Evidence Release Form Ada County Coroner

Name: Macey J. Juker

Date of Birth: Date of Death: 07/26/2023

Case number: 230727-208

Date of Examination: 07/27/2023

Pathologist: Christina Di Loreto

County of Death: Ada

Describe items	recovered:	Origin:	Item #:
Socks	R. sock	Autopsy	
Socks	L. sock	Autopsy	
Projectile	Projectile from left back	Autopsy	
Projectile	Projectile from left buttocks	Autopsy	
Projectile	Projectile from left shoulder	Autopsy	
Projectile	Projectile from head	Autopsy	
Projectile	Projectile from right abdomen	Autopsy	
Projectile	Fragments from left chest	Autopsy	
Projectile	Fragment from left lateral chest	Autopsy	
Projectile	Fragment from right pectoralis	Autopsy	
Projectile	Fragments from head	Autopsy	
Projectile	Projectile from stomach	Autopsy	
Projectile	Projectile from spine	Autopsy	
Projectile	Projectile from deep left back	Autopsy	
Projectile	Fragment from peritoneum	Autopsy	
Projectile	Fragment from right chest	Autopsy	
Other	GSR kit	Autopsy	
Other	R. Handbag	Autopsy	
Other	L. Handbag	Autopsy	
Other	Body Bag lock #069343	Autopsy	

RELEASED BY:

Name:

Collin Lapp

Date: 07/27/2023 16:15

RELEASED TO:

Name:

Detective John Brumbaugh

016-C39/

Relationship: Law Enforcement
Affiliation: Garden City Police
Date: 07/27/2023 16:15

CD	ADA CO		2	8- /4/37 Page
CK	PROPERTY		FURCE 4	Property Codes* E = Evidence S = Safekeeping
Lead	Agency ACSO BPD	Ø GCPD □ N	IPD ISP	F = Found O = Other (Specify)
SECONDARY	BOISE Police	UNDERLYING	OFFENSE:	☐ Misdemeanor ☐ Felony
CS	DESCRIPTION: FN15 Rifle OWNER'S NAME:		TOUR ACTO	FNAØZØIØY
E	C. Sous a			
CS2 CODE	Magazine from Lifte	27 Counds	Treis Acso	SERIAL NO.
-	OWNER SULAME:			
(S3	Chambered round	1-1	Tren ACSO	SERIAL NO.
CODE TEM NO.	C Sousa		ENCY:	SERIAL NO
		/ [2]	LNC1	SERVICE NO.
*CODE	OWNER'S NAME:	LOCATION SEIZED:		
ITEM NO.	DESCRIPTION:	A CONTRACTOR OF THE PARTY OF TH	LOCATING OFFICER / AGENCY:	SERIAL NO.
*CODE	OWNER'S NAME	LOCATION SEIZED:		
ITEM NO.	DESCRIPTION:	ADA	LOCATING OFFICER / AGENCY:	SERIAL NO.
*CODE	OWNER'S NAME:	LOCATION SEIZED	1 12	
ITEM NO.	DESCRIPTION:	The test makes	LOCATING OFFICER / AGENCY:	SERIAL NO.
*CODE	OWNER'S NAME:	LOCATION SEIZED:		
ITEM NO.	DESCRIPTION:		LOCATING OFFICER / AGENCY:	SERIAL NO.
*CODE	OWNER'S NAME:	LOCATION SEIZED:		
ITEM NO.	DESCRIPTION:	POLIKE	LOCATING OFFICER / AGENCY:	SERIAL NO
			ECOATING OFFICER / AGENCY.	OERIAE NO.
*CODE	OWNER'S NAME:	LOCATION SEIZED:		
ITEM NO.	DESCRIPTION:		LOCATING OFFICER / AGENCY:	SERIAL NO.
*CODE	OWNER'S NAME:	LOCATION SEIZED:	. 70.1	
HOW PROPE	RTY OBTAINED/DETAILS OF INCIDENT			5
BOOKING (APPROVED BY:	ADA:
J BI	rumbaugh			Revised 1/12 MD2611

CRITICAL INCIDENT TASK FORCE

•	PROP	ERTY INVO	ICE		Property Co E = Evidence S = Safekeepi	
Lead	Agency ACSO	BPD ∑ GC	PD N	IPD ISP	F = Found O = Other (Sp	
SECONDARY		blice	UNDERLYING	OFFENSE:	☐ Mis	demeanor ony
CODE	Glock 17		\cap	Trano ACS		835
E TEM NO.	OWNER'S NAME: C Fidaler DESCRIPTION:			LOCATING OFFICER / AGENC	Y: SERIAL NO.	
FZ CODE	Chambered 12001	\sim	/ \	Trevo ACO		
	C Fideller DESCRIPTION:			LIOCALINIS DEFILER / AGENC)	Y: SERIAL NO.	
F3	Magazine trom	Astol - 17	nounds	Treso ACO) DENIMENO.	
TEM NO.	, , , , , , ,	elk (10. 1.	T A G G G	Y: SERIAL NO.	
CODE	DESCRIPTION: 2 Magazines - 4 OWNER'S NAME	Tounds an	a 11 rounal	MEAD ALL		
TEM NO.	DESCRIPTION:			3	Y: SERIAL NO.	
CODE	OWNER'S NAME:	LOCATION	SEIZED:	A STATE OF THE PARTY OF THE PAR	no Algebra Alegan words Agent	
TEM NO.	DESCRIPTION:	-	ALL	LOCATING OFFICER / AGENCY	Y SERIAL NO.	- January
CODE	OWNER'S NAME:	LOCATION	SEIZED:		200	
TEM NO.	DESCRIPTION:	1 100		LOCATING OFFICER / AGENCY	Y: SERIAL NO.	
CODE	OWNER'S NAME:	LOCATION	SEIZED:			
TEM NO.	DESCRIPTION:			LOCATING OFFICER / AGENCY	SERIAL NO.	
CODE	OWNER'S NAME:	LOCATION	SEIZED:			
TEM NO.	DESCRIPTION:	400	HHE	LOCATING OFFICER / AGENCY	SERIAL NO.	
CODE	OWNER'S NAME:	LOCATION	SEIZED:			
TEM NO.	DESCRIPTION:			LOCATING OFFICER / AGENCY	SERIAL NO.	
CODE	OWNER'S NAME:	LOCATION	SEIZED:		DETAIL NO.	
	RTY OBTAINED/DETAILS OF INCIDENT	LOGATION	OLIZED.		1	
OOKING O	rum baugh	A:		APPROVED BY:		ADA:

23-1433

025Z

hrs

CRITICAL INCIDENT TASK FORCE

	PROPERTY	INVOICE		E = Evidence S = Safekeeping
l ead	Agency ACSO BPD	GCPD D	MPD □ ISP	F = Found O = Other (Specify)
SECONDARY		UNDERLYING		
	Koise PD			Felony
TEM NO.	DESCRIPTION		LOCATING OFFICER / AGENCY: TOE 10 ACSO	BWRH888
P CODE	Glock 17 GWNERS NAME: D. Rogers		TEIO FICA	BWKIIOO
ITEM NO	DESCRIPTION	· Rounds	Treio Acso	SERIAL NO.
JR2	Magazine in Pistol	1 1 1 1 1 1 1 1 1 1 1 1 1 1 1 1 1 1 1 1	TIEID FIGU	
ITEM NO.	D. Rosers DESCRIPTION: D. J.	. , . \	LOCATING OFFICER / AGENCY:	SERIAL NO.
DE3	Chambered Round		Trelo ACSO	
	D. Rosers			SERIAL NO.
DR 4	2 magazines - 17 Ro	onds in each.	Trejo ACSO	
ITEM NO.	DESCRIPTION:	1	LOCATING OFFICER / AGENCY:	SERIAL NO.
	1 - 1 - 1 - 1 - 1 - 1 - 1 - 1 - 1 - 1 -	A STATE OF THE STA	EGGATING OFFICER/AGENCY.	GENIAL NO.
*CODE	OWNER'S NAME:	LOCATION SEIZED:		COMPANY CONTRACTOR COMPANY
ITEM NO.	DESCRIPTION:	ADA	LOCATING OFFICER / AGENCY:	SERIAL NO.
*CODE	OWNER'S NAME:	LOCATION SEIZED:	1 15	
ITEM NO.	DESCRIPTION:	Page 150 February	LOCATING OFFICER / AGENCY:	SERIAL NO.
*CODE	OWNER'S NAME:	LOCATION SEIZED:		
ITEM NO.	DESCRIPTION:		LOCATING OFFICER / AGENCY:	SERIAL NO.
*CODE	OWNER'S NAME:	LOCATION SEIZED:		
ITEM NO.	DESCRIPTION:	COHN	LOCATING OFFICER / AGENCY:	SERIAL NO.
*CODE	OWNER'S NAME:	LOCATION SEIZED:		
ITEM NO.	DESCRIPTION:		LOCATING OFFICER / AGENCY:	SERIAL NO.
*CODE	OWNER'S NAME:	LOCATION SEIZED:		
561045071-3	Total Control of Contr		< C21	
HOWPROPE	RTY OBTAINED/DETAILS OF INCIDENT			
BOOKING O	officer: ADA:		APPROVED BY:	ADA: Revised 1/12 MD2611

CRITICAL INCIDENT TASK FORCE

	PROPE	RTY INVOICE	in and Ana sees at the sees in the	Property Codes* E = Evidence S = Safekeeping
Lead	Agency	вро 🖫 дсер	□ MPD □ ISP	F = Found O = Other (Specify)
SECONDARY		LINDER	RLYING OFFENSE:	☐ Misdemeanor ☐ Felony
ITEM NO.	DESCRIPTION:		LOCATING OFFICER / AGENCY	SERIAL NO.
*CODE	OWNERS NAME:		ICEAN ACIO	BTNE 829
ITEM NO.	DESCRIPTION:	1 /	LOCATING OFFICER / AGENCY	SERIAL NO.
JP 2	Chambered Kour	^4	Tree ACSO	
	J Pretrak DESCRIPTION:	0	LOCATING OFFICER / AGENCY	SERIAL NO.
JP3 CODE	OWNER'S JAMES TOM	Pisto - 17 rour	ds Treio ASO	
ITEM NO.	J PIETIZAF DESCRIPTION:		LOCATING OFFICER / AGENCY	SERIAL NO.
JP4	DESCRIPTION: 2 Magazines - 17 M	ounds and then no	unds Tre10 ACSO	
ITEM NO.	J Pietrza E DESCRIPTION			
*CODE	OWNER'S NAME:	1 0000000	EOGRING OFFICER AGENCY	SERIAL NO.
		LOCATION SEIZED:		CONTRACTOR STREET, STR
ITEM NO.	DESCRIPTION:	/ AD	LOCATING OFFICER / AGENCY	SERIAL NO.
*CODE	OWNER'S NAME:	LOCATION SEIZED:	/ /	317
ITEM NO.	DESCRIPTION:		LOCATING OFFICER / AGENCY	SERIAL NO.
*CODE	OWNER'S NAME:	LOCATION SEIZED:		
ITEM NO.	DESCRIPTION:		LOCATING OFFICER / AGENCY:	SERIAL NO.
*CODE	OWNER'S NAME:	LOCATION SEIZED:	- K	
ITEM NO.	DESCRIPTION:	/ COU	LOCATING OFFICER / AGENCY	SERIAL NO.
*CODE	OWNER'S NAME:	LOCATION SEIZED:		
ITEM NO.	DESCRIPTION:		LOCATING OFFICER / AGENCY:	SERIAL NO.
*CODE	OWNER'S NAME:	LOCATION SEIZED:	A-7-1	
HOW PROPER	TY OBTAINED/DETAILS OF INCIDENT			\
SOOKING OF	embaugh ADA:		APPROVED BY:	ADA:
	,			Revised 1/12 MD2611

0252

	ADA CO	UNTY		CITF Case Number	er: '33	Page
CR	ITICAL INCIDE	NT TASK	FORCE	7/27/2	7 TIME: 9	
	PROPERTY			E	Property Codes* E = Evidence S = Safekeeping	
Lead	Agency ACSO BPD	⊠ GCPD □ M	IPD ISP		F = Found D = Other (Specify)	
SECONDARY	DOISE POLICE	UNDERLYING	OFFENSE:		☐ Misdeme	eanor
RP I	Glock 17		LOCATING OFFICER / AGE	NCY: S	BURH8	64
E	R Pollard					
RP2	Chambered Round	/ /	Wear MI	ep s	SERIAL NO.	
CODE	OWNER'S NAME: R Palland			•		
RP3	Magazine from Pisto	- 17 Rounds	LOCATING OFFICER / AGE	S S	SERIAL NO.	
CODE	OWNER'S HAME:	1	V 0 () W / / 1			
RPU	2 Magazines - 15 rounds	and 17 minds	Wen MO	O S	SERIAL NO.	
CODE	OWNER'S NAME:	7/10/10/03	Way IIII			
ITEM NO.	DESCRIPTION:	/	LOCATING OFFICER / AGEN	NCY: S	SERIAL NO.	
*CODE	OWNER'S NAME:	LOCATION SEIZED:	1			
ITEM NO.	DESCRIPTION:	ΔΠΔ	LOCATING OFFICER / AGEN	NCY: S	SERIAL NO.	put
*CODE	OWNER'S NAME:	LOCATION SEIZED:		BP		
ITEM NO.	DESCRIPTION:		LOCATING OFFICER / AGEN	NCY: S	ERIAL NO.	
*CODE	OWNER'S NAME:	LOCATION SEIZED:				
ITEM NO.	DESCRIPTION:		LOCATING OFFICER / AGEN	ICY: S	ERIAL NO.	
*CODE	OWNER'S NAME:	LOCATION SEIZED:	- X			
ITEM NO.	DESCRIPTION	COUNT	LOCATING OFFICER / AGEN	ICY: S	ERIAL NO.	
*CODE	OWNER'S NAME:	LOCATION SEIZED:				
ITEM NO.	DESCRIPTION:	The second second	LOCATING OFFICER / AGEN	ICY: S	ERIAL NO.	
*CODE	OWNER'S NAME:	LOCATION SEIZED		1		
HOW PROPE	RTY OBTAINED/DETAILS OF INCIDENT		\ \	\		
	1 2					

BOOKING OFFICER: ADA: APPROVED BY: Revised 1/12 MD2611

CRITICAL INCIDENT TASK FORCE

	PROPERTY	INVOICE		Property Codes* E = Evidence S = Safekeeping F = Found
Lead	Agency ACSO BPD		MPD ISP	O = Other (Specify)
SECONDARY	DOISE Police	UNDERLYING	OFFENSE:	☐ Misdemeanor ☐ Felony
ITEM NO.	DESCRIPTION:		LOCATING OFFICER / AGENCY:	FMGR
PRI.	FN15 Rifle	/ 1	LOCATING OFFICER / AGENCY:	ØØØ519
FRI.	ESCRIPTION:			
17EM NO.	Magazine from Pifk OWNER DAME:	· 23 rounds	Treso ACSO	SERIAL NO.
CODE	K Rush			
FR3	DESCRIPTION		Tier Acco	SERIAL NO
CODE	Chambered Pound	1 1	Trao ACO	
	F Ruch			
ITEM NO.	DESCRIPTION	7 0		SERIAL NO.
*CODE	OWNER'S NAME:	LOCATION SEIZED:		
ITEM NO.	DESCRIPTION:	4	LOCATING OFFICER / AGENCY:	SERIAL NO.
SALE PROPERTY.			LOOK THO OF TOLKY AGENCY.	SERIAL NO.
*CODE	OWNER'S NAME:	LOCATION SEIZED:	A CONTRACTOR OF THE PARTY OF TH	representation of the second
ITEM NO.	DESCRIPTION:	ADA	LOCATING OFFICER / AGENCY:	SERIAL NO.
*CODE	OWNER'S NAME:	LOCATION SEIZED:	1 12	
ITEM NO.	DESCRIPTION:		LOCATING OFFICER / AGENCY:	SERIAL NO.
*CODE	OWNER'S NAME:	LOCATION SEIZED:		
ITEM NO.	DESCRIPTION:		LOCATING OFFICER / AGENCY:	SERIAL NO
*CODE	OWNER'S NAME:	LOCATION SEIZED:	T /	
ITEM NO.	DESCRIPTION:	PAHAR	LOCATING OFFICER / AGENCY:	SERIAL NO.
ecops.		UNIVIN		SERVICE ITO,
*CODE	OWNER'S NAME:	LOCATION SEIZED:		
ITEM NO.	DESCRIPTION:		LOCATING OFFICER / AGENCY:	SERIAL NO
CODE	OWNER'S NAME:	LOCATION SEIZED:		
HOW PROPER	RTY OBTAINED/DETAILS OF INCIDENT			
				J .
SOOKING OF	reficer: ADA:		APPROVED BY:	ADA:
				Revised 1/12 MD2611

Meridian Police Department General Report

RD: **700** DR# **2023-4787**

Incident				
07/26/2023 22:24 to 07/26/2023 22:49 07/26/20	023 22:24 N 19TH ST ID 83702	n of Occurrence Γ / W WASHINGTON ST B	Location OISE, 13 - HIGHWAY/ROAD/AL	LEY
ParcelNo	:			
Charges Chg# Offense/Charge		Law Section	Severity	
1 CITF ASSIST AGENCY		INFO	INFORMATION	
Probable Cause		5		
On 7/26/2023 at approximately 2224 hours,	Boise Police Office	ers were dispatched to	N. 20th St. in Boise refere	nce a
crisis call for service. Macey J. Juker called				
get inside to kill him, he could feel them hi				
himself with an AK-47 rifle, exited the resid				
public. Boise Police Officers encountered l				
he initially complied with commands then p	proceeded to disreg	ard Officers' command	s. Macey proceeded to active	ely
shoot his AK-47 in the direction of Officers				
him multiple times. The following reports a		idian Police Departmen	t's investigative involvement	for the
related Critical Incident Task Force investi	gation.			
People Involved				
Person w/ FIDDLER, CHASE	Race: U	Sex: DOB:	Age:	
Knowledge	. 1.0.00.		, .g e.	
Address: BOISE ID 83704	'" lbs	Hair Color:	Eye Color:	
Address.BOISE, ID 83704-				
Occupation: POLICE OFFICER	Res Phone: () -	SSN:	Relationship:	
Bus or School: BOISE POLICE DEPARTMENT , ID	Cell Phone: () - Bus Phone: (208) 570-	OLN/St: / ID	Injury Type: How Ident.:	
, ID	Dus 1 Hone. (200) 370-	0000	now ident	
Person w/ HOWARTH, JONATHON	Race: U	Sex: DOB:	Age:	
Knowledge	'" lbe			
Address: POISE ID 82704	'" lbs	Hair Color:	Eye Color:	
Occupation:POLICE OFFICER	Res Phone: () -	SSN:	Relationship:	
Bus or School:BOISE POLICE DEPARTMENT	Cell Phone: () -	OLN/St: / ID	Injury Type:	
, ID	Bus Phone: (208) 570-	6000	How Ident.:	
Downer W/ HIVED MACEV JADEN	Race: U	Sex: M DOB:	Age: 28	
<u>Person w/</u> JUKER, MACEY JADEN Knowledge	Nace. U	Oex. IVI DOD.	Age. 20	
	6' 0" 200 lb	s Hair Color: BLOND	Eye Color: BLUE	
Address				
Occupation	Res Phone: () -	SSN:	Relationship:	
Bus or School:	Cell Phone: () -	OLN/St:	Injury Type:	
, ID	Bus Phone: () -		How Ident.:	
Person w/ PIETRZAK, JASON	Race: U	Sex: DOB:	Age:	
Knowledge		-	·	
Address: POINT ID 2007	'" lbs	Hair Color:	Eye Color:	
BOISE, ID 83/04-	Dec Dhana. ()	CONI	Deletienskin	
Occupation:POLICE OFFICER Bus or School:BOISE POLICE DEPARTMENT	Res Phone: () - Cell Phone: () -	SSN: OLN/St: / ID	Relationship: Injury Type:	
, ID	Bus Phone: (208) 570-		How Ident.:	
Person w/ POLLARD, RYAN	Race: W	Sex: DOB:	Age:	
Knowledge	'" lbs	Hair Color:	Eye Color:	
Address: BOISE, ID 83704-	IDS	Hall Color.	Eye Color.	
Occupation:POLICE OFFICER	Res Phone: () -	SSN:	Relationship:	
Advaira	· ·			
Admin Officer(s) Reporting Ada No. Phone R	pt. Audio Recor	ding	Related DR#s	
Cpl. Isaiah Wear 3115 Counter	· —	_	Nelated DIMPS	
Approved Supervisor Ada No Approved	Date	ه		
	023 12:36	=		
Assigned To Ada No			oute To: File	
		'		

Meridian Police Department General Report

		RD: 700 DR# 2023-4787
Bus or School:BOISE POLICE DEPARTMENT	Cell Phone: () - OLN/St: /	Injury Type:
, ID	Bus Phone: (208) 570-6000	How Ident.:
Person w/ ROGERS, DOMINIC	Race: Sex: DOB:	Age:
<u>Knowledge</u>	_	
Address: BOISE, ID 83704-	'" lbs Hair Color:	Eye Color:
Occupation:POLICE OFFICER	Res Phone: () - SSN:	Relationship:
Bus or School:BOISE POLICE DEPARTMENT	Cell Phone: () - OLN/St: /	Injury Type:
, ID	Bus Phone: (208) 570-6000	How Ident.:
Person w/ RUSH, KIRK	Race: Sex: DOB:	Age:
<u>Knowledge</u>		
Address: BOISE, ID 83704-	'" Ibs Hair Color:	Eye Color:
Occupation:POLICE OFFICER	Res Phone: () - SSN:	Relationship:
Bus or School: BOISE POLICE DEPARTMENT	Cell Phone: () - OLN/St: / ID	Injury Type:
, ID	Bus Phone: (208) 570-6000	How Ident.:
Person w/ SOUSA, CRAIG Knowledge	Race: U Sex: DOB:	Age:
333 N MARK STALL PL	'" lbs Hair Color:	Eye Color:
Address: BOISE, ID 83704-	ibs Hall Color.	Eye Color.
Occupation:POLICE OFFICER	Res Phone: () - SSN:	Relationship:
Bus or School: BOISE POLICE DEPARTMENT	Cell Phone: () - OLN/St: / ID	Injury Type:
, ID	Bus Phone: (208) 570-6000	How Ident.:

Admin	
Officer(s) Reporting	Ada No.
Cpl. Isaiah Wear	3115
Approved Supervisor	Ada No

				RD): 700	DR# 2023-4787
1. Incident Topic			2. Subject/Victim's Name	2		
CITF ASSIST AGENCY						
3. Address				4. Phone		
N 19TH ST / W WASHING	GTON ST , BOISE					
5. Date Occurred	6. Time Occured	7. Route	<u>: To</u>		8. Divisi	<u>ion</u>
07/26/2023	22:24		File			CID

<u>Critical Incident Task Force (CITF) Activation</u>

On 7/26/2023 at approximately 2343 hours, Sgt. Figal contacted me by phone informing me there had been a CITF activation in Boise. Sgt. Figal advised multiple Boise Police Officers had been involved in an Officer Involved Shooting (OIS) and Garden City Police Department was the lead for this CITF. Sgt. Figal requested I respond to position of First Contact.

Upon arrival at ______, I met with Detective Caygle who was also assigned to First Contact. During this time, we proceed to meet with Ada County Detective M. Buie who was assigned as the lead for First Contact. Additional Detective assigned to First Contact included: Ada County Detective R. Trejo, Boise Police Detective Miraglia and Boise Police Detective Canfield.

During this time, I was advised the following Boise Police Officers were listed as being involved in the shooting and they were currently assigned to the following individual

- Boise Police Officer R. Pollard,
- Boise Police Officer D. Rogers,
- Boise Police Officer C. Fiddler.
- Boise Police Officer J. Pietrzak.
- Boise Police Sergeant K. Rush,
- Boise Police Officer C. Sousa,

Additionally, I was told Boise Police Officer J. Howrath was an involved witness.

Furthermore, during this debrief, I was informed the First Contact Team had already completed their contact with Officer Pietrzak prior to my arrival.

At this point, Detective Caygle, Detective Miraglia and I proceed to contact Officer Pollard

. Upon introductions with Officer Pollard, I inquired as to whether or not he carried a backup firearm, to which he responded in the negative. The only other question I asked was whether or not he carries his duty magazines at full capacity, to which he replied in the affirmative. Detective Caygle completed photographs of Officer Pollard's person, uniform and duty gear. Once the photographs were complete we collected Officer Pollard's duty issued Glock 17 9MM pistol and magazines and transported the firearm and magazines to a designated to complete a round count and process the aforementioned equipment for preliminary evidentiary submittal.

Admin		
Officer(s) Reporting	Ada No.	
Cpl. Isaiah Wear	3115	
Approved Supervisor	Ada No	Approved Date
Sgt. Chris Figal	3128	08/02/2023 12:36

				RD): 700	DR# 2023-4787
1. Incident Topic			2. Subject/Victim's Name	2		
CITF ASSIST AGENCY						
3. Address				4. Phone		
N 19TH ST / W WASHING	STON ST , BOISE					
5. Date Occurred	6. Time Occured	7. Route	<u>: To</u>		8. Divis	<u>ion</u>
07/26/2023	22:24		File			CID

The following information includes the round counts for Officer Pollard's duty issued firearm:

- Glock model 17 (9MM) serial #BWRH864
- one (1) magazine, loaded with seventeen (17) rounds of ammunition, removed from the mag-well of the Glock
- one (1) round of ammunition removed from the chamber
- one (1) magazine containing fifteen (15) rounds of ammunition
- one (1) magazine containing seventeen (17) rounds of ammunition

While processing Officer Pollard's firearm and ammunition, it was requested Detective Caygle, Detective Miraglia and I remain in the designated to maintain custody of the collected items and conduct the remaining involved Officers' round counts and processing of the firearms. Detective Buie, Detective Trejo and Detective Canfield continued to meet with the remaining involved officers to collect their firearms and magazines, and bring the items to us to conduct the documentation and round counts. The following are the documented results:

Officer Pietrzak's firearm/ round count:

- Glock model 17 (9MM) serial #BTNE829
- one (1) magazine, loaded with seventeen (17) rounds of ammunition, removed from the mag-well of the Glock
- one (1) round of ammunition removed from the chamber
- one (1) magazine containing seventeen (17) rounds of ammunition
- one (1) magazine containing twelve (12) rounds of ammunition

Sgt. Rush's firearm/ round count:

- FN15 (AR-15 platform rifle) serial #FNCR000519
- Detective Buie informed me Sgt. Rush advised he may have dropped a couple rounds from the magazine on scene.
- one (1) thirty (30) round capacity magazine containing twenty-three (23) rounds of ammunition
- one (1) round of ammunition removed from the chamber

Officer Rogers firearm/ round count:

- Glock model 17 (9MM) serial #BWRH880
- one (1) magazine, loaded with eleven (11) rounds of ammunition, removed from the mag-well of the Glock

Admin			
Officer(s) Reporting	Ada No.		
Cpl. Isaiah Wear	3115		
Approved Supervisor	Ada No	Approved Date	
Sgt. Chris Figal	3128	08/02/2023 12:36	

				RD	: 700	DR# 2023-4787
1. Incident Topic			2. Subject/Victim's Name	<u> </u>		
CITF ASSIST AGENCY						
3. Address				4. Phone		
N 19TH ST / W WASHING	TON ST , BOISE					
5. Date Occurred	5. Time Occured	7. Route	<u>To</u>		8. Divisi	<u>ion</u>
07/26/2023	22:24		File			CID

- one (1) round of ammunition removed from the chamber
- one (1) magazine containing seventeen (17) rounds of ammunition
- one (1) magazine containing 17 rounds of ammunition

Officer Sousa's firearm/ round count:

- FN15 (AR-15 platform rifle) serial #FNA020104
- First Contact Detectives informed me Officer Sousa advised the magazine initially had twentyeight (28) rounds in the magazine prior to being deployed
- one (1) thirty round (30) magazine, loaded with twenty-four (24) rounds
- one (1) round of ammunition in the chamber

Officer Fiddler's firearm/ round count:

- Glock model 17 (9MM) serial #BTNE835
- First Contact Detectives informed me Officer Fidler conducted a "tac-reload"
- one (1) magazine, loaded with seventeen (17) rounds of ammunition, removed from the mag-well of the Glock
- one (1) round of ammunition removed from the chamber
- one (1) magazine containing four (4) rounds of ammunition
- one (1) magazine containing seventeen (17) rounds of ammunition

Throughout this process, Detective Caygle completed the photographs of the aforementioned firearms and round counts. Detective Miraglia assisted with placing each Officer's firearm and magazines/ ammunition into designated labeled packaging.

Once all the above-mentioned firearms, magazines and ammunition were collected, the First Contact Detectives collectively transported the items to Detective Buie's department vehicle to be transported to the Garden City Police Department. After arriving at the Garden City Police Department, Detective Caygle, Detective Buie, Detective Trejo, Detective Canfield and I completed the sealing and documentation for evidentiary submittal of the aforementioned firearms, magazines and ammunition into the Garden City Police Department's evidence room.

				RL	: 700	DR# 2023-4787				
1. Incident Topic		2	. Subject/Victim's	Name						
CITF ASSIST AGENCY										
3. Address			4. Phone							
N 19TH ST / W WASHIN	GTON ST , BOISE									
5. Date Occurred	6. Time Occured	7. Route 1	<u>Го</u>		8. Divisi	<u>on</u>				
07/26/2023	22:24		File			CID				
"I certify (or declare) unde	'I certify (or declare) under penalty of perjury pursuant to the law of the State of Idaho that the foregoing be true and correct"									
(Date of Affirmation)			(Officer's Signature)							
8/02/2023				(,)	ar	15				

08/02/2023 12:36

3128

				KD	. 700	DR# 2023-4787	
1. Incident Topic			2. Subject/Victim's Name	2			
CITF ASSIST AGENCY							
3. Address				4. Phone			
N 19TH ST / W WASHING	STON ST , BOISE						
5. Date Occurred	6. Time Occured	7. Route	<u>To</u>		8. Division	<u>on</u>	
07/26/2023	22:24		File			CID	

<u>Evidend</u>	e Book	ed								
temNo	Qty	UOM	WC	Туре	Make	Model	Color	Description	SerialNoOrVI N	Value
17	5			SEIZED	TUIAMMO	7.62X39	OTHER	CASINGS (5) FROM DRIVEWAY SUSPECTS RES (ITEMS 1-5)		\$0.0
12	1			SEIZED	N/A	NA	OTHER	BULLET FRAGMENT IN FRONT OF GARAGE (ITEM 11)		\$0.0
13	4			SEIZED	NA	NA	OTHER	BULLET FRAGMENTS (4) FROM DIRT NEAR TRASHCAN (ITEM 12)		\$0.0
14	1			SEIZED	UNKNOWN	NA	OTHER	BULLET FRAGMENT (1) FROM ON TOP OF TARP (ITEM 13)		\$0.0
18	9			SEIZED	UNKNOWN	NA	OTHER	CASINGS (9) FROM BALCONY SUSPECTS RESIDENCE (ITEM 16-24)		\$0.0
1	1			SEIZED	GLOCK, INC. AU	22	BLACK	PISTOL, GLOCK 22 GEN 4 40 CAL	TLV258	\$400.0
19	13		SEIZED SMITH AND 40 OTHER .40 SMITH & WESSON AMMO (13)			\$0.0				
16	1	î —		SEIZED	TAPCO	UNKN	BLACK	MAGAZINE, TAPCO		\$0.0
20	15			SEIZED	TUIAMMO	7.62X39		AMMUNITION, TUIAMMO 7.62X39 (15)		\$0.0
3	1			SEIZED	COLT/ COLTSMAN US	357		REVOLVER, COLT 357 MAG CTG	13820	\$300.0
21	5			SEIZED	UNKN	NA	OTHER	AMMUNITION .38 SPECIAL (5) INC TWO SNAKE ROUNDS		\$0.0
15	1			SEIZED	APPLE	IPHONE	BLACK	PHONE, APPLE IPHONE		\$0.0
4	10	DU	PIL	SEIZED	OTHER DRUGS					\$0.0
2	1			SEIZED	CIMARRON ARMS US	PJR35	OTHER	REVOLVER, CIMARRON, PJR 35, 22 LR 10 SHOT	U64744	\$300.0
8	4	DU			MARIJUANA			MJ EXTRACT SYRINGE MAMA LOU, 792MG (ITEM 34A)		\$0.0
9	5.000	DU			MARIJUANA			MJ DR. JOLLY EDIBLE 100 SERVING PER CONTAINER .01 EA SERVING (ITEM 34B)		\$0.0
10	5	DU	TPW	SEIZED	MARIJUANA			MARIJUANA EXTRACT, DR JOLLY 72.79 THC 100 SERVINGS (ITEM 34C)		\$0.0
5	7.900	GM			UNKNOWN			7.9 GM TPW UNKNOWN BROWN/BLACK SUSBSTANCE, NEG NIK FOR MJ, FENTANYL, OR HEROIN (ITEM 35)		\$0.0
11	1	GM	NET	SEIZED	MARIJUANA			MARIJUANA DABS, 1.0 GM NET WITH (3) EMPTY PACKAGES (ITEM 36)		\$0.0

Officer(s) Reporting Ada No.
Christy Boyes 3255
Approved Supervisor Ada No.
Sgt. Matthew Parsons 3047

Approved Date **08/09/2023 09:14**

								RD: 70 0	DR#	2023-4787	
	ent Topic					2. Subject	/Victim's Name				
	SIST AGE	ENCY									
3. Addre					_		<u>4. Ph</u>	<u>ione</u>			
	ST / W W	ASHIN						la =:			
	Occurred		6. Tim	e Occure		oute To		8. Di	<u>vision</u>	0.0	
07/26/2023 22:24						File			CID		
22	3			SEIZED	r	r	EMPTY SV	'RINGE W/			\$0.00
22	3			SEIZED			I I	NA RESIDUE AND	, I		φυ.υυ
								RAPING TOOLS			
							(ITEM 37)				
6	0.4	GM	TPW	SEIZED	UNKNOWN	İ	FILTER PA	APER WITH			\$0.00
								N SUBSTANCE			
								NEG MDT TEST			
	2-2-2			0=:===		ļ	FOR ANYT				40.00
7	352.0	GM	IPW	SEIZED	UNKNOWN		H -	UNKNOWN	~-		\$0.00
								NAXY SUBSTAN NEG NIK E TEST			
								S AMPHET/ ECTA			
	22.00				ì		1 1			\$1	,000.00

Narrative

On 07/27 at 0807 hours I received a phone call from Detective Washburn requesting that Evidence Technician Moeller and I respond to the area of N 20th St. in Boise to assist with a crime scene associated with a CITF investigation. We gathered our supplies and responded to the scene arriving approximately at 0845 hours. Once in scene we were briefed by Detective Washburn and Detective Fuller and told that we were waiting on a Search Warrant for the residence of the deceased suspect.

I photographed what I could of the exterior of the residence and two neighboring residences that appeared to have been struck by the suspect shooting from his upper balcony. We photographed and collected items 1-5 which were Tuiammo casings 7.62x39 that were in the driveway area of the suspects residence directly below the balcony the suspect was standing on. The photos that depict evidence numbers 6, 6A, 6B, 7, 7B were rounds that appeared to have gone through the residential trash can that was adjacent to the neighboring driveway. These items were not collected photos were taken for documentation purposes only. The photos depicting item numbers 8,9, and 10 are impact marks in the concrete next to the trash cans that continued or ricocheted upward toward the side of the residence at Item number 11 that was collected is a fragment of what appeared to be part of a bullet that came to rest on the concrete in front of the roll up garage door at this same residence. Item 12 is several small fragments of bullets that were located by detective Fuller using a hand held metal detector device in the dirt near the concrete impacts. Item number 13 is a bullet fragment that came to rest on a tarp near the electrical boxes on the side of the same residence. Items photographed as 14 and 15 were the damage caused by the ricocheted rounds on the side of the residence at

We obtained the Search Warrant and began to photograph the residence and the upper apartment over the garage at approximately 1400 hours. Only digital photographs were taken of the interior of the primary residence at the control of the photographs were taken of the interior of the primary residence at the control of the photographs were taken of the interior of the photographs were taken of the interior of the garage. Evidence Items were marked, photographed and collected from the interior of the apartment and are listed in this report. The evidence marker references are listed below:

Admin	
Officer(s) Reporting	Ada No.
Christy Boyes	3255
Approved Supervisor	Ada No
Sgt. Matthew Parsons	3047

				RD	: 700	DR# 2023-4787
1. Incident Topic		2. Sı	ubject/Victim's Name	<u>1</u>		
CITF ASSIST AGENCY						
3. Address				4. Phone		
N 19TH ST / W WASHIN	GTON ST , BOISE					
5. Date Occurred	6. Time Occured	7. Route To			8. Divisi	<u>on</u>
07/26/2023	22:24		File			CID

16-24 Empt	y fired Tuiammo casings 7.62x39 from the balcony area of the apartment
25	Glock 22 Gen 4 Pistol Serial # TLV258
26	(13) Smith and Wesson .40cal ammunition from the Glock Pistol
27	(1) Large capacity magazine Tapco brand
28	(15) Tuiammo ammunition from the Tapco magazine 7.62x39 caliber
29	Colt Revolver .357 mag Serial # 13820
30	(5) ammunition .38 special
31	Apple Iphone from the bathroom counter
32	
33	Revolver Piston Cimarron P jr. 22LR Serial # U64744
34a,b,c	Marijuana Extract syringes, Mama Lou and Dr. Jolly
35	7.9 grams unknown black tar substance from bathroom drawer
36	1 gm net Reggies dabs Marijuana extract and 3 empty packages
37	(3) paraphernalia (empty syringe tube, and two metal tools)
38	Filter paper with unknown substance from bathroom drawer
39	Clear jar/container with suspected waxy marijuana substance

All the above items were collected, packaged and brought back to MPD and booked as evidence. I attempted to presumptive test the suspected drugs that were collected and the results were inconclusive. I requested that they all be sent to the ISP lab for confirmatory testing. I submitted all of the firearm information for ATF Etraces on the firearms that were collected and the return results will be uploaded to this report.

"I certify (or declare) under penalty of perjury pursuant to the law of the State of Idaho that the foregoing be true and correct"

(Date of Affirmation)

(Officer's Signature)

Admin
Officer(s) Reporting Ada No.
Christy Boyes 3255
Approved Supervisor Ada No
Sgt. Matthew Parsons 3047

				F	RD: 70	0 DR#	2023-4787	
1. Incident Topic		2.	Subject/Victim's Nam	<u>e</u>				
CITF ASSIST AGENCY								
3. Address				4. Phone				
N 19TH ST / W WASHING	GTON ST , BOISE							
5. Date Occurred	6. Time Occured	7. Route T	<u>o</u>		8. Di	<u>vision</u>		
07/26/2023	22:24		File				CID	

Narrative Initial Response:Crime Scene

On 7/27/23 I was requested to assist on a CITF that occurred in Boise the prior night. Sgt Figal briefed me prior to responding to the scene and informed me the initial information being relayed was that a male subject, later identified as Macey Juker, called dispatch advising people were trying to get in his house. Dispatch heard several rounds being fired while speaking with Juker on the phone. Juker then left his residence and shot at several houses as he walked down the street. Officers contacted Juker at the intersection of 19th and Washington where Juker pointed his rifle at officers and fired several rounds as officers returned fire.

Crime Scene:

Detective Fuller and I responded to the crime scene and made contact with Sqt. Dozier with Garden City PD. Dozier walked us through the scene at the intersection where the shooting occurred. Ada County crime scene techs were actively processing that scene. Dozier requested Fuller and I respond to the suspects residence where several round had been fired from inside his residence on a balcony. A search warrant was being requested to search the residence, which was a detached garage with an apartment other the garage. The garage and apartment were on the same lot as the suspects parents house. Officers had already done a security sweep of the suspect residence and we were now waiting on a warrant to access the apartment and process the scene. Upon arrival at the suspect residence I saw several shell casings on the ground directly under the balcony on the suspect residence. The balcony is located on the backside facing the alley overlooking the alley. We also located several round impacts across the alley at . It appeared Macey shot several rounds near the back garage area of . I saw some damage to the siding at the garage area. It appeared Macey shot several rounds into the concrete pad for the garage of and the concrete splashed up and damaged the siding. A garbage can was also shot in the same area. I also located several bullet impacts in the gravel next to the garbage can next to the garage. Crime Scene Techs Christy Boyes and Megan Moeller responded and help process the scene. We collected the shell casings that were located on the ground.

After receiving a search warrant for the residence we made entry to the house and apartment above the garage where Macey had been staying. We located several handguns and suspected narcotics in the apartment. Evidence techs took custody of the handguns as well as an AK 47 magazine with ammo in it. We also located what appeared to be a black tar substance in a drawer in the bathroom. The apartment was littered with empty beer cans and bottles of alcohol. After processing the scene and booking evidence we left the apartment and turned it back over to owners. See Evidence Tech Christy Boyes and Megan Moellers supplements for further details regarding the evidence collected.

"I certify (or declare) under penalty of perjury pursuant to the law of the State of Idaho that the foregoing be true and correct"

(Date of Affirmation) (Officer's Signature)

Admin
Officer(s) Reporting
Det. Seth Washburn
Approved Supervisor
Sgt. Chris Figal
Ada No.
3099
Ada No.
3128

Approved Date **08/10/2023 14:58**

				KD:	700	DR# 2023-4787
1. Incident Topic		2.	Subject/Victim's Name	<u> </u>		
CITF ASSIST AGENCY						
3. Address				4. Phone		
N 19TH ST / W WASHING	TON ST , BOISE					
5. Date Occurred	6. Time Occured	7. Route To	<u>o</u>		8. Divisio	<u>on</u>
07/26/2023	22:24		File			CID

08/09/2023

Sel Washlor

Admin
Officer(s) Reporting Ada No.
Det. Seth Washburn 3099
Approved Supervisor Ada No

Approved Supervisor Ada No Sgt. Chris Figal 3128

			RD:	700 DR# 2023-4787
1. Incident Topic		2. Subject/Victim's Name)	
CITF ASSIST AGENCY				
3. Address			4. Phone	
N 19TH ST / W WASHING	GTON ST , BOISE			
5. Date Occurred	6. Time Occured	7. Route To	8.	<u>Division</u>
07/26/2023	22:24	File		CID

Narrative	

Critical Incident Task Force (CITF) Activation

On July 26, 2023 at approximately 2345 hrs, Meridian Police CID Det. Sgt. Figal contacted me by telephone informing me there had been a CITF activation involving the Boise Police Department. Sgt. Figal told me multiple officers had been involved in an officer involved shooting and Garden City Police Department was the lead for this CITF. Sgt. Figal requested I respond to to the assigned position of first contact and assist Meridian Police Det. Cpl. Wear.

When I arrived at I met with Boise Police Det. Miraglia, Boise Police Det. Canfeild, ASCO Det. Buie, ASCO Det. Trejo and later Cpl. Wear. I photographed Ofc. Pietrzak's person who

Myself, Det. Miraglia, and Cpl. Wear then processed the following officers firearms and ammunition: Ofc. R. Pollard, Ofc. D. Rogers, Ofc. C. Fiddler, Ofc. J. Pietrzak, Sgt. K. Rush, and Ofc. C. Sousa. I specifically photographed all involved officers firearms, magazines, and remaining live rounds. Cpl. Wear documented round counts and serial numbers, and Det. Miraglia packaged the items. The items were provided to us by detectives Buie, Canfield, and Trejo. See attached photographs.

I then assisted the other detectives in placing the items in Det. Buie's vehicle which he transported to the Garden City Police Department. Once we arrived at the Garden City Police Department, I helped label and seal the items and turned them over to Garden City.

End of report.

(Date of Affirmation) (Officer's Signature)

[&]quot;I certify (or declare) under penalty of perjury pursuant to the law of the State of Idaho that the foregoing be true and correct"

				RD. 700	DR# 2023-4787	
1. Incident Topic		2. Subject	/Victim's Name			
CITF ASSIST AGENCY						
3. Address			4. Phone			
N 19TH ST / W WASHING	STON ST , BOISE					
5. Date Occurred	6. Time Occured	7. Route To		8. Divis	<u>on</u>	
07/26/2022	22.24		Eilo		CID	

08/01/2023

Herral Caygle

Admin
Officer(s) Reporting Ada No.
Det. Kenneth Caygle 3523
Kohring

Kohring
Approved Supervisor
Cpl. Jonathan
Salisbury
Ada No
Approved Date
08/02/2023 11:21

			RD	: 700	DR# 2023-4787
1. Incident Topic		2. Subject/Victim's Name	2		
CITF ASSIST AGENCY					
3. Address			4. Phone		
N 19TH ST / W WASHING	GTON ST , BOISE				
5. Date Occurred	6. Time Occured	7. Route To	_	8. Divisi	<u>on</u>
07/26/2023	22:24	File			CID

Narrative	

On 7-27-2023, I was requested to assist with an officer involved shooting in Boise, ID. Det. Washburn and I responded to the residence of the suspect, identified as Macey Juker, located at 20th St. in Boise. Juker resided in a dwelling above the garage, which had two small balconies over looking the alley behind the residence.

Upon my arrival, I observed that the doors to the balconies were open and there were five empty shell casings laying on the driveway below the south balcony. Based on my knowledge, I identified the empty casings, as being 7.62x39 caliber, which is commonly fired from an AK-47. The five casings were marked with yellow numbered evidence placards.

I was advised that a warrant to enter the residence was currently being sought, and that upon issuance of the warrant it would be brought to the scene.

While searching the outside area of the residence in the alley area, we located what appeared to be multiple bullet strikes in the ground and on the concrete driveway of that there was two bullet holes in the garbage can on the driveway, as well as what appeared to be some damage to the side of the garage, caused by concrete debris from the strikes on the driveway.

Evidence Technicians Christy Boyes and Megan Moeller, labeled each of the strikes and photographed the area to include the empty casings on the driveway. using a metal detector, I was able to locate fragments of bullets in the dirt next to the driveway, which were also photographed and collected.

The evidence Technicians, finished collecting all of the evidence from the exterior of Juker's residence.

Upon receiving the search warrant, we entered the main residence, listed as moved through the residence, I did not observe any signs that indicated Juker spent much time in the residence. We then proceeded to the dwelling that sat on top of the garage. The entry to the structure was on the south side of the building and the door was part way open. Inside the door, there was another door that led to the garage area, which appeared to have been sealed with spray foam. The stairs leading up to the loft area were to the left of the entrance door, and there were miscellaneous items in the entry way. Of note I observed a book about sobriety inside the entry way.

We proceeded up the stairs, where I observed the living space to look like a studio apartment, with the only enclosed room being a bathroom. On the north end of the apartment was a kitchen, and the bathroom was on the south end of the living space. I observed a bed in the open area,

Admin			
Officer(s) Reporting	Ada No.		
Det. Jeff Fuller	3138		
Approved Supervisor	Ada No	Approved Date	
Sgt. Chris Figal	3128	08/02/2023 12:36	

			RD:	700	DR# 2023-4787	
1. Incident Topic		2. Subject/Victim's Name	2			
CITF ASSIST AGENCY						
3. Address			4. Phone			
N 19TH ST / W WASHING	GTON ST , BOISE					
5. Date Occurred	6. Time Occured	7. Route To		8. Divisio	<u>on</u>	
07/26/2023	22:24	File			CID	

and multiple pieces of weight lifting equipment on the floor. In addition I observed a lot of empty Coors beer cans in boxes, and strewn about. In the bathroom on the counter next to the sink I observed an open bottle of Rum and a cellular phone.

Evidence Tech Boyse photographed the residence and upon completion of photographs we began searching for evidentiary items. I observed on the south balcony, that there were nine additional empty bullet casings which appeared to match the casing located on the driveway directly below the balcony. I noticed a large hole in the ceiling above the balcony door, which appeared to be the shape of a golf club. It should be noted that there were golf clubs in the residence.

Detective Washburn located some firearms(see Det. Washburn's supplement), as well as a magazine for an AK-47 which had live rounds in it. The rounds appeared to match the empty casings I located on the balcony and the driveway.

Evidence Technicians located what appeared to be controlled substances in the bathroom inside a drawer. All items were photographed, collected, and packaged before being transported out to the evidence vehicle and secured.

Det. Washburn and I then left the scene and returned to the Meridian Police Department.

"I certify (or declare) under penalty of perjury pursuant to the law of	the State of Idaho that the foregoing be true and correct"
(Date of Affirmation)	(Officer's Signature)
08/02/2023	45 July

				-		RD:	700	DR# 2023-4787
1. Incident Topic			2. Subject/	/ictim's Nan	<u>ne</u>			
CITF ASSIST AGENCY					_			
3. Address N 19TH ST / W WASHING	STON ST. ROISE				4. Phone			
		7. Route	To			8	. Divisi	on
07/26/2023	22:24	71110410	<u></u>	File		Ī		CID
						•		
Narrative								
On 07/27/2023 at a	pproximately 0807	hours	Detecti	ve Wash	burn call	ed and	d rea	uested Evidence
Technician Boyes involved shooting.	and I respond to							st with an officer-
crime scene. Dete	net with Detective F ective Washburn inc roved prior to us er	dicated	d a searc	h warrar				
markers on the ad	he warrant I assiste jacent residence th pect's home. See E	nat had	suspec	ted bulle	t strikes	comin		•
the suspect's and the backyard and i	was granted I assis neighbor's house. nto the loft apartm menting and collec	As we ent ab	continuove the	ed into th garage. I	ne home, assisted	we we with i	orked placir	d our way throughing evidence
	530 hours, Boyes collected items int			to the Me	eridian Po	olice E	Depar	tment where
Nothing further.								
"I certify (or declare) under	penalty of perjury pursuan	nt to the la	w of the Sta	te of Idaho tl	nat the forego	oing be t	rue and	correct"

(Officer's Signature)

(Date of Affirmation)

08/08/2023

			RD:	700	DR# 2023-4787	
1. Incident Topic		2. Subject/Victim's Name	<u> </u>			
CITF ASSIST AGENCY						
3. Address			4. Phone			
N 19TH ST / W WASHING	STON ST , BOISE					
5. Date Occurred	6. Time Occured	7. Route To		8. Divisio	<u>on</u>	
07/26/2023	22:24	File			CID	

Narrative Boise Police Officer Jonathon Howarth

CITF Interview

July 31st, 2023

This interview was conducted at Guy Hallam's office 1516 W Hays Street, Boise Idaho. Attorney Guy Hallam was present along with Boise Police representative Detective Matthew Canfield.

The interview began at approximately 1128 hours on July 31st, 2023. The interview was recorded. Officer Jonathon Howarth acknowledged that he knew the interview was being recorded and that he was not required to make any statements.

EXPERIENCE AND SHIFT:

Jonathon said he is twenty-two years of age, that he is a P1 officer and that his badge number is 1061. His radio designator is 3111. His vehicle number was 162 at the time of the incident. He was assigned the

Jonathon stated he has had no prior law enforcement experience and that his date of employment was July 18th, 2022. He said he was in the military prior to becoming a law enforcement officer.

WEAPON AND UNIFORM:

Jonathon was carrying his department-issued Glock 17 with 9mm department-issued ammunition. The weapon has a Holosun 509T red dot optic approved by the department, a Kagwerks extended slide release, and Handleitgrip both approved by the police department. Jonathon said that although he approached the incident with his weapon drawn, he never fired it.

Regarding how Jonathon was marked as police officer, he said that although he sometimes wears a department issued cap, he was not wearing it that evening. He was wearing his earpiece and external vest carrier marked with a police badge and his last name. His uniform was LAPD blue. His shirt underneath the vest had Boise Police patches on either side. A duty belt with various equipment including his handgun. Uniform pants and his boots.

EVENTS PRIOR TO INCIDENT:

Jonathon said that on the evening of the incident, a call had been put out in a group chat for officers to come in early. He said that he had not come in early and that the incident occurred at the beginning of his shift. It was the first call he responded to. As for past crimes of this or similar in nature in this area,

Admin			
Officer(s) Reporting	Âda No.		
Det. Eric Stoffle	3071		
Approved Supervisor	Ada No	Approved Date	
Sgt. Chris Figal	3128	09/20/2023 07:54	

				RD	: 700	DR# 2023-4787
1. Incident Topic		2	2. Subject/Victim's Name	2		
CITF ASSIST AGENCY						
3. Address				4. Phone		
N 19TH ST / W WASHING	GTON ST , BOISE					
5. Date Occurred	6. Time Occured	7. Route	<u>To</u>	_	8. Divis	ion
07/26/2023	22:24		File			CID

Jonathon was unaware of any.

OFFICER STATEMENT ABOUT INCIDENT:

Referring to the call for service, Jonathon said that he was heading to his patrol area, which was in Northwest Boise. He heard Officer Lee (3455) request over the radio to take the priority two Valley 3 call of a subject at the door. He said he gave some air time since he was not assigned to that area, but because it was a busy night he assigned himself to assist. He said they were getting further information about the call from Dispatch that was not making sense. They were in communication with a dispatcher over a radio side channel to try and get more clarification on if this was less of a subject at the door call and more of a crisis call for service. He said one note in particular he remembered hearing was something like "The radiation is melting my brain." The dispatcher asked the male if he needed medics and the subject said to send a helicopter. He said they were starting to figure out that this was an unusual call.

He said he and Officer Lee got off the side channel and talked on their department-issued cell phones that they were going to contact the subject via landline at a distance. They met up in their vehicles just west of the Albertson's in the Verizon parking lot to make phone contact with the subject. Officer Lee contacted the subject on the phone. They were aware of the subject's information provided by dispatch. Jonathon believed his name was Macy, born in 1994.

Officer Lee spoke with the subject and Jonathon was listening to the conversation. Jonathon said the subject was "just having some complications speaking, disclosed to us that he's drunk and had ingested heroin." Officer Lee asked the subject what the police could do for him tonight. What was the nature of his call. The subject said that he was suicidal. Officer Lee began talking with him again. Jonathon said he could not hear much of the conversation while he was sitting in his own car, but he definitely heard what he felt were five shots, which led him to believe they were no longer dealing with someone who was suicidal, but homicidal "given the barrage of rounds." (Jonathon said he forgot that in the CAD notes the subject had communicated to dispatch that he had a firearm, like an assault rifle of some kind.)

Returning to the five shots, Jonathon said he and Officer Lee responded code 3 to an area he believed was near 21st Street and Ellis to stage a perimeter. He said that Officer Lee had confirmed there was no one in the home with the subject, but they didn't know if he was in his home firing the shots or in the immediate area.

Jonathon said they were trying to get a perimeter set up for the responding officers. He heard over the radio someone say they were out with the subject with an AK 47 at 19th and Resseguie. It came out that officers coming in should come in from the north side, not from the south side because they'd be in the line of fire.

Jonathon said he was with Officers Lee, Sosa, and Kingland, though he couldn't remember if there was anyone else. He said they began running eastbound down Resseguie toward the incident. He said at 19th and Resseguie, he saw officers with flashlights. As he was getting close to the corner, he heard "Hey!

Admin			
Officer(s) Reporting	Âda No.		
Det. Eric Stoffle	3071		
Approved Supervisor	Ada No	Approved Date	
Sgt. Chris Figal	3128	09/20/2023 07:54	

				RD	: 700	DR# 2023-4787
1. Incident Topic		2.	. Subject/Victim's Name	2		
CITF ASSIST AGENCY						
3. Address				4. Phone		
N 19TH ST / W WASHIN	GTON ST , BOISE					
5. Date Occurred	6. Time Occured	7. Route T	<u>o</u>	_	8. Divisi	<u>ion</u>
07/26/2023	22:24		File			CID

Stop! Stop! Stop!" He saw their flashlights moving in a southbound direction. As he was getting back to a tree that's on the corner of Resseguie and 19th, on the south side of Resseguie, he heard shots fired. He ducked down behind the tree.

Jonathon said he believed he had several rounds go by him. He said his ears started ringing. He said none of the officers he was running with in his immediate vicinity had fired weapons that he was aware of. He said he just heard "rounds kind of whizzing near [him]." His ears were ringing. He got back up and proceeded down 19th Street toward the other officers. He said he saw that on the west side of 19th, facing Washington Street, he saw that Sergeant Pietrzak was between a car and a house. He saw a subject proned out on the street with a black rifle. He saw officers on the west side with some cars, both pointed down toward Washington Street.

Jonathon said he believed he saw a flash from the subject's gun, and Sergeant Pietrzak fire a pistol. He said he also believed he saw Officer Fiddler fire a weapon as well. He said he moved in toward the subject in a stack as commands were being given. The commands were to "drop the weapon, drop the weapon" but there was no compliance from the subject. He said they took a position behind cover and developed a plan on how they were going to address the subject and take him into custody.

The plan was for Jonathon to take a shield and put it on top of a Charger to cover the windshield. Officer Kolos had brought his Charger in from the north, which is the vehicle Jonathon drove. Officer Fiddler was to his left, guiding him as he drove the Charger toward the subject. When they got to the subject, a 40mm round was fired with more commands. There was no compliance. A K9 was sent in to move the body from the weapon. Once that was done, an officer made sure the weapon was safe by standing over it. Jonathon said he began basic life-saving measures according to his training. Paramedics then arrived and declared the suspect deceased at the scene.

FOLLOW-UP QUESTIONS COMMANDS AND PERSONNEL:

Regarding verbal commands given, Jonathon said that while he couldn't remember the exact verbiage, when officers had the suspect at Resseguie and 19th Street, he heard commands to "stop" being issued, as well as to "drop the weapon," and to "move away from the weapon." Jonathon didn't hear the suspect say anything.

As far as what he observed the suspect doing in response to commands, Jonathon said that when he was at the corner of Washington and 19th Streets, he saw the suspect proned out on his back. He said the rifle was lying on the suspect's chest under his left arm. He said the rifle was pointed toward officers as they were responding and his hand was over it. He said the suspect did not respond to the commands. Jonathon stated that commands were also given to the suspect before the suspect fired his weapon.

Jonathon identified other officers he was aware of being on scene with him as: Officer Rogers, Officer Sosa, Officer Pollard, Officer Fiddler, Sergeant Rush, Sergeant Pietrzak, Officer Kingland, and Officer Lee, who was on the call initially with him.

Admin			
Officer(s) Reporting	Ada No.		
Det. Eric Stoffle	3071		
Approved Supervisor	Ada No	Approved Date	
Sgt. Chris Figal	3128	09/20/2023 07:54	

				RD	: 700	DR# 2023-4787
1. Incident Topic		2.	. Subject/Victim's Name	2		
CITF ASSIST AGENCY						
3. Address				4. Phone		
N 19TH ST / W WASHIN	GTON ST , BOISE					
5. Date Occurred	6. Time Occured	7. Route T	<u>o</u>	_	8. Divisi	<u>ion</u>
07/26/2023	22:24		File			CID

Jonathon said he did not know the suspect prior to the incident.

KNOWN CRIMES COMMITTED BY SUSPECT:

Jonathon said the crimes he was aware the suspect committed prior to the use of force consisted of unlawful discharge of a firearm in city limits, firing into an occupied dwelling, aggravated assault on officers, and resisting and obstructing.

Jonathon said he believed rounds had flown past him, though he said he'd never been in a fire fight before. He said he could hear the cracks and them whizzing by him. He said he felt his life was threatened.

Things that made Jonathon feel threatened from the beginning of the encounter were the suspect's mention of a firearm and being suicidal. After that initial conversation, the suspect firing "five rounds" led him to believe the suspect presented more of a homicidal threat than a suicidal threat. He cited the suspect firing in the direction of officers, firing his weapon where it was a threat to the public, firing into the streets, fleeing from officers, not complying with commands, and not dropping the weapon. He said he couldn't speak for other officers but he felt his life was threatened.

Regarding the number of rounds fired, Jonathon said he didn't know the total amount of shots the suspect fired. He was aware of the five shots that were fired when Officer Lee was speaking to the suspect on the phone. He believed the suspect to be in his home or in the vicinity. Jonathon was unsure of the path the suspect took prior to being contacted by law enforcement, but he estimated the suspect to have fired forty to fifty rounds.

CRIME SCENE:

Jonathon said he did nothing deliberately or accidentally to alter the crime scene. He said the suspect had been cleared from the weapon and another officer stood over the weapon and then later he relieved Officer Lee and took over standing over the weapon. He said he also stood over a nearby casing.

WEATHER AND LIGHTING:

Jonathon said the lighting was very dark partly due to few street lights in the area. He said it was difficult to see because he was coming from State Street, which was brighter and he was coming into very dark side streets. He said that due to moving in and out of the illumination from street lights it was hard for his vision to adjust. He said it was very easy for the suspect to be in areas where he couldn't see, especially when he was illuminated by street lights going into dark as he was trying to locate the suspect. He said he felt he was backlit to the point of it being dangerous for him. He said specifically that he remembered moving through a street light and was "broadly illuminated as the suspect started firing."

According to Jonathon, the weather that day was clear, summer, sunny, and it was hot.

SUSPECT ACTIONS:

Regarding how the suspect could have ended the incident from occurring, Jonathon said he could have stopped from the very beginning of the incident. "When he made the statement that he was suicidal or

Admin			
Officer(s) Reporting	Ada No.		
Det. Eric Stoffle	3071		
Approved Supervisor	Ada No	Approved Date	
Sgt. Chris Figal	3128	09/20/2023 07:54	

			RD:	700	DR# 2023-4787	
1. Incident Topic		2. Subject/Victim's Name	2			
CITF ASSIST AGENCY						
3. Address			4. Phone			
N 19TH ST / W WASHING	GTON ST , BOISE					
5. Date Occurred	6. Time Occured	7. Route To		8. Divisio	<u>on</u>	
07/26/2023	22:24	File			CID	

that he even had the firearm, he could have left it, um, not touched it there, could have complied. He could have not left his home, [not] continued to discharge the weapon. He could have, um, complied with officer's commands to stop, uh, when they contacted him, and he could, um, you know, dropped the weapon at any point as, as he was running."

CLARIFICATION:

I asked Jonathon about arriving on scene and feeling exposed. He said that the plan based on the initial information that the suspect was in his home firing his weapon was to establish a perimeter to contain him if he did try to leave. He said that's why they parked away from the home. As they were trying make sure of the location of the home for containment, other officers had contacted the suspect at 19th Street and Resseguie. He said that's what turned their attention from the address that was given to that area.

Jonathon said it was hard to see due to it being so dark but he didn't see the suspect until he was proned out at 19th Street and Washington Street.

CLARIFICATION QUESTIONS BY GUY HALLAM:

Jonathon said that as he was approaching the suspect's location, he heard officers giving the suspect commands to stop. He said the suspect did not comply with commands, and shortly after fired his weapon either at Jonathon or in his direction. He believed approximately three or four bullets came near him over his head.

Jonathon said that his understanding was that the suspect continued to fire after he was initially down. Jonathon perceived a flash of gunfire from his direction immediately followed by officers firing. Jonathon said he observed only one shot from the suspect before the second volley of shots from the officers. He said the shot from the suspect was toward officers.

Jonathon said he never observed the suspect comply with officers' commands.

VIDEO REVIEW:

At this time, Officer Jonathon Howarth and his counsel reviewed Jonathon's body worn camera video. Jonathon did not view the entire video. He watched the video up to the point he gave life saving measures.

Jonathon wanted to clarify that he had mentioned crossing through a streetlight prior to being fired on. He said he took a pause to get the locations of where the suspect and the officers were to avoid a crossfire. He said he could hear them but not quite see them. Once he saw the suspect failing to comply with commands and officers running toward him, he had briefly shown his flashlight downward to see his footing, but in doing so he over-illuminated his vision as he was going into deeper darkness.

Jonathon also wanted to clarify that he did hear commands as the suspect was starting to flee and after he was proned out at 19th and Washington. He said there were commands to drop the weapon.

CLARIFICATION:

I clarified with Jonathon if he had a rifle or just his handgun when he was approaching. He said he only

Admin			
Officer(s) Reporting	Ada No.		
Det. Eric Stoffle	3071		
Approved Supervisor	Ada No	Approved Date	
Sgt. Chris Figal	3128	09/20/2023 07:54	

			RD:	700	DR# 2023-4787
1. Incident Topic		2. Subject/Victim's Name			
CITF ASSIST AGENCY					
3. Address			4. Phone		
N 19TH ST / W WASHING	STON ST , BOISE				
5. Date Occurred	6. Time Occured	7. Route To		8. Divisi	<u>on</u>
07/26/2023	22:24	File			CID

had his handgun because per policy since he is probationary officer and restricted from carrying a rifle. The handgun was out of his holster.

CONCLUSION:

There were no further questions or comments and the interview concluded at 1215 hours.

Reviewed by Boise Police Officer Jonathon Howarth	Date
"I certify (or declare) under penalty of perjury pursuant to the law of the State of Id	aho that the foregoing be true and correct"
(Date of Affirmation)	(Officer's Signature)
09/20/2023	250-

Admin Ada No. Officer(s) Reporting

				RD): 700	DR# 2023-4787
1. Incident Topic			2. Subject/Victim's Name	2		
CITF ASSIST AGENCY						
3. Address				4. Phone		
N 19TH ST / W WASHING	STON ST , BOISE					
5. Date Occurred	6. Time Occured	7. Route	<u>: To</u>		8. Divis	<u>ion</u>
07/26/2023	22:24		File			CID

Narrative

Boise Police Officer Chase Fiddler CITF Interview August 1st, 2023

This interview was conducted at Guy Hallam's office 1516 W Hays Street, Boise Idaho. Attorney Guy Hallam was present along with Boise Police representative Detective Chris Wirshing.

The interview began at approximately 0915 hours on August 1st, 2023 after Chase reviewed a portion of his body worn camera video. The interview was recorded. Officer Chase Fiddler acknowledged that he knew the interview was being recorded, that it was a criminal investigation, and that he was not required to make any statements.

Officer Chase Alexander Fiddler is twenty-six years old. He is a patrol officer with the Boise Police Department, and his badge number is 971. His vehicle number the night of the incident was 219. It was an unmarked patrol vehicle. His designator on Wednesday, the night of the incident, was 4914. Officer Fiddler's date of employment was January 7th, 2019. He had no prior law enforcement experience.

Chase described his specialized training:

He holds an intermediate certificate through Idaho POST.

ASSIGNMENT AND SHIFT:

Chase said that because he is on the gang enforcement team, He said the gang enforcement team is still attached to patrol, but he is not assigned a specific area. He said the activity level on August 1st was busy but not unusually so.

WEAPON AND UNIFORM:

Chase was carrying a 9mm 5th generation Glock 17. He said the weapon was fully loaded with one in the chamber. He was also carrying two fully loaded magazines. He listed the modifications to his weapon as a Holosun red dot sight, a weapon-mounted light, and rubber grip. The ammunition was department-issued 9mm Gold Dot. Chase said he also had a rifle in his vehicle but it stayed in his vehicle all night.

Chase was wearing his police uniform shirt with patches on both shoulders with a vest carrier over the top. He said there was a patch on the front and the back said Police. He was wearing his body camera as well as radio attachments, handcuffs, and pepper spray. He was wearing his belt and 5-11 pants. He was

Admin			
Officer(s) Reporting	Ada No.		
Det. Eric Stoffle	3071		
Approved Supervisor	Ada No	Approved Date	
Sgt. Chris Figal	3128	09/07/2023 07:16	

				RD: 700	DR# 2023-4787	
1. Incident Topic		2. Subje	ect/Victim's Name			
CITF ASSIST AGENCY						
3. Address			4. Phone			
N 19TH ST / W WASHING	GTON ST , BOISE					
5. Date Occurred	6. Time Occured	7. Route To		8. Divis	sion .	
07/26/2023	22:24		File		CID	

wearing his handgun, taser, and spare magazines on his belt. He was also wearing his Danner boots.

EVENTS PRIOR TO INCIDENT:

Chase said the beginning of shift was very busy and included a call for service with Probation and Parole. Probation and Parole needed to conduct a house check that ended up crossing over into a Garden City Police case. He said that call took most of their manpower at the beginning of the shift at 1700 hours. After that call was completed, officers were able to clear up other calls. Chase said the call he was on just before this incident was basically just hotel checks looking for an individual who had been stealing vehicles and claimed to be part of a gang. He said he checked the Motel 6 first then went down to the valley to check another location. He cleared that activity just before this incident occurred. Regarding the location of this critical incident, Chase said he was unaware of any past crimes that were similar in nature.

OFFICER STATEMENT ABOUT INCIDENT:

Chase said that he was just finishing handling his previous call when officers were arriving on scene to this incident. He said he was aware of officers discussing the call on a side channel. As far as he understood there was a man who was in crisis at the time and was talking to dispatch about people in his head and that he was looking at his rife and that general threats were made. Chase didn't know much about the threats other than the subject had mentioned a rifle. He refused to put the rifle away despite dispatch repeatedly asking him to do so. Chase knew the subject had asked dispatch to send a helicopter because people were invading his brain. These were some of the statements Chase said he heard as he was driving around.

When officers arrived on scene to the incident, Chase heard a "heightened ... stress level in their voice. And they said that they heard rifle rounds going off." Chase wasn't sure if those shots were inside the subject's house or outside, but officers "said that they were hearing rifle rounds being shot, what they believed to be rifle rounds." Once that information came out over the air, a lot of officers start going their way.

Chase said he thought he was near River Street or Front Street downtown when he went en route. He said just about everyone was heading to the call with lights and sirens. He came from Front Street and drove North on 19th (Chase said 9th but confirmed later he meant 19th) Street from State Street. He said as he was about a block and a half away from the subject's house, he saw a man in the middle of the street with his hands on his head.

Chase saw officers to the north of subject that had lights pointed at him and it sounded as if they were speaking to the subject. He said he wasn't sure if that was the subject in the call, but after listening to the radio for a bit it appeared it was the subject of the call. He said he initially couldn't see a weapon anywhere. He thought about grabbing his rifle, which was staged on the passenger side of his patrol vehicle because of the initial call at the beginning of shift that almost turned into an SOU call out. But officers were just to the north of him and he was "essentially in their shooting lane." Chase felt that if anything did happen, if the subject had a weapon on him as had been broadcast earlier, he would have

Admin			
Officer(s) Reporting	Ada No.		
Det. Eric Stoffle	3071		
Approved Supervisor	Ada No	Approved Date	
Sgt. Chris Figal	3128	09/07/2023 07:16	

				RD: 700	DR# 2023-478 7	7
1. Incident Topic		2. Subj	ect/Victim's Name			
CITF ASSIST AGENCY						
3. Address			4. Phon	<u>ie</u>		
N 19TH ST / W WASHING	GTON ST , BOISE					
5. Date Occurred	6. Time Occured	7. Route To		8. Divi	<u>sion</u>	
07/26/2023	22:24		File		CID	

been in the way. He decided to cross to the west side of the street. (Chase said he had parked his patrol vehicle on the east side of the street and he had just closed the passenger side door and walked to the west side of the street.)

Chase said the subject was still in the middle of the street on his knees. The subject looked at him a couple of times. Chase said he initiated his weapon mounted light because he didn't see a gun, but there was one mentioned, so he was looking for it.

According to Chase "it was pretty dark in the middle of the street there, just in the north end" where there are not as many lights. Chase said he was still looking for a weapon somewhere near the subject, still doing a threat evaluation. When Chase activated his flashlight, he said the subject looked at him. He turned the light off and just held his position because he had "no rapport with the gentleman." Chase just listened to the radio and attempted to provide security.

Chase said that as soon as another officer started to give commands, the subject got up immediately, turned around, and started running south. He believed it was on 19th Street approaching Washington Street. Chase saw the subject run behind the passenger vehicle that he had parked his patrol vehicle behind. To Chase, it looked as if the subject was running toward his patrol vehicle, which worried Chase because he didn't lock it. Chase said he didn't realize that the subject had staged his rifle on the trunk of the vehicle in front of his patrol vehicle.

According to Chase, he had his pistol out the entire time, and when the subject started running, he didn't want to just run up and tackle him, because a weapon was mentioned. Although Chase didn't see one, he felt it was best just to wait to see what the subject was going to do. Chase said he was pretty close when the subject started running, so he felt confident that if the subject continued running with his hands free and no obvious weapons, he could catch him.

However, the subject grabbed the rifle that he'd staged on the trunk, went to the sidewalk and ran south on the sidewalk next to Chase's patrol vehicle. The subject was running with his rifle.

Chase returned to the beginning of the call citing the fact that there was a rifle and the subject decided to step out of the house with that rifle. It sounded as though the subject was going to surrender to officers, which Chase felt "was fantastic." But when he started to run, that elevated the situation for Chase. He said he's been in his share of foot pursuits, and when someone goes out of their way to stage and retrieve a weapon, he considers that a higher threat level. The subject continued to run southbound with the rifle.

Chase said he gave the subject "as much leeway as necessary" as long as he didn't start shooting randomly into homes or point the rifle it at him and other officers, he was prepared to let the subject run, call out his direction on the radio as well as other important information. Instead, when the subject approached Washington from 19th, running southbound, he turned and pointed the rifle at officers. Up until this point, according to Chase, he and multiple other officers had been giving the subject commands

Admin	
Officer(s) Reporting	Ada No.
Det. Eric Stoffle	3071
Approved Supervisor	Ada No
Sgt. Chris Figal	3128

				RD	: 700	DR# 2023-4787
1. Incident Topic		2.	. Subject/Victim's Name	2		
CITF ASSIST AGENCY						
3. Address				4. Phone		
N 19TH ST / W WASHIN	GTON ST , BOISE					
5. Date Occurred	6. Time Occured	7. Route T	<u> </u>		8. Divisi	<u>ion</u>
07/26/2023	22:24		File			CID

to "Stop! Stop running! No!"

But the subject turned with the rifle and pointed it toward them, which made Chase believe he was potentially going to take the life of officers or the life of anyone else in the area. He said in his experience residents were often out walking in the area. He felt there was not only a threat to officers but to pedestrians so he fired at the subject "numerous times," shooting rounds in his direction. Chase said he was at the rear driver's side of his patrol vehicle, using it for cover. He said he fired his initial volley of rounds as did many other officers. The subject collapsed on the street east of the intersection at 19th and Washington.

Chase said the subject "collapsed in the street and there was a slight pause because I wasn't sure if the threat had been eliminated or not." He said that was the only reason he was shooting, because he felt there was an on-going threat to the public and to him.

When the subject collapsed, it was clear to Chase that he was continuing to try and point the rifle in their direction, but it seemed he didn't have the strength to do it. Chase said the rifle was on the subject's left side, running lengthways with his body. The barrel was pointed down toward his feet, but it was on his left side. It seemed to Chase as if the subject was trying to lift the rifle and point it in their direction, so he shot again. He said he took another pause. The rifle was still on the subject's left side. "He began to fire off rounds west, down Washington."

Chase said that at this point he felt there was more of a threat to citizens due to there being houses down range of the subject. He could see that the subject was skipping rounds off the pavement. He believed he saw the subject fire approximately three rounds like that. Chase said he knew the subject was shooting a rifle round that had high penetration power, which "was very problematic for people in these houses. And then who knows where those rounds were going." He said he shot again and believed other officers had done the same.

Chase said he felt the threat had been neutralized, so they began to formulate a plan to approach the subject. By now there were a lot of officers on scene. They began to formulate a plan to place the subject under arrest and render life-saving efforts. An AFC brought up his vehicle, which was a Charger. Another officer or sergeant retrieved a rifle shield. The plan was to place a shield in front of the Charger dash. Chase said he was going to be the lethal coverage for the driver of that Charger, and there was an arrest team on the passenger side. He said they were using the vehicle purely as cover.

According to Chase, they were going to see if there was any response from the subject once they approached, giving him commands. He said he was directing the driver as they approached the subject using the Charger as cover. Chase said he still had his pistol out. They pulled up, facing east and facing the subject. He said they put the nose of the Charger to his feet and gave him commands but received no response. A 40mm eXact impact round with the blue tip was deployed to see if there was any response since they weren't sure if the subject was "pretending to be injured beyond help." The round was deployed by another officer who came to his side of the vehicle and fired what he believed was just

Admin			
Officer(s) Reporting	Ada No.		
Det. Eric Stoffle	3071		
Approved Supervisor	Ada No	Approved Date	
Sqt. Chris Figal	3128	09/07/2023 07:16	

				RD	: 700	DR# 2023-4787
1. Incident Topic		2.	. Subject/Victim's Name	2		
CITF ASSIST AGENCY						
3. Address				4. Phone		
N 19TH ST / W WASHIN	GTON ST , BOISE					
5. Date Occurred	6. Time Occured	7. Route T	<u> </u>		8. Divisi	<u>ion</u>
07/26/2023	22:24		File			CID

one round. They received no response.

Chase said they had also planned to use a K9 to drag the subject away from the rifle. He believed the subject's hand was still on the grip of the rifle, and they weren't sure if the subject was injured or simply lying down in the middle of the street. The K9 was deployed from the passenger's side of the Charger.

The K9 bit the subject and pulled him away from his rifle. Officers placed the subject into handcuffs while other officers guarded the rifle without touching it and started giving the subject medical care. Chase said they provided care until the paramedics arrived and took over care. Chase said he did not provide care because he was quickly sequestered.

CLARIFICATION QUESTIONS:

Regarding verbal commands given to the subject, Chase said the ones he gave were "Stop!" and "Drop it!." He said when the subject first began running on the street he told him to stop because he didn't know what his intention was. Chase said that after shots had been fired and the subject was still in the street and raised up the rifle again, he told the subject to drop it. After a pause, Chase fired again. Chase reiterated that they just hoped the subject would stop firing, throw the rifle away or push it away, and follow commands so they could provide medical care. But the subject did not comply.

Chase said he heard other officers giving commands. He heard someone say "Stop! No! Stop running!" and "Drop it!" at the same time he did.

Regarding when Chase arrived on scene and the subject was kneeling on the pavement, he said he believed they'd already had given the subject commands to get on his knees. He said while he was there, officers were taking a tactical pause to get on the radio and notify other officers what was happening and their location, as well as directions how to approach so as not to be in a crossfire position. Chase said that after he arrived he didn't think any commands were being issued until the subject ran. He said an officer began speaking with the subject but didn't get through a sentence before the subject took off.

Chase said the officers he recalled being on scene at the time were Sergeant Peitrzak, Officer Pollard and Sergeant Rush.

CRIMES COMMITTED BY SUSPECT:

Chase said the crimes he was aware of committed by the subject were discharge of a firearm in city limits before he arrived, possibly firing into an occupied dwelling (Chase said he wasn't sure where those rounds went), aggravated assault and battery upon certain personnel.

Chase said that in a perfect world the subject would have been taken on a mental hold with the statements he was making and his intent. Chase explained that if the subject had given up and didn't run toward the rifle, he would have been taken to the hospital and given care.

Chase said he believed this type of crime was unusual for the area. He also did not know the subject prior to the incident nor was he aware of any violent behavior in the subject's past.

Admin			
Officer(s) Reporting	Ada No.		
Det. Eric Stoffle	3071		
Approved Supervisor	Ada No	Approved Date	
Sgt. Chris Figal	3128	09/07/2023 07:16	

				RD	: 700	DR# 2023-4787
1. Incident Topic		2. Sub	ject/Victim's Name	2		
CITF ASSIST AGENCY						
3. Address				4. Phone		
N 19TH ST / W WASHING	GTON ST , BOISE					
5. Date Occurred	6. Time Occured	7. Route To			8. Divisi	<u>ion</u>
07/26/2023	22:24		File			CID

Regarding the state of crisis Chase felt the subject was in, he explained that to mean he felt the subject was having "a mental episode, a mental breakdown, um, seems as though he was suffering from a mental illness of some sort where he was disconnected from reality or something to that effect."

OFFICER IDENTIFIED THREATS:

Chase explained that before he arrived on scene, knowing there was man with a rifle shooting rounds in the area, that "pricks up your ears as an officer." He said that being on scene and the subject deciding to run caused him concern because you never know where a person is running and their intent. He said there are a lot of variables to consider.

Seeing the subject run toward the rifle and continue running with it made Chase believe the subject was showing more intent than to just get away. He said that made him feel threatened as well.

When the subject turned around with the rifle and point it in their direction, that made him feel his and fellow officers' lives were threatened.

After the subject was down and seeing him attempt to lift the rifle and pulling the trigger, that made him feel his intent was still to harm officers, and if he couldn't do that, he would harm citizens.

ESTIMATED SHOTS FIRED:

Chase said he estimated that he fired approximately 8 shots. Since watching his on-body video, he knew there were more than eight that he fired. He said he did do a tactical reload.

CRIME SCENE:

Chase said he did nothing on purpose or accidently to alter the crime scene.

WEATHER CONDITIONS:

Chase described the weather at the time of the incident as a warm summer night and it was very dark. He said in his experience, the valley compared to the bench is very dark because there are not as many street lights.

SUSPECT ACTIONS:

Chase said the subject could have given up or stopped the incident prior to the use of deadly force by agreeing to go with officers after first making that call. After the subject fired rounds and found officers and initially complied with commands, he could have given up when he was on his knees. He could have decided not to run, but after running he could have decided to stop. After he grabbed his rifle and ran, he could have stopped there. Chase added that they "were all giving him that time to figure that out." After rounds were exchanged, he could have pushed his rifle away or taken his hand off the rifle and not fired additional rounds so they could provide medical care. Chase said at all of those points the subject had the opportunity not to make the decisions he made that night.

FURTHER CLARIFICATION QUESTIONS:

I asked Chase to clarify how many times the 40mm was fired. He said he believed it was fired once and then the K9 was sent. He said the 40mm was fired after they approached the subject. It was an additional

Admin			
Officer(s) Reporting	Ada No.		
Det. Eric Stoffle	3071		
Approved Supervisor	Ada No	Approved Date	
Sgt. Chris Figal	3128	09/07/2023 07:16	

				RD:	700	DR# 2023-4787
1. Incident Topic			2. Subject/Victim's Name	2		
CITF ASSIST AGENCY						
3. Address				4. Phone		
N 19TH ST / W WASHING	GTON ST , BOISE					
5. Date Occurred	6. Time Occured	7. Route	<u>: To</u>		8. Divisi	<u>on</u>
07/26/2023	22:24		File			CID

way to for them to see if he was able to comply with commands or "faking it."

FOLLOW-UP QUESTIONS GUY HALLAM:

Counsel clarified with Chase that he meant 19th Street when he was saying 9th, which I reflected in his answers to the previous questions.

Chase said that when subject turned and ran, Chase he did not see the subject comply with commands from him and other officers. Chase also said that from the point that the subject picked up the rifle from the vehicle to the point that the dog pulled him away from the rifle, he never saw the rifle out of the subject's hands or control area. Chase confirmed that every time he discharged his weapon at the subject, the subject was either actively shooting or had the rifle in his control.

Regarding how many rounds Chase believed the subject fired, he said he wasn't sure how many. Although when the subject was collapsed on the street and fired west, Chase believed he fired three times.

Chase said that in his review of his on-body video, he observed at least one muzzle flash when the subject was running and pointing it toward officers.

NOTE: For the record, Officer Chase Fiddler and his counsel reviewed only two minutes and ten seconds of his on-body video having to do with the initial engagement with the subject.

CONCLUSION:

The interview concluded at approximately 0950 hours.

Reviewed by Boise Police Officer Chase Fiddler	Date	
"I certify (or declare) under penalty of perjury pursuant to the law of the State of	Idaho that the foregoing be true and correct"	
(Date of Affirmation)	(Officer's Signature)	



IDAHO STATE POLICE FORENSIC SERVICES

700 South Stratford Drive, Ste 125 Meridian, ID 83642-6202 Phone: (208) 884-7170

Fax: (208) 884-7197

FORENSIC CONTROLLED SUBSTANCE ANALYSIS REPORT

Case Agency(s):	Agency Case No(s).:	Laboratory Case No.:
MERIDIAN POLICE DEPARTMENT	23-4787	M2023-3346
Date(s) of Offense:	Investigating Officer(s):	Report No.:
04/26/2023	Seth Washburn	1
Date Evidence Accepted:	Analyst:	
08/01/2023	Kerry Hogan	
Case Name(s):		
Subject - MACEY JADEN JUKER		

Lab Item #	Agency Exhibit	Description	Conclusions and Interpretations
1	004	Not opened	Not analyzed
2	005	5.36g green/brown/black semi-solid and solid	No controlled substances detected
3	006	Parchment-type paper with green residue	Tetrahydrocannabinol (THC,CI)
4	007	31.93g yellow/green semi-solid with plant fragments	Marijuana or the resins thereof (CI)
5	019	Not opened	Not analyzed
6	020	Not opened	Not analyzed

DISPOSITION OF EVIDENCE:

All items will be returned to the submitting agency.

REMARKS:

The descriptions, conclusions and interpretations stated above apply to the sample(s) as received.

I declare under penalty of perjury pursuant to the law of the State of Idaho that the foregoing is true and correct.

Kerry Hogan / Forensic Scientist

Issue Date: 08/16/2023

Laboratory Case Number: M2023-3346	Re	port No.: 1	

Laboratory Case Number: M2023-3346 Report No.: 1

Idaho State Police

Drug Restitution

THIS IS NOT AN INVOICE

This is a request for restitution that may be granted by the court. If you are the subject associated with this report, this is not a bill, we are merely requesting that the court assign restitution if they deem it is appropriate.

As provided in Idaho Code 37-2732(k), the Idaho State Police requests restitution from the defendant, **MACEY JADEN JUKER** in the amount of **\$291** in association with Laboratory Case No. **M2023-3346**. This amount is based upon the testing of the sample(s) submitted to this laboratory. The amount requested reflects a portion of the cost incurred to the laboratory during the analysis of drug evidence.

Test	Cost
Controlled Substance Analysis (3 sample(s) @ \$97 ea.)	\$291

Please present this restitution request form and a copy of the laboratory report to the court at the time of sentencing.

I declare under penalty of perjury pursuant to the law of the State of Idaho that the foregoing is true and correct.

Kerry Hogan / Forensic Scientist

Please make checks payable to: Forensic Services

700 South Stratford

Meridian, Idaho 83642-6202

(Notice to subject of this report – restitution is paid through the court and they, in turn, will direct payment to Idaho State Police. Personal checks or money orders received by Idaho State Police will be returned.)

Thank you for your cooperation in this matter.

If you have any questions about the restitution, please contact:

Rylene Nowlin (Meridian Laboratory Manager)

A LANGE OF THE PARTY OF THE PAR

Idaho State Police Forensic Services

BOX2023-01339

Meridian PD Go Backs

700 South Stratford Drive, Ste 125 Meridian, ID 83642-6202 Phone: (208) 884-7170 Fax: (208) 884-7197

Page 1 of 2

DATE: 08/22/2023

PACKING LIST

AGENCY NAME	AGENCY CASE #	AGENCY ITEM#	ISP FS#	ISP FS ITEM#	CASE CONTAINER	VERIFIED
MERIDIAN POLICE DEPARTMENT .	22-5989	001	M2022-4214	1		SA
MERIDIAN POLICE DEPARTMENT *	22-5989	001	M2022-4214	1.1 \		311
MERIDIAN POLICE DEPARTMENT	22-5989	001	M2022-4214	1.2 (in#1	3
MERIDIAN POLICE DEPARTMENT .	22-5989	001	M2022-4214	1.3	INFI	
MERIDIAN POLICE DEPARTMENT	22-5989	001	M2022-4214	1.4		1
MERIDIAN POLICE DEPARTMENT	22-5989	DNA1	M2022-4214	2	3 3	SA
MERIDIAN POLICE DEPARTMENT	22-6200	003	M2022-4208	1		CA
MERIDIAN POLICE DEPARTMENT	22-6200	N CONTROL OF THE PARTY OF THE P	M2022-4208	IEP		SA
MERIDIAN POLICE DEPARTMENT	22-7322	IEP	M2023-1242	IEP		SA
MERIDIAN POLICE DEPARTMENT	23-1830	001	M2023-3542	1		SA
MERIDIAN POLICE DEPARTMENT *	23-4477.	002	M2023-3470	1		SA
MERIDIAN POLICE DEPARTMENT e	23-4646	001	M2023-3234	1		SA
MERIDIAN POLICE DEPARTMENT	23-4757	001	M2023-3233	1		SA
MERIDIAN POLICE DEPARTMENT	23-4778	002	M2023-3344	1		CA
MERIDIAN POLICE DEPARTMENT	23-4787	004	M2023-3346	1		SA
MERIDIAN POLICE DEPARTMENT	23-4787	005	M2023-3346	2		SA
MERIDIAN POLICE DEPARTMENT	23-4787	006	M2023-3346	3		SA
MERIDIAN POLICE DEPARTMENT	23-4787	007	M2023-3346	4		SA
MERIDIAN POLICE DEPARTMENT	23-4787	019	M2023-3346	5		SA
MERIDIAN POLICE DEPARTMENT	23-4787	020	M2023-3346	6	- 30760-	CA
MERIDIAN POLICE DEPARTMENT -	23-4808	001	M2023-3349	1		SA
MERIDIAN POLICE DEPARTMENT	23-4837	001	M2023-3345	1		SF-
MERIDIAN POLICE DEPARTMENT	23-4837	002	M2023-3345	2		SA
MERIDIAN POLICE DEPARTMENT	23-4858.	001	M2023-3350	1		SA
MERIDIAN POLICE DEPARTMENT 4	23-4887.	001	M2023-3347	1	Page 1	SA
MERIDIAN POLICE DEPARTMENT +	23-4901	003	M2023-3447	1		SA
MERIDIAN POLICE DEPARTMENT	23-4901	006	M2023-3447	2		SA
MERIDIAN POLICE DEPARTMENT .*	23-4916	001	M2023-3444	1		SA
MERIDIAN POLICE DEPARTMENT	23-4921	001	M2023-3443	1		SA
MERIDIAN POLICE DEPARTMENT *	23-4922	004	M2023-3442	1		SA
MERIDIAN POLICE DEPARTMENT	23-4935	001	M2023-3446	1		CA
MERIDIAN POLICE DEPARTMENT	23-4963.	002	M2023-3445	1		SA
MERIDIAN POLICE DEPARTMENT	23-4966	001/003	M2023-3469	1	and the second	SA
MERIDIAN POLICE DEPARTMENT "	23-4966	002	M2023-3469	2		SIL

NOTES:

Kandy Clovea Signature

08-22-23 Date

^{***}IF YOU RECEIVE THIS PACKAGE AND YOU ARE NOT THE INTENDED RECIPIENT - PLEASE CONTACT ISP FORENSICS IMMEDIATELY. THANK YOU.

^{***}PLEASE VERIFY THAT ALL OF THE ITEMS INCLUDED IN THE LIST ARE ACCOUNTED FOR. IF THERE ARE ANY DISCREPANCIES, PLEASE CONTACT THE LAB.

Idaho State Police Forensic Services Evidence Submission Receipt



Delivery Method:	Agency Courier	Date Received: 8/1/23
Delivered by:	M Moeller	By: Mickey Hall
		Midly Hall
Signature:		1,100

Submittin	ng Agency (Do n	ot abbreviate)	33377	Date of Offense		Agency Ca	ase Number
MERIC	IAN POLIC	E DEPARTMENT	3 4 6 5	4/26/2023		23-4787	
County o	of Offense	以得看说 3	Charge Officer	Involved Shooting (no cha	arge)		Court Date
A CONTRACTOR OF STREET	ing Officer Vashburn		Phone Num	ber	Email Ad	ddress nburn@meridiand	city.org
Suspect Victim Subject		Name Last, First Middle			C	DOB	
Submis	ssion Numb	er: 1					
Lab Item Number	Agency Exhil Number	Agency Item Description		Resul	bmission	Type of Exam Reques	sted
1	004					Controlled Subst	ance Analysis
2	005	(7.900) GRAM (TPV BROWN/BLACK SU FENTANYL, OR HE	JSBSTANCE	E, NEG NIK FOR MJ,		Controlled Subst	ance Analysis
3	006	(0.4) GRAM (TPW) UNKNOWN SUBST FOR ANYTHING - U	TANCE (ITEM	PER WITH M 38) NEG MDT TEST		Controlled Subst	ance Analysis
4	007	(352.0) GRAM (TPV YELLOW WAXY SU E TEST, MDT POS UNKNOWN	JBSTANCE,	(ITEM 39) NEG NIK		Controlled Subst	ance Analysis
5	019		LY 72.79 TH JUANA, (5.0 PR. JOLLY E 01 EA SERV	IC 100 SERVINGS 00) DOSAGE UNITS/ DIBLE 100 SERVING /ING (ITEM 34B) -		Controlled Subst	ance Analysis

Upon submission of evidence to an Idaho State Police Forensic Services (ISPFS) laboratory, the submitting agency agrees to the terms and condition established in the ISPFS Customer Agreement. The ISPFS Customer Agreement may be viewed/downloaded at:

http://www.isp.idaho.gov/forensics/index.html

Idaho State Police Forensic Services Evidence Submission Receipt



Laboratory Case Number: M2023-3346

6 020	(1) GRAM (NET) MARIJUANA DABS, 1.0 GM NET WITH (3) EMPTY PACKAGES (ITEM 36) - MARIJUANA	Controlled Substance Analysis
-------	---	-------------------------------

Ada County Sheriff's Office General Report

RD: **12** DR# **2023-7087**

Inci	dent					
	& Time Occurred 5/2023 22:25 to 07/2	26/2023 22:25			ccurrence WASHINGTON ST BOISE	Location , 13 - Highway/Road/Alley
Cho	rges		ParcelNo:			
					Law Section	Coverity
Chg# 1	Offense/Charge AGENCY ASSIST	7			INFORMATION ONLY	Severity INFORMATION
2	CITF				CITF	INFORMATION
Prol	bable Cause					
AGE	NCY ASSIST - CIT	ΓF				
Peo	ple Involved					
Perso		ACEY JADEN	Race	: W Sex:	M DOB	Age: 28
	Address:		6, 0,	' 200 lbs Ha	air Color: BLOND	Eye Color: BLUE
	ccupation: or School: , ID		Res Phone Cell Phone Bus Phone	(000) 000-0000	SSN: OLN/St:	Relationship: Injury Type: How Ident.: Driver's License

Admin				
Officer(s) Reporting	Ada No.	Phone Rpt. Audio Recording		Related DR#s
BRYCE BIENZ	5439	Counter Rpt. Video Recording PPI		GCPD: 2023-1433; MPD: 2023-4787; GCPD: 2023-1435; BPD: 2023-312299
Approved Supervisor CRYSTAL ABLE Assigned To	Ada No 5194 Ada No	Approved Date 08/03/2023 13:38	Route To: File	

Ada County Sheriff's Office Narrative Report

		narrative Report		
		-	RD: 12	DR# 2023-7087
1. Incident Topic		2. Subject/Victim's Name		
AGENCY ASSIST				
CITF				
3. Address		4. Pho	<u>ne</u>	
N 10TH ST / W WASH	INGTON ST , BOISE			
5. Date Occurred	6. Time Occured	7. Route To	8. Div	<u>ision</u>
07/26/2023	22:25	File		PATROL
Narrative:				
On 7/27/2023 a	round 0510 hours. I	responded to N 10th Street a	nd W Wash	ington Street in

On 7/27/2023 around 0510 hours, I responded to N 10th Street and W Washington Street in Boise, Ada County, Idaho at the request of Detectives to create a 3D scan, along with panoramic images of the scene. With the assistance of Deputy Huffaker, I used a 3D Scanner with a panoramic imaging system to create a digital image of the scene with measurable points at the time of the scan. I provided a flash drive of the scan to Sergeant Wieres and booked another flash drive containing the same scans into Ada County Property and Evidence. The file formats for the scans are available in ".lgs" and ".e57", and has Leica TruView Portable on the flash drive.

Attachments:

Property Invoice

Disposition:

Route with narrative

"I certify (or de	lare) under pena	ty of perjury pu	suant to the law of the S	State of Idaho that the for	regoing be true and correct"
-------------------	------------------	------------------	---------------------------	-----------------------------	------------------------------

(Date of Affirmation)

(Officer's Signature)

8/02/2023

3 Bierra

				RD:	12 DR#	2023-7087
1. Incident Topic		2. Subje	ect/Victim's Name			
AGENCY ASSIST						
CITF						
3. Address			4. Pho	<u>one</u>		
N 10TH ST / W WASHI	NGTON ST , BOISE					
5. Date Occurred	6. Time Occured	7. Route To		8.	Division	
07/26/2023	22:25		File		PERS	ON CRIMES

Narrative	
Ivarrative	
3.7	

Narrative:

On 07/27/2023 I was working in my assigned position as a Major Crimes Detective in the Criminal Investigations Division (CID) at the Ada County Sheriff's Office. I was contacted by Sergeant Weires and asked to respond to an area near North 19th Street and W Washington Street in Boise, Idaho to assist with a Critical Incident Task Force (CITF) investigation. I was told Boise Police Department (BPD) Officers had been in an Officer involved shooting and was asked to take aerial photos with a drone of the scene.

I arrived on-scene at approximately 0708 hours. I was briefed by on-scene detectives. I took multiple aerial photographs and one video of the scene. It should be noted the drone I used to take the photographs and video, captures a color image and a thermal image for each photograph or video.

After finishing at the scene, I was told there was an additional scene approximately a block to the north where there had been shots fired prior to the OIS and was asked to take aerial photographs of that scene as well.

I have added all the photographs, including the thermal photographs to this report as attachments and downloaded the video, including the thermal video to Evidence.com

Attachments:

- -Aerial photographs of OIS scene
- -Aerial photographs of scene prior to the OIS
- -Aerial video of OIS scene (color and thermal) downloaded to Evidence.com

<u>Disposition</u>:

-Route with original

Admin			
Officer(s) Reporting	Ada No.		
CASEY BRYANT	5530		
Approved Supervisor	Ada No	Approved Date	
WILLIAM WEIRES	5176	07/27/2023 16:29	

			RD: 12	DR# 2023-7087
1. Incident Topic		2. Subject/Victim's Name		
AGENCY ASSIST				
CITF				
3. Address		4.	Phone Phone	
N 10TH ST / W WASHI	NGTON ST , BOISE			
5. Date Occurred	6. Time Occured	7. Route To	8. Divi	<u>sion</u>
07/26/2023	22:25	File		PERSON CRIMES
"I certify (or declare) und	der penalty of perjury pursua	nt to the law of the State of Idaho that t	he foregoing be true a	nd correct"
(Date of Affirmation)			(Officer's Signatu	re)
07/27/2023			C Broy	ant

Admin
Officer(s) Reporting Ada No.
CASEY BRYANT 5530

Approved Supervisor Ada No
WILLIAM WEIRES 5176

		Suppl	emental Report		
				RD: 12	DR# 2023-7087
1. Incident Topic AGENCY ASSIST CITF		<u>2.</u>	Subject/Victim's Name		
3. Address N 10TH ST / W WASHING	STON ST. BOISE		4. Pho	<u>ne</u>	
	6. Time Occured	7. Route T	<u> </u>	8. Divis	ion
07/26/2023	22:25		File	F	PROPERTY CRIMES
Narrative 7/26/22	4 11 10 T	. 1 .	4 1 4 1 '1 C	I. D. A.K.	l. 1 44. CC
			t alert and an email from		
			l in a shooting at Natigation. The lead invest		
Police Department.			_	igating agency	was the Garden City
Tonce Department.	The chian stated it	wan 101 a	issignment.		
At 11:38 pm.	I received a phor	ne call fror	n Sgt. Bill Weires. Sgt.	Weires asked	me to respond to the
-	_		ies. Sgt. Weires also ac		•
investigator for first			8		
J					
On 7/27/23,	at 12:20 am, I am	rived at the	e		. The
other members of t	he First Contact 7	Team were	Detective Robert Trej	o, Detective N	Matt Canfield (BPD),
Detective Mike Mira	aglia (BPD), Detec	ctive Isaiah	Wear (MPD), and Dete	ective Ken Cay	/gle (MPD).
			was coordinating		for the involved
officers. The First					supplies. We were
provided a list of six	involved officers	and one in	nvolved-witness officer,	along with the	eir .
Set Weines	dried med that rev	vyould ka	a alla atima amy fina amag	that wans fina	d dynina tha inaidant
_			collecting any firearms ould not be collecting or		•
to include the magaz	zines and ammunit	IOII. WE W	ould not be confecting of	mer equipmen	t of uniforms.
At 12:50 am	, we met with Sgt	Iason Pie	etrzak in Sot	Pietrzak said	he did not have any
			Pietrzak said he did a tag		· · · · · · · · · · · · · · · · · · ·
<u> </u>		_	was in a pouch on his d		
			so had an unfired back		
_			rounds were accounted		
loaded handgun, and					
ξ,	S				
At 1:13 am,	we met with Office	er Jonatho	on Howarth in	. Officer Hov	warth said he did not
fire his weapon duri	ng the incident. Of	fficer How	arth said he did have blo	ood on his han	ds, but it was washed
while still at the sce	ene. Officer Howa	arth told us	s that he thought there	may be blood	on his uniform pant
legs; however, we d	ould only find wh	nat appeare	ed to be dirt. We checke	ed Officer Ho	warth's handgun and
found that it was ful	lly loaded with 18	rounds, an	nd he had two fully load	ed spare maga	zines with 17 rounds
each.					
	ear, Miraglia, and		9	•	ss the items that were
seized from officers	. Detective Wear h	ad already	met with Officer Pollar	d and seized h	us firearm.
Admin					
., . •	a No. 1206				
	da No Approved D 5176 07/28/20				

RD: 12

DR# **2023-7087**

<u> 1. Incident l'opic</u>		2. Subject	<u>/Victim's Nam</u>	<u>ie</u>		
AGENCY ASSIST						
CITF 3. Address				4 Dhono		
<u>3. Address</u> N 10TH ST / W WASHING	TON ST BOISE			4. Phone		
	6. Time Occured	7. Route To			8. Division	
07/26/2023	22:25	71 Route 10	File		PROPERTY (CRIMES
					11101 =1111	
A 4 1.05 am		Lale Davale La	Co	4 Darah asidi	1	مال مالات
	we met with Sgt. K					
incident and did n	ot fire his handgu	ın. Sgt. Rush	said that	he believed	the rifle was lo	oaded with
approximately 28 ro	ounds, but he wasn't	certain. He tol	d us that he	e believed that	t he fired 4-5 rou	unds during
the incident. We ch						_
	•	•		•		nus, and ne
had two fully loaded	i spare magazinės w	ith 1 / rounds ea	ach. We sen	zed the rifle a	nd stored it in	
At 1:35 am, y	we met with Officer	· Dominic Roge	ers in	. Officer	Rogers said he d	lid not have
any biological transf		_			•	
ally bibliogical trails	ici oli ilis ullitorili.	We seized iiis ii	anugun and	i two spare in	agazines and sto	rea mem m
At 2:00 am,	we met with Offic	er Craig Sousa	in	Officer S	Sousa said he fir	ed his rifle
during the incident a						
including the chamb			•			
checked Officer Sou	ısa's handgun and f	found that it wa	s fully load	led with 18 ro	ounds, and he ha	id two fully
loaded spare magazi	nes with 17 rounds	each. We seized	l his rifle ar	nd stored it in		
8						
A + 2.10 am - m	or and with Officer	Chasa E: 441au :		Officer Elda	11 a	a4 harra aurr
	we met with Officer				ller said he did n	•
biological transfer of	on his uniform. Of	ficer Fiddler sa	id he did	a tactical relo	oad after firing	his primary
weapon. The magaz	ine used during the	shooting was in	a pouch or	n his duty belt	t. His primary we	eapon had a
fully loaded magazi	_	-	_	-		_
idily loaded illagazi	ne moerce. We ser	zea me managa	ii alia two	spare magazi	nes and took the	

On-body cameras were collected from the officers. The cameras were turned over to the Boise Police Department for upload.

Members of the First Contact Team assisted with transferring all seized items to my vehicle. At 2:35 am, I transported the items to the Garden City Police Department for further processing. The items were invoiced, and packaging was completed. All items were turned over to Detective John Brumbaugh with the Garden City Police Department.

Detective Wear provided the round counts for each officer:

					RD: 1	2	DR# 2023-7087	
1. Incident Topic			2. Subject/Victim's Name	2				
AGENCY ASSIST								
CITF								
3. Address				4. Phone				
N 10TH ST / W WASHING	GTON ST , BOISE							
5. Date Occurred	6. Time Occured	7. Route	<u>: To</u>		8.	Divisi	<u>on</u>	
07/26/2023	22:25		File			PF	ROPERTY CRIME	s

Officer	Round Count	Weapon	Additional Information
Rush	-4	Rifle	24 of 28 remaining
Sousa	-3	Rifle	25 of 28 remaining
Fiddler	-13	Pistol	4 remaining in magazine w/ capacity of 17
Pollard	-2	Pistol	15 remaining in magazine w/ capacity of 17
Pietrzak	-5	Pistol	12 remaining in magazine w/ capacity of 17
Rogers	-6	Pistol	11 remaining in magazine w/ capacity of 17

Attachments:

Property Invoices

"I certify (or declare) under penalty of perjury pursuant to the law of the State of Idaho that the foregoing be true and correct"

(Date of Affirmation) (Officer's Signature)

07/28/2023

Most OB.

			RI	D: 12	DR# 2023-7087
1. Incident Topic		2. Subject/Vio	tim's Name		
AGENCY ASSIST					
CITF					
3. Address			4. Phone		
N 10TH ST / W WASHING	GTON ST , BOISE				
5. Date Occurred	6. Time Occured	7. Route To		8. Divisi	<u>on</u>
07/26/2023	22:25		File	Р	ROPERTY CRIMES

Narrative	
NT 4.	

Narrative:

On July 27th, 2023, I was assigned as an on-call detective with the Ada County Sheriff's Office. I was notified to assist with an investigation of an officer involved shooting involving an individual later identified as Macy Juker and officers with the Boise Police Department. The incident occurred near the area of N 20th Street, and N 19th St and W Washington St, Boise, Idaho. This incident is documented under Boise Police Report 23-312299.

The initial call into dispatch for this incident was on July 26th at about 2225 hours. I arrived on scene to assist in the investigation on July 27th at about 0030 hours and left the scene at around 0330 hours.

Upon my arrival, I was briefed on minimal details of the incident. I was informed Macy possibly fired multiple rounds from his rifle while on foot in the area around his residence from N 20th Street to the area of N 19th St and W Washington St, where he was involved in a shooting with Boise Police Officers.

<u> Area Canvass</u>

My assignment in the investigation was to canvass the area of the incident to locate any residential buildings or vehicles which bullets had impacted, check on the welfare of residents, and interview witnesses.

I began canvassing from the area of N 19th St and W Washington St.

Residences hit by bullets:

The following residences were observed to be impacted by bullets:

• W Washington St (multiple bullet holes impacted through the exterior, inside of the residence)

I observed the residence of W Washington St had about three bullet holes on the east side exterior, which looked to possibly have also impacted through the outer walls. Boise Police Officers were attempting to conduct a welfare check of the residence but were unable to reach any residents inside. Officers were eventually able to gain entry to the residence to check on the

Admin			
Officer(s) Reporting	Ada No.		
GERMAIN NEUMANN	4992		
Approved Supervisor	Ada No	Approved Date	
MATTHEW BUIL	4206	07/31/2023 13:00	

				F	RD: 12	DR# 2023-7087
1. Incident Topic			2. Subject/Victim's Name	<u>e</u>		
AGENCY ASSIST						
CITF						
3. Address				4. Phone		
N 10TH ST / W WASHING	STON ST , BOISE					
5. Date Occurred	6. Time Occured	7. Route	<u>: To</u>		8. Divisi	ion_
07/26/2023	22:25		File		P	ROPERTY CRIMES

welfare of the residents. Officers verified no one was home. I was informed by the officers that bullets had impacted through the exterior and into the residence but I never went inside.

• N 19th St (bullet hole) (witness)

The residence to the north of W Washington St is N 19th St, where I observed a bullet hole in the east side exterior wall near the living room windows. The bullet did not penetrate inside. The homeowner, witnessed the incident while standing in his living room looking out the window. was uninjured. was interviewed by Detective C. Tucker with the Ada County Sheriff's Office, see her supplement report for further detail.

Boise Police Officers contacted the following residences which were found to have been impacted by bullets and checked on the welfare of all residents. No injuries were reported.

- N 19th St (bullet in window) (contact
- W Washington St (bullet in window) (contact
- W Washington St (bullet in window) (contact

Vehicles hit by bullets:

The following vehicles were observed to be impacted by bullets:

- 2020 White Nissan Altima at N 19th St and W Washington St
- 2015 White F150 at N 19th St and W Washington St
- White Jeep Cherokee N 19th St and W Washington St

Neighborhood Camera's

The following are possible exterior cameras on residences which were possibly in a location where video of the incident could have been recorded:

N 19th St (camera in alleyway) (unable to contact)

 Admin
 Ada No.

 GERMAIN NEUMANN
 4992

 Approved Supervisor
 Ada No.

 MATTHEW BUIE
 4206

Approved Date 07/31/2023 13:00

				RD: 12	DR# 2023-7087
1. Incident Topic AGENCY ASSIST		2. Subje	ect/Victim's Name		
CITF 3. Address			4	Phone	
<u>5. Address</u> N 10TH ST / W WASHIN	GTON ST . BOISE			Filone	
5. Date Occurred	6. Time Occured	7. Route To		8. Divis	ion
07/26/2023	22:25		File	F	PROPERTY CRIMES
N 19th St (can	nera in alleyway,	(unable to co	ntact)		
W Washingt	t on St (Ring door	rbell Possible j	footage)		
W Washingto	on St (Ring door	bell nothing ca	ptured)		
W Washingto	on St (Ring door	bell nothing ca	ptured)		
W Washingto	on St (Ring door	bell nothing ca	ptured)		
W Resseguie	St (Ring doorbe	ll nothing capt	tured)		
This concluded my Police to assist in		_	tion. I provided	d all this informa	tion to Garden City
"I certify (or declare) unde	r penalty of perjury purs	suant to the law of the	State of Idaho that t	the foregoing be true an	d correct"
(Date of Affirmation)				(Officer's Signatur	re)
07/31/2023				Link	

				RD: 12	DR# 2023-7087
1. Incident Topic		2. Subjec	t/Victim's Name		
AGENCY ASSIST					
CITF					
3. Address			4. P	<u>hone</u>	
N 10TH ST / W WASHI					
5. Date Occurred	6. Time Occured	7. Route To		8. Divi	
07/26/2023	22:25		File		PERSON CRIMES
Witness Addres Occupatio Bus or Schoo Witness					
Addres					
Occupatio Bus or Scho					
Narrative	<u> </u>				
Narrauve					

Narrative:

On July 27, 2023 at 12:12 a.m. I was called out by Sgt. Weires to the scene of an officer involved critical incident that occurred in the area of 19th St and Washington St in Boise, Ada County, Idaho. I am a member of the Ada County Critical Incident Task Force (CITF) which is a group of law enforcement officers from five local agencies in Ada County who collectively investigate officer involved critical incidents. This investigation involved Boise Police Department as the involved agency, with Garden City Police Department as the lead investigating agency. My assignment was to canvass the neighborhood where the incident occurred looking for evidence and interviewing witnesses. Detective Neumann assisted me in this assignment.

Interview with witness

(Audio uploaded to evidence.com, 2 files) I was notified there was a witness in the area when the shooting occurred who had been in a vehicle I saw was inside the crime scene. I met with who was waiting in the area. He had already written a statement while waiting to be interviewed.

drives for UBER, a transportation app used similar to a taxi. He came into the area of 19th and State around 11:00 p.m. in Boise looking for fares, driving loops around this area. The UBER app shows areas which are busier for drivers and more likely to garner fares.

was driving his white 2020 Nissan Altima Idaho plate eastbound on Washington near 19th (windows down) when he saw some lights, possibly flashlights, and he stopped briefly to

 Admin
 Ada No.

 CHERIE TUCKER
 4255

 Approved Supervisor
 Ada No.

 WILLIAM WEIRES
 5176

Approved Date 08/02/2023 12:23

				RD: 12	DR# 2023-7087
1. Incident Topic AGENCY ASSIST CITF		2. Subj	ect/Victim's Name	2	
3. Address	NCTON ST. BOISE			4. Phone	
N 10TH ST / W WASHII 5. Date Occurred	6. Time Occured	7. Route To		8. Divis	<u>ion</u>
07/26/2023	22:25		File		PERSON CRIMES
ground!" He say officers running officers. After the climbed out the himself.	after the man. He	unning towar e saw the susp ry of gunshot his car and lic y gunfire like	eds him carrying the carrying to the carrying to the carrying the carr	ing what looked light and point his a look at who was fir und next to his cat fireers rather than	ike a rifle and saw rifle at the ring, as he quickly or to protect
saw flashlights a officers, and he a gun", "Boise Pol uniforms. After scene. He was a for evidence. He next morning, w mentioned photos/videos of him about this. videos of tonight photos taken from p.m. on July 26, civilians. I asked the police are tal asked if he posts	t first. I asked if acknowledged he ice, get on the grother the shooting sked to wait in the asked me to retribich I did. As I we "follows" police them. When I result said he does the adistance of so 2023. The photoid why he does this king to and arrest	he could hear heard several bund", etc. He stayed in the area. It is a looking at and often should look officers was just showed and he said, and he was just and he was just showed and he said, and he was just showed showed and he was just showed and he was just showed showed and he was just showed showed showed showed showed showed showed sh	the officers in commands so the could see the area and war gave me write, vape juice, at the working on transfer intention with the iterior at his photograph of the doesn't st driving horizontal could be doesn't st driving horizontal commands."	identify themselves they were wearing as briefly talked to ten consent to see and Chipotle unificate, another office fic stops and other she needed from ally, and he had to/video gallery. I at Fairview and ing outside and take and giggles." I do "that posting some when he saw to the sa	olice, drop the recognizable to by officers on arch his vehicle form for work the er on scene er calls and takes om his car I asked no pictures or He had several Curtis around 4:06 alking to some He likes to see who stuff" when I this police activity
processed. I con	a on foot and was tacted BPD Detect of their risk ma	ctive Jagosh a	about the dam	nages to ve	ter the scene was chicle, and he sent
Interview with	witness	<u>:</u>			
(Audio uploaded	to evidence.com) I learned th	ere was a wit	tness in the reside	nce at N. 19th
Officer(s) Reporting CHERIE TUCKER	Âda No. 4255				
	Ada No Approved E 5176 08/02/20				

				RD	: 12	DR# 2023-7087
1. Incident Topic AGENCY ASSIST CITF		<u>2. S</u>	ubject/Victim's Nam	<u>ie</u>		
3. Address		<u>'</u>		4. Phone		
N 10TH ST / W WASHIN <u>5. Date Occurred</u> 07/26/2023	6. Time Occured 22:25	7. Route To	File		8. Divisi	on PERSON CRIMES
sign, pull through police officers in see one police officers in see one police officers the officer and su hit right away. Tofficers grouped said, "they car moved forward police K9 was broken to the way the seemed to way the suspect where the seemed to who coming from the suspect as being if from the officer's brother during the photos or video of the seemed to who coming the photos of the seemed to who coming the phot	invited he was in the barnetal. He looked rifle which he had cribe the male's was ne back to the wing a white car pulling the area and the affect with a pistoler and he heard a spect firing upon the suspect ran area up in different area were standing the real towards the area hought up to the scenario and the suspect where officially a hoodie or lead to use it. It was holding the graph it around and suspect's weapon in a stream of short in the incident and the standard to the suspect of the incident and the shooting (at 10: of the incident and the stream of short in the shooting (at 10: of the incident and the shooting (at 10: of the	ted Detect athroom to doutside a la pointed un grapon as a ndow to lo up and parand then to armed subjurst of guand the ceas behind ere forever tea where the describer on a least render to see fitting as well as as well as the does not he does not h	ive Neumann abonight when he and saw a male up in the air. In machine gun ook. At that poor, and an unmurn it's headlighted walking bathe armed subjunfire (several r. Neither the corner, and then vehicles. Then and he did not the suspect had eash, and then red aid to the subject g sweatshirt. The 'cavalier' with what he means and shots after and talked to him at have camerated by the officer's. It is weapon was a nal shots after and talked to him at have camerated by the officer's and talked to him at hot have camerated by the officer's and talked to him at have a subject to the officer's and talked to him at have a subject to the officer's and talked to him at have a subject to the officer's and talked to him at have a subject to the officer's and talked to him at have a subject to the officer's and talked to him	and myself in the heard a noise walking down said he's with a clip. It with a clip. It with a clip. It with a clip in the didn't arked police hts on. It will be the shots) which officer or the heard in there was a sot see the sustant been] with officer or the heard in there was a sot see the sustant been] with officer or the heard in the K9 drug uspect, who as a male, as he suspect whis weapon, and by that, are he shot to He could definitely as on his property in this incut definitely for the heard in the short pause in on Face Times on his property in this incut definitely.	side as se which the west suspendents as not which ad he so wards finitely the great t	ch sounded like middle of his uniliar with guns, and back to the earmed subject rive up to the stop saw several was able to aspect turned lieved was both ect seemed to be shots and saw pause, which merge. A police is behind it. A spect by the lower thought was height, someone he is aid it was the sthe police officer by see gunfire the the days and the state of the police officer in the could not take. He could not commands being
	4255	ate				
	da No Approved Da 5176 08/02/202					

		Supplem	ientai Keport		
				RD: 12	DR# 2023-7087
1. Incident Topic		2. Sub	oject/Victim's Name		
AGENCY ASSIST					
CITF			la Di-		
3. Address N 10TH ST / W WASHIN	GTON ST. BOISE		4. Pho	<u>one</u>	
5. Date Occurred	6. Time Occured	7. Route To		8. Divi	sion
07/26/2023	22:25		File		PERSON CRIMES
officers wearing u	uniforms. He did	not call 911	l as he saw the po	lice were alre	eady on scene.
between his front was damage on h	door and his dining it is siding just below the house. His v	ng room. We where wehicle is a	had been stand	ked outside the ding. The str	the hallway ne residence, there rike did not appear the street; he was
Attachments:					
Written statement					
Audios:					
I used Axon Capt evidence.com and			of the interviews at 23-007087.	nd uploaded	the audio to
Disposition:					
Route with report					
"I certify (or declare) unde	r penalty of perjury pursua	ant to the law of t	the State of Idaho that the f	foregoing be true a	nd correct"
(Date of Affirmation)				(Officer's Signatu	re)
08/02/2023				Mox	

BPD-6-DP

	Ada County Sheriff's Department
Name_	Boise Police Department
Date of Birth	
Address	STANDARD STATEMENT FORM
City/State/Zip	
Home Phone	D.R. No. <u>ACS 23-007087</u>
Work Address	Date 7/27/23
If student, name of school N/A	Time
on wednesday July 46,2023 I was In when I heard pfficers from Boz to put his hands up and to drop Say that he's Running And at stop and Raise his weapon tou Shots Ring out and I craw The Passenger Dook And Stauthe gan fire Stopped. I Also ground By my car and I got And Ran to Adiffernt spot to get down on the Ground me to talk to me.	words officers. Then I heard wed out of my car and closed yed on the Ground until heard Bullets hitting the up from where I was at t when Officers told me
, have and I know the same to be a true statement as given by me. I have	ve read the above statement consisting of pages, ave initialed all mistakes noticed by me.
Witnessed By A Louis	
Detalker	
(Signature)	2/14/03 (Signature)
(Signature)	-// J-0/ J)

			RD: 12	DR# 2023-7087
1. Incident Topic		2. Subject/Victim's Nar	<u>ne</u>	
AGENCY ASSIST				
CITF				
3. Address			4. Phone	
N 10TH ST / W WASHING	GTON ST , BOISE			
5. Date Occurred	6. Time Occured	7. Route To	8. Div	<u>vision</u>
07/26/2023	22:25	File		PERSON CRIMES
Narrative				
Uploaded scene p	hotographs. Repo	ort to follow will be uploa	aded in Support D	ocs tab.
"I certify (or declare) under	r penalty of perjury pursua	nt to the law of the State of Idaho t	hat the foregoing be true	and correct"
(Date of Affirmation)			(Officer's Signat	ure)
07/28/2023			Herb C	myl

5402

Approved Date 08/10/2023 14:31

			RD:	12	DR# 2023-7087
1. Incident Topic		2. Subject/Victim's Nam	<u>e</u>		
AGENCY ASSIST					
CITF					
3. Address		·	4. Phone		
N 10TH ST / W WASHING	STON ST , BOISE				
5. Date Occurred	6. Time Occured	7. Route To	8	. Divisio	<u>on</u>
07/26/2023	22:25	File		Р	ERSON CRIMES

Narrative	
. ·	

Narrative:

On 07/28/2023, I was asked to assist in an investigation as a member of the Ada County Critical Incident Task Force (CITF). My current appointment is as a Major Crimes Detective in the Criminal Investigations Division (CID) at the Ada County Sheriff's Office. I was asked to conduct an interview with Officer Craig Sousa. The date, time, and location of said interview was set and later provided to me.

On 08/02/2023 at approximately 1030 hours, I interviewed Officer Sousa at the Strindberg & Scholnick Law Office located at 1516 W Hays Street in Boise, Idaho. I recorded our conversation on an audio recorder. I have added the audio recording to this report in the attachments. The following is a summary of our conversation. The information may not be listed in the order presented or exactly as stated but listed and documented for the ease and understanding of the reader. For specific details refer to the recordings of the interview.

Prior to the interview, I was told Officer Sousa's attorney, Chad Johnson, requested Officer Sousa have an opportunity to review his On Body Video (OBV) that was captured during the incident. After an initial meeting with Officer Sousa and Johnson, I provided a copy of the OBV. Officer Sousa and Johnson left the room to review the OBV and returned a short time later.

I introduced myself followed by Detective Schofner and Detective Miraglia. Detectives Schofner and Miraglia are Detectives for the Boise Police Department (BPD) and were sitting in on the interview as representatives for BPD.

I explained the interview would be recorded and it was part of a criminal investigation. I explained to Officer Sousa he was not required to talk to me and asked if he understood. Officer Sousa verbally acknowledged he understood.

I started by asking Officer Sousa to provide his full name, rank, badge number, radio designator and vehicle number. Officer Sousa told me the following in summary:

Officer Sousa is 26 years old, is currently assigned to the Patrol Division at BPD and his badge number is 995. Officer Sousa's radio designator was #2662 and his vehicle designator was

Admin			
Officer(s) Reporting	Ada No.		
CASEY BRYANT	5530		
Approved Supervisor	Ada No	Approved Date	
CRAIG DURRELL	4205	08/10/2023 15:06	

					RD: 12	DR# 2023-7087	
1. Incident Topic			2. Subject/Victim's Name	2			
AGENCY ASSIST							
CITF							
3. Address				4. Phone			
N 10TH ST / W WASHIN	GTON ST , BOISE						
5. Date Occurred	6. Time Occured	7. Route	<u>: To</u>		8. Div	<u>ision</u>	
07/26/2023	22:25		File			PERSON CRIMES	

vehicle 410. Officer Sousa was hired at BPD in March of 2020 and had no prior law enforcement experience. His work schedule at the time of the incident was

Officer Sousa completed a 22-week patrol academy at BPD, followed by a 14-week training program and has an Intermediate POST (Peace Officer Standards and Training) certificate. Since being employed at BPD, Officer Sousa has been in numerous yearly trainings provided by BPD and other trainings he has sought out himself. Officer Sousa has a patrol rifle and a 40mm assigned to him.

The firearm Officer Sousa used during the incident was a 223 caliber, FN, AR-15 short barrel rifle with a black finish. The only modification to the rifle is a department issued red dot optic. Officer Sousa didn't know what brand of ammo he used but he stated that it and the rifle are department issued. Officer Sousa had 28 rounds in the rifle at the time of the incident and does not load the firearm any specific way.

On the night of the incident Officer Sousa was wearing a standard issue, class C BPD uniform which consists of blue tactical pants, blue under shirt with BPD patches on both shoulders, an outer-carrier vest with the words Boise Police on the back and a BPD badge on the front, a name tag and a velcro badge that says Police on it. Additionally, Officer Sousa was wearing a duty belt.

The vehicle Officer Sousa was driving was a marked BPD patrol vehicle. The vehicle is marked with the words Boise Police Department on both sides and the back of the vehicle with overhead emergency lights mounted to the top.

Events That Occurred Prior To The Incident

Officer Sousa was typing reports when he noticed Officer Lee was assigned to a "Crisis Call." Officer Sousa read the call notes and learned the calling party claimed there were people on his roof, he was possibly being brain washed and that there were weapons in the home. Officer Sousa was monitoring radio traffic but wasn't focused on the traffic for that call at that time because he was focused on typing his report and he was not familiar with any similar calls in that area.

Admin			
Officer(s) Reporting	Ada No.		
CASEY BRYANT	5530		
Approved Supervisor	Ada No	Approved Date	
CRAIG DURRELL	4205	08/10/2023 15:06	

				RD:	12 DR#	2023-7087
1. Incident Topic		2. Subje	ect/Victim's Name			
AGENCY ASSIST						
CITF						
3. Address			4. Pho	<u>one</u>		
N 10TH ST / W WASHI	NGTON ST , BOISE					
5. Date Occurred	6. Time Occured	7. Route To		8.	Division	
07/26/2023	22:25		File		PERS	ON CRIMES

Officer Sousa's Description of The Incident in Detail

While typing reports he heard Officer Lee requested a Code-3 response of multiple officers for a subject that was actively shooting in a neighborhood. Officer Sousa didn't have a lot of further information about the incident. His thoughts were that Officer Lee was on-scene and the subject could possibly be barricaded in a structure, or out walking around the neighborhood and that it was possible Officer Lee could be actively engaged with him. Officer Sousa arrived at the same time as Officer Dance and parked near the intersection of N 21st Street and W Ellis Avenue. From their vehicles, Officers Sousa and Dance walked east on W Ellis Avenue, towards the call address. Officer Sousa could see another team of 3 officers in front of him, staged behind a fence, facing north. The 3 officers were, Officer Lee, Officer Kingland, and possibly Officer Howarth.

As Officer Sousa approached the other officers, he heard Officer Pollard notify resources on the radio, that he had the suspect located at 19th and Resseguie. Officer Pollard also notified resources he had the suspect "proned-out" and that the subject had an AK-47 style rifle in his possession when Officer Pollard first contacted him.

Officer Sousa and the other officers started towards the intersection of W Resseguie Street and N 19th Street. As they approached the intersection, Officer Sousa could hear verbal commands being given. Officers were telling the subject to "stop" then Officer Sousa heard what sounded like rattling of equipment on duty gear which Officer Sousa interpreted as officers getting into a foot pursuit with the subject. Officer Sousa started running towards the sounds and shortly after, heard an exchange of gunfire which he thought sounded like two distinct different calibers, specifically shots from a rifle and from a handgun. This exchange of gunfire lasted longer than Officer Sousa expected it to, and he figured that meant the suspect was actively shooting back at officers.

Once Officer Sousa got closer to the scene, he noticed Officer Pollard and ran to his position. He could see the subject laying in the road near the intersection of 19th and Washington. The subject was laying on the road but still had possession of the rifle which was positioned on top of the subject's chest. Officer Sousa could see the subject attempting to pull the firearm up. Officer Sousa gave the subject a command to "Drop the gun." After giving the command the subject again attempted to pull the gun up and Officer Sousa shot one time at the subject.

Admin		
Officer(s) Reporting	Ada No.	
CASEY BRYANT	5530	
Approved Supervisor	Ada No	Approved Date
CRAIG DURRELL	4205	08/10/2023 15:06

				ı	RD: 12	DR# 2023-7087	
1. Incident Topic			2. Subject/Victim's Name	2			
AGENCY ASSIST							
CITF							
3. Address				4. Phone			
N 10TH ST / W WASHING	GTON ST , BOISE						
5. Date Occurred	6. Time Occured	7. Route	<u>: To</u>		8. Div	<u>vision</u>	
07/26/2023	22:25		File			PERSON CRIMES	

After Officer Sousa fired that round, he took a small pause to see if the shot was effective at stopping the threat. A short time later, Officer Sousa heard two gunshots and saw the muzzle flash of two rounds exiting the suspect's rifle. Officer Sousa fired two more rounds at that time then the scene went "stagnant."

Officer Sousa noticed Sergeant Pietrzak near a house with limited cover, so Officer Sousa moved towards him to provide long range cover with his rifle. While Sergeant Pietrzak and Officer Sousa watched the subject from that position and a team of officers were assembled to take the subject into custody. After that team was assembled, Officer Sousa and Sergeant Pietrzak, moved to their right where they had better cover behind a vehicle and Officer Sousa was relieved from the scene shortly after.

At this point, Officer Sousa added, as he was first approaching Officer Pollard, he knew there were officers to their right but didn't know exactly where they were. When the subject was lifting his rifle up, Officer Sousa thought the other officers would be down range from the subject's rifle.

I asked Officer Sousa to describe what he meant when he said the subject was pulling the gun up and if he could tell, what direction the rifle was pointed. Officer Sousa wasn't sure initially which direction the rifle was pointed but he thought it was pointed towards the west. Officer Sousa told me the subject was laying on his back with the rifle laying across his chest. He demonstrated with both hands, lifting the rifle up and towards the subject's head. Because Officer Sousa used both hands when he demonstrated this, I asked him if the subject had both of his hands on the rifle. Officer Sousa told me he did. It wasn't until Officer Sousa saw the two muzzle flashes from the subject's rifle when he knew for sure the rifle was pointed towards the west.

I asked Officer Sousa if he made any verbal commands other than what he had already told us. He said he told the subject to "drop the gun" one time. Officer Sousa heard other officers tell the subject to drop the gun as well, but he wasn't sure which officers those commands came from. When Officer Sousa gave the command, he delivered it loud and clear.

I asked Officer Sousa to list the officers he was aware of that were on the scene. Officer Dance, Officer Kingland, Officer Lee, Officer Howarth, Officer Pollard, Sergeant Pietrzak were the officers he was aware of being on scene at the moment of the shooting. He later found out the

Admin			
Officer(s) Reporting	Ada No.		
CASEY BRYANT	5530		
Approved Supervisor	Ada No	Approved Date	
CRAIG DURRELL	4205	08/10/2023 15:06	

				R	D: 12	DR# 2023-7087	
1. Incident Topic			2. Subject/Victim's Name	2			
AGENCY ASSIST							
CITF							
3. Address				4. Phone			
N 10TH ST / W WASHING	STON ST , BOISE						
5. Date Occurred	6. Time Occured	7. Route	<u>: To</u>		8. Divisi	<u>on</u>	
07/26/2023	22:25		File			PERSON CRIMES	

officers to his right were Sergeant Rush, Officer Fiddler and Officer Barber was the officer that relieved Officer Sousa from his position.

Crimes Committed Prior To The Use of Deadly Force

I asked Officer Sousa what crimes had been committed prior to the use of deadly force.

Officer Sousa told me at the beginning of the incident the subject had been shooting rounds in the neighborhood and said that would constitute Unlawful Discharge of a Firearm. Once Officer Pollard updated units that the subject was in a different location, Officer Sousa thought the subject may have been shooting into occupied dwellings. Once the shooting started after officers arrived on scene, Officer Sousa thought there was at least an Aggravated Assault and if someone would have been hit, it would have been an Aggravated Battery.

Officer Sousa was not aware of any similar crimes in this area occurring prior to this incident nor did he know the suspect prior to the incident.

I asked Officer Sousa to identify the things that made him feel threatened. Officer Sousa's initial fears were due to the suspect firing rounds from his residence and the information about the mental health issues added more concern. Officer Sousa's fears were furthered with the suspect moving through the neighborhood and then when the subject was shooting at officers. Officer Sousa's concern was for officers and citizens in the area and in their homes.

I asked Officer Sousa how many times he shot and his location when he fired those rounds. He told me he shot a total of 3 times. Those rounds he fired were from behind a vehicle on the east side of 19th.

Officer Sousa did not do anything to accidently or purposefully to alter the scene.

I asked Officer Sousa about the lighting and weather conditions during the incident. Officer Sousa told me the area was pretty dark when he first arrived on scene which made it difficult to locate other officers. The intersection of 19th and Washington had more light and Officer Sousa thought there may have been a street light at that intersection. The weather at the time of the incident was warm and clear.

I asked Officer Sousa if the suspect could have given up or stopped the incident at any time

Admin			
Officer(s) Reporting	Ada No.		
CASEY BRYANT	5530		
Approved Supervisor	Ada No	Approved Date	
CRAIG DURRELL	4205	08/10/2023 15:06	

				RI	D: 12	DR# 2023-7087
1. Incident Topic			2. Subject/Victim's Name	<u>e</u>		
AGENCY ASSIST						
CITF						
3. Address				4. Phone		
N 10TH ST / W WASHING	TON ST , BOISE					
5. Date Occurred	6. Time Occured	7. Route	<u>: To</u>		8. Divisi	<u>on</u>
07/26/2023	22:25		File			PERSON CRIMES

prior to the use of deadly force.

Officer Sousa told me he believed so. Officer Sousa was under the understanding that at one point, Officer Pollard had the suspect "proned-out" and was compliant at one time of the incident. Due to the radio traffic from Officer Pollard, the sound of a foot pursuit followed by a shootout, he believed the suspect had given up then was actively fleeing and resisting commands from officers.

I asked Officer Sousa if he remembered hearing any radio updates while he was responding to the location of the initial call. He told me there was very minimal radio traffic while he was responding and explained that increased his concern.

I asked Officer Sousa when he learned the suspect had a rifle. He told me he had read in the call notes the suspect had access to weapons in the residence and learned he had a rifle just after arriving on scene when Officer Pollard put that update out on the radio. Officer Sousa explained his concern was greater after learning the suspect had a rifle.

I asked Detective Miraglia if he had any clarifying question to ask.

Detective Miraglia asked Officer Sousa if the knowledge of the suspect having a rifle was the reason he retrieved his rifle once on scene. Officer Sousa said he retrieved his rifle due to the nature of the call and that he believed he was responding to an active shooter.

Detective Miraglia asked Officer Sousa how the suspect was laying on the ground and what was in the background of the area where the suspect was pointing his rifle. Officer Sousa said the suspect was lying on the road, on his back. Other than officers, there were houses which Officer Sousa assumed were occupied, in the background of where the suspect was aiming his firearm.

Detective Miraglia asked Officer Sousa about the timing of the first time he shot towards the suspect. Officer Sousa said the suspect was down in the street attempting to lift up his rifle.

I asked Officer Sousa if he was aware of any citizens at the scene during the incident. He said initially he wasn't aware of anyone else at the scene but after a short time after the shooting stopped, he became aware of an individual in the distance behind where the subject was and then at one point a vehicle drove through the scene.

Admin			
Officer(s) Reporting	Ada No.		
CASEY BRYANT	5530		
Approved Supervisor	Ada No	Approved Date	
CRAIG DURRELL	4205	08/10/2023 15:06	

				RI	D: 12	DR# 2023-7087
1. Incident Topic			2. Subject/Victim's Name	<u>e</u>		
AGENCY ASSIST						
CITF						
3. Address				4. Phone		
N 10TH ST / W WASHING	TON ST , BOISE					
5. Date Occurred	6. Time Occured	7. Route	<u>: To</u>		8. Divisi	<u>on</u>
07/26/2023	22:25		File			PERSON CRIMES

I then asked Officer Sousa's attorney (Johnson) if he had any questions, which he did.

Johnson asked Officer Sousa if he shot all his rounds from the same location. Officer Sousa said, "Yes."

Johnson asked Officer Sousa about the sequence of events surrounding his three shots. Officer Sousa confirmed the suspect was on the ground and Officer Sousa shot one round after the suspect attempted to lift the firearm up then shot two more rounds after the suspect shot two rounds and Officer Sousa saw the muzzle flashes from the suspect's rifle.

Johnson asked Officer Sousa when he told the suspect to drop the gun. Officer Sousa said he gave that command shortly after arriving on scene, before firing the first time.

Johnson asked Officer Sousa if the suspect had dropped his gun and put his hands in the air, would he (Officer Sousa) still have fired those shots. Officer Sousa replied, "No. If he was being compliant and the gun was away from him, no."

Johnson asked Officer Sousa if the suspect could have given up at that point and Officer Sousa said he could have.

This concluded the interview.

On 08/09/2023, I sent Johnson a copy of my narrative to review. After reviewing my narrative, Johnson sent me an email informing me he did not have any requests for additions, changes or clarifications to the narrative.

Attachments:

-Audio recording of Officer Sousa Interview

Disposition:

-Route with original

		• •	•	RD:	12	DR# 2023-7087
1. Incident Topic AGENCY ASSIST CITF		2. Subject	t/Victim's Name			
3. Address N 10TH ST / W WASHING	STON ST , BOISE		4	1. Phone		
<u>5. Date Occurred</u> 07/26/2023	6. Time Occured 22:25	7. Route To	File		8. Divi	sion PERSON CRIMES
"I certify (or declare) under	r penalty of periury pursuar	at to the law of the S	State of Idaho that	the foregoing be	true ar	nd correct"
roorary (or acolare) andor	politicy of polytry purout	ic to the law of the c	rate of faulte that	the fologoing bo	u do di	
(Date of Affirmation)				(Officer's S	ignatu	re)
08/10/2023				<u>C.</u> F) Jrozy	ant

 Admin
 Ada No.

 CASEY BRYANT
 5530

 Approved Supervisor
 Ada No.

 CRAIG DURRELL
 4205

					RD:	12	DR#	2023-7087
1. Incident Topic			2. Subject/Victim's Nan	<u>1e</u>				
AGENCY ASSIST								
CITF								
3. Address				4. Phone				
N 10TH ST / W WASHIN	GTON ST , BOISE							
5. Date Occurred	6. Time Occured	7. Route	<u>: To</u>		8	. Divisi	<u>on</u>	
07/26/2023	22:25		File			P	ROPE	RTY CRIMES

Narrative Summary of First Contact:

On July 26, 2023 at 2318 hours, I received a text message and email from Lieutenant Brent Klimke stating the Boise Police Department (BPD) was involved in a shooting. The Critical Incident Task Force (CITF) was activated to conduct an investigation. The lead investigating agency was the Garden City Police Department (GCPD), and the CITF command post was at GCPD. The GCPD was located at 301 E. 50th St, Garden City, Idaho. The email stated CITF sergeants of their respective agencies would assign detectives as needed.

I received a phone call from Detective Sergeant William Weires at 2340 hours. Sergeant Weires asked that I respond to the was located at a bout 0040 hours on 7/27/2023. I was assigned to the First Contact Team with detectives from other agencies, and we staged in Cother members of the First Contact Team included Detective Matthew Buie (ACSO), Detective Matt Canfield (BPD), Detective Mike Miraglia (BPD), Detective Isaiah Wear (MPD), and Detective Ken Caygle (MPD). Detective Buie was the First Contact Investigator lead. My primary assignment was to photograph the officers, and then assist as needed.

Detective Buie notified me there were six involved officers and one involved-witness officer. Each officer was separated into (7 total). We were instructed that we would be collecting the firearms that were fired during the incident, to include the magazines and ammunition. However, we would not be collecting other equipment or uniforms unless necessary for evidentiary value such as blood or biological transfer. Detective Wear and his team met with Officer Pollard, and seized Officer Pollard's firearm. Detectives Wear, Miraglia, and Caygle then remained in the first contact and began to process the items that were seized from officers.

At 0050 hours, we met with Sgt. Jason Pietrzak in Sgt. Pietrzak said he did not have any blood or biological transfer on his uniform. I photographed Sgt. Pietrzak, and didn't see any blood or biological transfer. I photographed Sgt. Pietrzak's Glock duty weapon. I also photographed the magazine that was in his duty weapon, and the round that was

		_	
Admin			
Officer(s) Reporting	Ada No.		
ROBERT TREJO	4904		
Approved Supervisor	Ada No	Approved Date	
Sgt. CHRISTOPHER	4957	08/14/2023 15:28	
BONES			

		Sup	plemental Report			
				RE): 12	DR# 2023-7087
1. Incident Topic AGENCY ASSIST			2. Subject/Victim's Name	2		
CITF						
3. Address	CTON ST. DOISE			4. Phone		
N 10TH ST / W WASHING 5. Date Occurred	6. Time Occured	7. Route	е То		8. Divis	sion
07/26/2023	22:25		File			PROPERTY CRIMES
Wesson five shot	revolver. We che he cyl <u>inder. We</u> s	cked t	up weapon on his he backup weapon one loaded handgu	, and all fiv	e rou	nds were
said he had blood Officer Howarth's photographed Offi Officer Howarth's	on his right inner stated there may be icer Howarth and it hand it has hand it hand it hand it has hand it had hand it had hand it hand it had hand it had hand it hand it had hand had hand had hand had hand had had had had had had had had had ha	foreant bloo his du nad a f	ficer Jonathon How m, but it was wash d on his uniform p ty weapon, which full magazine (17 r had two fully load	ned off whil ant legs, bu was a Gloc ounds) with	t I did k 17. n one	ln't see any. I We checked round in the
didn't see any blo I also photographe handgun. Sgt. Ru	od or biological tred his FN15 rifle. sh's handgun had l. He also had had	cansfer Sgt. I a full d two	rk Rush in T. I photographed I Rush stated he fired magazine (17 roun fully loaded spare .	his handgur d his rifle, b nds) with or	n, which which which which which which which will be now the manner of t	ch was a Glock 17 didn't fire his nd in the chamber
	see any biologica	l trans	Dominic Rogers in sfer on his uniform		_	
Sousa. No blood duty handgun. I a not his handgun. with one round in	or biological trans also photographed We checked Office the chamber for 1	sfer wa his Flacer Sou 8 rou	Craig Sousa in as seen on his unife N15 rifle. Officer usa's handgun, and total. He also led the rifle, and it was	orm. I phot Sousa state d it had a fu had had two	ograped he fall mag	hed his Glock 17 fired his rifle, but gazine (17 rounds)
Fiddler and didn't			Chase Fiddler in sfer on his uniform		_	
Admin						

Admin	
Officer(s) Reporting	Ada No.
ROBERT TREJO	4904
Approved Supervisor	Ada No
Sgt. CHRISTOPHER	4957
BONES	

		Supplem	entai Neport		
				RD: 12	DR# 2023-7087
1. Incident Topic AGENCY ASSIST		2. Sub	oject/Victim's Name		
CITF					
3. Address N 10TH ST / W WASHING	STON ST. BOISE		<u>4. I</u>	<u>Phone</u>	
	6. Time Occured	7. Route To		8. Divi	sion
07/26/2023	22:25		File		PROPERTY CRIMES
spare magazines,	and the seized iter	ms were tal	cen to		
I assisted th	e First Contact Te	eam with tr	ansferring all se	ized items to D	Detective Buie's
vehicle. The iten			_		
			•	•	ms remained in the
			0 0	•	
custody of Detect	ive J. Brumbaugh	with the G	arden City Polic	e Department.	
Attachments:					
Photos					
Disposition:					
Route with CITF	Investigation				
"I certify (or declare) under	penalty of perjury pursua	nt to the law of t	he State of Idaho that th	e foregoing be true a	nd correct"
(Date of Affirmation)				(Officer's Signatu	ire)

08/10/2023

		Japp.	omoniai Noport		
				RD: 12	DR# 2023-7087
1. Incident Topic		2.	Subject/Victim's Name		
AGENCY ASSIST CITF					
3. Address			4. Phone		
N 10TH ST / W WASHIN					
5. Date Occurred	6. Time Occured	7. Route To		8. Divi	
07/26/2023	22:25		File		PERSON CRIMES
Narrative					
Narrative:					
See supporting do	ocuments for ren	ort.			
z o o supportung un					
Attachments:					
Photography					
Disposition:					
<u>Disposition</u> .					
"I certify (or declare) unde	er penalty of perjury purs	suant to the law	of the State of Idaho that the forego	oing be true ar	nd correct"
(Date of Affirmation)			(Offi	icer's Signatu	re)
08/02/2023			<u></u>		
				yobeth Heinh	

Officer(s) Reporting Ada No.

ELIZABETH HERINK 5460
Approved Supervisor Ada No

Approved Supervisor Ada No
KAYLA BROWN 5402

			RD:	12	DR# 2023-7087	
1. Incident Topic		2. Subject/Victim's Name				
AGENCY ASSIST						
CITF						
3. Address			4. Phone			
N 10TH ST / W WASHING	STON ST , BOISE					
5. Date Occurred	6. Time Occured	7. Route To	8	3. Divisi	<u>on</u>	
07/26/2023	22:25	File		F	PERSON CRIMES	

Narrative	

Narrative:

On 07/28/2023, I was asked to assist in an investigation as a member of the Ada County Critical Incident Task Force (CITF). My current appointment is as a Major Crimes Detective in the Criminal Investigations Division (CID) at the Ada County Sheriff's Office. I was asked to conduct an interview with Sergeant Kirk Rush. The date, time, and location of said interview was set and later provided to me.

On 08/02/2023 at approximately 0900 hours, I interviewed Sergeant Rush at the Strindberg & Scholnick Law Office located at 1516 W Hays Street in Boise, Idaho. I recorded our conversation on an audio recorder. I have added the audio recording to this report in the attachments. The following is a summary of our conversation. The information may not be listed in the order presented or exactly as stated but listed and documented for the ease and understanding of the reader. For specific details refer to the recordings of the interview.

Prior to the interview, I was told Sergeant Rush's attorney, Guy Hallam Jr., requested Sergeant Rush have an opportunity to review his On Body Video (OBV) that was captured during the incident. After an initial meeting with Sergeant Rush and Hallam, I provided a copy of the OBV. Sergeant Rush and Hallam left the room to review the OBV and returned a short time later.

I introduced myself followed by Detective Shofner and Detective Miraglia. Detectives Shofner and Miraglia are Detectives for the Boise Police Department (BPD) and were sitting in on the interview as representatives for BPD.

I explained the interview would be recorded and it was part of a criminal investigation. I explained to Sergeant Rush he was not required to talk to me and asked if he understood. Sergeant Rush verbally acknowledged he understood.

I started by asking Sergeant Rush to provide his full name, rank, badge number, radio designator and vehicle number. Sergeant Rush told me the following in summary:

Sergeant Rush's full name is, Kirk Rush and he is 48 years old. Sergeant Rush was the Acting Watch Commander on the night of the incident. The vehicle Sergeant Rush was assigned on the

Admin			
Officer(s) Reporting	Ada No.		
CASEY BRYANT	5530		
Approved Supervisor	Ada No	Approved Date	
WILLIAM WEIRES	5176	09/19/2023 10:47	

					RD: 12	DR# 2023-7087	
1. Incident Topic			2. Subject/Victim's Name	<u>e</u>			
AGENCY ASSIST							
CITF							
3. Address				4. Phone			
N 10TH ST / W WASHING	STON ST , BOISE						
5. Date Occurred	6. Time Occured	7. Route	<u>To</u>		8. Divisi	<u>on</u>	
07/26/2023	22:25		File			PERSON CRIMES	

night of the incident was vehicle #199, which is an unmarked police vehicle equipped with emergency lights and sirens. Sergeant Rush's radio designator was #1001. Sergeant Rush was hired at BPD in December of 2004. He did not have any prior law enforcement experience when he was hired by BPD. Sergeant Rush was

Sergeant Rush is POST (Peace Officer Standards and Training) certified, has had numerous trainings through BPD over his time with them and supervises the K9 unit.

The firearm Sergeant Rush used during the incident was a 223 caliber, FN, AR-15 rifle with a black finish. Additions to the rifle were a zero-power red dot optic (unknown brand) and a weapon mounted light which Sergeant Rush never activated during the incident. Sergeant Rush did not know the type of ammunition used but both the ammunition and riffle were department issued. Sergeant Rush had either 28 or 27 rounds in the magazine that was used during the incident. He usually carries 28 rounds but a week or two prior to the incident, Sergeant Rush had his rifle out. Before putting his rifle away that day he ejected the round that he had previously chambered. Once Sergeant Rush ejects a round and it hits the ground, he does not put that specific round back in his magazine and he did not remember if he replaced that round or not.

On the night of the incident, Sergeant Rush was wearing a BPD uniform which includes, black boots, black or navy blue 5.11 pants, a short sleeve duty shirt, hat with BPD patch, hard badge, an American flag painted "Serving Since" pin, body camera and duty belt.

Events That Occurred Prior To The Incident

When the call originated Sergeant Rush was in Downtown Boise and wasn't assigned to the call but overheard some radio traffic from the call on what he believed was on a side channel. His initial understanding of the call was that the person of interest in the call was in some sort of crisis. When the call first came out, Sergeant Rush wasn't very concerned due to it sounding very similar to a lot of crisis type calls.

Eventually, Sergeant Rush heard radio traffic stating the individual was firing shots and requested a "Code 3" response of additional officers. Sergeant Rush wasn't sure if this radio traffic was on a side channel or on Boise's primary channel. At the time the other officer

Admin			
Officer(s) Reporting	Ada No.		
CASEY BRYANT	5530		
Approved Supervisor	Ada No	Approved Date	
WILLIAM WEIRES	5176	09/19/2023 10:47	

					RD: 12	DR# 2023-7087	
1. Incident Topic			2. Subject/Victim's Name	2			
AGENCY ASSIST							
CITF							
3. Address				4. Phone			
N 10TH ST / W WASHING	GTON ST , BOISE						
5. Date Occurred	6. Time Occured	7. Route	<u>: To</u>		8. Divisi	<u>on</u>	
07/26/2023	22:25		File			PERSON CRIMES	

requested additional units, Sergeant Rush was somewhere near Idaho Street and 9th Street, which if fairly close to the location of the call.

Sergeant Rush's Description Of The Incident In Detail

After the request for additional officers, Sergeant Rush started responding to the location of the call. Sergeant Rush was traveling west on Idaho Street, then turned north on 13th Street before turning west onto State Street. At this time, he was "running a little hot" but not running code (lights and sirens). Sergeant Rush noticed another patrol vehicle near the Dutch Brother's coffee shop, traveling north with their lights and sirens engaged. Sergeant Rush said he followed this unit but also said he (Sergeant Rush) was traveling west after referencing the other unit was traveling north. After reviewing a map of the area and the rest of Sergeant Rush's explanation of the route he took, I believe both units were traveling west on State Street past the Dutch Brother's coffee shop, located at W State Street and N 18th Street.

Sergeant Rush had turned on his lights and sirens at this point. The unit Sergeant Rush was following went a little past 19th Street before stopping and backing up to 19th. Both units turned off their lights and sirens at this point and continued north on 19th Street. Once the two units turned north onto 19th street, they "blacked out" their vehicles meaning turned all lights off, including headlights. Just as Sergeant Rush passed through W Washington Street, he heard a shot and thought the suspect may have shot at his vehicle.

Sergeant Rush and the other vehicle pulled over and came to a stop on the west side of N 19th Street closer to the intersection of W Resseguie Street. When he parked his patrol vehicle, Sergeant Rush was afraid if he stayed in his vehicle, he was going to be killed in his vehicle, so he got out. He described the area as being very dark which gave him a very bad feeling because he didn't know where the suspect was at that time.

Sergeant Rush turned around and noticed the silhouette of someone walking down the middle of the road and holding a rifle up in the air. Sergeant Rush retrieved his rifle from inside his patrol vehicle and let the other officer know the suspect was behind them with a rifle. Sergeant Rush thought the other officer may have been Officer Pollard, but he wasn't sure.

The suspect set the rifle on the trunk of a sedan and Officer Pollard started giving the suspect verbal commands to walk towards them. The suspect took a few steps away from the vehicle he

Admin			
Officer(s) Reporting	Ada No.		
CASEY BRYANT	5530		
Approved Supervisor	Ada No	Approved Date	
WILLIAM WEIRES	5176	09/19/2023 10:47	

				Г	ND. 12	DR# 2023-7087	
1. Incident Topic			2. Subject/Victim's Name	1			
AGENCY ASSIST							
CITF							
3. Address				4. Phone			
N 10TH ST / W WASHING	GTON ST , BOISE						
5. Date Occurred	6. Time Occured	7. Route	<u>: To</u>		8. Divisio	<u>on</u>	
07/26/2023	22:25		File		l F	PERSON CRIMES	

had set the rifle on and was on his knees near an SUV parked on the side of the road. Officer Pollard and Sergeant Rush held their positions, waiting for other units to arrive. Eventually Sergeant Pietrzak arrived and was to Sergeant Rush's right, along with other officers but Sergeant Rush did not know who else was with Sergeant Pietrzak. After other officers arrived, Sergeant Rush mentioned they needed to advance and take the suspect into custody. Almost simultaneously, Sergeant Pietrzak expressed his concern that the suspect was going to try to leave if they didn't make a move soon.

At that time the suspect stood up and fled towards the vehicle where he had previously set down his rifle. At that point Sergeant Rush felt the suspect was a threat to the community and other officers because he believed the suspect had already shot at him. Sergeant Rush moved south on the west side of N 19th street and intended on shooting the suspect as the suspect accessed the rifle, to stop any further threat. Before Sergeant Rush could shoot, other officers moved in front of him, taking away the opportunity for a safe shot.

Sergeant Rush guess approximately 2 seconds passed before gunfire started. Sergeant Rush described it as a "shoot out." After the shooting started, Sergeant Rush crossed to the other side of the road to where Officer Fiddler was. Sergeant Rush said he thought he shot two times at this point but wasn't certain. Once Sergeant Rush arrived at Officer Fiddler's position, he could still hear sporadic gunfire from the suspect and officers on scene.

The suspect was still a threat, firing rounds, not obeying commands and not surrendering. The suspect was laying on the ground but still had possession of the rifle. The suspect was waving the rifle around and when Sergeant Rush saw the muzzle flash from the suspect's rifle, he again engaged the suspect, firing two more rounds. All gunfire stopped at this point.

Sergeant Rush took a long pause at this point and his attorney asked him to continue by explaining what his next steps were, through the end of the incident.

Approved Date **09/19/2023 10:47**

After the gunfire subsided, Sergeant Rush felt that the suspect was still a threat due to him being non-compliant and not knowing if the suspect was alive or dead. Sergeant Rush started moving officers to a certain location where a team could be assembled and a plan to safely take the suspect into custody was made. A K9 handler was requested to this location at this time to assist with taking the suspect into custody. Sergeant Rush explained it is common practice in situation similar to this, to use a K9 to move the suspect away from the firearm, which

Admin		
Officer(s) Reporting	Ada No.	
CASEY BRYANT	5530	
Approved Supervisor	Ada No	
WILLIAM WEIRES	5176	

					RD: 12	DR# 2023-7087	
1. Incident Topic			2. Subject/Victim's Name	2			
AGENCY ASSIST							
CITF							
3. Address				4. Phone			
N 10TH ST / W WASHING	GTON ST , BOISE						
5. Date Occurred	6. Time Occured	7. Route	<u>: To</u>		8. Divisi	<u>on</u>	
07/26/2023	22:25		File			PERSON CRIMES	

simultaneously gives officers a better idea of the condition of the suspect. Officer Miller took over this part and supervised the K9 deployment and the deployment of a 40mm round. After the K9 deployment and the suspect was taken into custody, life saving measures were started by officers.

Sergeant Rush also requested a team be put together to check for any injured officers or civilians in the area due to the large number of shots that were fired and because there had been so many officers on scene that no one really knew exactly who all was there so, accountability of officers would have been difficult without a thorough check.

Once the incident started to slow down, Sergeant Rush gathered all the involved shooters in one location. At that time, he had heard there may have been as many as 9 involved officers that shot. Sergeant Rush eventually identified all six (including himself) involved officers. Once these officers started getting their escorts, Sergeant Rush turned over Incident Command.

Verbal Commands

When the suspect stood up from his kneeling position and started towards the rifle, Sergeant Rush yelled, "No" repeatedly. After informing Officer Fiddler that the suspect still had his rifle, Sergeant Rush yelled at the suspect multiple times to "drop the gun" but the suspect never did. The commands Sergeant Rush gave the suspect were loud and stern.

I asked Sergeant Rush to identify the officers he knew was on scene. Sergeant Rush told me he was aware of Sergeant Pietrzak, Officer Pollard and Officer Fiddler were on scene. He knew there were other's but didn't know who, until much later in the incident.

Crimes Committed Prior To The Use Of Deadly Force

I asked Sergeant Rush what crimes had been committed prior to the use of deadly force.

Sergeant Rush believed the suspect had committed Aggravated Assault on Law Enforcement Officers with his rifle. Sergeant Rush explained there was a community caretaking element as well, stating they couldn't let the individual go around town, randomly firing rounds in neighborhoods which was Unlawful Discharge of a Firearm.

I asked Sergeant Rush if he was familiar with similar crimes, in that area and he told me he was not. Sergeant Rush also told me he wasn't aware of the suspect prior to the incident and still, on

Admin			
Officer(s) Reporting	Ada No.		
CASEY BRYANT	5530		
Approved Supervisor	Ada No	Approved Date	
WILLIAM WEIRES	5176	09/19/2023 10:47	

				KD	: 12	DR# 2023-7087
1. Incident Topic			2. Subject/Victim's Name	1		
AGENCY ASSIST						
CITF						
3. Address				4. Phone		
N 10TH ST / W WASHING	GTON ST , BOISE					
5. Date Occurred	6. Time Occured	7. Route	<u>: To</u>		8. Divisi	<u>on</u>
07/26/2023	22:25		File		F	PERSON CRIMES

the date of this interview, did not know the suspect's name.

I asked Sergeant Rush to explain what made him feel threatened.

He told me he felt threatened because the suspect was actively shooting at officers. I asked Sergeant Rush about something he had said earlier when he first arrived on scene. Sergeant Rush told me again, as he first arrived on scene, he heard a gunshot that he thought was at him and when he parked his vehicle, he thought he would be killed while sitting in his car.

I asked if he had concerns about citizens in the area as well. Sergeant Rush told me citizens in the area were a concern of his for the community caretaking aspect and in that specific area, there would have been occupants in all the surrounding dwellings.

I asked Sergeant Rush if he could tell me how many times he fired his weapon and where he was when he fired the rounds. He told me he thought he shot four or five times. Sergeant Rush believes he may have shot twice from the middle of the road as he crossed towards Officer Fiddler and two more after reaching Officer Fiddler's location.

Sergeant Rush did not do anything to accidently or purposefully alter the scene.

I asked Sergeant Rush about the lighting and weather conditions during the incident. He told me it was dark during the incident, but better lighting wouldn't have changed the situation. He described the area as "moderately light" and that it wasn't so dark you couldn't see what you were looking at. The weather during the incident was clear and calm.

I asked Sergeant Rush if the suspect could have given up or stopped the incident at any time prior to the use of deadly force.

Sergeant Rush told me he (the suspect) could have given up multiple times and that he even feigned giving up at one time when he put the rifle down and was on his knees.

I asked Detective Miraglia if he had any clarifying questions to ask.

Detective Miraglia referenced the part of the incident when Sergeant Rush had just arrived on scene, and parked after hearing the gunshot, before asking Sergeant Rush about when he first noticed the suspect and his proximity to the suspect when he first saw him. Sergeant Rush noticed the suspect walking down the road, shortly after exiting his vehicle and estimated the

Admin		
Officer(s) Reporting	Ada No.	
CASEY BRYANT	5530	
Approved Supervisor	Ada No	Approved Date
WILLIAM WEIRES	5176	09/19/2023 10:47

				RD	: 12	DR# 2023-7087
1. Incident Topic			2. Subject/Victim's Name			
AGENCY ASSIST						
CITF						
3. Address				4. Phone		
N 10TH ST / W WASHING	GTON ST , BOISE					
5. Date Occurred	6. Time Occured	7. Route	<u>: To</u>		8. Divisio	on_
07/26/2023	22:25		File		P	PERSON CRIMES

suspect was approximately 20-30 yards to the south. Detective Miraglia asked if that distance was within range of a rifle. Sergeant Rush confirmed it was and explained that was the reason he retrieved his rifle from his vehicle.

Detective Miraglia asked if Sergeant Rush identified himself as a law enforcement officer when they first noticed the suspect. Sergeant Rush could not recall.

After Detective Miraglia finished asking questions, I asked Sergeant Rush what his thought process was after realizing the suspect had a rifle. Sergeant Rush explained it raised his level of concern knowing the suspect had much more firepower than he had with his 9mm pistol and was the reason why he retrieved the rifle from his car.

I also asked Sergeant Rush about the body armor he was wearing. He told me he was wearing a ballistic vest but said he didn't think it was rated to stop a round from a rifle like the suspect had.

I then asked Sergeant Rush's attorney (Hallam) if he had any questions, which he did.

Hallam asked Sergeant Rush if he was aware the suspect had been firing rounds prior to him arriving on scene and if that was a part of his threat analysis. Sergeant Rush confirmed he was aware that the suspect had already fired multiple rounds in a neighborhood and because of that, they would have to deal with him immediately when they arrived.

Hallam asked Sergeant Rush about the suspect's possession of the firearm and threat. Sergeant Rush explained after feigning being compliant and retrieving the rifle, the suspect had physical possession of the rifle the entire time until he was separated from the rifle by the K9. Sergeant Rush also explained because the suspect had physical possession of the firearm, he was presenting a threat to officers and citizens that whole time.

Hallam reference Sergeant Rush and other officers completing a self-check after the shooting had stopped and asked Sergeant Rush why. Sergeant Rush explained the self-check was to make sure officers hadn't been struck by a round. He further explained it is possible, while in a shooting, people can be struck and not even know it. Sergeant Rush said the self-check was necessary because the suspect had been firing rounds towards officers.

Hallam confirmed with Sergeant Rush that because multiple rounds had been fired, this was

Admin			
Officer(s) Reporting	Ada No.		
CASEY BRYANT	5530		
Approved Supervisor	Ada No	Approved Date	
WILLIAM WEIRES	5176	09/19/2023 10:47	

				RD	: 12	DR# 2023-7087
1. Incident Topic		2. 9	Subject/Victim's Name			
AGENCY ASSIST						
CITF						
3. Address			4	1. Phone		
N 10TH ST / W WASHING	GTON ST , BOISE					
5. Date Occurred	6. Time Occured	7. Route To			8. Divisi	<u>on</u>
07/26/2023	22:25	File			ı	PERSON CRIMES

also the reason he put the team together to check for any injured citizens in the area. Sergeant Rush said it was.

I asked Sergeant Rush if he was aware of anyone else at the scene, other than officers. He told me he wasn't aware of anyone else at the scene during the incident but after the shooting had stopped, he became aware of a citizen that was in a yard very near the incident. Sergeant Rush didn't know when that individual had arrived or why but thought he was questioned sometime after the incident.

Before ending the interview, Hallam told us prior to the interview he and Sergeant Rush did watch Sergeant Rush's OBV but only watched it up until the shooting had stopped. They did not watch several minutes at the end of the video which would have captured the measures that were taken to take the suspect into custody.

This concluded our interview.

Attachments:

-Audio recording of Sergeant Rush Interview

<u>Disposition</u>:

-Route with original

"I certify (or declare) under penalty of perjury pursuant to the law of the State of Idaho that the foregoing be true and correct"

(Date of Affirmation)

(Officer's Signature)

09/19/2023

C. Breyant

Crime Scene Investigation Report

Ada County Sheriff's Office Forensic Lab 7200 Barrister Drive Boise, ID 83704



Case #: 23-007087

Outside Agency: Garden City Police 301 E. 50th St., Garden City, ID 83714

Agency Case #: 23-1433

Requested by: William P Weires	Victim:
Charge: OFFICER INV SHOOTING	Person Involved: Macey Juker

On Thursday, July 27th, 2023, at approximately 0050, Forensic Scientist H. Campbell and I arrived at the intersection of 19th Street and Washington streets as requested by Sgt. W. Weires to assist with processing a scene of an officer involved shooting involving the Boise Police Department. Garden City Police was the lead investigating agency and we arrived to assist with the crime scene. Other personnel present were L. Mitchell and S. Vargas from the Garden City Police Department. Upon arrival, we were briefed on the incident and conducted an initial walk-through of the scene. I assisted as Campbell took overall photographs of the nighttime scene and additional photographs with supplemental lighting. Vargas also took photographs of the scene.

Campbell and I assisted Mitchell and Vargas with searching for and marking evidence. S. Guess and E. Herink arrived later to assist in searching for additional evidence with a metal detector. Campbell and I also assisted with Mitchell with her collection of evidence. I assisted in taking notes for Mitchell and turned those notes over to her.

Collected evidence was properly secured and maintained by Mitchell of the Garden City Police. All photographs taken by Campbell were uploaded to the secure imaging system.

Campbell, Guess, and Herink remained on scene to document and process the surrounding area for bullet holes/defects. See Herink's report for details.

Notes:

This report does or may contain opinions and interpretations of the undersigned analyst based on the specific data. I declare under penalty of perjury and pursuant to the law of the state of Idaho that the foregoing is true and correct.

Case #: 23-007087

Page 2 of 2

Laurie J Kidwell, Forensic Scientist

Laurie Kedwell

Date of Report: August 23, 2023

Notes

This report does or may contain opinions and interpretations of the undersigned analyst based on the specific data. I declare under penalty of perjury and pursuant to the law of the state of Idaho that the foregoing is true and correct.

Case #: 23-007087

Crime Scene Investigation Report

Ada County Sheriff's Office Forensic Lab 7200 Barrister Drive Boise, ID 83704



Case #: 23-007087

Outside Agency: Garden City Police Department 301 E 50th St, Garden City, ID 83714

Agency Case # 23-1433

Requested by: Sgt. Weires	Victim(s):
Charge: Officer Involved Shooting	Person(s) Involved: Macey Juker

On 7/27/2023 at approximately 7:30 am, I arrived at N 20th Street as requested by Sgt Weires to assist with trajectory measurements at an officer-involved shooting. Other personnel present were Forensic Scientists Laurie Kidwell and Heather Campbell, Forensic Lab Manager Natasha Wheatley, Forensic Lab Quality Manager Stacy Guess, and Sgt. Jaymie Dozier with Garden City Police Department. Upon arrival, I was briefed on the incident and conducted an initial walk-through of the scene. The scene consisted of several addresses where projectiles and defects were located. Overall photographs were taken of the locations of the projectiles and defects.

The following areas and vehicles were visually examined for forensic evidence.

White Jeep located on 19th Street

Defects A-C were photographed. B-C were all located on the front passenger side. A sticker was placed on the flat tire on the rear driver-side tire. A possible defect was located on the rear side of the tire. Defect B was the only defect stable enough to hold a trajectory rod. The trajectory of the rod was from left to right and downward. The bullet path came into contact with the vehicle's battery and small fragments from the projectile were seen laying throughout the engine and around the battery. There was visible damage to the battery as well. The fragments were too small and located in difficult-to-reach areas. They were documented via photographs but not collected.



DSC_2834- Defects B and C located on the front passenger side panel.



DSC_2826- Flat tire on the Jeep, rear passenger tire. Defect possibly on the interior of the tire.

Crime Scene Investigation Report | 23-007087



DSC_3004- Bird's eye view of defect B with trajectory rod placed in defect B and exits towards defect in the battery.



DSC_3011- Bird's eye view of fragment near the defect in the battery of the Jeep.

White Nissan car located on Washington Street

The Nissan car contained defects labeled A-D. Defects A-C were located on the lower driver door and defect D was located on the front side panel on the driver's side. The defects were labeled and photographed. None of the defects had trajectory measurements or projectile recovered.



DSC_2977- Defects located on white Nissan. Defects B, C, and D is visible.



DSC_2978- Defects located on white Nissan A through C.

White Ford truck located on Washington Street

The truck contained two apparent defects located on the back rear driver's side passenger door. The defects were labeled A and B. No trajectory measurements or projectiles were collected.



DSC_2963- Defects located on white Truck located.

W Washington

One defect was located in the wall of the front porch area of this home. A rod was placed in the first defect (4-A) and measurements were taken. The trajectory of the bullet path is right to left and upwards. Inside the home, a projectile was located on the floor of the front bedroom area. This item was labeled 4-A1, photographed, and collected.

W Washington

Five defects were located at this address. A, E, and D were located on the front of the house and B and C were located on the west side of the home. Defect A was on the front window of the home. From the same windowpane, a projectile was photographed, labeled 5-A1, and collected. The projectile was located on the window ledge in between the two windowpanes of glass. No trajectory measurements were taken of defect A due to the instability of the rod. Defect D is located below the front window. Measurements of defect D were taken. D's trajectory was from right to left and upward. No projectile was collected from here. Defect E is located on the front screen porch door. E's trajectory went across the porch towards the east side of the back porch wall. No measurements were capable of being collected due to E's instability for a rod and no projectile was recovered.

Defect B was located on the west side of the home in the frame of the first window. The defect was located on the lower window trim area. The side area of the home was searched for the projectile with the metal detector, but nothing was located. Defect C Is located at the back bedroom window. The projectile was visible on the side of the window frame in the interior of the home. However, when attempting to retrieve it, the projectile fell into the window frame cavity. No projectile or trajectory measurements were recovered.



DSC_2938- Defects A located on W Washington's front.

porch wall towards the upper right side of the window.



DSC_2891- Front porch area of W Washington with defects E and D are shown. D is located under the window and E is located on the porch screen door.





Crime Scene Investigation Report | 23-007087

DSC_2938- Front area of W Washington with defects A and D D is located below the window and A is on the window.

DSC_2898- West side of W Washington with B and C defects B is located on the window trim and C is located on the rear window glass.

W Washington

Three defects (6A-6C) on the upper siding of the home. These defects were located so high up on the home that they were not measured and no attempts at projectile recovery were performed.




DSC_2885- side of the home that runs along 19th Street. Three defects in the upper part of the home.

N 19th

One defect was located on the siding of this home, below the address numbers located on the home. The defect was photographed and measured however a trajectory rod could not be placed for measurements. An attempt to look inside for a projectile was made. No projectile was recovered, and it appeared that the defect didn't go through the wall into the home.



DSC_2880- Front of N 19th Street home with defect below address indicator.



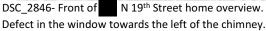
DSC_2881- Front of N 19th Street home with defect below address indicator.

N 19th Street

One apparent defect was located in the side window of the home. The apparent bullet path continued into the home striking a doorframe. The homeowner had already cleaned up debris and the apparent projectile before our arrival. I photographed the projectile that was located in a dustpan. This projectile was collected as item 8-A1. I then photographed, placed a rod, and took trajectory measurements of an apparent bullet defect in the window. The path was left to right and traveling slightly downward.

Crime Scene Investigation Report | 23-007087







DSC_2844- Photo of the window on the south side of the home.

The three projectiles collected (4-A1, 5-A1, and 8-A1) were sealed and given to the GCPD Sgt. Dozier. All photographs were uploaded to the secure imaging system.

Additional Information:

This report does or may contain opinions and interpretations of the undersigned analyst based on the specific data. I declare under penalty of perjury and pursuant to the law of the state of Idaho that the foregoing is true and correct.

This report is based solely on the information and materials made available at this time and may be modified with the submission of new information.

Elizabeth Herink, Forensic Scientist

lippeth Herink

October 12, 2023

	ADA CC	UNTY		23-1433		Page
CR	ITICAL INCIDE	NT TASK	FORCE	7 27 23	TIME: 0252	hrs
	PROPERTY			Property E = Evide	Codes*	
				S = Safek F = Fount	eeping	
Lead SECONDARY	AGENCY ACSO BPD PD P	GCPD UNDERLYING	APD ISP	O = Othe	r (Specify)	
	Boise Police	UNDERLYING	OFFENSE:		Misdemea Felony	anor
JPI	DESCRIPTION:		Trao ACSO		E 829	
E	J. Pietrzak					
JP2	Chambered Round		Treso ACSC),	
CODE	J Pretrak			·		
ITEM NO.	OF SCRIPTION.	stol-17 rounds	True ACO	ICY: SERIAL NO),	
CODE	OWNER'S DAME		77010 1 1030		<u> </u>	
ITEM NO.	2 Marazines - 17 rounds	and the 12 rounds	LOCATING OFFICER / AGEN	CY: SERIAL NO).	
CODE	OWNER'S NAME	and their room	11018 14030	<u> </u>		
ITEM NO.	DESCRIPTION:		LOCATING OFFICER / AGEN	CY: SERIAL NO).	
*CODE	OWNER'S NAME:	LOCATION SEIZED:	<u> </u>			
ITEM NO.	DESCRIPTION:		LOCATING OFFICER / AGEN	CY: SERIAL NO	l.	
CODE	OWNER'S NAME:	LOCATION SEIZED:	<u> </u>		_	
ITEM NO.	DESCRIPTION;		LÖCATING OFFICER / AGEN	CY: SERIAL NO	,	
CODE	OWNER'S NAME;	LOCATION SEIZED:				
ITEM NO.	DESCRIPTION:		LOCATING OFFICER FAGENC	CY: SERIAL NO		
*CODE	OWNER'S NAME:	LOCATION SEIZED:				
TEM NO.	DESCRIPTION:	<u> </u>	LOCATING OFFICER / AGENC	CY: SERIAL NO.		
CODE	OWNER'S NAME:	LOCATION SEIZED:			<u> </u>	
TEM NO.	DESCRIPTION:		LOCATING OFFICER / AGENC	OF THE LOCAL PROPERTY AND ADDRESS OF THE		
CODE	OWNER'S NAME:	T. CONTION OF THE	COCATING OFFICER / AGENC	CY: SERIAL NO.	· 	
		LOCATION SEIZED:			_	
10WPROPER	RTY OBTAINED/DETAILS OF INCIDENT					
OOKING O	FFICER: ADA:		APPROVED BY:		ADA:	
) Br	umbaugh				vised 1/12	MD2611

PROPERTY INVOICE Lead Agency ACSO BPD GCPD MPD ISP O- Other (Speatry) SECONDARY DR R. INVOICE INVOICE SEGRETION O- Other (Speatry) SECONDARY DR R. INVOICE INVO	CR	RITICAL IN	CIDEN.	T TAS	SK FORC	E	27/23 #3 hrs
Lead Agency ACSO BPD GCPD MPD ISP Decher (Spootly) GEONDARY OR R. INVOLVED AGENCY I		PRO	PERTY IN	VOICE	•		I I
THEN NO. DESCRIPTION: DESCRI		J &	□ ppp	V			F = Found
TEM NO. DESCRIPTION. THE NO. DESCRIPTION.			=		<u> </u>		
TIEM NO. DESCRIPTION: CODE OWNERS MARE: DESCRIPTION: CHAMBER AND DESCRIPTION: CODE OWNERS MARE: DESCRIPTION: LOCATION SEIZED: THEM NO. DESCRIPTION: LOCATING OFFICER / AGENCY: SERIAL NO. CODE OWNERS MARME: LOCATION SEIZED: THEM NO. DESCRIPTION: LOCATING OFFICER / AGENCY: SERIAL NO. CODE OWNER'S MARME: LOCATION SEIZED: THEM NO. DESCRIPTION: LOCATING OFFICER / AGENCY: SERIAL NO. CODE OWNER'S MARME: LOCATION SEIZED: THEM NO. DESCRIPTION: LOCATING OFFICER / AGENCY: SERIAL NO. CODE OWNER'S MARME: LOCATION SEIZED: THEM NO. DESCRIPTION: LOCATING OFFICER / AGENCY: SERIAL NO. CODE OWNER'S MARME: LOCATION SEIZED: THEM NO. DESCRIPTION: LOCATING OFFICER / AGENCY: SERIAL NO. CODE OWNER'S MARME: LOCATION SEIZED: THEM NO. DESCRIPTION: LOCATING OFFICER / AGENCY: SERIAL NO. SERIAL NO. CODE OWNER'S MARME: LOCATION SEIZED: THEM NO. DESCRIPTION: LOCATING OFFICER / AGENCY: SERIAL NO. S		Boise	<u> </u>				Felony
TIEM NO. DESCRIPTION: CODE OWNERS MARE: DESCRIPTION: CHAMBER AND DESCRIPTION: CODE OWNERS MARE: DESCRIPTION: LOCATION SEIZED: THEM NO. DESCRIPTION: LOCATING OFFICER / AGENCY: SERIAL NO. CODE OWNERS MARME: LOCATION SEIZED: THEM NO. DESCRIPTION: LOCATING OFFICER / AGENCY: SERIAL NO. CODE OWNER'S MARME: LOCATION SEIZED: THEM NO. DESCRIPTION: LOCATING OFFICER / AGENCY: SERIAL NO. CODE OWNER'S MARME: LOCATION SEIZED: THEM NO. DESCRIPTION: LOCATING OFFICER / AGENCY: SERIAL NO. CODE OWNER'S MARME: LOCATION SEIZED: THEM NO. DESCRIPTION: LOCATING OFFICER / AGENCY: SERIAL NO. CODE OWNER'S MARME: LOCATION SEIZED: THEM NO. DESCRIPTION: LOCATING OFFICER / AGENCY: SERIAL NO. CODE OWNER'S MARME: LOCATION SEIZED: THEM NO. DESCRIPTION: LOCATING OFFICER / AGENCY: SERIAL NO. SERIAL NO. CODE OWNER'S MARME: LOCATION SEIZED: THEM NO. DESCRIPTION: LOCATING OFFICER / AGENCY: SERIAL NO. S	ITEM NO.	DESCRIPTION:					SERIAL NO. HARA
TIEM NO. DESCRIPTION: CODE OWNERS MARE: DESCRIPTION: CHAMBER AND DESCRIPTION: CODE OWNERS MARE: DESCRIPTION: LOCATION SEIZED: THEM NO. DESCRIPTION: LOCATING OFFICER / AGENCY: SERIAL NO. CODE OWNERS MARME: LOCATION SEIZED: THEM NO. DESCRIPTION: LOCATING OFFICER / AGENCY: SERIAL NO. CODE OWNER'S MARME: LOCATION SEIZED: THEM NO. DESCRIPTION: LOCATING OFFICER / AGENCY: SERIAL NO. CODE OWNER'S MARME: LOCATION SEIZED: THEM NO. DESCRIPTION: LOCATING OFFICER / AGENCY: SERIAL NO. CODE OWNER'S MARME: LOCATION SEIZED: THEM NO. DESCRIPTION: LOCATING OFFICER / AGENCY: SERIAL NO. CODE OWNER'S MARME: LOCATION SEIZED: THEM NO. DESCRIPTION: LOCATING OFFICER / AGENCY: SERIAL NO. CODE OWNER'S MARME: LOCATION SEIZED: THEM NO. DESCRIPTION: LOCATING OFFICER / AGENCY: SERIAL NO. SERIAL NO. CODE OWNER'S MARME: LOCATION SEIZED: THEM NO. DESCRIPTION: LOCATING OFFICER / AGENCY: SERIAL NO. S	6	COUNTR'S NAME:	_		1.010	71000	BWRITCOS
DESCRIPTION: CODE OWNER'S MANE: ITEM NO. DESCRIPTION: OWNER'S NAME: ITEM NO. DESCRIPTION: OWNER'S NAME: ITEM NO. DESCRIPTION: ITEM NO. DES	ITEM NO	DESCRIPTION:	00 to 1 - 1	Row			
DESCRIPTION: CODE OWNER'S MANE: ITEM NO. DESCRIPTION: OWNER'S NAME: ITEM NO. DESCRIPTION: OWNER'S NAME: ITEM NO. DESCRIPTION: ITEM NO. DES	CODE	OWNER'S NAME:	<u> </u>	1 000	7 110 0		<u> </u>
TEM NO. DESCRIPTION: CODE OWNER'S NAME: LOCATION SEIZED: LOCATION SEIZED: LOCATING OFFICER / AGENCY: SERIAL NO. SERIAL NO. SERIAL NO. SERIAL NO. LOCATING OFFICER / AGENCY: SERIAL NO. LOCATING OFFICER / AGENCY: SERIAL NO. CODE OWNER'S NAME: LOCATION SEIZED: LOCATING OFFICER / AGENCY: SERIAL NO. CODE OWNER'S NAME: LOCATION SEIZED: LOCATION SEIZED: LOCATING OFFICER / AGENCY: SERIAL NO.	TEM NO.	DESCRIPTION: -			LOCATING OFFIC	ERTAGENCY:	SERIAL NO.
TEM NO. DESCRIPTION: CODE OWNER'S NAME: LOCATION SEIZED: LOCATION SEIZED: LOCATING OFFICER / AGENCY: SERIAL NO. SERIAL NO. SERIAL NO. SERIAL NO. LOCATING OFFICER / AGENCY: SERIAL NO. LOCATING OFFICER / AGENCY: SERIAL NO. CODE OWNER'S NAME: LOCATION SEIZED: LOCATING OFFICER / AGENCY: SERIAL NO. CODE OWNER'S NAME: LOCATION SEIZED: LOCATION SEIZED: LOCATING OFFICER / AGENCY: SERIAL NO.	CODE	OWNER'S NAME:			117.10	71650	
CODE OWNER'S NAME: LOCATION SEIZED: ITEM NO. DESCRIPTION: SERIAL NO.	TEM NO.	DESCRIPTION:	- 17 D	مو سا ما	LOCATING OFFIC	ER/AGENCY:	SERIAL NO.
TEM NO. DESCRIPTION: LOCATION SEIZED: ITEM NO. DESCRIPTION: LOCATION SEIZED:	CODE	OWNER'S NAME	- 11 KOAU	OCATION SEIZED:	un. 1 mejo	_ HW	<u> </u>
ITEM NO. DESCRIPTION: LOCATING OFFICER / AGENCY: SERIAL NO. DESCRIPTION: LOCATING OFFICER / AGENCY: SERIAL NO. DESCRIPTION: LOCATING OFFICER / AGENCY: SERIAL NO. DESCRIPTION: LOCATING OFFICER / AGENCY: SERIAL NO. DESCRIPTION: LOCATING OFFICER / AGENCY: SERIAL NO. DESCRIPTION: LOCATING OFFICER / AGENCY: SERIAL NO. DESCRIPTION: LOCATING OFFICER / AGENCY: SERIAL NO. DESCRIPTION: LOCATING OFFICER / AGENCY: SERIAL NO. DESCRIPTION: LOCATING OFFICER / AGENCY: SERIAL NO. DESCRIPTION: LOCATING OFFICER / AGENCY: SERIAL NO. DESCRIPTION: LOCATING OFFICER / AGENCY: SERIAL NO. DESCRIPTION: LOCATING OFFICER / AGENCY: SERIAL NO. DESCRIPTION: LOCATING OFFICER / AGENCY: SERIAL NO.		DESCRIPTION:		_	LOCATING OFFIC	ER / AGENCY:	SERIAL NO.
CODE OWNER'S NAME: LOCATION SEIZED: ITEM NO. DESCRIPTION: SERIAL NO. SEIZED: ITEM NO. DESCRIPTION: SERIAL NO. SEIZED:	*CODE	OWNER'S NAME:		OCATION SEIZED:			
TEM NO. DESCRIPTION: LOCATION SEIZED: ITEM NO. DESCRIPTION: LOCATION SEIZED: LOCATION SEIZED: LOCATING OFFICER / AGENCY: SERIAL NO. SERIAL NO. LOCATING OFFICER / AGENCY: SERIAL NO.	ITEM NO.	DESCRIPTION:			LOCATING OFFIC	ER/AGENCY:	SERIAL NO.
TEM NO. DESCRIPTION: LOCATION SEIZED: LOCATION SEIZED: LOCATING OFFICER / AGENCY: SERIAL NO.	*CODE	OWNER'S NAME:	1.0	DCATION SEIZED:			
TEM NO. DESCRIPTION: LOCATING OFFICER / AGENCY: SERIAL NO. CODE OWNER'S NAME. LOCATING OFFICER / AGENCY: SERIAL NO. CODE OWNER'S NAME: LOCATING OFFICER / AGENCY: SERIAL NO. CODE OWNER'S NAME: LOCATING OFFICER / AGENCY: SERIAL NO. LOCATING OFFICER / AGENCY: SERIAL NO.	ITEM NO.	DESCRIPTION:			LOCATING OFFIC	ER/AGENCY:	SERIAL NO.
CODE OWNER'S NAME. LÓCATION SEIZED: ITEM NO. DESCRIPTION: LOCATING OFFICER / AGENCY: SERIAL NO. CODE OWNER'S NAME: LOCATION SEIZED: ITEM NO. DESCRIPTION: LOCATING OFFICER / AGENCY: SERIAL NO.	CODE	OWNER'S NAME:	L	OCATION SEIZED:			
TEM NO. DESCRIPTION: LOCATING OFFICER / AGENCY: SERIAL NO. CODE OWNER'S NAME: LOCATION SEIZED: TEM NO. DESCRIPTION: LOCATING OFFICER / AGENCY: SERIAL NO.	ITEM NO.	DESCRIPTION:			LOCATING OFFIC	ER / AGENCY:	SERIAL NO.
CODE OWNER'S NAME: LOCATION SEIZED: ITEM NO. DESCRIPTION; LOCATING OFFICER / AGENCY: SERIAL NO.	CODE	OWNER'S NAME.	LC	OCATION SEÏZED:			
ITEM NO. DESCRIPTION: LOCATING OFFICER / AGENCY: SÉRÍAL NO.	ITEM NO.	DESCRIPTION:			LOCATING OFFIC	ER / AGENCY:	SERIAL NO.
	CODE	OWNER'S NAME:		OCATION SEIZED:			
*CODE OWNER'S NAME: LOČATION SEIŽED:	ITEM NO.	DESCRIPTION:			LOCATING OFFIC	ER / AGENCY:	SERIAL NO.
	CODE	OWNER'S NAME:	T(DČATION SEĪZEO:			
HOW PROPERTY OBTAINED/DETAILS OF INCIDENT	HOW PROPE	ERTY OBTAINED/OETAILS OF INCIDEN	<u></u> /T				
	BOOKING	OFFICED.	T ADA: I'		I ADDO	WED BV:	Ι ΔΠΔ-
DOOKING OFFICED. TADA.	J Br	umbalish	ADA.		APPRO	VED BI.	APA.
BOOKING OFFICER: ADA: APPROVED BY: ADA: Sounkard 1/12 M0081	- 1 <u>1</u>	- 11 1					Revised 1/12 MD2611

	ADA CC	UNTY		CITF Case Number: 23 - 143	?	Paga
CR	ITICAL INCIDE		FORCE	DATE: /27/27	TIME:	Z hrs
OI			FORCE		perty Codes*	F
	PROPERTY	INVOICE		I I	Evidence Safekeeping	
Lead	Agency ACSO BPD	☐ GCPD ☐	APD ISP	1	Found Other (Specify)	
SECONDARY	BOISE POLICE	UNDERLYING	OFFENSE:		☐ Misdeme	∍anor
REM NO.	DESCRIPTION: 17		LOCATING OFFICER / AGE	b SER	WRH86	64
Ē	R Pollard					
RP2	Chambered Round		Wear M		AL NO.	
CODE	P Pollard					
KP3	Magazine from Pisto	ol ~ 17 Rounds	LOCATING OFFICER / AGE	\$ERI	AL NÖ.	
RPU	DESCRIPTION: 2 Magazines - 15 rounds	and 17 minds	LOCATING OFFICER / AGE!	NCY: SERI	AL NO.	
*CODE	CANNER ANADE:		WESA TITE	<u> </u>	 	
ITEM NO.	DESCRIPTION:		LOCATING OFFICER / AGEN	NCY: SERI	AL NO.	
*CODE	OWNER'S NAME:	LOCATION SEIZED:	<u></u>		· -	
ITEM NO.	DESCRIPTION:		LOCATING OFFICER / AGEN	NCY: SERI	AL NO.	
*CODE	OWNER'S NAME:	LOCATION SEIZED:				
ITEM NO.	DESCRIPTION:		LOCATING OFFICER / AGEN	NCY: SERI	AL NO.	
CODE	OWNER'S NAME:	LOCATION SEIZED:	<u> </u>			
ITEM NO.	DESCRIPTION:		LOCATING OFFICER / AGEN	ICY: SERV	AL NO.	_
*CODE	OWNER'S NAME;	LOCATION SEIZED:				
ITEM NO.	DESCRIPTION:		LOCATING OFFICER / AGEN	ICY: SERI	AL NO.	
*CODE	OWNER'S NAME:	LOCATION SEIZED:	<u> </u>			
ITEM NO.	DESCRIPTION:	<u> </u>	LOCATING OFFICER / AGEN	CY: SERI	NO.	
*CODE	OWNER'S NAME:	LOCATION SEIZED:				
HOWPROPER	TY OBTAINED/DETAILS OF INCIDENT			_		
BOOKING O	FFICER: ADA:		APPROVED BY:	<u> </u>	ADA	:
<u> </u>	umbaugh	<u>L </u>			Revised 1/12	MD2611

	ADA CO	או וגודע		CITF Case N			T
				DATE:	<u>433 </u>	MME: €	Page
CR	ITICAL INCIDE	NT TASK	FORCE	7/2	7/23	TIME	hrs_
	PROPERTY			<u> </u>	Property		Т
	PROPERIT	INVOICE		1	E = Evider S = Safeke		
Lead	Agency ACSO BPD	[ØGCPD □	MPD 🗀 ISP		F = Found		
SECONDARY	DR#: INVOLVED AGENCY:	UNDERLYING		<u> </u>	O = Other		
	Boise Police	<i>•</i>				/lisdem elony	eanor
ITEM NO.	DESCRIPTION:		LOCATING OFFICER / AGE	1006	FNCS	<u></u>	
KRI	FN15 Rifle		Treio ACS		OF IN	519	
CODE	OWNER'S NAME:		HOLE 130	~	1 244.	<i>-</i>	
ITEM NO.	DESCRIPTION: A	_	LOCATING OFFICER / AGE	NCY:	SERIAL NO.		
F22	Magazine trom Rifle	· 23 rounds	Treio ACSC	>			
CODE	E Rush	LACATION BEIZEO			-		
TEM NO.	DESCRIPTION:		LOCATING OFFICER / AGE	NCY:	SERIAL NO.		
	Chambered Pound		Trico Acy	<u> </u>			
CODE	F Rush						
ITEM NO.	DESCRIPTION:	-	LOCATING OFFICER / AGEN	ICY:	SERIAL NO.		
*CODE	OWNER'S NAME:	LOCATION SEIZED:	<u> </u>				_
ITEM NO.	DESCRIPTION:		LOCATING OFFICER / AGEN	ICY:	SERIAL NO.		
*CODE	OWNER'S NAME:	LOCATION SEIZED:				· <u>·</u>	
пем но.	DESCRIPTION:		LOCATING OFFICER / AGEN	ICY:	SERIAL NO.		
*CODE	OWNER'S NAME:	LOCATION SEIZED:			<u>. </u>		_
ITEM NO.	DESCRIPTION:		LOCATING OFFICER / AGEN	ICY:	SERIAL NO.		
*CODE	OWNER'S NAME:	LOCATION SEIZED:					
ITEM NO.	DESCRIPTION:		LOCATING OFFICER / AGEN	CY:	SERIAL NO.		
*CODE	OWNER'S NAME:	LOCATION SEIZED:					
пем по.	DESCRIPTION:	 -	LOCATING OFFICER / AGEN	CY:	SERIAL NO.		<u> </u>
*CODE	OWNER'S NAME:	LOCATION SEIZED:					
ITEM NO.	DESCRIPTION:		LOCATING OFFICER / AGEN	CY:	SERIAL NO.		
*CODE	OWNER'S NAME:	LOCATION SEIZED:				_	
			<u> </u>				
HOWPROPER	TY OBTAINED/DETAILS OF INCIDENT					_	
BOOKING OF	FICER: ADA:		APPROVED BY:			ADA:	
J Bri	om baugh						
		·			Rev	ised 1/12	MD2811

	ADA CO	UNTY		CITF Case Number: 23-1437	Page
CR	RITICAL INCIDE	NT TASK	FORCE	7/27/23	DEST hrs
_	PROPERTY			Property Co	des*
	THOI EITH			S = Safekeepi F = Found	ng
Leac SECONDAR'	Agency ACSO BPD Y DR #: INVOINTED AGENCY		APD ISP	O = Other (Sp	
	Boise Police	UNDERLYING		☐ Mis	demeanor ony
CS	FN15 Rifle		Trelo AGO		20104
E	C. Sous a			•	, ,
CS2	Magazine from Lifle	27 Founds	Treis Acso		
CODE	OWNER SHAWE:		11 - 12		
(53	Chambered round	LOGATOURE	TOPO AC	SERIAL NO.	
.cob€	C Sousa				
ITEM NO.	DESCRIPTION:		LOCATING OFFICER / AGEN	CY: SERIAL NO.	
*CODE	OWNER'S NAME:	LOCATION SEIZED:			
ITEM NO.	DESCRIPTION:		LOCATING OFFICER / AGEN	CY: SERIAL NO.	
*CODE	OWNER'S NAME:	LOCATION SEIZED:	<u> </u>		<u> </u>
ITEM NO.	DESCRIPTION:		LOCATING OFFICER / AGEN	CY; SERIAL NO.	
CODE	OWNER'S NAME:	LOCATION SEIZED:			
TEM NO.	DESCRIPTION:	1	LOCATING OFFICER / AGENC	CY: SERIAL NO.	<u>-</u> -
CODE	OWNER'S NAME:	LOCATION SEIZED:			
TEM NQ.	DESCRIPTION:	<u> </u>	LOCATING OFFICER / AGENC	CY: SERIAL NO.	
CODE	OWNER'S NAME:	LOCATION SEIZED:		·	
TEM NO.	DESCRIPTION:		LOCATING OFFICER / AGENC	CY: SERIAL NO.	
CODE	OWNER'S NAME:	LOCATION SEIZED:		detale tio.	
TEM NO.		EOGATION SEIZED:			
	DESCRIPTION:		LOCATING OFFICER / AGENC	CY: SERIAL NO.	
CODE	OWNER'S NAME:	LOCATION SEIZED:			
IOW PROPER	RTY OBTAINED/DETAILS OF INCIDENT			·	-
OOKING O	FFICER: ADA:		APPROVED BY:		AĎA:
	umbaugh				
				Revised	1/12 MD2611

	,	ADA CO	UNTY			CITF Case Nu 23-	Mber: 1433	Page
CR	ITICAL IN	CIDE	NT TA	ASK	FORCE	7/27	TIME:	25 Z hrs
U.							Property Code	s*
	PRC	PERTY	INVOIC)E			E = Evidence S = Safekeeping	
Lead	Agency	□ BPD	☑ GCPE) MI	PD □ ISP		F = Found O = Other (Speci	fv)
ECONDARY	DR#; INVOLVED AG	BENCY:		UNDERLYING C	FFENSE:			meanor
	Boise	Police					Felon	У
EM NO.	Glock 17				LOCATING OFFICER / AGE		BTNE	
E E	OWNER'S NAME:				HERO AU	<u> </u>	BINDE	<u> </u>
TEM NO.	DESCRIPTION:	. 1			COURTING OFFICER / AGE		SERIAL NO.	<u> </u>
FZ_	Chambered 2	Pound			Treno ACSC	<u> </u>		
E	C Fideler		<u> </u>		20	-11016	CEDIM NO	<u></u>
73	MAGAZINE fro	m Astol	- 17 C	ponds	Tree AC	50	SERIAL NO.	
É.	c Fiddler							
EM NO	DESCRIPTION: 2 Magazines OWNER'S NAME	- Ual	مراد مربرا	17 made	LOCATING OFFICER / AGE	ENCY:	SERIAL NO.	
CODE	OWNER'S NAME	173 1001	ASS TANKE	I I I WWW	LICIO ALCO			
TEM NO.	C Fidaler				LOÇATING OFFICER / AGE	ENCY:	SERIAL NO.	
CODE	OWNER'S NAME:	<u> </u>	LOCATION SEIZ	ŒD:				
TEM NO.	DESCRIPTION:				LOCATING OFFICER / AGE	NCY-	SERIAL NO.	
					EDOXING SITIOLITY AGE		DETINE NO.	
CODE	OWNER'S NAME:		LOCATION SEIZ	ED:				
TEM NO.	DESCRIPTION:				LOCATING OFFICER / AGE	NCY:	SERIAL NO.	
CODÉ	OWNER'S NAME:		LOCATION SEIZ	ED;			1	
TEM NO.	DESCRIPTION:				LOCATING OFFICER / AGE	ENCY:	SERIAL NO.	
CODE	OWNER'S NAME:		LOCATION SET	'ED;				
TEM NO.	DESCRIPTION:				LOCATING OFFICER / AGE	INCY:	SERIAL NO.	
CODE	OWNER'S NAME.		LOCATION SEIZ	'sn·				:
_			EGGATION GEIE					
TEM NO.	DESCRIPTION:				LOCATING OFFICER / AGE	ENCY:	SERIAL NO.	
CODE	OWNER'S NAME:		LOCATION SEIZ	ED:				
ÓW PRÓPE	RTY OBTAINED/DETAILS OF INCIDEN	NŢ.	<u> </u>					
OOKING C		ADA;			APPROVED BY	Y:		ADA:
J B.	rum baugh			<u> </u>			Revised	1/12 MD2611
	_						- 10 - 40	

BPD SHOOTING Idaho State Police

M23000114

Supplement No ORIG

Reported Date
07/26/2023
Rpt/Incident Typ
OFFICR ICI
Member#/Dept ID#
SZELES, GEORGE

700 S. Stratford Drive Meridian, ID 83642 Phone (208)884-7000

Agency		200 0200	Case No	Supplemen		eported Date	Reported Time	Status	p) 10	
		e Police	M230001	14 ORIG	3 (07/26/2023	22:46	Investi	igate	
Rpt/Incide OFFI		VOLVED CR	ITICAL IN	CIDENT						
Location									County	Region
	N 20TH	STREET							1A1	В3
From Da			Member#/Dept ID#					Assignment		
07/2	6/2023	22:46	2784/SZEL	ES, GEORGE				DETECT	CIVE DI	ST 3
Entered I	Зу	Assignment		RMS Transfer	50% CM	Prop Trans Stat	Report Title			
2784		DETECTIV	E DIST 3	Success	ful	Successfu	1 BPD S	HOOTING		
Approvin 3424			Approval Date 07/27/		0.000	oval Time : 29:28				
Per	son Su	ımmary						27/19	1000	1000
Invl	Invl No	Type Name							MI	NI
SUS	1	I JUKI	ER, MACEY	JADEN					1	055127
Race	Sex	DOB								
W	M									

CITF canvas for Boise Police Shooting at the intersection of 19th and Resseguie in Boise.

BPD SHOOTING Idaho State Police

M23000114

Supplement No ORIG

Involvement SUSPECT	Invi No 1	Type Individ	E 1529 10	Name JUKER, MA	CEY	JADE	N				
MNI 1055127	Race Whi	Sex te Male	DOR	1.000	\ge 28	Ethnicity Not	of Hisp	anic origin	Juvenile?	Height 6 ' 00"	Weight 200#
Hair Color Blond or	Stra	wberry	Eye Color Blue	Res Status Residen	1370	FN_INVL L	Vic/Ofnd Age 28	PRN 263548	'		
Type Addre	SS										
City BOISE		State IDAHO	Date 07/26	5/2023							

Detectives responded to the area of 19th and Resseguie in Boise for a neighborhood canvas. On July 26, 2023 at approximately 10:46 pm, Boise Police were involved in a shooting with Juker, Macey J. DOB Juker is deceased.

RING CAMERA Idaho State Police

Administrative Information

M23000114

Supplement No 0001

Reported Date
07/31/2023
Rpt/Incident Typ
OFFICR ICI
Member#/Dept ID#
SZELES, GEORGE

700 S. Stratford Drive
Meridian, ID 83642
Phone
(208)884-7000

Agency	D-1.	Case No		Supplement N		oned Date	00	Reported Time	Status		
Idaho State Rpt/Incident Typ	POTICE	M230	000114	0001	0.7	//31/20	23	09:40	Invest	igate	
OFFICER INV	OLVED CR	ITICAI	INCID	ENT							
Location										City	
19TH ST		Danier	From Dat	T e	Ti	_				BOISE	
ZIP Code 83702	County 1A1	Region B3	From Date 07/27/	2 77	rom Tim						
Member#/Dept ID#	TAT	D 3	01/21/	2025 .	14.0	Assignment			Entered By		
2784/SZELES	, GEORGE					DETECT	IVE	DIST 3	2784		
Assignment		MS Transfer	140 d (200)	Prop Trans Stat		Property?					
DETECTIVE D	IST 3 S	ducces		Success		Yes	RIN	IG CAMERA	7-		
Approving Officer 3424			val Date /14/202	3	Approv	18:46					
05-01		00,	14/202		10.	10.40		Market Hills		AND DESCRIPTIONS	Children of the last
Summary N		History									
On July 27, 2023	3, at approx	imately	2:05 PM	1, Detectiv	e Ge	orge Sze	eles,	Idaho Stat	e Police,	received a te	ext
message from										an attached r	
camera video re	corded from	n the fro	ont of her								
incident, officer i		-		_						0.45 pm on a	July 26,
2023. Macey J	JUKER, (DO	OR .		was killed	by g	iun fire di	uring	the incide	nt.		
OWNER 1:				1000	1000	10/210	THE REAL PROPERTY.	of the Lines.	CONTRACT OF STREET	3173F6 VS	100000
Involvement Invi No	Type		Name	Total model in				The state of the s			
OWNER 1	Individ		101110								
Type) No				OLS	7				
Operator Li	A V CA POZZI W A							1000		West Colonial Control	
SUSPECT 2		ϵ , MAC	EYJ								
Involvement Invl N	200		Name								
SUSPECT 2		idual	JUKEI	R, MACEY							
MNI Ra		DOB	111)	Age	Ethnicit					renile? Height	Weight
	hite Mal		oles B - S	28				nic orig	ın l	No 6'00"	200#
Hair Color		Eye C		5 7 7 1 1 S	DFN_INV	2000	ge				
Blond or St	rawberry	Blı	re kes:	ident	1	28					
Type	ir) No				OLS					
Operator Li		, NO				ULO					
OPELACOL III	Conse										

Report Officer	Printed At		
2784/SZELES, GEORGE	08/14/2023 13:37	Page 1 of 2	

RING CAMERAIdaho State Police

Prope	rty										
Prop# Involv		Invl Date		In Custody?	Security	11 10 10 10 10 10 10 10 10 10 10 10 10 1	2001-001-001-001-001-001-001-001-001-001	Item No			
	IDENCE-Non-Dru	g 07/31/	2023	Yes	No	230002					
Description DVD	Ping Com	era Video						Тур А			
Cat	King Can	era video	Article		1	BRS Type		A	Entered Date		
100000000000000000000000000000000000000	TV, Home elec	tronics	120000000000000000000000000000000000000	act Dis		Radios,	TVs	. VCRs	07/31/	2023	
Entered Time		ontrol	1			,			, , , , ,		
09:54		784 0	731231	.009							
	vement Invl No Name			(4)						Race	Sex
	WN 1									W	F
DOB											
Link Invol	vement Invl No Name									Race	Sex
		R, MACEY J								W	M
DOB		,								-	
Narrat	ive										
CALCULATION OF STREET PROPERTY AND ADDRESS.	, 27, 2023, at appro	ximately 2:0	5 PM I	Detective	e Geo	rae Szele	s lds	aho State	Police rece	eived	a text
message		Miniatory 2.00		Boise, Ada					a home clo		
	on of 19th and Res	nauja Straat						OWITS	a nome di	13C III	C
mersecuc	on or rath and Nes	segule Street	s wilele	the shot	July 1	ook place					
2.	forwarded an atta	ched ring can	nera vid	leo record	ded fro	om the fro	ont of	her home.	The video	inclu	ded
	approximately 10:45										
2023.	approximatory To. It	i iii dariiig ti	no ornio	ai illoladi	it at i	our and r	,0000	guio otico	t III Boloo c	ni oui	<i>y</i> 20,
2020.											
3. Macey	J. JUKER, DOB	exchan	ged gu	n fire with	Bois	e Police D	Depar	tment Offi	cers at the	inters	ection of
	Resseguie Street a										
	ection and was kille										
	corded by	ring camera.		ar commi	ariao,	yoned by	Office	oro, prior to	o the bhooti	ng w	510
clearly re	colded by	Tilly carriera.	5								
4. The rin	g camera filmed ou	tward from		doorbell	towar	d the stre	et. It	did not sh	ow video of	f the s	shooting
	recorded some of t										
	the incident and ge										
03111101 01	and another und go	. compilarioo		J. (L.)	-5 1110	attaonoa	9	odinora vi			
5. On Aug	gust 31, 2023, I pad	kaged and si	ubmitted	d the follo	wing	evidence	to the	e Idaho St	ate Police e	evider	nce room
in Meridia	in, Idaho.	# <u></u>			7						
Evidence:				202 W		00					
Tag #230	002574, Item #1-C	D with ring ca	amera v	ideo from	1						
8250		100 m				5.0					

CANVAS 1 Idaho State Police

M23000114

Reported Date

Supplement No 0002

700 S. Stratford Drive
AGCY ASST
Member#/Dept ID#
HOXIE,RYAN
Phone
(208) 884-7000

Administrative Information Reported Time Case No Supplement No Reported Date Idaho State Police M23000114 0002 07/31/2023 10:24 Investigate Rpt/Incident Typ AGENCY ASSIST OTHER City 19TH AND WASHINGTON ST. BOISE ZIP Code County Region From Date Member#/Dept ID# 83702 B3 1A1 07/26/2023 3830/HOXIE, RYAN Assignment Entered By Assignment DETECTIVE SGT DIST 3 3830 DETECTIVE SGT DIST 3 Prop Trans Stat Property? Report Title Supplement Transfer Complete Successful Yes CANVAS 1 Approving Officer Approval Time Approval Date

Summary Narrative

2495

On July 27th, 2023, Idaho State Police Detectives responded to an Officer Involved Shooting, involving Boise Police Department. The incident took place near 19th Street and Resseguie, in Boise, Ada County, Idaho. The suspect, Macey JUKER, died as a result of the shooting.

08:57:04

08/01/2023

The Ada County Critical Incident Task Force was mobilized, and the Garden City Police Department was assigned as the lead investigating agency. Idaho State Police Detectives were assigned to canvas the area of the incident.

SUSPEC	T 1: 、	JUKER,I	IACE	Y JADEN		N-2 ALMAN	No. of Party	A CONTRACTOR	14111	
Involvement	Invl No	Туре		Vame	Name and Post Office of the Owner, where				Contract Contract	
SUSPECT	1	Individ	ual	JUKER, MACE	Y JADE	N				
MNI	Race	Sex	DOB	Age	Ethnicity			Juvenile?	Height	Weight
1055127	Whit	te Male		28	Not	of Hispanic	origin	No	6'00"	200#
Hair Color		64	Eye Color	Res Status	OFN_INVL	RMS Transfer	Vic/Ofnd Age	PRN		
Blond or	Straw	wberry	Blue	Resident	1	Successful	28	263548		
WITNES	S 2:					The Real Property lies	ALCOHOL: N		STATE OF	LIST OF B
Involvement	Invl No	Туре		Name					-	
WITNESS	2	Individ	ual			(f				

Report Officer	Printed At	
3830/HOXIE, RYAN	08/14/2023 13:38	Page 1 of 5

CANVAS 1 Idaho State Police



CANVAS 1 Idaho State Police

WITNESS 8:	
Javoluosseet I leut Me I Tuse I Masse	
WITNESS 9:	
WITNESS 10:	作品等。
WITNESS 11:	京共2015年1月1日 · 100
Property Prop# Involvement InvI Date In Co	ustody? Security Tag No Item No
	Tes No 230002578 1
Canvas Interview Audios 1	IBRS Type
Data processing equipment Memory Mod Entered Date Entered Time RMS Transfer Control	
07/31/2023 13:36 Successful 3830	0731231357

Report Officer	Printed At	
3830/HOXIE,RYAN	08/14/2023 13:38	Page 3 of 5

CANVAS 1 Idaho State Police

Property		
Link Involvement Invi No Name		Race Sex
SUS SUS 1 JUKER, MACEY JADEN		M W
Prop# Involvement InvI Date In Custod 2 EVIDENCE-Non-Drug 07/31/2023 Yes		
Description Ring Video	Тур	
Cat Article	IBRS Type	2000
Data processing equipment Memory Modu	le Computer hardware,	software
07/31/2023 13:37 Successful 3830 Link Involvement Invl No Name	0731231357	Desc Cou
OTH WIT 6		Race Sex W F
DOB		
Narrative	A CANADA STATE OF THE STATE OF	TO THE RESERVE VISION
1. On July 27th, 2023, Idaho State Police Detectives res		
Police Department. The incident took place near 19th S suspect, Macey JUKER, died as a result of the shooting	treet and Resseguie, in Boise,	Ada County, Idaho. The
CONTROL CONTRO		
The Ada County Critical Incident Task Force was mol assigned as the lead investigating agency. Idaho State		
incident. Idaho State Police Detective Szeles and I can		tu to canvas the area of the
3. No answer, Det. Szeles	left his contact information for	the homeowner
	left his contact information for	50 60 40
5. Boise, Idaho. Det. Szeles		who was home during
the time of the incident. did not see anything, approximately 11:00 P.M., he was going to bed when he	but he heard the whole inciden heard a bunch of gunshots. H	t. told us at
less than ten gunshots. He then heard more gunshots, a	and it sounded like they were ru	inning down 19th street. He
heard more gunshots near 19th and Washington Street	and a convergence of police of	ars. The ambulance arrived
shortly after the convergence of police cars. During the couldn't recall what they were specifically. He thought the		
or "stop running". He said it was defiantly a command si		
start to finish he estimated the incident lasted ten minute		olear mediatione. Trom
Boise, Idaho. Det. Szeles	and I contacted	who was home with his
family during the incident. Just before 11:00 P.M., he an	d his wife were watching tv wh	en they heard
approximately eight successive gunshots which sounder		
the shots were close in proximity and too loud to be fired basement of their home for safety. He could hear police		
heard an exchange of gunfire which he assumed was from		
was safe for his family to go back upstairs. He and his w	rife mainly heard the incident.	
7. Boise, Idaho. Det. Szeles and I co	entacted who was	the property owner.
told us this property is an Airbnb and nobody was staying	ng in the house at the time of the	ne incident. There were no
security cameras on the property.		
8. Boise, Idaho. Suspect residence.		
9. Boise, Idaho, was under construct		
residence. Det. Szeles and I contacted	who was working on drywall i	
Approximately three weeks prior to the incident yelling profanities at him. JUKER was upset about the s	was in the porta-potty when t	
going on. JUKER also yelled at other construction works		
in-laws to the owners of the property he was working on	coworker provided	the number to
who was the owner of Report Officer	Printed At	
3830/HOXIE, RYAN	08/14/2023 13:38	Page 4 of 5

CANVAS 1 Idaho State Police

M23000114

Supplement No 0002

Narrative

10. Boise, Idaho. Det. Szeles and I noticed there were surveillance cameras pointed to the back alley where JUKER ran through. I contacted who reviewed her surveillance video. She had footage of JUKER walking with a rifle in his hands at 10:43 P.M. JUKER was wearing a black sweatshirt with the hood up, blue shorts, and long socks without shoes. In the video, JUKER walked north towards residence, then turned around and ran south through the alley. Also had another video which showed at 10:42 P.M., there was dust and debris being thrown into the air. And damage to her back concrete driveway and to the side of her residence. In the video, JUKER walked north towards also had another video which showed at 10:42 P.M., there was dust and debris being thrown into the air. And damage to her back concrete driveway and to the side of her residence. In the video, JUKER walked north towards also had another video which showed at 10:42 P.M., there was dust and debris being thrown into the air. And damage to her back concrete driveway and to the side of her residence.
11. No contact.
Det. Szeles and I contacted At approximately 10:30 P.M., heard about five gunshots that sounded like they came from the corner of 20th and Ada. He went outside to the sidewalk and waited until he heard sirens. He then saw a dark vehicle drive down Ada Street. The vehicle was fast and he assumed it was a police car. He saw police cars arrive around 19th and Washington Street and he could hear the police say, "Get down on the ground", "Do you understand what I'm saying?", and "Do you understand me?". More police arrived and he could tell they were containing the situation. He thought the situation had calmed down but then more gunfire started. He could tell it was an exchange of gunfire. He never saw the suspect.
Boise, Idaho. Sergeant Cortez contacted At approximately 10:46 P.M. she heard gunshots. She contacted her husband who reviewed their Ring Doorbell camera. In the Ring Doorbell footage, he could hear gunshots.
14. Boise, Idaho. Sgt. Cortez, Det. Szeles, and I contacted At approximately 10:20 P.M., he heard a volley of shots. He estimated over six shots. About ten minutes later, he went back to his bedroom when he heard a second volley of shots.
EVIDENCE: Tag#: 230002578 Item#1- Canvas Interview Audios 1. Item#2-Ring Video.



M23000114

Supplement No 0003

Reported Date
07/31/2023
Rpt/Incident Typ
OFFICR ICI
Member#/Dept ID#
SZELES, GEORGE

700 S. Stratford Drive Meridian, ID 83642 Phone (208)884-7000 Fax

	rmation						Contract of
Agency			Reported Date	Reported Time	Status		
Idaho State Police	M23000114	0003	07/31/2023	12:06	Investi	gate	
Rpt/Incident Typ	THICKI THAT DE	NTITI					
OFFICER INVOLVED CI	KITICAL INCIDE	NT				City	
N 19TH STREET						BOISE	
ZIP Code County	Region From Date	From	Time			DOIDE	
83702 1A1	B3 07/26/2	19,30-20,00	:30				
Member#/Dept ID#			Assignment		Entered By		
2784/SZELES, GEORGE			DETECTIVE	DIST 3	2784		
Assignment		op Trans Stat	Property? Repor	Title			
DETECTIVE DIST 3		uccessfu		INTERVI	EW		
Approving Officer	Approval Date		oproval Time				
3424	08/14/2023	1	0:18:55			J	
Summary Narrative							HEALT
On July 27, 2023, at appro	ximately 8:51 AM,	Idaho Stat	e Police Detecti	ve George	Szeles, as	sisted by Id	aho State
Police Sergeant Ryan Ho							
intersection of 19th and Re							v 10.30
			un fire with Boise				
PM, Macey J. JUKER, (DO				e Police Off	icers at the		
JUKER was killed by gun			terviewed			and	
	at their reside					daho, which	
close to the scene of the s	hooting.	witness	sed JUKER in the	ne alley wes	st of his ho	me shortly	before the
shooting. The home w	as hit by gun fire du	uring the in	icident.				
SUSPECT 1: JUKE	100000000000000000000000000000000000000					Charles State	
Involvement Invi No Type	Name	MAGEN T			No. of Lot		
Involvement Invi No Type SUSPECT 1 Indi	vidual JUKER,	, MACEY J	The state of the s		Lines	o2 Uniohi	I Weight
Involvement	vidual JUKER,	Age Eth	hnicity	ia origi	Juveni No		Weight 200#
Involvement	vidual JUKER, DOB	Age Ett 28 N	^{hnicity} ot of Hispan	nic origi	/		Weight 200#
$ \begin{array}{c ccccccccccccccccccccccccccccccccccc$	vidual JUKER, DOB Le Eye Color Res Status	Age Ett 28 N OFN	hnicity	nic origi	/		000000000000000000000000000000000000000
Involvement	vidual JUKER, DOB Le Eye Color Res Status	Age Ett 28 N OFN	hnicity Tot of Hispar _INVL Vic/Ofnd Age	nic origi	/		000000000000000000000000000000000000000
$ \begin{array}{c ccccccccccccccccccccccccccccccccccc$	vidual JUKER, DOB Le Eye Color Res Status	Age Ett 28 N OFN	hnicity Tot of Hispar _INVL Vic/Ofnd Age	nic origi	/		000000000000000000000000000000000000000
$ \begin{array}{c ccccccccccccccccccccccccccccccccccc$	vidual JUKER, DOB Le Eye Color Res Status	Age Ett 28 N OFN	hnicity Tot of Hispar _INVL Vic/Ofnd Age	nic origi	/		000000000000000000000000000000000000000
$ \begin{array}{c ccccccccccccccccccccccccccccccccccc$	vidual JUKER, DOB Le Eye Color Res Status	Age Ett 28 N OFN	hnicity Tot of Hispar _INVL Vic/Ofnd Age	nic origi	/		000000000000000000000000000000000000000
$ \begin{array}{c ccccccccccccccccccccccccccccccccccc$	vidual JUKER, DOB Le Eye Color Res Status	Age Ett 28 N OFN	hnicity Tot of Hispar _INVL Vic/Ofnd Age	nic origi	/		000000000000000000000000000000000000000
$ \begin{array}{c ccccccccccccccccccccccccccccccccccc$	vidual JUKER, DOB Le Eye Color Res Status	Age Ett 28 N OFN	hnicity Tot of Hispar _INVL Vic/Ofnd Age	nic origi	/		000000000000000000000000000000000000000
Involvement Invl No Type Indi Indi	vidual JUKER, DOB Le Eye Color Res Status	Age Ett 28 N OFN	hnicity Tot of Hispar _INVL Vic/Ofnd Age	nic origi	/		000000000000000000000000000000000000000
$ \begin{array}{c ccccccccccccccccccccccccccccccccccc$	vidual JUKER, DOB Le Eye Color Res Status	Age Ett 28 N OFN	hnicity Tot of Hispar _INVL Vic/Ofnd Age	nic origi	/		000000000000000000000000000000000000000
Involvement SUSPECT 1 Indi MNI Race Sex 1055127 White Ma Hair Color Blond or Strawberry WITNESS 2: Involvement Inv No Type	vidual JUKER, DOB Le Eye Color Res Status Blue Resid	Age Ett 28 N OFN	hnicity Tot of Hispar _INVL Vic/Ofnd Age	nic origi	/		000000000000000000000000000000000000000
Involvement SUSPECT 1 Indi MNI Race Sex 1055127 White Ma Hair Color Blond or Strawberry WITNESS 2: Involvement Inv No Type	vidual JUKER, DOB Eye Color Res Status Blue Resid	Age Ett 28 N OFN	hnicity Tot of Hispar _INVL Vic/Ofnd Age	nic origi	/		000000000000000000000000000000000000000
Involvement SUSPECT 1 Indi MNI Race Sex 1055127 White Ma Hair Color Blond or Strawberry WITNESS 2: Involvement Inv No Type	vidual JUKER, DOB Eye Color Res Status Blue Resid	Age Ett 28 N OFN	hnicity Tot of Hispar _INVL Vic/Ofnd Age	nic origi	/		000000000000000000000000000000000000000
Involvement SUSPECT 1 Indi MNI Race Sex 1055127 White Ma Hair Color Blond or Strawberry WITNESS 2: Involvement Inv No Type	vidual JUKER, DOB Eye Color Res Status Blue Resid	Age Ett 28 N OFN	hnicity Tot of Hispar _INVL Vic/Ofnd Age	nic origi	/		000000000000000000000000000000000000000
Involvement SUSPECT 1 Indi MNI Race Sex 1055127 White Ma Hair Color Blond or Strawberry WITNESS 2: Involvement Inv No Type	vidual JUKER, DOB Eye Color Res Status Blue Resid	Age Ett 28 N OFN	hnicity Tot of Hispar _INVL Vic/Ofnd Age	nic origi	/		000000000000000000000000000000000000000
Involvement SUSPECT 1 Indi MNI Race Sex 1055127 White Ma Hair Color Blond or Strawberry WITNESS 2: Involvement Inv No Type	vidual JUKER, DOB Eye Color Res Status Blue Resid	Age Ett 28 N OFN	hnicity Tot of Hispar _INVL Vic/Ofnd Age	nic origi	/		000000000000000000000000000000000000000
Involvement SUSPECT 1 Indi MNI Race Sex 1055127 White Ma Hair Color Blond or Strawberry WITNESS 2: Involvement Inv No Type	vidual JUKER, DOB Eye Color Res Status Blue Resid	Age Ett 28 N OFN	hnicity Tot of Hispar _INVL Vic/Ofnd Age	nic origi	/		000000000000000000000000000000000000000
Involvement SUSPECT 1 Indi MNI Race Sex 1055127 White Ma Hair Color Blond or Strawberry WITNESS 2: Involvement Inv No Type	vidual JUKER, DOB Eye Color Res Status Blue Resid	Age Ett 28 N OFN	hnicity Tot of Hispar _INVL Vic/Ofnd Age	nic origi	/		000000000000000000000000000000000000000

Report Officer	Printed At	
2784/SZELES, GEORGE	08/14/2023 13:39	Page 1 of 3

INTERVIEW Idaho State Police

WITNES	Control of the last of the las				
Involvement WITNESS	Invi No	Type Individual	Name		
Property					
Prop # Involveme		Ion-Drug 07	Date In Custod /31/2023 Yes	y? Security Tag No Item No No 230002576 1	
Description DVD -		erview		Тур	
Cat			Article	IBRS Type	Entered Date
	V , Hon 1S Transfer	ne electronic	s Compact D	isk Radios, TVs, VCR	s 07/31/2023
	uccess ent Invi No	CONTRACTOR CONTRACTOR	0731231243		Race Sex
sus sus	Second Section .	JUKER, MACI	EY J		W M
DOB					
Link Involvem		Name			Race Sex W M
DOB					11 22
Link Involvem	1000	Name			Race Sex
VIC WIT	! 3				W F
	HVP	N. M. 1924/1-1924-1-19	A NUMBER OF STREET		
Narrative		at approximately	v 8:51 AM Dotoct	ive George Szeles, assisted l	ov Sorgoont Dyon Hovio
Idaho State			y 6.51 Alvi, i, Detect	and	at
their resider			Boise, Ada	a County, Idaho. They witness	sed Macey J. JUKER, in the
				shooting with Boise Police De home was hit by gun fire	
		and recoolgate t			
We conta neighborhoo		as for the shootin	refered to a	as and below, at the side their home. We stood in	heir home during a the living room and kitchen
				imately 10:30 PM took place	
3. said	he and	d his wife	ere preparing for be	d. The interior of their home v	vas dark. said it was
dark outside	with er	nough ambient lig	th to see things.	heard a succession of rap	id gun shots about a block
toward the a		his home. He loo	ked out the French	doors on the west side of his	home. These doors opened
		46.0	in a vicute of words and	al and the of the day to be seen	
				d south of their home.	
				bout the same time.	an down the aney bennia
5. A short tir	ne after	saw the in	ndividual in the alley	, he heard additional gun fire.	A bullet struck one of his
		s. He crouched d	own in a hallway en	trance, which was perpendicu	lar to his living room.
				dow was struck by a bullet. called 911 and reported wha	
<u> </u>				And the second s	2000 - 100 5/2024 (#*** 10#** 0.5 12*** 0.5 12** 0.25 24/2020)
				and told them his home was s is floor in a dustpan to prever	
harmed.	3.23	1	The second of the	assipan to provo	
7. sho	wed Sg	t. Hoxie and I the	dustpan while we s	stood in his living room. I note	d a rifle caliber bullet in the
Report Officer	200		::*	Printed At	
2784/SZE	LES, GE	ORGE		08/14/2023 13:39	Page 2 of 3



Supplement No 0003

INTERVIEW Idaho State Police

Narrative

dustpan. This bullet was longer and had a distinctly different shape from a pistol bullet. We completed the interview and notified Ada County crime technicians working nearby at the scene about this evidence. See the attached audio interview.

8. I packaged and submitted the following audio recording of the neighborhood canvas taken at the residence to the Idaho State Police evidence room in Meridian, Idaho.

Evidence:

Tag #230002576, Item#1-DVD with audio interview of

Idaho State Police

700 S. Stratford Drive
Meridian, ID 83642
Phone
(208) 884-7000
Fax

Reported Date
07/31/2023
Rpt/Incident Typ
AGCY ASST
Member#/Dept ID#
ELLER, BRANDON

Administrative	e Infori	matic	on						
Agency Idaho State Po	lico	Case No	000114	Supplement No 0004	Reported Date 07/31/20	123	Reported Time 12:59		tigata
Rpt/Incident Typ	rrce	MZS	700TT4	0004	07/31/20	123	12:59	Inves	tigate
AGENCY ASSIST	OTHER								Low
NORTH 19TH	H STREE	T							BOISE
	From Date	2022	From Time	Member#/Dept II					
1A1 B3 Assignment	07/26/2	tered By	08:30 As	signment	LER, BRAND	and the state of the state of	Transfer		
DETECTIVE DIST	St. St. St. St.	785	D	ETECTIVE		Sup			fer Complete
Prop Trans Stat Res	port Title		CANVAS		ng Officer			proval Date 8/01/20	023
Approval Time								-,,	
13:40:17			DESCRIPTION OF THE PARTY OF THE	Wall College	VIII SE	MAN TO	VIII EN	AL HOME	
Summary Nar		tota Di	lies Dete	ations as		0	al la aldaut	Officer	and the desired the second the
intersection of Nort									nvolved Shooting at the
									ent was assigned as
the lead investigating							,	_ opa	one mae acongmea ac
WITNESS 1:					STATE OF THE PARTY	PAR	3 10 10	11 18 10	
			Dal	le.					
				7/31/202	3				
Narrative							AND DESTRUCTION	SELECTION OF	
1. On July 27th, 202					ucted an inte	rview	v with		The interview was
[전 레이크 : 이 제 전 이 전 전 전 전 전 기 회 및 이 시스템 (1 전) 20 kg (1 T) 20 kg (1	resid	dence,	located a	at		Boi	ise, Ada C	ounty, Id	aho. stated
the following:									
2. On July 26th, 202	23, at app	proxim	ately 10:	30 p.m.,	heard	loud	noises co	ming from	n outside his
residence.									eguie Street. The male
subject was holding	a rifle u	p in the	e air and	was walkin	g with a, "Ty	pe of	f bravado."		
3. While	as watch	ina the	e male su	biect, he sa	aw a white ca	ar dri	ve into the	neiahbo	rhood and park on
Washington Street,		1.00					0.5 0000 0005		
4 The male subject	turned s	around	and hea	an walking	south on 19	th Str	reet with c	officers fr	om the Boise Police
Department following		around	and beg	an waiking	South on 19	ui ou	leet, with t	iliceis il	off the boise Folice
20	*								
									gton Street, the male
subject swung arou									ne male subjects rate on the initial gunfire there
Report Officer		631	iiiiatea ti	io omoci ili	Printed At				
2785/ELLER, BRA	ANDON				08/14/2	023	13:40	Pa	ge 1 of 2

CANVAS

M23000114

Supplement No 0004

Idaho State Police

iddiio otato i olioo	
Narrative	
	ntermittent shots being fired and could see the muzzle flashes. coming from the officers, however; he was unsure.
	deployed on-leash, and could see the K9 pulling something the officers, the officers began CPR on the male subject.
7. Throughout the incident, stated h to identify what they were yelling.	e could hear yelling coming from the officers however; he was unable

CANVAS 2 Idaho State Police

3574/POHANKA, CHRISTOPHER

M23000114

Supplement No 0005

700 S. Stratford Drive Meridian, ID 83642 Phone (208)884-7000 Reported Date
08/10/2023
Rpt/Incident Typ
AGCY ASST
Member#/Dept ID#
POHANKA, CHRISTOPHER

	and the same of the same of the same		The second second							VX	
Administrat	tive Info										
Agency Idaho State	Doline	Case No	000114	Supplement N 0005		Date 0/2023	Reported Time 10:15	Statu			
Rpt/Incident Typ	FOTTCE	MZS)00TT4	0003	08/1	1/2023	10:15	TH	vestigate	8	
AGENCY ASSI	ST OTHER	1							City		
19TH STREET	& WASHI	NGTON	STREET						BOIS	SE	
ZIP Code	County	Region	From Date		Member#/Dept I						
83702 Assignment	1A1	B3 Entered By	07/26	/2023 3	3574/PC		CHRISTOPI Transfer		T CI-1		-10
DETECTIVE D		3574		signment ETECTIV	E DIST		ransier ccessful		Prop Trans Stat Property? Successful None		
Report Title			proving Officer			Approval Dat		1000	Approval Time	110	
CANVAS 2		3	424			08/14/	/2023		14:02:32		
Summary N	larrative										
On July 27th, 20	23, Idaho	State Po	olice Dete	ectives res	ponded	to an Offi	cer Involve	d Sh	nooting, invol	vina E	3oise
Police Departme											
Ada County, Ida											
Incident Task Fo	rce was m	nobilized	. Garder	n City Poli	ce Depar	tment wa	as assigned	l to h	oe the lead a	aencv	1
investigating the	incident.	Idaho S	tate Polic	e Detectiv	es were	assigned	to canvas	the	area.	900)	
SUSPECT 1	: JUKE	R,MAC	CEY JA	DEN							
Involvement Invl N	21		Name		******				150		
SUSPECT 1		vidual	JUKE	R, MACEY Age	Ethnicity				Juvenile? Hei	abt	Weight
	hite Ma	2000		28		Hispa	nic orig	in	0.525	10011	200#
Hair Color		Eye C	olor Res Sta	1970	FN_INVL V				1.0 10		
Blond or St	rawberry	Blı	ie Res	ident	1	28					
	Maria Santa				The second second	100		No.		100	
Narrative	STEEL STEEL STEEL	THE WAY	100	E DOT THE		ING THE	DIVE LINE	PLA	13 1000	E E	美国社员
 On July 27th, 											Police
Department was	involved,	and it ha	appened	near the i	ntersection	on of 19th	n Street and	d Re	sseguie Stre	et.	
2. The Ada Cou	nty Critica	Lincidon	t Took E	orco was i	mohilizod	Idoho	State Police	. Do	taatiyaa war		anad to
canvas the area										assi	gned to
Carryas trie area	. Idano St	ate Folk	e Detect	ive b. ivev	Manu an	u i caliva	sed the foll	OWII	ig.		
3.		Boise,	Idaho		was wa	tching te	levision wit	h his	girlfriend.	The th	ought
they heard some	thing sour			KS.	_	Ü			O .		J
	Š										
4.		Boi	se, Idaho	o, no conta	act.						
5.		Boise,	Idaho,		w	as asleep	and did no	ot se	e anything.		
6		Boise	Idaho s	apartment	hehind	whic	h has alley	acc	ess to the ap	artme	ent no
one lives there.		D0136,	iddilo, c	paranent	Comina	WITH	ii iias alley	acc	cos to the ap	arune	111, 110
one hyes there.		i i			1						
7.		Boise,	Idaho,		heard t	ne shots,	did not see	e any	ything.		
ρ		Boise	Idaho			and h	er huchand		heard sho	nte an	d he got

08/14/2023 15:11

Page 1 of 2

CANVAS 2 Idaho State Police

M23000114

Supplement No 0005

Idano State I Siloc
Narrative State of the State of
up and looked out the window towards the intersection of 19th and Washington St. had already left for work and provided his contact information. did not see anything, just heard noises.
9. Boise, Idaho, heard sounds. She did not look out the windows, just heard sounds.
10. Apartment above Boise, Idaho, no contact.
11. Boise, Idaho, was sitting out back on the patio of the house and heard gunshots. grabbed his dog, and they went inside the house. He heard the gunshots getting closer.
12. Boise, Idaho, heard a series of bangs. She saw an individual run and then two cars driving fast. Heard the big volley of bangs then it went quiet.
13. Boise, Idaho, no contact.
14. Boise, Idaho, was asleep and woke to the sound of fireworks. bunch of police car sirens, and he went upstairs. He heard the second round of noise. did not see anything.
15. Boise, Idaho, no contact.
16. Boise, Idaho, front door open, no answer.
17. Boise, Idaho, heard a noise around 10:45 P.M., which sounded like a full magazine of shots. He heard sirens, then more shots.
18. Boise, Idaho, no contact.
19. Boise, Idaho, no contact.
20. Boise, Idaho, no contact.
21. Residence had already been contacted.
22. I called and spoke to him while he was at work. He was sitting on the couch by the front and heard what he thought was fireworks. He heard the sound getting closer and he got up to look out the taller windows towards the intersection of Washington Street and 19th Street. The intersection was dark and he saw a bunch of flashes. He then saw spotlights moving then saw a body on the roadway. He saw a bunch of police officers and a dog approach; the body didn't move. Officers moved in and secured the body then started CPR.

CANVAS 4 Idaho State Police

M23000114

Supplement No 0007

Reported Date
08/14/2023
Rpt/Incident Typ
AGCY ASST
Member#/Dept ID#
MILLAR, JAMES

700 S. Stratford Drive Meridian, ID 83642 Phone (208)884-7000

Agency		Case	e No	Supplement No	Supplement No Reported		Reported Time	Status			
Idaho State Police		M2	3000114	4 0007	08/1	4/202	3 10:31	Investi	igate		
Rpt/Incident Ty AGENCY		T OTHE	R								
ocation 19TH S	TREET	AND WA	SHING	TON ST	REET					City BOIS	E
county	Region B3	From Date 07/27	/2023	Member#/Dept ID# 3882/MILLAR, JAMES						Para .	
			Entered B 3882	,				RMS Transfer Successful	Prop Trans S Succes		Property? None
Report Title CANVAS 4				Approving Officer 3424			Approval Date 08/14/2023		0.00	Approval Time 14:49:06	
Summ	arv Na	arrativ	е	STATE OF THE PARTY.	A THURSDAY			A 20 15 0 18	THE TAX	STORE OF THE	A STATE

On July 27, 2023, Idaho State Police Detectives responded to assist as part of the Critical Incident Task Force (CITF). Idaho State Police canvassed the area of 19th Street and Washington Street in Boise, Ada County, Idaho. The subject of the interviews was an Officer involved Shooting that occurred on July 26, 2023, at approximately 10:40 PM.

SUSPECT 1: JUKER, MACEY JADEN									
Involvement Invi No Type	Name								
SUSPECT 1 Indivi	dual JUKER, MACEY JADEN								
MNI Race Sex	DOB Age Ethnicity Juvenile? Height Weight								
1055127 White Male									
Hair Color	Eye Color Res Status OFN_INVL Vic/Ofnd Age								
Blond or Strawberry	Blue Resident 1 28								
Diena er beramberry	Date Reparent 1								
WITNESS 2:	以上是中国的社会区内的文化。 在1000年1600年,中国的政治、中国中国的政治、共和国的政治、中国的政治、企业、1000年,中国的政治、1000年,中国的政治、1000年,								
WITNESS 3:									
WITHESS 3.									

Report Officer	Printed At	
3882/MILLAR, JAMES	08/14/2023 15:13	Page 1 of 4

WITNES	S 4:			15755-0	3 8 8 8		200	14 50 - 74 5 5
Involvement	Invl No	Individual	Name					
WITNESS	4	Individual						
MITHEO	0.5				100 20 20			
WITNES	5 5:		10 miles					K E PONCAS
					-			
WITNES	S 6:		CONTROL S	100 to 100 to 100 to			14 日本の大学	
WITNES	S 7.			The state of	OVER NOT		100	
Involvement	loui No		and the same of th					
				3				
WITNES	S 8:							
				3				
WITNES	5 9.						ON A STATE OF	
MINES	J .		75		En El State	mint of the Helph	quality very live	COLUMN THE STATE OF
37								

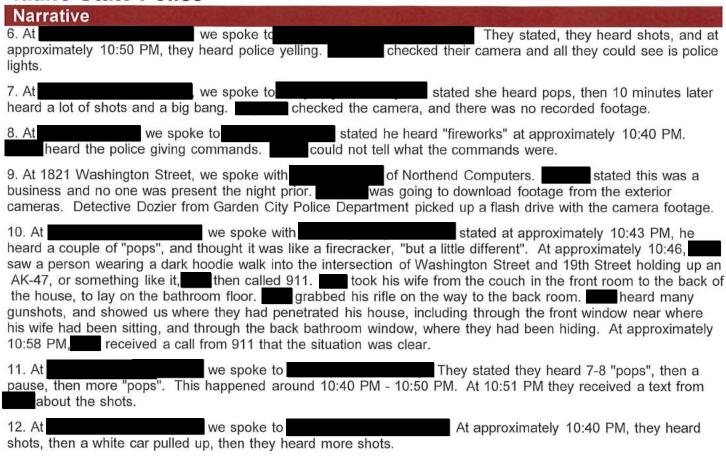
CANVAS 4 Idaho State Police

WITNESS 10:	医多种性性		
	-		
WITNESS 11:	Bern Service .		可能可是接收入。
WITNESS 42.			
WITNESS 12:			
	le?		
	3		
WITNESS 13:			
Narrative	THE PERSON NAMED IN	本性的情况	
1. On July 27, 2023, Idaho State Police Detection (CITF). Detective Fomin and I canvassed the	ctives responded to	assist as part of the C	critical Incident Task Force
Idaho. The subject of the interviews was an			
approximately 10:40 PM.			
3. At we spoke to daughter saw police running in the street and		at about 10:30 PM, he stated his cam	heard "pops" and his era only covered his front
porch, and he would check his side yard cam			
4. At there was no a	answer.		
5. At we spoke to 10-12 shots, then a pause, then more shots.	etate		at about 10:55 he heard talking about the incident
on the Northend Facebook page.	State	d the heighbors were	taiking about the incident
Report Officer	Delated At		
3882/MILLAR, JAMES	Printed At 08/14	/2023 15:13	Page 3 of 4

CANVAS 4 Idaho State Police

M23000114

Supplement No 0007



CANVAS 3 Idaho State Police

Administrative Information

M23000114


Supplement No 0006

Reported Date
07/26/2023
Rpt/Incident Typ
AGCY ASST
Member#/Dept ID#
WEINSTEIN, ANDREW

700 S. Stratford Drive Meridian, ID 83642 Phone (208)884-7000

Agency		n 1.	Case No		Supplement No	Reported Date		Reported Time	Status		
Idaho S		Police	M230	000114	0006	07/26/2	023	22:46	Investi	.gate	
Rpt/Incident Typ		m ommer									
Location	ASSIS	T OTHER								011	
718 N 2	००० म	трккт								BOISE	2
County	Region	From Date		From Time	Member#/Dept ID	h#				POISE	ă .
1A1	B3	07/26/2	023	22:46		INSTEIN,	ANIDE	FW			
Assignment	ЪЭ		tered By		signment	INSTEIN,		Transfer	Prop Trans St	at	Property?
DETECT	TVE DT	30-27-20 0 Yester 1 1700	027		ETECTIVE	DIST 3	0.000	ccessful	Succes		Yes
Report Title				proving Officer			oval Date		Approval Ti		103
CANVAS	3		555.5	830				2023	12:04		
0-1/00/2003/00/2003	-	annotine.	CI VA		A SA WEE		/ = -/		22101		HAVE THE REST.
		arrative									AND WALLEY
On July 2	6, 2023	, Idaho Stat	e Poli	ce Detect	tives respor	nded to an	Office	r Involved	Critical Inc	ident in	volving the
Boise Poli	ice Dep	artment. Th	ne incid	dent took	place arou	nd 19th St	and R	Resseguie S	St. in Boise	. Ada C	county, Idaho.
		27 COM IN CONTRACTOR (1983)			•		***************************************		200704 1704 1747 6 36 446 177	#CCONCERNSONES	
SUSPE	ECT 1	0: JUKEI	R.MA	CEY J	ADEN						
Involvement	Invi No	Туре		Name							A CONTRACTOR OF THE PARTY OF TH
SUSPECT	10	Indivi	dual	JUKEI	R, MACEY J	JADEN					
MNI	Race	Sex	DOB		Age E	thnicity	,	85 65 7	Juven	ile? Height	Weight
1055127	7 Wh	ite Male	9		28 1	Not of H:	spar	nic origi	in No	6'0	00" 200#
Hair Color	53000		Eye C	100000000000000000000000000000000000000	2011 1934 - 10 mm 10 10 10 10 10 10 10 10 10 10 10 10 10	N_INVL Vic/Ofnd					
Blond o	or Str	awberry	Blı	ie Res	ident 1	28					
							9-1				
WITNE	SS 1:				Contract of						
											3
WITNE	SS 2:										
	7.7.										

Supplement No



CANVAS 3 Idaho State Police

WITNESS O		
WITNESS 9:	1. 10. 10. 10. 10. 10. 10. 10. 10. 10. 1	AND THE SECOND
		-
Property		
Prop# Involvement InvI Date In Custody? Se	ecurity Tag No Item No No 230002764 1	
Description Ex.1 Flash drive with interviews	Тур	
Cat Data processing equipment Article Memory Module	IBRS Type Computer hardware,	software
Entered Date	4231047	
SUS SUS 10 Name JUKER, MACEY JADEN		Race Sex W M
DOB		
Narrative	nd to an Officer Involved O	ritical Incident involving the
1. On July 26, 2023, Idaho State Police Detectives responde Boise Police Department. The incident took place around 19 Idaho.		
2. The Ada County Critical Incident Task Force was mobilized as the lead investigative agency. Idaho State Police Detective		
3. Detective Brandon Eller and I, Interviewed	50.00	
4. reported the following during the interview:		
5. He was watching t.v. when he heard 5- or 6-gun shots but heard 3 more shots and went to call 911. The officers arrived before he heard more gun shots. He said the time between was approximately 5 minutes. He had a Ring camera, but it of the said the time between the said the time between the said the time between the said the said the time between the said t	and he heard approximat hearing the first shots until	ely 15-gun shots with a gap
6. No one was home at Boise, Idaho.		
7. Boise, Idaho was for sale and vacant.		
8. Detective Eller and I interviewed	Boise, Ida	aho.
9. reported the following during the interview:		
10. She was awake due to having food poisoning at approximately that, she heard a bunch of gun shots. She did say she was be everything going on. She could see the lights from all the pole	usy due to being sick and	
11. Detective Eller and I attempted to interview the homeown the wife of the home through the Ring doorbell. She informed work and provided us with his information. I called	I us she was out of town, I	oise, Idaho. We contacted but her husband was at viewed him.
12. reported the following during the interview:		
13. He was walking home from Albertsons with his daughter		St when he heard
Report Officer Printe 4027/WEINSTEIN, ANDREW 08,	/14/2023 13:40	Page 3 of 4

CANVAS 3 Idaho State Police

M23000114

Supplement No 0006

Narrative

approximately 6 loud gun shots. He could tell it wasn't fireworks and walked at a fast-pace home with his daughters. He said once they got inside, they laid on the ground. After a few minutes they could hear sirens. He said his Ring camera didn't record anything.

AND THE PROPERTY OF THE PROPER
14. Detective Eller and I interviewed Boise, Idaho.
15. reported the following during the interview:
16. They were downstairs in their house and went upstairs to go to bed at approximately 10:45 P.M. They could see police outside and an officer told them everything was safe.
17. The residents of Boise, Idaho were out of the county.
18. No one was home at Boise, Idaho.
19. Detective Eller and I interviewed Boise, Idaho.
20. reported the following during the interview:
21. She was awoken sometime around 10:30 P.M. to what sounded like someone knocking on her door. It sounded like four really fast knocks, it was loud and close. She waited a minute then went and looked out the from window. She didn't see anything just heard sirens and went back to bed. At 10:43 P.M. she heard an exchange of gun fire. She got up and went back to the living room. It sounded like a couple pops then rapid fire. The gun fire stopped, and she just kept hearing sirens. She could see a car parked across the street with its parking lights on but couldn't tell if it was a police car or just a random car.
22. Detective Eller and I interviewed Boise, Idaho.
23. The reported the following during the interview:
24. There was a burst of gun fire it was quiet for a few minutes followed by more gunfire. said he could tell it was different guns due to the sounds being different.
25. The residents of Boise, Idaho, were out of town at the time of the incident.
26. Detective Eller and I interviewed Boise, Idaho.
reported the following during the interview:
28. At approximately 10:40 P.M. she heard pops in succession and started counting them after three, there was about 13 shots. She heard a lot more pops and could hear sirens. The gun shots sounded very close. The second series of gun shots sounded like fireworks due to the amount of gun shots. She ended up going to bed at around midnight.
29. Attempted to contact Boise, Idaho. No answer.
Evidence Tag#230002764
Item #1 Interview Audio

Resources Assigned

Unit 3455 Primary Flag

Assigned 22:25:54 Disposition ACT-Activity

Complete

Enroute 22:25:54 Staged

Incident Detail Report

Data Source: Data Warehouse
Incident Status: Closed
Incident number: 23-0237393
Case Numbers: GPD23-001433, MPD23-004787, GPD23-001435,
BPD2023-312299, ACS23-007087
Incident Date: 77/26/2023 22:24:32
Report Generated: 4/4/2024 10:18:34

Incident Information Alarm Level: Problem: Agency: Jurisdiction: Division: Battalion: Incident Type: Priority: Determinant: Response 27 P2 - High Priority CRISIS-Crisis Law Enforcement Boise PD Boise PD Valley 3 Boise PD Valley 3 1V3TAC or 2V3Patrol - 12V3 Base Response#: Confirmation#: Taken By: Response Area: VAL323-0136237 07262023-0201952 Pisarski, Allison BPDV3 Response Plan: Command Ch: Primary TAC: Secondary TAC: Delay Reason (if any): Latitude: Disposition: Cancel Reason: Incident Status: ACT-Activity Complete Closed Certification: Longitude: 116213158 43627346 Incident Location County: Location Type: Cross Street: Map Reference: **Location Name:** ADA COUNTY Address: Apartment: N 20th St W RESSEGUIE ST/W ADA ST Building: City, State, Zip: **BOISE ID 83702** ental Information - Person PERSON 1 Comments: Type: 911 Cell PERSON 2 Name: Phone: PERSON 3 JUKER MACEY JADEN Unknown Name: Race: Age: Height: OLS: Gende 28 6'0 Weight: OLN: DOB: 200 SSN: Hair: Address: PERSON 4 juker macy ID Name: OLS: Race: Unknown PERSON 5 Race: Weight: OLN: Name: Height: OLS: SSN: DOB: Hair: Eyes: Address: PERSON 6 Race: OLS: White Name: Gender: PERSON 7 Unknown Race: Name: OLS: Supplemental Information - Vehicle
VEHICLE 1 - ID - PC Color1: WHI Plate Year: Model: Make Year: Make: Style: VIN: Nissan 4D ALTIMA 2020 VEHICLE 2 - ID - PC WHI Color1: License: Plate Year: Make: Ford Model: Make Year: F150 2015 **VEHICLE 3** - ID - PC Color1: Make: BLU Ford License: Plate Year: EDGE Model: Style: VIN: LL Make Year: VEHICLE 4 License: Plate Year: Model: Make Year: Color1: Make: Style: VIN: WHI - ID - PC Jeep LL CHEROKEE 1999 **VEHICLE 5** WHI Plate Year: 2022 YUKON XL Color1: Make: General Motor Corp. LL Model: Make Year: Call Receipt Caller Name: Method Received: MACY JUKER D Call Back Phone: Caller Type:
Caller Address:
Caller Building:
Caller City, State, Zip: 911 Cell ch 8 *** COMMAND POST ALBERTSONS 17/STATE $^{\prime}$ B010 Caller Location:
Caller Location Phone:
Caller Apartment:
Caller County: Time 22:24:20 22:24:20 22:25:19 22:29:56 22:25:54 22:25:54 22:33:42 20:22:44 Time Stamps
Description
Phone Pickup
1st Key Stroke
In Waiting Queue
Call Taking Complete
1st Unit Assigned
1st Unit Enroute Date 7/26/2023 7/26/2023 Description Time Use Received to In Queue 00:00:47 Received to In Queue
Call Taking
In Queue to 1st Assign
Call Received to 1st Assign
Assigned to 1st Enroute
Enroute to 1st Arrived
Incident Duration 7/26/2023 7/26/2023 00:05:24 00:00:35.2 00:01:34.2 Pisarski, Allison 7/26/2023 00:00:00.1 00:07:47.8 21:58:24 7/26/2023 1st Unit Arrived Closed 7/26/2023 7/27/2023 Yarnot, Kerrisa

Arrived 22:49:04

At Patient

Delay Avail

Complete 08:32:51 Odm. Odm. Cancel EnrouteArrivedReason

4/4/24,	10:18 AM				Inform Browser : - Reports - Incident Report		
3111 3451	N N	22:25:54 22:26:09	ACT-Activity	22:25:54 22:26:09	22:45:02	09:34:49 22:26:31	
3454 2662	N N	22:33:42 22:42:46	Complete ACT-Activity	22:33:42 22:42:46	22:33:42 22:52:15	03:14:26 02:33:05	
3459	N	22:42:51	Complete ACT-Activity	22:42:51	22:49:23	08:02:01	
2316 3113	N N	22:42:53 22:43:02	Complete AST-Assist	22:42:53 22:43:02	22:44:55 22:52:24	01:41:03 07:58:58	
3K91	N	22:43:06	Rendered ACT-Activity	22:43:06	22:52:47	03:03:06	
2652	N	22:43:08	Complete RA-Reassigned	22:43:08	22:45:19	01:10:03	CANP - Cancel/Clear
2651 4914	N N	22:43:08 22:43:10		22:43:08 22:43:10	22:45:49 22:46:42	05:14:21 20:22:44	Garioci/ Gloai
31T7 3115	N N	22:43:47 22:44:15	ACT-Activity Complete ACT-Activity	22:43:47 01:50:21	22:51:48	02:05:10 08:31:41	
2313	N	22:44:39	Complete ACT-Activity	22:44:39	01:52:27 22:52:31	13:55:17	
2317	N	22:44:59	Complete ACT-Activity	22:44:59	22:51:31	04:00:12	
2119	N	22:45:06	Complete ACT-Activity Complete	22:45:06		23:48:13	
2654	N	22:45:50	AST-Assist Rendered	22:45:50	23:15:31	03:10:21	
4615	N	22:45:50	ACT-Activity Complete	22:45:50	22:52:28	04:13:58	
3001 3122	N N	22:45:51 22:45:53	SUP-Supervisor Assist AST-Assist	22:45:51 22:45:53	22:52:49	03:53:55 08:36:37	
2655	N	22:45:57	Rendered	22:45:57	23:44:43	04:06:06	
4614 4610	N N	22:45:59 22:46:14	ACT-Activity Complete	22:45:59 22:46:14	22:52:17 22:46:15	01:25:57 01:40:58	
3680 3110	N N N	22:46:14 22:47:34 22:47:49	ACT-Activity	22:47:34 22:47:49	22:52:20 22:52:26	01:54:41 08:39:47	
S51	N	22:48:18	Complete ACT-Activity	22:48:18		22:49:33	
3452	N	22:48:20	Complete ACT-Activity Complete	22:48:20	22:55:09	07:03:03	
2311	N	22:48:56	AST-Assist Rendered	22:48:56	22:52:39	02:57:48	
7K92	N	22:50:38	AST-Assist Rendered	22:50:38	22:54:51	23:37:36	
S51 3682	N N	22:51:14 22:53:29	ACT-Activity Complete ACT-Activity	22:51:14 22:53:29	22:59:56	00:33:09 03:42:31	
721	N	22:53:41	Complete	22:53:41		23:10:24	
3451 2650	N N	22:54:25 22:56:15	SUP-Supervisor	22:54:25 22:56:15	23:01:26 22:56:20	01:53:21 03:43:50	CANP - Cancel/Clear
2310	N	22:56:24	Assist	22:56:24	22:56:25	03:53:38	
720 1001	N N	22:57:11 23:05:05		22:57:11 23:05:05	23:05:05	23:09:11 03:16:55	CANP - Cancel/Clear
2315	N N	23:05:39	ACT-Activity Complete	23:05:39	23:05:05 23:14:04	03:49:37	
4116 3450	N N	23:07:07 23:12:11	•	23:07:07 23:12:11	23:12:13	04:15:46 03:52:33	
781 5117 2324	N N N	23:16:14 23:27:04 23:40:34		23:16:14 23:27:04 23:40:34	23:35:55 00:07:14	04:25:00 12:52:18 23:41:56	
3K94	N	23:55:36	ACT-Activity Complete	23:55:36		00:01:46	
9010 720	N N	00:08:10 00:18:13	ACT-Activity Complete	00:08:10 00:18:13	00:08:10 01:26:31	04:25:10 06:55:32	
EG17 780	N N	00:26:10 00:26:56	Complete	00:26:10 00:26:56	01:04:02 00:26:56	03:16:06 18:12:01	
EG13 S304 S301	N N N	00:33:36 00:38:11 00:42:00		00:33:36 00:38:11 00:42:00	00:38:11 00:42:00	04:17:23 04:05:21 04:19:06	
3252	Ň	00:55:22	AST-Assist Rendered	00:55:22	01:25:49	01:41:56	
3914	N	00:56:12	AST-Assist Rendered	00:56:12	01:14:37	01:30:35	
3914 3925	N N	03:24:15 03:51:08	ACT-Activity Complete ACT-Activity	03:24:16 03:51:08	04:40:09	06:26:13 08:11:50	
S402	N	05:17:33	Complete	05:17:33	06:13:37	11:44:36	
S404 3451	N N	05:46:19 05:47:57	AST-Assist Rendered ACT-Activity	05:46:19 05:47:57	06:02:37 07:11:27	10:08:19 09:20:06	
710	N	06:14:58	Complete ACT-Activity	06:14:58	06:21:10	15:34:03	
1915	N	06:27:38	Complete ACT-Activity Complete	06:27:38	06:27:39	08:44:16	
S505	N	06:34:55	AST-Assist Rendered	06:34:55	07:08:15	09:24:41	
4316	N	06:55:10	AST-Assist Rendered	06:55:10	07:53:42	15:30:19	
1251 2229	N N	06:59:06 07:07:34	ACT-Activity Complete ACT-Activity	06:59:06 07:11:00	07:00:02 07:41:48	08:55:28 12:28:39	
4421	N	07:08:04	Complete AST-Assist	07:08:04	07:35:45	11:49:32	
4312	N	07:21:35	Rendered ACT-Activity Complete	07:21:35	08:13:38	11:49:11	
1250	N	07:22:22	ACT-Activity Complete	07:22:22	07:26:08	12:29:12	
4314	N	07:29:40	ACT-Activity Complete	07:29:40	07:48:30	12:34:28	
2226 4812	N N	07:39:32 07:45:04	ACT-Activity Complete CAN-Cancelled	07:39:32 07:45:04	07:52:04 08:00:52	07:58:24 08:24:34	
4311	N	07:47:37	AST-Assist Rendered	07:47:37	08:13:36	14:03:00	
4317 4811	N N	07:49:49 08:12:02	ACT-Activity Complete ACT-Activity	07:49:49 08:12:02	08:13:41 08:13:25	14:22:53 08:24:40	
ЮП	14	50.12.02	Complete	JJ. 12.02	05.10/20		

4/4/24,	10:18 AM			Info	rm Browser :		- Reports - Incident Report	
712	N	08:37:48	ACT-Activity	08:37:48				15:33:33
4724	N	08:39:24	Complete					12:18:47
4713 S402	N N	08:49:59 12:57:25	ACT-Activity	08:49:59 12:57:25	0	8:49:59		15:15:52 13:39:58
S402	N	13:40:42	Complete ACT-Activity	13:40:42	1	3:40:44		15:26:07
2651	N	15:04:31	Complete	15:04:31	1	5:23:13		15:33:46
	Assigned							
Unit 3455		b (BP1025)	\ (DD4004)					
3111 3451	Schimmel	Jonathon (BPD Inactiv , James (BP1057)	e) (BP1061)					
3454 2662	Sousa, Cı	ominic (BP1050) aig (BP995)						
3459 2316	Pollard, R	do, Steeli (BP1009) yan (BP994)						
3113 3K91	Johnson,	, Cameron (BP1066) Camron (BP906); K9,	Rico (PAT/NARC) (K9303)				
2652 2651	Dance, Cl	aron R (BP873) hristopher (BP1023)						
4914 31T7 3115	Stace, Se	hase (BP971) an T (BP750); Viens, A	llan J (BP759)					
2313 2317	Castro-Ca	k, Brady (BP997) astillo, Anthony (BP993 annor (BP961); Schultz); Stall, Mark (Silen	t Partner) (BP512)				
2119 2654	Claiborn,	Jamie L (BP864) ackie (BP960); Floyd, l	, ,					
4615 3001	Gray, Jon	ackie (BP960), Floyd, i athan (BP967) eve M [LT] (BP718)	EIIC (BP IU/ I)					
3122 2655	Britton, G	arrett (BP1075); Miles, Alex (BP950); Marshal						
4614 4610	Kingland,	Cody (BP945) Jason E [SGT] (BP753	,	F 1079)				
3680 3110	Kolos, Ca	meron (BP916) A [SGT] (BP840))					
S51 3452	Parsons,	Caleb L (SO5698) lan (BP1054)						
2311 7K92	Perez, Da	mien (BP1080); Poole Tysend [SGT] (GP133		C) (K0702)				
S51 3682	Parsons,	Caleb L (SO5698) Cliff (BP952); Vassallo	, ,					
721 3451	Isaacs, Tr	oy E (GP1345) , James (BP1057)	,					
2650 2310	Urian, Eri	R [SGT] (BP703) avis (BP936)						
720 1001	O'Gorman	n, James [SGT] (GP13: k A [SGT] (BP710)	26)					
2315 4116	Floto, Rol	pert (BP1076); Gifford, Kip D (BP575)	Nathan (BP972)					
3450 781		ew C [LT] (BP735) gh, John (GP1246)						
5117 2324	Shofner, S Anderson	lason (BP932) , Wayne G (BP853)						
3K94 9010	Figal, Chr	(PAT/NARC) (K9314); is [SGT] (MP3128)	,	958)				
720 EG17	Tucker, C	ı, James [SGT] (GP13: herie L (SO4255)	26)					
780 EG13	Neumann	Tyler [LT] (GP1323) , Germain H (SO4992)						
S304 S301	Buie, Mat	pert M (SO4904) thew D (SO4206)						
3252 3914	Sandoval	lson (BP1007) Kenneth (BP957); Sa		P957)				
3925 S402	Bienz, Bry	Nicholas Michael (BP ce E (SO5439); Johns		artner) (SO5597)				
S404 3451	Schimmel	Michael D (SO5061) , James (BP1057)						
710 1915	Morlock, A	yme [SGT] (GP1328) Andrew V (BP877)						
S505 4316	Rawson,	asey J (SO5530) Glen W (BP690)						
1251 2229	Miller, Ga	Steve H (BP806) rrett (BP1033)						
4421 4312 1250	Roth, Sha	r, Clifton (BP937) ne (BP917) A [SGT] (BP692)						
4314 2226	Harris, Da	ive S (BP857) dam (BP1040)						
4812 4311	Presnell,	Daniel (BP983) Kari J (BP646)						
4317 4811	Kincheloe	, Steve R (BPD Inactiv Penelope (BP7040); SI		2)				
712 4724	Rosen, Aa	aron S (GP1344) m J (BP681)	ater, blake A (bi oo	2)				
4713 S402	Corona, E	verett K (BP720)	on. Ben S (Silent P	artner) (SO5597): Bier	z. Bryce E (SO5439): J	ohnson. Ben S	S (Silent Partner) (SO5597)	
2651		nristopher (BP1023)	, (, (,,	,, (, .		(=====)	
Caution N No Cautio	otes n Notes found							
Permits	Information							
	luled Information							
	heduled Information							
Transport No Transp	s ports Information							
Transport No Transp	Legs orts Information							
Comment Date	Time	Use		Туре	Conf.	Comme		
7/26/2023 7/26/2023	22:24:5 22:25:0			Response Response		[2] "IDK I	IF YOU GUYS SHOULD COME IDK HO	
7/26/2023	22:25:3	7 SO6	171	Response		WELL"		LY HAVE OTHER WEAPONS POINTED AT ME AS
7/26/2023	22:25:5			Response		TÓ HIM		EEL THEM HITTING HIM AND THEYRE TALKING
7/26/2023 7/26/2023	22:26:0 22:26:1	9 SO6	171	Response Response		[6] UNK	ING HIM THEY'RE GOING TO KILL HIM HOW MANY PEOPLE ARE 23	
7/26/2023 7/26/2023	22:26:4 22:27:2	2 SO6	171	Response Response		[8] ADV I	RADIATION IS MELTING MY BRAIN" HE IS HOME ALONE // NO DOGS // NO	
7/26/2023 7/26/2023	22:27:5 22:28:2	1 Lee,	Jacob	Response Response		[10] is th	S RESPONDING *VERY* SLOW TO QUE his a 96 issue??	
7/26/2023	22:28:3	0 SO6	171	Response		[11] DISF	PASKED IF HE NEEDS MEDICS, HE SA	ID SEND A HELICUPTEK

4/4/24, 10:18	AM			Inform Browser : - Reports - Incident Report
7/26/2023	22:29:50	SO6171	Response	[12] CP HAS WEAPONS IN RES AN ASSAULT RIFLE, BUT WONT TELL DISP WHERE OTHER THAN "ITS RIGHT INFRONT OF ME"
7/26/2023	22:32:17	SO6171	Response	[13] DISP CLR 10
7/26/2023 7/26/2023	22:33:42 22:33:46	SO6350 SO6171	Response Response	[14] Backed up 3455 with 3454 [15] Duplicate call appended to incident at 22:33:46
7/26/2023 7/26/2023	22:34:01 22:34:07	SO6171 SO6171	Response Response	[16] CP IS BACK ON 911 ADVISING THAT THEYRE ON THE ROOF [Shared] [17] "I DONT WANT TO MAKE A SCENE WITH THEM I AGREE WITH THEM" [Shared]
7/26/2023	22:34:22	SO6171	Response	[18] "IF THEY COULD JUST STOP FOR A WHILE, THEN I'LL COMPLY WITH THEM" [Shared]
7/26/2023 7/26/2023	22:36:17 22:36:52	Lee, Jacob Howarth, Jonathon	Response Response	[19] 25 @ albertsons state/16 [Shared] [20] t4 [Shared]
7/26/2023	22:39:26	3111	Response	[21] [Notification] [Law Enforcement]-Problem changed from SUBJDOR-Subj At The Door to CRISIS-
7/26/2023	22:39:34	Lee, Jacob	Response	Crisis by Law Enforcement [Shared] [22] starting by 21 [Shared]
7/26/2023 7/26/2023	22:40:45 22:42:00	Lee, Jacob SO5960	Response Response	[23] according to macy he is very dk and bought some heroin. [Shared] [72] [Appended, 22:57:50] [1] CP JUST HEARD 2 LOUD BANGS POSS GUNSHOTS
7/26/2023	22:42:11	SO5960	Response	[73] [Appended, 22:57:50] [2] TO THE EAST OF LOCATION IN SUBDIVISION
7/26/2023 7/26/2023	22:42:46 22:43:43	SO5137 SO5137	Response Response	[24] Backed up 3455 with 2662 [Shared] [25] subj actively shooting [Shared]
7/26/2023	22:44:57	SO6229	Response	[26] N 20TH STREET NEEDS UNITS FOR CONTAINMENT SOUTH AND NORTH OF LOCATION (Shared)
7/26/2023	22:45:04	SO6229	Response	[27] 2652 COMING FROM NORTH [Shared]
7/26/2023 7/26/2023	22:45:24 22:46:25	SO6229 SO6229	Response Response	[28] UNITS CAN HEAR ACTIVE SHOOTING [Shared] [29] JUST NORTH OF [Shared]
7/26/2023	22:46:58	SO6229	Response	30 CURRENTLY HAS SUBJ IN CRISIS SHOOTING ROUNDS REACT TEAM SET UP
7/26/2023	22:47:14	SO6229	Response	[31] AK47 WASHINGTON AND 19TH SUBJ CAME UP TO LE // MALE IS IN CUST [Shared]
7/26/2023 7/26/2023	22:47:27 22:47:27	SO6044 SO6229	Response Response	[32] addl cp: stated there is ma walking nb on 19, crossing washington - was armed [Shared] [33] 3UNITS TO RESSIGUE AND 19TH COME IN TO THE NORTH [Shared]
7/26/2023 7/26/2023	22:47:46 22:47:47	SO6044 SO6229	Response Response	[34] Isw dark hoodie, shorts [Shared] [35] 2662 2654 76 TO 19/RESS [Shared]
7/26/2023	22:47:55	SO6229	Response	[36] 2654 SHOTS FIRED [Shared]
7/26/2023 7/26/2023	22:48:19 22:48:37	SO6229 SO6229	Response Response	[37] SHOTS FIRED [Shared] [38] WASHINGTON [Shared]
7/26/2023 7/26/2023	22:48:38 22:48:47	SO6044 SO6229	Response Response	[39] [Shared] [Shared] [40] SUBJ UNRESPNSICVE ATT [Shared]
7/26/2023	22:49:00	SO6229	Response	[41] MULTI TRAFF UNITS SHURT DOWNT EHY ARE IN INTERSECTION [Shared]
7/26/2023 7/26/2023	22:49:13 22:49:15	SO6229 SO6228	Response Response	[42] 2316 HAS GUN ON HIS CHEST NOT MOVING [Shared] [44] medics to stage [Shared]
7/26/2023 7/26/2023	22:49:15 22:49:50	SO6228 SO6229	Response Response	[43] Multi-Agency Emergency Services Incident #: 23-0029311 [45] 18/WASHINGTONA ND 20./WASHINGTON TO STOPP TRAFF [Shared]
7/26/2023	22:49:54	SO5874	Response	[46] Problem changed from PDEMER-Assist PD Emergent to PDNOTIFY-Assist PD NOTIFY AIQ by
7/26/2023	22:49:59	SO6229	Response	Emergency Services [Shared] [47] EVERYONE NEEDS TO APPROACH FROM NORTH [Shared]
7/26/2023	22:50:08	SO6347	Response	[48] Duplicate call appended to incident at 22:50:08 [Shared]
7/26/2023 7/26/2023	22:50:10 22:50:12	SO6229 SO5874	Response Response	[49] AWASHING BLOCKING TRAFF [Shared] [50] Automatic Case Number(s) issued for Incident #[23-0029311], Jurisdiction: Ada County. Case
7/26/2023	22:50:33	SO6229	Response	Number(s): ACP23020105. requested by EMS30. [Shared] [51] JOHNSON AND RUSH AT 20/18 WASHINGTON [Shared]
7/26/2023	22:50:47	SO6229	Response	[52] FRANKLIN AND 18TH //3459 [Shared]
7/26/2023	22:50:49	SO6347	Response	[53] CP CALLING FROM AND HEARS THE SHOTS BEING FIRED, NOTHING SEEN - ADVD TO STAY INSIDE [Shared] [54] 1001 TAKING COMMAND//1MA DOWN STILL HAS RIFLE [Shared]
7/26/2023	22:51:05	SO6229	Response	[54] 1001 TAKING COMMAND//1MA DOWN STILL HAS RIFLE [Shared] [55] EVERYONE HOLD MOVING UP FROM THE WEST // NONCOMPLIENT BUT DOWN AND
7/26/2023	22:51:34	SO6229	Response	WILL USE K9 TO PULL RIFLE OFF MALE [Shared]
7/26/2023	22:52:01	SO6347	Response	[56] ANOTHER CP CALLING FROM ALSO HEARING SHOTS THAT SEEM TO BE CLOSE, ADVD TO STAY INSIDE [Shared]
7/26/2023 7/26/2023	22:52:19 22:52:25	SO6229 SO6229	Response Response	[57] 19/RESSUGUE WITH A SHEILU [Shared] [58] GRAB 50 [Shared]
7/26/2023	22:52:32	SO5960	Response	[59] ANOTHER CP STATED ITS WEST OF ALBERTSONS ON STATE [Shared]
7/26/2023 7/26/2023	22:52:33 22:53:06	SO6229 SO6229	Response Response	[60] 40 23 [Shared] [61] 2651 SIT REP ATT - ALL OFFICERS POSS UNOCCOUNTED FOR [Shared]
7/26/2023 7/26/2023	22:54:22 22:54:40	Isaacs, Troy E SO6044	Response Response	[62] Secondary Location for 721: [63] TIME AND SECURITY FOR ALL UNITS ON INCIDENT - BEING COMPLETED ATT [Shared]
7/26/2023	22:54:59	SO5874	Response	[64] Automatic Case Number(s) issued for Incident #[23-0029311], Jurisdiction: Boise FD. Case
7/26/2023	22:55:20	SO5960	Response	Number(s): BF23014317. requested by E9. [Shared] [65] [Notification] [Law Enforcement]-
			•	BULLET WENT THROUGH HIS WINDOW. [SNARED] [66] *** MALE CALLING IN STATING HE WAS TOLD TO GET DOWN ON THE GROUND, IS IN A
7/26/2023	22:55:27	SO6347 SO6229	Response	BLU SHIRT, BLK/RED SHORTS - WANTED OFFICERS TO KNOW HE IS NOT ARMED [Shared]
7/26/2023 7/26/2023	22:55:48 22:55:59	SO6229	Response Response	[67] 1001 MOVING UP TO MAKE CONTACT [Shared] [68] STAGE MEDICS MEDICS 20/WASHINGTON [Shared]
7/26/2023 7/26/2023	22:56:07 22:57:19	SO6044 SO6229	Response Response	[69] [69] STAGE MEDICS MEDICS 20/WASHINGTON [Shared] [Shared] [70] [Notification] [Law Enforcement]-MEDICS TO 20/WASHINGTON [Shared]
7/26/2023	22:57:49 22:57:51	SO5960 SO6229	Response	[71] LINK: [23-0237409] to [23-0237393] because [23-0237409] appends to [23-0237393] [74] 3450 RELIEVE AND TAKING COMMAND 1001 [Shared]
7/26/2023 7/26/2023	22:58:11	SO6229	Response Response	[75] MEDICSCOME IN FROM 18TH [Shared]
7/26/2023	22:58:51	SO6229	Response	[76] MULTI INVOLVED SHOOTERS STAGE SOUTHSIDE OF INTERSECTION WASHINGTON/19 [Shared]
7/26/2023	22:59:57	SO6229	Response	[77] 2651 3122 3452 ARE CLEARING TARGET RES KEEP AIR CLEAR [Shared] [78] e9 confd code [Shared]
7/26/2023 7/26/2023	23:00:26 23:00:30	SO5874 SO6044	Response Response	[79] (WITNESSED THE MA WALKING)
7/26/2023	23:00:39	SO6229	Response	BULLET HOLES IN WINDOWS *** [Snared]
7/26/2023	23:01:01	SO6229	Response	[81] DAUGHTER IS OUT AT INTERSECTION TO NORTH WAS EXPECTED [Shared]
7/26/2023 7/26/2023	23:01:53 23:02:27	SO6229 SO6044	Response Response	[82] 2 ADD UNITS TO TARGET RES [Shared] [83] (HEARD THE SHOTS) [Shared]
7/26/2023	23:02:32	SO6229	Response	[84]
7/26/2023	23:02:39	SO5874	Response	WASHINGTON ST,BOISE, ID 83702. [Shared] [86] Secondary Location for M17: N 19TH ST / W WASHINGTON ST, N 19TH ST / W
7/26/2023	23:02:49	SO5874	Response	WASHINGTON ST,BOISE, ID 83702. [Shared]
7/26/2023	23:02:50	SO5874	Response	[87] Secondary Location for E9: N 19TH ST / W WASHINGTON ST, N 19TH ST / W WASHINGTON ST, BOISE, ID 83702. [Shared]
7/26/2023	23:03:27	SO6229	Response	[88] NEED TO CONFIRM DID ANY OFFICERS SEE SHOTS COME FROM RES
7/26/2022	20.00.40	TTMOLETE	Dorre	Υ
7/26/2023	23:03:49	TTMSInterface	Response	91] GOING TO FORCE ENTRY INTO RES TO CHECK AND MAKE SURE NO ONE NEEDS
7/26/2023	23:04:24	SO6229	Response	MEDICAL [Shared]
7/26/2023 7/26/2023	23:07:01 23:07:07	SO6229 SO6249	Response Response	[92] 3001 IC SUBJ AT 19/RESSIGUE [Shared] [93] Backed up 3455 with 4116 [Shared]
7/26/2023 7/26/2023	23:07:14 23:07:58	O'Gorman, James [SG SO6229		[94] Secondary Location for 720: [Shared] [95] 2651 TARGET RES SECURE (Shared)
7/26/2023	23:08:15	SO6229	Response	[96] 2651 DOING EVIDENCE SEARCH ATT [Shared]
7/26/2023	23:08:36	SO6229	Response	[97] 2651 IS THIS FAM THAT LIVES IN RES AND ARE THEY ALL ACCOUNTED FOR [Shared] [98] 2 RES MOTHER IN MAIN AND SON IN LOFT IN BACK ALL BUT SON ACCOUNTED FOR
7/26/2023	23:08:59	SO6229	Response	[Shared]
7/26/2023 7/26/2023	23:09:46 23:11:49	SO6229 SO5874	Response Response	[99] 2651ADV SON OWNS SEVERAL FIREARMS AND WAS SUBJECT CP [Shared] [100] EMS20 10-100 [Shared]
7/26/2023 7/26/2023	23:11:56 23:12:38	SO6229 Faulkner, Tysend [CPL	Response Response	[101] FIRST RES CLÈARED WORKING ON SECOND IN THE BACK [Shared] [102] 7K92 BLOCKING 19TH/WASHINGTON SOUTH SIDE [Shared]
7/26/2023	23:13:16	SO6229	Response	[103] 2651 2ND HOUSE IS CLEAR AND CONFIRMED IS CRIMESCENE NO INJ BUT WPNS
7/26/2023	23:14:08	SO6229	Response	AND SHELLS [Shared] [104] MULTI CASINGS ON PATIO [Shared]
7/26/2023 7/26/2023	23:15:32 23:16:14	SO6229 SO6249	Response Response	[105] COMMAND POST **** RESSQUIE AND 19TH ***** [Shared] [106] Backed up 3455 with 781 [Shared]
7/26/2023	23:16:43	SO6229	Response	[107] ALL UNIT'S ACCOUNTED FOR [Shared]
7/26/2023	23:16:58	SO6229	Response	[108] 2651 UNITS WITH FAM - WHATS THE GARAGE KEY PAD CODE [Shared] [109] WITNESS AND CAR WITH MULTI BULLET HOLES SEND THEM TO 19TH/RESSIGUIE
7/26/2023	23:17:54	SO6229	Response	[Shared]

4/4/24, 10:18	3 AM			Inform Browser :	- Reports - Incident Report
7/26/2023	23:18:22	SO6347	Response		[110] *** CP'S HOUSE WAS HIT WITH A BULLET,
7/26/2023	23:19:23	SO6229	Response		[Shared] [TTT] ALL UNITS ACCOUNTED FOR [Shared]
7/26/2023	23:19:52	SO6229	Response		[112] BEING LOCKED DOWN AND UNDER SURV3682 WITH COLOS AND MILES [Shared]
7/26/2023	23:21:30	SO6229	Response		[113] 3450 WHICH OFFICERS AT 18/WASHINGTON [Shared]
7/26/2023	23:21:38	SO6229	Response		[114] 3113 [Shared]
7/26/2023 7/26/2023	23:21:48 23:21:53	SO6229 SO6229	Response Response		[115] 3113 STARTING CRIMESCENE LOG AT LOCATION [Shared] [116] 19/STATE 3459 [Shared]
7/26/2023	23:22:09	SO6229	Response		[117] 3459 STARTING CRIME SCENE LOG AT THAT LOCATION [Shared]
7/26/2023	23:22:24	SO6044	Response	Υ	[118]
			•		[TT9]
7/26/2023	23:22:24	TTMSInterface	Response	Y	
7/26/2023	23:22:25	SO6044	Response	Y	[120]
1120/2020	20.22.20	330044	response		
7/26/2023	23:22:30	TTMSInterface	Response	Y	[1121]
7/26/2023	23:22:30	SO6325	Response		[122] S30 AND 9S50 COPY REQ FOR MUTUAL AID [Shared]
7/26/2023	23:23:08	SO6229 SO6229	Response		[123] UNIT AT 20/ RESSEGUIE ADV [Shared] [124] 20/RESSEGUIE POSS HOUSE SIDE PERIMITER IS THAT A GOOD AREA? [Shared]
7/26/2023 7/26/2023	23:23:39 23:23:49	SO6229 SO6229	Response Response		[124] ZU/RESSEGUIE POSS HOUSE SIDE PERIMITER IS THAT A GOOD AREA? [Shared]
7/26/2023	23:24:48	SO6229	Response		[126] 3680 HANDLING 20/WASHINGTON 20/ELLIS ARE OUTER PERM [Shared]
7/26/2023	23:24:59	SO6229	Response		[127] MEDIA AT 18TH AND WASHINGTON [Shared]
7/26/2023	23:26:53	SO6229	Response		[128] N 19TH -WINDOW ON SOUTH SIDE ALL PARTIES IN RES ARE C4 ARE C4 BULLET IN RES AND DAMAGE BUT ALL PEOPLE C4 [Shared]
7/26/2023	23:27:08	SO6229	Response		[129] GOING THROUGH INITAIL INTERVIEWS [Shared]
7/26/2023	23:27:36	SO6229	Response		[130] FATHER OF CP ABOUT TO BE 23 TRYING TO CORDINATE TO MEET HIM [Shared]
7/26/2023	23:27:53	SO6229	Response		[131] W WASHINGTON WAS HIT MULTITIMES UNITS CHECKING WELF [Shared] [132] 7K92 ADV HE SPOKE WITH MOTHER AND EVERYTHING IS OK AND CAN CLOSE CALL
7/26/2023	23:28:19	SO6350	Response		[Shared]
7/26/2023	23:28:35	SO6229	Response		[133] ALL SHOOTERS DETERMINGING IF ANY INVOLVED WITNESSES [Shared]
7/26/2023 7/26/2023	23:31:11 23:31:17	SO6229 SO6229	Response Response		[134] WHAT DIRECTION IS BEST TO COME INTO COMMAND POST [Shared] [135] COME IN FROM THE NORTH [Shared]
					[136] HAVE ALL INTERSECTIONS BLOCKED ATT CONTINUE TO LOCK DOWN UNIT CIT
7/26/2023	23:32:00	SO6229	Response		[Shared]
7/26/2023	23:32:33	SO6229	Response		[137] CONFIRMED SUSP STILL ON LOCATION FLYD STANDING OVER HIM NO
7/26/2023	23:32:58	SO6229	Response		TRANSPORT WILL BE NEED [Shared] [138] RES AT WASHINGTON ARE OKAY BUT RES HAS MULTI BULLET HOLES [Shared]
7/26/2023	23:36:18	SO6350	Response		[139] LINE 13Z ENTERED IN ERROR [Shared]
7/26/2023	23:36:33	7K92	Response		[140] Requested Case Number(s) issued for Incident #[23-0237393], Jurisdiction: Garden City PD.
			•		Case Number(s): GPD23-001433. requested by 7K92. [Shared] [141] BLOCKED 19TH BETWEEN STATE/WASHINGTON AND ASSISTED WITH TAPING OFF
7/26/2023	23:37:31	Faulkner, Tysend [CPL]	Response		SCENE [Shared]
7/26/2023	23:40:14	SO6229	Response		[142] IF ÀNYONÉ IS COMING IN AND OUT OF AREA SENDING THEM TO RED TAPE AREA
7/26/2023	23:40:48	SO6229	Response		[Shared] [143] STILL STABILIZING JUST SEND ANYONE TO C.P. [Shared]
7/26/2023	23:41:42	SO6229	Response	Υ	[144]
7/26/2023	23:42:01	SO6229	Response		145 ¹ 231119/WASHINGTON PLT MULTI BULLET HOLES [Shared]
7/26/2023 7/26/2023	23:42:29 23:42:48	SO6229 SO6229	Response Response		[146] FOR ANYONE REQ TO GO CONTACT LT RANSOM USE ENTRÂNCE 5 [Shared] [147] 2311 PLT PARKED EAST 19/WASHINGTON WITH MULTI BULLET HOLES [Shared]
7/26/2023	23:42:57	SO6229 SO6229	Response	Υ	[147] 2311 PET PARKED EAST 19/WASHINGTON WITH MOLIT BOLLET HOLES [SHARED]
7/26/2023	23:43:05	TTMSInterface	Response	Y	
1120/2023	23.43.03	Trivioliteriace	rteaponae		23:43
7/26/2023	23:43:11	TTMSInterface	Response	Y	23:43:11) was attached to the incident.
7/26/2023	23:44:18	SO6229	Response		[151] *********3001 ESTABLISHED COMMAND POST ALBERTSONS 17/STATE ***************
1120/2023	23.44.10	300229	rteaponae		[Shared]
7/26/2023	23:45:36	SO6229	Response		[153] Secondary Location for 3450: ALBERTSONS 1650 W STATE, 1650 W STATE ST,BOISE, ID 83702. [Shared]
7/26/2023	23:45:36	SO6229	Response		[152] Secondary Location for 3001: ALBERTSONS 1650 W STATE, 1650 W STATE ST,BOISE, ID
					83702. [Shared]
7/26/2023 7/26/2023	23:47:27 23:47:39	SO6229 SO6229	Response Response		[154] LIN TO GILLIAM DONE A COOUPLE INTERVIEWS AND HAS ENOUGH TO MEET [Shared] [155] GO AHEAD STAY THERE UNIT ON THE WAY WITH GC CIT GUYS [Shared]
					[156] HAD A BULLET GO THROUGH THE HOUSE
7/26/2023	23:54:29	SO5960	Response		[Shared]
7/27/2023	00:03:27	BP718	Response	Υ	[157] [Query] 3001, Mobile - Person Inquiry
112112023	00.03.27	BF710	Response	'	int.
7/27/2023	00:06:34	E9	Response		[158] [Emergency Services] has closed their incident [23-0029311]
7/27/2023	00:08:07	SO6229	Response		[159] LINN ÜRIANDO YOU HAVE A MEDIA POINT? NO BUT WILL GET ON IN A MIN ADV THEY ARE SETTING UP CAMERAS OUTSIDE THE PERIM [Shared]
7/27/2023	00:08:10	SO6249	Response		[160] Backed up 3455 with 9010 [Shared]
7/27/2023	00:08:12	SO6249	Response		[161] Requested Case Number(s) issued for Incident #[23-0237393], Jurisdiction: Meridian PD. Case
					Number(s): MPD23-004787. requested by 9010. [Shared] [162] 7K92 TO LINN ANYONE AT THE BELIEVE WAS BRAMPTON [Shared]
7/27/2023	00:08:32	SO6229	Response		[162] 7K92 TO LINN ANYONE AT THE BELIEVE WAS BRAMPTON [Shared] [163] Secondary Location for 9010: N 17 TH ST / W STATE ST, N 17TH ST / W STATE ST, BOISE, ID
7/27/2023	00:08:39	SO6249	Response		83702. [Shared]
7/27/2023	00:09:08	SO6229	Response		[164] URIAN LINN SET MEDIA AT RITE AID 15/STATE [Shared]
7/27/2023	00:09:24	SO6229	Response		[165] *********** MEDIA 15TH./STATE*********** [Shared] [166] URIAN LINN *********************************
7/27/2023	00:10:00	SO6229	Response		THE NORTHSIDE ********* [Shared]
7/27/2023	00:11:05	SO6229	Response		[167] ALSO IF YOU GOT CIT'S IF THERES SCREENS OR SOMETHING WOULD HELP YEAH
7/27/2023	00:11:07	SO6229	Response		WE GOT UNITS THAT CAN HELP [Shared] [168] 3450 OFFICER POOLE AND PEREZ DOING 2ND RES CANVAS IN AREA OF OIS [Shared]
7/27/2023	00:18:36	SO6229	Response		[169] TO PIETRZAK DO YOU GOT TIMES FOR ANYONE RELEASED FROM SCENE? [Shared]
7/27/2023	00:18:38	SO6249	Response		[170] Secondary Location for 781:
			F 2.100		[Medium] [Information] ***
7/27/2023	00:18:39	Automatic by System	Response		If we get a 911 call from a LL that comes back to the facility, call the main hurse's station at
		, ,	•		for a specific room based on the phone number the call came from. *** [Shared]
7/27/2023	00:18:39	Automatic by System	Response		[Medium] [Information] *** If we get a 911 call from a LL that comes pack to the facility, call the main nurse's station at
112112020	JU. 10.JB	Automatic by Gysteill	. reaponse		for a specific room based on the phone number the call came from. *** [Shared]
7/27/2023	00:18:39	SO6229	Response		[173] NEGATIVE [Shared]
7/27/2023	00:19:16	SO6249	Response		[175] Secondary Location for 781: G19, 301 E 50TH ST,GARDEN CITY, ID 83714. [Shared] [174] TIMES SHOULD BE NOW FOR THOSE LEAVING DOESNT HAS NAMES FOR ALL
7/27/2023	00:19:16	SO6229	Response		ESCORTS BUT TRAVIS HAS NOTES OF ALL NVOLVED AND ESCORTS [Shared]
7/27/2023	00:19:50	SO6229	Response		[176] EACH INTERSECTION SHOULD HAVE AN OFFICER AT IT SO JUST HAVE THEM CHECK
7/27/2023	00:19:59	SO6229	Response		IN WITH THAT OFFICER [Shared] [177] ******** INVOLVED AND ESCORTS GOING OUT OF SCENE***** [Shared]
7/27/2023	00:19:59	SO6229 Sousa, Craig	Response		[177] INVOLVED AND ESCORTS GOING OUT OF SCENE INVOLVED AND ESCORTS GOING GOING OUT OF SCENE INVOLVED AND ESCORTS GOING
7/27/2023	00:20:53	Sousa, Craig	Response		[179] Officer Castillo escorting Officer Sousa in venicle 410 [Shared]
7/27/2023	00:23:39	SO6249	Response		[180] Secondary Location for 3115:
7/27/2023	00:25:21	Viens, Allan J	Response		[181] Secondary Location for 31T7: 19, [Shared]
7/27/2023	00:26:10	SO6249	Response		[182] Backed up 3455 with EG17 [Shared]
7/27/2023	00:26:56	SO5960	Response		[183] Backed up 3455 with 780 [Shared]
7/27/2023	00:26:59	SO5960	Response		[184] Requested Case Number(s) issued for Incident #[23-0237393], Jurisdiction: Garden City PD. Case Number(s): GPD23-001435. requested by 780. [Shared]
7/27/2023	00:29:42	Schimmel, James	Response		[185] Secondary Location for 3451:
7/27/2023	00:32:38	Parsons, Caleb L	Response		[186] Held perimiter at 18th/washington. No other action taken. [Shared]
7/27/2023	00:34:28	31T7	Response		[187] Requested Case Number(s) issued for Incident #[23-0237393], Jurisdiction: Boise PD. Case
7/27/2023	00:36:13	SO6171	Response		Number(s): BPD2023-312299. requested by 31T7. [Shared] [188] 4116 ESCORTING 1001 TC
7/27/2023	00:36:28	SO6171	Response		[189] Secondary Location for 4116:
112112020	50.50.20	000171	. reaponse		1344 Secondary Location for 1001:
	00:36:41	SO6171	Response		1190 Secondary Location for 1001:
7/27/2023					155 H. 000 (15) H.
7/27/2023 7/27/2023	00:38:11	SO5960	Response		[191] Backed up 3455 with S304 [Shared]
	00:38:11 00:38:31	SO5960 SO5960	Response Response		[191] Backed up 3455 with S304 [Shared] [192] Secondary Location for S304:
7/27/2023					

4/4/24, 10:18	AM			Inform Browser:	- Reports - Incident Report
7/27/2023	13:00:30	TTMSInterface	Response	Υ	
7/27/2023 7/27/2023 7/27/2023	13:05:49 13:06:16 14:02:31	SO6281 SO6281 Fratusco, Kari J	Response Response Response		
7/27/2023	14:30:45	SO6281	Response	Υ	
7/27/2023 7/27/2023	14:32:46 14:45:21	SO6281 SO5137	Response Response		
7/27/2023	15:02:45	SO4722	Response	Y	
7/27/2023	15:33:42	Dozier, Jayme [SGT]	Response		

Address Changes No Address Changes

No Address Char	iges					
Priority Changes No Priority Chang	ges					
Alarm Level Char No Alarm Level C						
Activity Log Date	Time	Radio	Activity	Location	Log Entry	User
7/26/2023 7/26/2023 7/26/2023	22:24:36 22:24:53 22:25:15		Sector Change Read Comment Incident Priority Change	N 20TH ST	From Sector No Sector to Sector VALLEY Comment for Incident 080 was marked as read. Incident priority changed from P2 - High Priority to P2 - High	SO6171 SO6171
7/26/2023	22:25:15		Problem Nature	N 20TH ST	Priority Incident problem nature changed from <blank> to SUBJDOR</blank>	
7/26/2023	22:25:19		ANI/ALI Statistics		Subj At The Door~LAW INT Insert:Jul 26 2023 22:24:19 / INT SendNP:Jul 26 2023 22:24:19 / WS RecvNP:Jul 26 2023 22:24:19 / WS	SO6171
7/26/2023	22:25:54	3455	Dispatched	MARK STALL DRIVEWAY\N MARK	Process:Jul 26 2023 22:25:19 N 20th St; Response Number: VAL323-0136237;	SO5137
7/26/2023	22:25:54	3455	Enroute	STALL PL N 20th St	Responding From = MARK STALL DRIVEWAY\N MARK	SO5137
7/26/2023	22:25:54	3111	Dispatched	MAPLE GROVE\N MAPLE	STALL PL. N 20th St; Response Number: VAL323-0136238;	SO5137
7/26/2023 7/26/2023	22:25:54 22:25:54	3111 3111	Update Sector Enroute	GROVE RD N 20th St N 20th St	From Sector BENCH to VALLEY Responding From = MAPLE GROVE\N MAPLE GROV	SO5137 ESO5137
7/26/2023	22:25:59		Premise History Access		RD. Premise History Viewed	SO6171
7/26/2023 7/26/2023	22:26:09 22:26:09	3451 3451	Dispatched Enroute	FRANKLIN\E FRANKLIN ST N 20th St	N 20th St; Response Number: VAL323-0136239; Responding From = FRANKLIN\E FRANKLIN ST.	3451 3451
7/26/2023 7/26/2023	22:26:31 22:26:33	3451	Available Premise History Access	N 20th St	Unit Cleared From Incident 23-0237393 Premise History Viewed	3451 SO6171
7/26/2023	22:26:41		Read Incident		Incident 080 was Marked as Read.	SO5137
7/26/2023 7/26/2023	22:26:41 22:26:45		Read Comment Read Comment	N 20th St	Comment for Incident 080 was Marked as Read. Comment for Incident 080 was marked as read.	SO5137 SO6171
7/26/2023	22:26:59		Incident Primary TAC Channel	_	Primary TAC Channel BPD OPS 10 - Zone A Ch 10 has beer added.	n SO5137
7/26/2023 7/26/2023	22:26:59 22:27:15		Read Comment UserAction		Comment for Incident 080 was Marked as Read. User clicked Exit/Save	SO5137 SO5137
7/26/2023	22:27:22		Read Comment	N 20th St	Comment for Incident 080 was marked as read.	SO6171
7/26/2023 7/26/2023	22:29:56 22:30:19		UserAction UserAction		User clicked Exit/Save User clicked Exit/Save	SO6171 SO6249
7/26/2023 7/26/2023	22:31:01 22:31:01		Premise History Access Premise History Access		Premise History Viewed Premise History Viewed	SO6229 SO6171
7/26/2023	22:31:07		UserAction		User clicked Exit/Save	SO6229
7/26/2023 7/26/2023	22:31:25 22:32:18		Premise History Access UserAction		Premise History Viewed User clicked Exit/Save	SO6171 SO6171
7/26/2023	22:32:35	3455	Reset System Timer	EMERALD\W EMERALD ST	[Timer] Reset System Timer [Reset Reason] Default [Next Late Check Time] 7/26/2023 22:42:35	SO6171
7/26/2023	22:32:35	3111	Reset System Timer	FAIRVIEW\W FAIRVIEW AVE	[Timer] Reset System Timer [Reset Reason] Default [Next Late Check Time] 7/26/2023 22:42:35	SO6171
7/26/2023	22:33:42	3454	Dispatched	MAPLE GROVE\N MAPLE GROVE		SO6350
7/26/2023	22:33:42	3454	Enroute	N 20th St	Responding From = MAPLE GROVE\N MAPLE GROVE RD.	SO6350
7/26/2023 7/26/2023	22:33:42 22:33:42	3454 3455	On Scene Unit Backed up	N 20th St EMERALD\W EMERALD ST	Backed up with 3454	SO6350 SO6350
7/26/2023	22:33:46	3433	Duplicate Call Warning		Duplicate Call Warning - New call appended to incident	SO6171
7/26/2023 7/26/2023	22:33:46 22:34:51		Supplemental Information UserAction	N 20th St	Supplemental Person record 1309643 - was added for User clicked Exit/Save	SO6171 SO6171
7/26/2023 7/26/2023	22:38:00 22:38:24		UserAction UserAction		User clicked Exit/Save User clicked Exit/Save	SO6249 SO6171
7/26/2023	22:39:26		Problem Nature	N 20th St	Incident problem nature changed from SUBJDOR-Subj At Th Door to CRISIS-Crisis	
7/26/2023	22:39:26		Problem Nature	N 20th St	ID # 5181080 A Change in the Problem Nature from SUBJDOR-Subj At The Door to CRISIS-Crisis	Mobile1
7/26/2023	22:42:46	2662	Dispatched	18TH\S 18TH ST	N 20th St; Response Number: VAL323-0136255;	SO5137
7/26/2023 7/26/2023	22:42:46 22:42:46	2662 3455	Enroute Unit Backed up	N 20th St W STATE ST\N 18TH ST	Responding From = 18TH\S 18TH ST. Backed up with 2662	SO5137 SO5137
7/26/2023 7/26/2023	22:42:50 22:42:51	3459	UserAction Dispatched	EMERALD\W EMERALD ST	User clicked Exit/Save N 20th St; Response Number: VAL323-0136256;	SO6229 3459
7/26/2023	22:42:51 22:42:53	3459	Enroute	N 20th St	Responding From = EMERALD\W EMERALD ST.	3459
7/26/2023 7/26/2023	22:42:53	2316 2316	Dispatched Update Sector	18TH\S 18TH ST N 20th St	N 20th St; Response Number: VAL323-0136257; From Sector BENCH to VALLEY	2316 2316
7/26/2023 7/26/2023	22:42:53 22:43:02	2316 3113	Enroute Dispatched	N 20th St EMERALD\W EMERALD ST	Responding From = 18TH\S 18TH ST. N 20th St; Response Number: VAL323-0136258;	2316 3113
7/26/2023 7/26/2023	22:43:02 22:43:06	3113 3K91	Enroute Dispatched	N 20th St AIRPORT\W AIRPORT WAY	Responding From = EMERALD\W EMERALD ST. N 20th St; Response Number: VAL323-0136259;	3113 SO5137
7/26/2023	22:43:06	3K91	Update Sector	N 20th St	From Sector CW to VALLEY	SO5137
7/26/2023 7/26/2023	22:43:06 22:43:08	3K91 2652	Enroute Dispatched	N 20th St EASTMAN\W EASTMAN ST	Responding From = AIRPORT\W AIRPORT WAY. N 20th St; Response Number: VAL323-0136260;	SO5137 2652
7/26/2023 7/26/2023	22:43:08 22:43:08	2652 2651	Enroute Dispatched	N 20th St W WILLOW LN\W WILLOW LN	Responding From = EASTMAN\W EASTMAN ST. N 20th St; Response Number: VAL323-0136261;	2652 2651
7/26/2023	22:43:08	2651	Enroute	N 20th St	Responding From = W WILLOW LN\W WILLOW LN.	2651
7/26/2023 7/26/2023	22:43:10 22:43:10	4914 4914	Dispatched Update Sector	9TH\S 9TH ST N 20th St	N 20th St; Response Number: VAL323-0136262; From Sector CW to VALLEY	4914 4914
7/26/2023 7/26/2023	22:43:10 22:43:33	4914	Enroute Read Comment	N 20th St	Responding From = 9TH\S 9TH ST. Comment for Incident 080 was Marked as Read.	4914 SO5137
7/26/2023	22:43:39		Incident Primary TAC Channel		Primary TAC Channel has been modified from BPD OPS 10 Zone A Ch 10 to BPD OPS 8 - Zone A Ch 8.	
7/26/2023 7/26/2023 7/26/2023	22:43:42 22:43:43 22:43:47	31T7	Incident Late Read Comment Dispatched	N 20th St MARK STALL DRIVEWAY\N MARK STALL PL	Active incident marked as late Comment for Incident 080 was marked as read. N 20th St; Response Number: VAL323-0136263;	SO5137 31T7
7/26/2023	22:43:47	31T7	Update Sector	N 20th St	From Sector BENCH to VALLEY	31T7
7/26/2023 7/26/2023	22:43:47 22:43:47	31T7	Enroute Incident Late	N 20th St	Responding From = MARK STALL DRIVEWAY\N MARK STALL PL. Active incident marked as late	31T7
7/26/2023 7/26/2023	22:43:50 22:44:15	3115	UserAction Dispatched	BROADWAY\S BROADWAY AVE	User clicked Exit/Save N 20th St; Response Number: VAL323-0136268;	SO5960 3115
7/26/2023	22:44:15	3115	Enroute	N 20th St	Responding From = BROADWAY\S BROADWAY AVE.	
7/26/2023 7/26/2023	22:44:16 22:44:29		Incident Late UserAction	_	Active incident marked as late User clicked Exit/Save	SO5874
7/26/2023 7/26/2023	22:44:39 22:44:39	2313	Dispatched Update Sector	MARK STALL\N MARK STALL PL N 20th St	N 20th St; Response Number: VAL323-0136270; From Sector BENCH to VALLEY	2313 2313
7/26/2023	22:44:39	2313 2313	Enroute	N 20th St N 20th St	Responding From = MARK STALL\N MARK STALL PL.	2313
7/26/2023	22:44:39		Incident Late	-	Active incident marked as late	

4/4/24, 10:	18 AM		lı	nform Browser : Rep	oorts - Incident Report	
7/26/2023 7/26/2023	22:44:55 22:44:55	2316	On Scene Incident Late	N 20th St	Active incident marked as late	2316
7/26/2023	22:44:59	2317	Dispatched	OVERLAND\W OVERLAND RD	N 20th St; Response Number: VAL323-0136271;	2317
7/26/2023 7/26/2023	22:44:59 22:44:59	2317 2317	Update Sector Enroute	N 20th St N 20th St	From Sector BENCH to VALLEY Responding From = OVERLAND\W OVERLAND RD.	2317 2317
7/26/2023 7/26/2023	22:45:00 22:45:02	3111	Incident Late On Scene	N 20th St	Active incident marked as late	3111
7/26/2023 7/26/2023	22:45:02 22:45:06	2119	Incident Late Dispatched	MARK STALL\N MARK STALL PL	Active incident marked as late N 20th St; Response Number: VAL323-0136272;	2119
7/26/2023 7/26/2023	22:45:06 22:45:07	2119	Enroute Incident Late	N 20th St	Responding From = MARK STALL\N MARK STALL PL. Active incident marked as late	2119
7/26/2023	22:45:19	2652	On Scene	N 20th St		2652
7/26/2023 7/26/2023	22:45:19 22:45:49	2651	Incident Late On Scene	N 20th St	Active incident marked as late	2651
7/26/2023 7/26/2023	22:45:49 22:45:50	2654	Incident Late Dispatched	1055 N CURTIS RD\W CURTISIAN AVE	Active incident marked as late N 20th St; Response Number: VAL323-0136274;	2654
7/26/2023 7/26/2023	22:45:50 22:45:50	2654 4615	Enroute Dispatched	N 20th St 13TH\N 13TH ST	Responding From = 1055 N CURTIS RD\W CURTISIAN AVI	E. 2654 4615
7/26/2023	22:45:50	4615 4615	Update Sector Enroute	N 20th St N 20th St	From Sector CW to VALLEY	4615 4615
7/26/2023 7/26/2023	22:45:50 22:45:50	4013	Incident Late	N Zour St	Responding From = 13TH\N 13TH ST. Active incident marked as late	4013
7/26/2023 7/26/2023	22:45:50 22:45:51	3001	Incident Late Dispatched	MARK STALL DRIVEWAY\N MARK	Active incident marked as late N 20th St; Response Number: VAL323-0136276;	3001
7/26/2023 7/26/2023	22:45:51 22:45:51	3001 3001	Update Sector Enroute	STALL PL N 20th St N 20th St	From Sector CW to VALLEY Responding From = MARK STALL DRIVEWAY\N MARK	3001 3001
7/26/2023	22:45:52		Incident Late	<u> </u>	STALL PL. Active incident marked as late	
7/26/2023 7/26/2023	22:45:53 22:45:53	3122 3122	Dispatched Update Sector	FRANKLIN\W FRANKLIN RD N 20th St	N 20th St; Response Number: VAL323-0136277; From Sector BENCH to VALLEY	3122 3122
7/26/2023 7/26/2023	22:45:53 22:45:53	3122	Enroute Incident Late	N 20th St	Responding From = FRANKLIN\W FRANKLIN RD. Active incident marked as late	3122
7/26/2023	22:45:57	2655	Dispatched	UNNAMED STREET\N AMERICANA BLVD	N 20th St; Response Number: VAL323-0136278;	2655
7/26/2023	22:45:57	2655	Enroute	N 20th St	Responding From = UNNAMED STREET\N AMERICANA	2655
7/26/2023	22:45:57		Incident Late	<u> </u>	BLVD. Active incident marked as late	
7/26/2023 7/26/2023	22:45:59 22:45:59	4614 4614	Dispatched Update Sector	ELLIS\W ELLIS AVE N 20th St	N 20th St; Response Number: VAL323-0136279; From Sector CW to VALLEY	SO6229 SO6229
7/26/2023 7/26/2023	22:45:59 22:45:59	4614	Enroute Incident Late	N 20th St	Responding From = ELLIS\W ELLIS AVE. Active incident marked as late	SO6229
7/26/2023	22:46:01	3455	Reset System Timer	ELLIS\W ELLIS AVE	[Timer] Reset System Timer [Reset Reason] Default [Next Late Check Time] 7/26/2023 23:06:01	SO6044
7/26/2023	22:46:01	3111	Reset System Timer	1ST\N 21ST ST	[Timer] Reset System Timer [Reset Reason] Default [Next Late Check Time] 7/26/2023 23:06:01	SO6044
7/26/2023	22:46:01	3454	Reset System Timer	ELLIS\W ELLIS AVE	[Timer] Reset System Timer [Reset Reason] Default [Next Late Check Time] 7/26/2023 23:06:01	SO6044
7/26/2023	22:46:01	2662	Reset System Timer	ELLIS\W ELLIS AVE	[Timer] Reset System Timer [Reset Reason] Default [Next Late Check Time] 7/26/2023 23:06:01	SO6044
7/26/2023	22:46:01	3459	Reset System Timer		[Timer] Reset System Timer [Reset Reason] Default [Next	SO6044
7/26/2023	22:46:01	2316	Reset System Timer	RAMP FRK RD 19TH\N 19TH ST	Late Check Time] 7/26/2023 23:06:01 [Timer] Reset System Timer [Reset Reason] Default [Next	SO6044
7/26/2023	22:46:01	3113	Reset System Timer	EB I184\EB I184	Late Check Time] 7/26/2023 23:06:01 [Timer] Reset System Timer [Reset Reason] Default [Next	SO6044
7/26/2023	22:46:01	3K91	Reset System Timer	OVERLAND\WB I84	Late Check Time] 7/26/2023 23:06:01 [Timer] Reset System Timer [Reset Reason] Default [Next	SO6044
7/26/2023	22:46:01	2652	Reset System Timer	9TH\N 19TH ST	Late Check Time] 7/26/2023 23:06:01 [Timer] Reset System Timer [Reset Reason] Default [Next	SO6044
7/26/2023	22:46:01	2651		ELLIS\W ELLIS AVE	Late Check Time] 7/26/2023 23:06:01 [Timer] Reset System Timer [Reset Reason] Default [Next	SO6044
			Reset System Timer		Late Check Time] 7/26/2023 23:06:01	
7/26/2023	22:46:01	4914	Reset System Timer	STATE\W STATE ST	[Timer] Reset System Timer [Reset Reason] Default [Next Late Check Time] 7/26/2023 23:06:01	SO6044
7/26/2023	22:46:01	31T7	Reset System Timer	EMERALD\W EMERALD ST	[Timer] Reset System Timer [Reset Reason] Default [Next Late Check Time] 7/26/2023 23:06:01	SO6044
7/26/2023	22:46:01	3115	Reset System Timer	BROADWAY\S BROADWAY AVE	[Timer] Reset System Timer [Reset Reason] Default [Next Late Check Time] 7/26/2023 23:06:01	SO6044
7/26/2023	22:46:01	2313	Reset System Timer	FAIRVIEW\W FAIRVIEW AVE	[Timer] Reset System Timer [Reset Reason] Default [Next	SO6044
7/26/2023	22:46:01	2317	Reset System Timer	OVERLAND\W OVERLAND RD	Late Check Time] 7/26/2023 23:06:01 [Timer] Reset System Timer [Reset Reason] Default [Next	SO6044
7/26/2023	22:46:01	2119	Reset System Timer	EMERALD\W EMERALD ST	Late Check Time] 7/26/2023 23:06:01 [Timer] Reset System Timer [Reset Reason] Default [Next	SO6044
7/26/2023	22:46:01	2654	Reset System Timer	N CURTIS RD\W CURTISIAN AVE	Late Check Time] 7/26/2023 23:06:01 [Timer] Reset System Timer [Reset Reason] Default [Next	SO6044
7/26/2023	22:46:01	4615	Reset System Timer	13TH\N 13TH ST	Late Check Time] 7/26/2023 23:06:01 [Timer] Reset System Timer [Reset Reason] Default [Next	SO6044
7/26/2023	22:46:01	3001	Reset System Timer	MARK STALL DRIVEWAY\N MARK	Late Check Time] 7/26/2023 23:06:01 [Timer] Reset System Timer [Reset Reason] Default [Next	SO6044
				STALL PL	Late Check Time] 7/26/2023 23:06:01	
7/26/2023	22:46:02	3122	Reset System Timer	FRANKLIN\W FRANKLIN RD	[Timer] Reset System Timer [Reset Reason] Default [Next Late Check Time] 7/26/2023 23:06:01	SO6044
7/26/2023	22:46:02	2655	Reset System Timer	UNNAMED STREET\N AMERICANA BLVD	[Timer] Reset System Timer [Reset Reason] Default [Next Late Check Time] 7/26/2023 23:06:01	SO6044
7/26/2023	22:46:02	4614	Reset System Timer	ELLIS\W ELLIS AVE	[Timer] Reset System Timer [Reset Reason] Default [Next Late Check Time] 7/26/2023 23:06:01	SO6044
7/26/2023 7/26/2023	22:46:06 22:46:14	4610	UserAction Dispatched	RESSEGUIE\N 19TH ST	User clicked Exit ⁱ Save N 20th St; Response Number: VAL323-0136280;	SO6347 4610
7/26/2023 7/26/2023	22:46:14 22:46:14	4610 4610	Update Sector Enroute	N 20th St N 20th St	From Sector CW to VALLEY Responding From = RESSEGUIE\N 19TH ST.	4610 4610
7/26/2023	22:46:15	4610	On Scene	N 20th St	Responding From - Resolution 1911 St.	4610
7/26/2023 7/26/2023	22:46:42 22:47:13	4914	On Scene UserAction	N 20th St	User clicked Exit/Save	4914 SO6249
7/26/2023 7/26/2023	22:47:17 22:47:34	3680	UserAction Dispatched	15TH/S 15TH ST	User clicked Exit/Save N 20th St; Response Number: VAL323-0136283;	SO6228 3680
7/26/2023 7/26/2023	22:47:34 22:47:48	3680	Enroute UserAction	N 20th St	Responding From = 15TH\S 15TH ST. User clicked Exit/Save	3680 SO5960
7/26/2023 7/26/2023	22:47:49 22:47:49	3110 3110	Dispatched Update Sector	EMERALD\W EMERALD ST N 20th St	N 20th St; Response Number: VAL323-0136284; From Sector BENCH to VALLEY	3110 3110
7/26/2023	22:47:49	3110	Enroute	N 20th St	Responding From = EMERALD\W EMERALD ST.	3110
7/26/2023 7/26/2023	22:48:04 22:48:08		UserAction UserAction		User clicked Exit/Save User clicked Exit/Save	SO5137 SO5874
7/26/2023	22:48:18	S51	Dispatched	BARRISTER DRIVEWAY\W BARRISTER DR	N 20th St; Response Number: VAL323-0136285;	S51
7/26/2023 7/26/2023	22:48:18 22:48:18	S51 S51	Update Sector Enroute	N 20th St N 20th St	From Sector COUNTY to VALLEY Responding From = BARRISTER DRIVEWAY\W	S51 S51
7/26/2023	22:48:20	3452	Dispatched	MARK STALL DRIVEWAY\N MARK	BARRISTER DR. N 20th St; Response Number: VAL323-0136286;	3452
7/26/2023	22:48:20	3452	Enroute	STALL PL N 20th St	Responding From = MARK STALL DRIVEWAY\N MARK	3452
7/26/2023	22:48:35		Premise History Access		STALL PL. Premise History Viewed	SO6228
7/26/2023 7/26/2023	22:48:37 22:48:56	2311	UserAction Dispatched	FRANKLIN\W FRANKLIN RD	User clicked Exit/Save N 20th St; Response Number: VAL323-0136287;	SO6350 2311
7/26/2023 7/26/2023	22:48:56 22:48:56	2311 2311	Update Sector Enroute	N 20th St N 20th St	From Sector BENCH to VALLEY Responding From = FRANKLIN\W FRANKLIN RD.	2311 2311
7/26/2023	22:49:04 22:49:15	3455	On Scene	N 20th St		SO5137 SO6228
7/26/2023 7/26/2023	22:49:23	3459	MultiAgencyResponse On Scene	N 20th St	Generated Inc: Emergency Services Inc#: 23-0029311	3459
7/26/2023 7/26/2023	22:49:33 22:49:41	S51	Available UserAction	N 20th St	Unit Cleared From Incident 23-0237393 User clicked Exit/Save	S51 S06228
7/26/2023 7/26/2023	22:50:12 22:50:38	7K92	Premise History Access Dispatched	STATE\W STATE ST	Premise History Viewed N 20th St; Response Number: VAL323-0136288;	SO6171 7K92
				<u> </u>	_	

4/4/24,	10:18 AM		ı	nform Browser : Rep	orts - Incident Report	
7/26/2023		7K92	Update Sector	N 20th St	From Sector GC to VALLEY	7K92
7/26/2023 7/26/2023		7K92	Enroute UserAction	N 20th St	Responding From = STATE\W STATE ST. User clicked Exit/Save	7K92 SO5960
7/26/2023 7/26/2023	22:51:14	S51 S51	Dispatched Update Sector	EB I184\N COLE RD N 20th St	N 20th St; Response Number: VAL323-0136289; From Sector COUNTY to VALLEY	S51 S51
7/26/2023 7/26/2023	22:51:14	S51 2317	Enroute On Scene	N 20th St N 20th St	Responding From = EB I184\N COLE RD.	S51 2317
7/26/2023	22:51:32	2317	Read Comment	<u> </u>	Comment for Incident 080 was Marked as Read.	SO5137
7/26/2023 7/26/2023	22:51:48	31T7	Read Comment On Scene	N 20th St N 20th St	Comment for Incident 080 was marked as read.	SO6229 31T7
7/26/2023 7/26/2023			UserAction Read Comment	_	User clicked Exit/Save Comment for Incident 080 was Marked as Read.	SO5137 SO5137
7/26/2023 7/26/2023	22:52:14	2662	UserAction On Scene	N 20th St	User clicked Exit/Save	SO5137 SO6171
7/26/2023 7/26/2023	22:52:17	4614	On Scene Read Comment	N 20th St N 20th St	Comment for Incident 080 was marked as read.	SO6171 SO6229
7/26/2023 7/26/2023	22:52:20	3680 3113	On Scene On Scene	N 20th St N 20th St N 20th St	Comment for moracine occ was marked as read.	SO6171 SO6171
7/26/2023	22:52:26	3110	On Scene	N 20th St		SO6171
7/26/2023 7/26/2023	22:52:31	4615 2313	On Scene On Scene	N 20th St N 20th St		SO6171 SO6171
7/26/2023 7/26/2023	22:52:39	2311	UserAction On Scene	N 20th St	User clicked Exit/Save	SO5960 2311
7/26/2023 7/26/2023		3K91 3122	On Scene On Scene	N 20th St N 20th St		SO6171 SO6171
7/26/2023 7/26/2023		3682 721	Dispatched Dispatched	STATE\W STATE ST	N 20th St; Response Number: VAL323-0136290; N 20th St; Response Number: VAL323-0136291;	3682 721
7/26/2023 7/26/2023	22:53:41	721 721	Update Sector Enroute	N 20th St N 20th St	From Sector GC to VALLEY Responding From = STATE\W STATE ST.	721 721
7/26/2023 7/26/2023	22:54:22	721 3451	Enroute 2nd Loc Dispatched		Incident ID = 5181080, N 20th St; Response Number: VAL323-0136292;	721 3451
7/26/2023	22:54:25	3451	Enroute On Scene	N 20th St	Responding From = STATE\W STATE ST.	3451
7/26/2023 7/26/2023	22:55:09	7K92 3452	On Scene	N 20th St N 20th St		7K92 3452
7/26/2023 7/26/2023	22:55:27		UserAction Read Comment	<u> </u>	User clicked Exit/Save Comment for Incident 080 was Marked as Read.	SO5960 SO5137
7/26/2023 7/26/2023			Read Comment UserAction	N 20th St	Comment for Incident 080 was marked as read. User clicked Exit/Save	SO6347 SO6347
7/26/2023 7/26/2023		2650 2650	Dispatched Enroute	FRANKLIN\W FRANKLIN ST N 20th St	N 20th St; Response Number: VAL323-0136293; Responding From = FRANKLIN\W FRANKLIN ST.	2650 2650
7/26/2023 7/26/2023	22:56:16		Incident Late Incident Late		Active incident marked as late Active incident marked as late	
7/26/2023 7/26/2023	22:56:20	2650	On Scene Incident Late	N 20th St	Active incident marked as late	2650
7/26/2023	22:56:24	2310	Dispatched	18TH\N 18TH ST	N 20th St; Response Number: VAL323-0136294;	2310
7/26/2023 7/26/2023	22:56:24	2310 2310	Update Sector Enroute	N 20th St N 20th St	Responding From = 18TH\N 18TH ST.	2310 2310
7/26/2023		3455	Reset System Timer	N 20th St	[Timer] Reset System Timer [Reset Reason] Default [Next Late Check Time] 7/26/2023 23:26:25	SO6044
7/26/2023		3111	Reset System Timer	21ST\N 21ST ST	[Timer] Reset System Timer [Reset Reason] Default [Next Late Check Time] 7/26/2023 23:26:25	SO6044
7/26/2023 7/26/2023		3454	Reset System Timer Incident Late	ELLIS\W ELLIS AVE	[Timer] Reset System Timer [Reset Reason] Default [Next Late Check Time] 7/26/2023 23:26:25 Active incident marked as late	SO6044
7/26/2023		2662	Reset System Timer	ELLIS\W ELLIS AVE	[Timer] Reset System Timer [Reset Reason] Default [Next Late Check Time] 7/26/2023 23:26:25	SO6044
7/26/2023	22:56:25	3459	Reset System Timer	BANNOCK\W BANNOCK ST	[Timer] Reset System Timer [Reset Reason] Default [Next Late Check Time] 7/26/2023 23:26:25	SO6044
7/26/2023		2316	Reset System Timer	19TH\N 19TH ST	[Timer] Reset System Timer [Reset Reason] Default [Next Late Check Time] 7/26/2023 23:26:25	SO6044
7/26/2023		3113	Reset System Timer	18TH\N 18TH ST	[Timer] Reset System Timer [Reset Reason] Default [Next Late Check Time] 7/26/2023 23:26:25	SO6044
7/26/2023		3K91	Reset System Timer	N 20th St	[Timer] Reset System Timer [Reset Reason] Default [Next Late Check Time] 7/26/2023 23:26:25	SO6044
7/26/2023		3455	Reset System Timer	N 20th St	[Timer] Reset System Timer [Reset Reason] Default [Next Late Check Time] 7/26/2023 23:06:25	SO6229
7/26/2023		2652	Reset System Timer	20TH\N 20TH ST	[Timer] Reset System Timer [Reset Reason] Default [Next Late Check Time] 7/26/2023 23:26:25	SO6044
7/26/2023		3111 3454	Reset System Timer	21ST\N 21ST ST	[Timer] Reset System Timer [Reset Reason] Default [Next Late Check Time] 7/26/2023 23:06:25	SO6229
7/26/2023			Reset System Timer	ELLIS\W ELLIS AVE	[Timer] Reset System Timer [Reset Reason] Default [Next Late Check Time] 7/26/2023 23:06:25	SO6229
7/26/2023		2651	Reset System Timer	ELLIS\W ELLIS AVE	[Timer] Reset System Timer [Reset Reason] Default [Next Late Check Time] 7/26/2023 23:26:25	SO6044
7/26/2023		2662	Reset System Timer	ELLIS\W ELLIS AVE	[Timer] Reset System Timer [Reset Reason] Default [Next Late Check Time] 7/26/2023 23:06:25	SO6229
7/26/2023		3459	Reset System Timer	BANNOCK\W BANNOCK ST	[Timer] Reset System Timer [Reset Reason] Default [Next Late Check Time] 7/26/2023 23:06:25	SO6229
7/26/2023		4914	Reset System Timer	SI	[Timer] Reset System Timer [Reset Reason] Default [Next Late Check Time] 7/26/2023 23:26:25	SO6044
7/26/2023		2316	Reset System Timer	19TH\N 19TH ST	[Timer] Reset System Timer [Reset Reason] Default [Next Late Check Time] 7/26/2023 23:06:25	SO6229
7/26/2023		3113	Reset System Timer	18TH\N 18TH ST	[Timer] Reset System Timer [Reset Reason] Default [Next Late Check Time] 7/26/2023 23:06:25	SO6229
7/26/2023		31T7	Reset System Timer	18TH\N 18TH ST	[Timer] Reset System Timer [Reset Reason] Default [Next Late Check Time] 7/26/2023 23:26:25	SO6044
7/26/2023		3K91	Reset System Timer	N 20th St	[Timer] Reset System Timer [Reset Reason] Default [Next Late Check Time] 7/26/2023 23:06:25	SO6229
7/26/2023		3115	Reset System Timer	21ST\N 21ST ST	[Timer] Reset System Timer [Reset Reason] Default [Next Late Check Time] 7/26/2023 23:26:25	SO6044
7/26/2023		2652	Reset System Timer	20TH\N 20TH ST	[Timer] Reset System Timer [Reset Reason] Default [Next Late Check Time] 7/26/2023 23:06:25	SO6229
7/26/2023		2651	Reset System Timer	ELLIS\W ELLIS AVE	[Timer] Reset System Timer [Reset Reason] Default [Next Late Check Time] 7/26/2023 23:06:25	SO6229
7/26/2023		2313	Reset System Timer	N 20th St	[Timer] Reset System Timer [Reset Reason] Default [Next Late Check Time] 7/26/2023 23:26:25	SO6044
7/26/2023		4914	Reset System Timer	51	Late Check Time] 7/26/2023 23:06:25	SO6229
7/26/2023		2317	Reset System Timer	19TH\N 19TH ST	[Timer] Reset System Timer [Reset Reason] Default [Next Late Check Time] 7/26/2023 23:26:25	SO6044
7/26/2023		31T7	Reset System Timer	18TH\N 18TH ST	[Timer] Reset System Timer [Reset Reason] Default [Next Late Check Time] 7/26/2023 23:06:25	SO6229
7/26/2023		3115	Reset System Timer	21ST\N 21ST ST	[Timer] Reset System Timer [Reset Reason] Default [Next Late Check Time] 7/26/2023 23:06:25	SO6229
7/26/2023		2119	Reset System Timer	ELLIS\W ELLIS AVE	[Timer] Reset System Timer [Reset Reason] Default [Next Late Check Time] 7/26/2023 23:26:25	SO6044
7/26/2023 7/26/2023		2310 2313	On Scene Reset System Timer	N 20th St N 20th St	[Timer] Reset System Timer [Reset Reason] Default [Next	2310 SO6229
7/26/2023	22:56:25	2317	Reset System Timer	19TH\N 19TH ST	Late Check Time] 7/26/2023 23:06:25 [Timer] Reset System Timer [Reset Reason] Default [Next Late Check Time] 7/26/2023 23:06:25	SO6229
7/26/2023	22:56:25	2654	Reset System Timer	RESSEGUIE\W RESSEGUIE ST	Late Check Time] 7/26/2023 23:06:25 [Timer] Reset System Timer [Reset Reason] Default [Next Late Check Time] 7/26/2023 23:26:25	SO6044
7/26/2023	22:56:25	2119	Reset System Timer	ELLIS\W ELLIS AVE	[Timer] Reset System Timer [Reset Reason] Default [Next Late Check Time] 7/26/2023 23:06:25	SO6229
7/26/2023		4615	Reset System Timer	N 20th St	[Timer] Reset System Timer [Reset Reason] Default [Next Late Check Time] 7/26/2023 23:26:25	SO6044
7/26/2023		3001	Reset System Timer	FRANKLIN\W FRANKLIN ST	[Timer] Reset System Timer [Reset Reason] Default [Next Late Check Time] 7/26/2023 23:26:25	SO6044
7/26/2023	22:56:25	2654	Reset System Timer	RESSEGUIE\W RESSEGUIE ST	[Timer] Reset System Timer [Reset Reason] Default [Next Late Check Time] 7/26/2023 23:06:25	SO6229

4/4/24, 10:1	8 AM		Info	orm Browser : - Re	eports - Incident Report	
7/26/2023	22:56:26	4615	Reset System Timer		[Timer] Reset System Timer [Reset Reason] Default [Next	SO6229
			•	N 20th St	Late Check Time] 7/26/2023 23:06:25	
7/26/2023	22:56:26	3122	Reset System Timer	21ST\N 21ST ST	[Timer] Reset System Timer [Reset Reason] Default [Next Late Check Time] 7/26/2023 23:26:25	SO6044
7/26/2023	22:56:26	2655	Reset System Timer	ELLIS\W ELLIS AVE	[Timer] Reset System Timer [Reset Reason] Default [Next Late Check Time] 7/26/2023 23:26:25	SO6044
7/26/2023	22:56:26	3001	Reset System Timer	FRANKLIN\W FRANKLIN ST	[Timer] Reset System Timer [Reset Reason] Default [Next Late Check Time] 7/26/2023 23:06:25	SO6229
7/26/2023	22:56:26	4614	Reset System Timer	ELLIS\N 21ST ST	[Timer] Reset System Timer [Reset Reason] Default [Next Late Check Time] 7/26/2023 23:26:25	SO6044
7/26/2023	22:56:26	3122	Reset System Timer	21ST\N 21ST ST	[Timer] Reset System Timer [Reset Reason] Default [Next Late Check Time] 7/26/2023 23:06:25	SO6229
7/26/2023	22:56:26	4610	Reset System Timer	RESSEGUIE\N 19TH ST	[Timer] Reset System Timer [Reset Reason] Default [Next	SO6044
7/26/2023	22:56:26	2655	Reset System Timer	ELLIS\W ELLIS AVE	Late Check Time] 7/26/2023 23:26:25 [Timer] Reset System Timer [Reset Reason] Default [Next	SO6229
7/26/2023	22:56:26	3680	Reset System Timer	19TH\N 19TH ST	Late Check Time] 7/26/2023 23:06:25 [Timer] Reset System Timer [Reset Reason] Default [Next	SO6044
7/26/2023	22:56:26	4614	Reset System Timer	ELLIS\N 21ST ST	Late Check Time] 7/26/2023 23:26:25 [Timer] Reset System Timer [Reset Reason] Default [Next	SO6229
7/26/2023	22:56:26	3110	Reset System Timer	N 20th St	Late Check Time] 7/26/2023 23:06:25 [Timer] Reset System Timer [Reset Reason] Default [Next	SO6044
7/26/2023	22:56:26	4610	Reset System Timer	RESSEGUIE\N 19TH ST	Late Check Time] 7/26/2023 23:26:25 [Timer] Reset System Timer [Reset Reason] Default [Next	SO6229
7/26/2023	22:56:26	3452	Reset System Timer	20TH\N 20TH ST	Late Check Time] 7/26/2023 23:06:25 [Timer] Reset System Timer [Reset Reason] Default [Next	SO6044
			•	<u>=</u>	Late Check Time] 7/26/2023 23:26:25	
7/26/2023	22:56:26	3680	Reset System Timer	19TH\N 19TH ST	[Timer] Reset System Timer [Reset Reason] Default [Next Late Check Time] 7/26/2023 23:06:25	SO6229
7/26/2023	22:56:26	2311	Reset System Timer	ELLIS\W ELLIS AVE	[Timer] Reset System Timer [Reset Reason] Default [Next Late Check Time] 7/26/2023 23:26:25	SO6044
7/26/2023	22:56:26	7K92	Reset System Timer	19TH\N 19TH ST	[Timer] Reset System Timer [Reset Reason] Default [Next Late Check Time] 7/26/2023 23:26:25	SO6044
7/26/2023	22:56:26	3110	Reset System Timer	N 20th St	[Timer] Reset System Timer [Reset Reason] Default [Next Late Check Time] 7/26/2023 23:06:25	SO6229
7/26/2023	22:56:26	S51	Reset System Timer	18TH\N 18TH ST	[Timer] Reset System Timer [Reset Reason] Default [Next Late Check Time] 7/26/2023 23:26:25	SO6044
7/26/2023	22:56:26	3452	Reset System Timer	20TH\N 20TH ST	[Timer] Reset System Timer [Reset Reason] Default [Next Late Check Time] 7/26/2023 23:06:25	SO6229
7/26/2023	22:56:26	3682	Reset System Timer		[Timer] Reset System Timer [Reset Reason] Default [Next	SO6044
7/26/2023	22:56:26	721	Reset System Timer	VETERANS MEMORIAL\N	Late Check Time] 7/26/2023 23:26:25 [Timer] Reset System Timer [Reset Reason] Default [Next	SO6044
7/26/2023	22:56:26	2311	Reset System Timer	VETERANS MEMORIAL PKWY ELLIS W ELLIS AVE	Late Check Time] 7/26/2023 23:26:25 [Timer] Reset System Timer [Reset Reason] Default [Next	SO6229
7/26/2023	22:56:26	3451	Reset System Timer	STATE\W STATE ST	Late Check Time] 7/26/2023 23:06:25 [Timer] Reset System Timer [Reset Reason] Default [Next	SO6044
7/26/2023	22:56:26	7K92	Reset System Timer	19TH\N 19TH ST	Late Check Time] 7/26/2023 23:26:25 [Timer] Reset System Timer [Reset Reason] Default [Next	SO6229
7/26/2023	22:56:26	S51	Reset System Timer	18TH\N 18TH ST	Late Check Time] 7/26/2023 23:06:25 [Timer] Reset System Timer [Reset Reason] Default [Next	SO6229
7/26/2023	22:56:26	2650	Reset System Timer	N 20th St	Late Check Time] 7/26/2023 23:06:25 [Timer] Reset System Timer [Reset Reason] Default [Next	SO6044
7/26/2023	22:56:26	3682	Reset System Timer		Late Check Time] 7/26/2023 23:26:25 [Timer] Reset System Timer [Reset Reason] Default [Next	SO6229
7/26/2023	22:56:26	721	Reset System Timer	VETERANS MEMORIALIN	Late Check Time] 7/26/2023 23:06:25 [Timer] Reset System Timer [Reset Reason] Default [Next	SO6229
7/26/2023	22:56:26	3451	Reset System Timer	VETERANS MEMORIAL PKWY STATE\W STATE ST	Late Check Time] 7/26/2023 23:06:25 [Timer] Reset System Timer [Reset Reason] Default [Next	SO6229
7/26/2023	22:56:26	2650	Reset System Timer	N 20th St	Late Check Time] 7/26/2023 23:06:25 [Timer] Reset System Timer [Reset Reason] Default [Next	SO6229
7/26/2023	22:56:26	2310	Reset System Timer	N 20th St	Late Check Time] 7/26/2023 23:06:25 [Timer] Reset System Timer [Reset Reason] Default [Next	SO6229
7/26/2023	22:57:11	720	Dispatched	STATE\W STATE ST	Late Check Time] 7/26/2023 23:06:25 N 20th St; Response Number: VAL323-0136295;	720
7/26/2023 7/26/2023	22:57:11 22:57:11	720 720	Update Sector Enroute	N 20th St N 20th St	From Sector GC to VALLEY Responding From = STATE\W STATE ST.	720 720
7/26/2023 7/26/2023	22:57:36		UserAction Linked Incident	N 20th St	User clicked Exit/Save Incident link created for [Law Enforcement] Inc # [23-	SO6347 SO5960
	22:57:49		LITIKEU ITICIUETTI			
7/26/2023	22:57:50		Supplemental Information	N 20th St	0237409] Supplemental Person record 1309651 - was added for JAMI	
7/26/2023 7/26/2023 7/26/2023				<u> </u>		E SO5960 SO5960 SO6325
7/26/2023 7/26/2023 7/26/2023	22:57:50 22:57:50 22:58:00 22:58:20		Supplemental Information Append Incident	N 20th St	Supplemental Person record 1309651 - was added for JAMI Dispatcher Appended [23-0237409] to this incident User clicked Exit/Save User clicked Exit/Save	SO5960 SO6325 SO5960
7/26/2023 7/26/2023 7/26/2023 7/26/2023 7/26/2023	22:57:50 22:57:50 22:58:00 22:58:20 22:58:49 22:59:15	721 3682	Supplemental Information Append Incident UserAction UserAction UserAction Arrived 2nd Loc	N 20th St N 20th St	Supplemental Person record 1309651 - was added for JAMI Dispatcher Appended [23-0237409] to this incident User clicked Exit/Save	SO5960 SO6325 SO5960 SO5137 SO5137
7/26/2023 7/26/2023 7/26/2023 7/26/2023 7/26/2023 7/26/2023 7/26/2023	22:57:50 22:57:50 22:58:00 22:58:20 22:58:49 22:59:56 23:00:20	721 3682	Supplemental Information Append Incident UserAction UserAction UserAction Arrived 2nd Loc On Scene UserAction	N 20th St	Supplemental Person record 1309651 - was added for JAMI Dispatcher Appended [23-0237409] to this incident User clicked Exit/Save	SO5960 SO6325 SO5960 SO5137 SO5137 3682 SO6347
7/26/2023 7/26/2023 7/26/2023 7/26/2023 7/26/2023 7/26/2023 7/26/2023 7/26/2023 7/26/2023	22:57:50 22:57:50 22:58:00 22:58:20 22:58:49 22:59:15 22:59:56 23:00:20 23:00:39 23:00:56	3682	Supplemental Information Append Incident UserAction UserAction UserAction Arrived 2nd Loc On Scene UserAction UserAction UserAction UserAction UserAction	N 20th St N 20th St	Supplemental Person record 1309651 - was added for JAMI Dispatcher Appended [23-0237409] to this incident User clicked Exit/Save User clicked Exit/Save User clicked Exit/Save	SO5960 SO6325 SO5960 SO5137 SO5137 3682 SO6347 SO6325 SO6350
7/26/2023 7/26/2023 7/26/2023 7/26/2023 7/26/2023 7/26/2023 7/26/2023 7/26/2023 7/26/2023 7/26/2023 7/26/2023 7/26/2023	22:57:50 22:58:00 22:58:20 22:58:20 22:58:49 22:59:56 23:00:20 23:00:39 23:00:56 23:01:26 23:01:47		Supplemental Information Append Incident UserAction UserAction UserAction Arrived 2nd Loc On Scene UserAction UserAction UserAction UserAction On Scene Premise History Access	N 20th St N 20th St N 20th St	Supplemental Person record 1309651 - was added for JAMI Dispatcher Appended [23-0237409] to this incident User clicked Exit/Save Premise History Viewed	SO5960 SO6325 SO5960 SO5137 SO5137 3682 SO6347 SO6325 SO6350 3451 SO6171
7/26/2023 7/26/2023 7/26/2023 7/26/2023 7/26/2023 7/26/2023 7/26/2023 7/26/2023 7/26/2023 7/26/2023 7/26/2023 7/26/2023 7/26/2023	22:57:50 22:57:50 22:58:20 22:58:20 22:58:49 22:59:15 22:59:56 23:00:20 23:00:39 23:00:56 23:01:26 23:01:47 23:03:40	3682	Supplemental Information Append Incident UserAction UserAction UserAction Arrived 2nd Loc On Scene UserAction UserAction UserAction UserAction UserAction UserAction On Scene Premise History Access Supplemental Information	N 20th St N 20th St N 20th St N 20th St N 20th St	Supplemental Person record 1309651 - was added for JAMI Dispatcher Appended [23-0237409] to this incident User clicked Exit/Save User Cli	SO5960 SO6325 SO5960 SO5137 SO5137 3682 SO6347 SO6325 SO6350 3451 SO6171
7/26/2023 7/26/2023 7/26/2023 7/26/2023 7/26/2023 7/26/2023 7/26/2023 7/26/2023 7/26/2023 7/26/2023 7/26/2023 7/26/2023	22:57:50 22:58:00 22:58:20 22:58:20 22:58:49 22:59:56 23:00:20 23:00:39 23:00:56 23:01:26 23:01:47	3682	Supplemental Information Append Incident UserAction UserAction UserAction Arrived 2nd Loc On Scene UserAction UserAction UserAction UserAction On Scene Premise History Access	N 20th St N 20th St N 20th St	Supplemental Person record 1309651 - was added for JAMI Dispatcher Appended [23-0237409] to this incident User clicked Exit/Save Premise History Viewed Supplemental Person record 1309654 - was added for MACEY JUKER Records Check requested for Supplemental Information ID 1309654. Parameters sent: LastName: JUKER, FirstName: VMACEY, MiddleName: JJ, DOB:	SO5960 SO6325 SO5960 SO5137 SO5137 3682 SO6347 SO6325 SO6350 3451 SO6171 SO6171
7/26/2023 7/26/2023 7/26/2023 7/26/2023 7/26/2023 7/26/2023 7/26/2023 7/26/2023 7/26/2023 7/26/2023 7/26/2023 7/26/2023 7/26/2023	22:57:50 22:57:50 22:58:20 22:58:20 22:58:49 22:59:15 22:59:56 23:00:20 23:00:39 23:00:56 23:01:26 23:01:47 23:03:40	3682	Supplemental Information Append Incident UserAction UserAction UserAction Arrived 2nd Loc On Scene UserAction UserAction UserAction UserAction UserAction UserAction On Scene Premise History Access Supplemental Information	N 20th St N 20th St N 20th St N 20th St N 20th St	Supplemental Person record 1309651 - was added for JAMI Dispatcher Appended [23-0237409] to this incident User clicked Exit/Save User cli	SO5960 SO6325 SO5960 SO5137 SO5137 3682 SO6347 SO6325 SO6350 3451 SO6171 SO6171
7/26/2023 7/26/2023 7/26/2023 7/26/2023 7/26/2023 7/26/2023 7/26/2023 7/26/2023 7/26/2023 7/26/2023 7/26/2023 7/26/2023 7/26/2023 7/26/2023	22:57:50 22:57:50 22:58:20 22:58:20 22:58:20 22:59:15 22:59:15 22:59:56 23:00:20 23:00:39 23:00:56 23:01:26 23:01:47 23:03:40 23:03:40	3682	Supplemental Information Append Incident UserAction UserAction UserAction Arrived 2nd Loc On Scene UserAction UserAction UserAction On Scene Premise History Access Supplemental Information	N 20th St	Supplemental Person record 1309651 - was added for JAMI Dispatcher Appended [23-0237409] to this incident User clicked Exit/Save Premise History Viewed Supplemental Person record 1309654 - was added for MACEY JUKER Records Check requested for Supplemental Information ID 1309654. Parameters sent: LastName: JUKER, FirstName: VMACEY, MiddleName: JJ, DOB:	SO5960 SO6325 SO5960 SO5137 SO5137 3682 SO6347 SO6325 SO6350 3451 SO6171 SO6171
7/26/2023 7/26/2023 7/26/2023 7/26/2023 7/26/2023 7/26/2023 7/26/2023 7/26/2023 7/26/2023 7/26/2023 7/26/2023 7/26/2023 7/26/2023 7/26/2023	22:57:50 22:57:50 22:58:20 22:58:20 22:58:49 22:59:15 22:59:56 23:00:39 23:00:39 23:01:26 23:01:47 23:03:40 23:03:40 23:03:40 23:03:40	3682 3451	Supplemental Information Append Incident UserAction UserAction UserAction Arrived 2nd Loc On Scene UserAction UserAction UserAction UserAction On Scene Premise History Access Supplemental Information Supplemental Information [Query] UserAction UserAction UserAction UserAction	N 20th St	Supplemental Person record 1309651 - was added for JAMI Dispatcher Appended [23-0237409] to this incident User clicked Exit/Save Premise History Viewed Supplemental Person record 1309654 - was added for MACEY JUKER Records Check requested for Supplemental Information ID 1309654. Parameters sent: LastName: 'JUKER', FirstName: 'MACEY', MiddleName: 'J', DOB: 'Male', Race: "	S05960 S06325 S05960 S05137 S05137 S06137 S06347 S06355 S06350 3451 S06171 S06171 S06171 F: S06171
7/26/2023 7/26/2023	22:57:50 22:57:50 22:58:20 22:58:20 22:58:20 22:58:40 22:59:15 22:59:15 23:00:20 23:00:39 23:00:56 23:01:26 23:01:47 23:03:40 23:03:40 23:03:40 23:03:40 23:03:54 23:04:43 23:05:05	3682 3451 1001 1001	Supplemental Information Append Incident UserAction UserAction UserAction Arrived 2nd Loc On Scene UserAction UserAction UserAction UserAction UserAction On Scene Premise History Access Supplemental Information Supplemental Information [Query] UserAction UserAction UserAction Dispatched Update Sector	N 20th St	Supplemental Person record 1309651 - was added for JAMI Dispatcher Appended [23-0237409] to this incident User clicked Exit/Save Premise History Viewed Supplemental Person record 1309654 - was added for MACEY JUKER Records Check requested for Supplemental Information ID 1309654. Parameters sent: LastName: 'JUKER', FirstName: 'MACEY', MiddleName: 'J', DOB:, State: ", Gende 'Male', Race: "	S05960 S06325 S05960 S05137 S05137 S05137 S06325 S06347 S06471 S06171 S06171 S06171 S06171 S06171 S06171
7/26/2023 7/26/2023	22:57:50 22:58:00 22:58:20 22:58:20 22:58:49 22:59:15 22:59:56 23:00:20 23:00:39 23:00:56 23:01:26 23:01:47 23:03:40 23:03:40 23:03:40 23:03:54 23:04:43 23:05:05 23:05:05 23:05:05 23:05:05	3682 3451 1001	Supplemental Information Append Incident UserAction UserAction UserAction Arrived 2nd Loc On Scene UserAction UserAction UserAction UserAction On Scene Premise History Access Supplemental Information Supplemental Information [Query] UserAction UserAction UserAction UserAction On Scene	N 20th St	Supplemental Person record 1309651 - was added for JAMI Dispatcher Appended [23-0237409] to this incident User clicked Exit/Save Premise History Viewed Supplemental Person record 1309654 - was added for MACEY JUKER Records Check requested for Supplemental Information ID 1309654. Parameters sent: LastName: 'JUKER', FirstName: 'MACEY,' MiddleName: 'J', DOB: 'MAIB', Race: " User clicked Exit/Save User Clicked Ex	S05960 S06325 S05960 S05137 S05137 S05137 S06325 S06347 S06171 S06171 S06171 F: S06325 S05960 S05137 S05137 S05137 S05137
7/26/2023 7/26/2023	22:57:50 22:58:00 22:58:20 22:58:20 22:58:49 22:59:15 22:59:56 23:00:20 23:00:39 23:00:56 23:01:26 23:01:47 23:03:40 23:03:40 23:03:54 23:04:43 23:05:05 23:05:05 23:05:05 23:05:05 23:05:05 23:05:05 23:05:05 23:05:20	3682 3451 1001 1001 1001 1001	Supplemental Information Append Incident UserAction UserAction UserAction Arrived 2nd Loc On Scene UserAction UserAction UserAction UserAction On Scene Premise History Access Supplemental Information Supplemental Information [Query] UserAction	N 20th St	Supplemental Person record 1309651 - was added for JAMI Dispatcher Appended [23-0237409] to this incident User clicked Exit/Save Premise History Viewed Supplemental Person record 1309654 - was added for MACEY JUKER Records Check requested for Supplemental Information ID 1309654. Parameters sent: LastName: "JUKER", FirstName: "MACEY, MiddleName: "J", DOB: "Male', Race: " **User clicked Exit/Save** **User clicked Exit/Save** **I VSUM St. Response Number: VAL323-0136296; From Sector CW to VALLEY Responding From = N Capitol Blvd / W Main St. **User clicked Exit/Save** **User clicked E	S05960 S06325 S05960 S05137 S05137 S05137 S06325 S06325 S06350 3451 S06171 S06171 S06171 S06325 S05960 S05137 S05137 S05137 S05137 S05137 S05137 S05137 S05137 S05137 S05137
7/26/2023 7/26/2023	22:57:50 22:57:50 22:58:20 22:58:20 22:58:49 22:59:15 22:59:56 23:00:20 23:00:39 23:00:39 23:01:47 23:03:40 23:03:40 23:03:54 23:03:40 23:03:54 23:05:05 23:05:05 23:05:05 23:05:05 23:05:05 23:05:05 23:05:05 23:05:20 23:05:20 23:05:20	3682 3451 1001 1001 1001 1001 2315	Supplemental Information Append Incident UserAction UserAction UserAction Arrived 2nd Loc On Scene UserAction UserAction UserAction UserAction UserAction On Scene Premise History Access Supplemental Information Supplemental Information [Query] UserAction UserAction UserAction UserAction UserAction UserAction UserAction UserAction Dispatched Update Sector Enroute On Scene UserAction Dispatched	N 20th St	Supplemental Person record 1309651 - was added for JAMI Dispatcher Appended [23-0237409] to this incident User clicked Exit/Save Premise History Viewed Supplemental Person record 1309654 - was added for MACEY_JUKER Records Check requested for Supplemental Information ID 1309654. Parameters sent: LastName: 'JUKER', FirstName: 'MACEY', MiddleName: 'J', DOB: 'Male', Race: " User clicked Exit/Save User clicked Ex	S05960 S05325 S05960 S05137 S05137 S05137 S06325 S06325 S06350 3451 S06171 S06171 S06171 S06171 S06325 S05960 S05137 S05137 S05137 S05137 S05137 S06135
7/26/2023 7/26/2023	22:57:50 22:58:00 22:58:20 22:58:20 22:58:49 22:59:15 22:59:56 23:00:20 23:00:39 23:00:56 23:01:26 23:01:47 23:03:40 23:03:40 23:03:54 23:04:43 23:05:05 23:05:05 23:05:05 23:05:05 23:05:05 23:05:05 23:05:05 23:05:20	3682 3451 1001 1001 1001 1001	Supplemental Information Append Incident UserAction UserAction UserAction Arrived 2nd Loc On Scene UserAction UserAction UserAction UserAction On Scene Premise History Access Supplemental Information Supplemental Information [Query] UserAction	N 20th St	Supplemental Person record 1309651 - was added for JAMI Dispatcher Appended [23-0237409] to this incident User clicked Exit/Save Premise History Viewed Supplemental Information ID 1309654. Parameters sent: LastName: 'JUKER', FirstName: 'MACEY', MiddleName: 'J', DOB:	S05960 S06325 S05960 S05137 S05137 S05137 S06325 S06325 S06350 3451 S06171 S06171 S06171 S06325 S05960 S05137 S05137 S05137 S05137 S05137 S05137 S05137 S05137 S05137 S05137
7/26/2023 7/26/2023	22:57:50 22:57:50 22:58:20 22:58:20 22:58:20 22:58:20 22:59:15 22:59:15 22:59:15 23:00:20 23:00:39 23:00:56 23:01:26 23:01:47 23:03:40 23:03:40 23:03:40 23:03:40 23:05:05 23:05:05 23:05:05 23:05:05 23:05:05 23:05:05 23:05:09 23:05:39	3682 3451 1001 1001 1001 1001 2315 2315	Supplemental Information Append Incident UserAction UserAction UserAction Arrived 2nd Loc On Scene UserAction UserAction UserAction UserAction UserAction On Scene Premise History Access Supplemental Information [Query] UserAction Dispatched Update Sector Enroute On Scene UserAction Update Sector	N 20th St	Supplemental Person record 1309651 - was added for JAMI Dispatcher Appended [23-0237409] to this incident User clicked Exit/Save Premise History Viewed Supplemental Person record 1309654 - was added for MACEY JUKER Records Check requested for Supplemental Information ID 1309654. Parameters sent: LastName: "JUKER", FirstName: "MACEY, MiddleName: "J", DOB: "Male', Race: " I User clicked Exit/Save Save Save User clicked Exit/Save Save User clicked E	S05960 S05950 S05960 S05137 S05137 S05137 S06325 S06347 S06171 S06171 S06171 S06171 S06171 S06325 S05960 S05137 S05137 S05137 S05137 S05137 S05137 S05137 S05137 S05137 S05137 S05137 S05137 S05137 S05137 S05137 S05137 S05137
7/26/2023 7/26/2023	22:57:50 22:57:50 22:58:20 22:58:20 22:58:49 22:59:15 22:59:56 23:00:39 23:00:39 23:01:47 23:03:40 23:03:40 23:03:40 23:03:54 23:04:43 23:05:05	3682 3451 1001 1001 1001 1001 2315 2315 2315	Supplemental Information Append Incident UserAction UserAction UserAction Arrived 2nd Loc On Scene UserAction UserAction UserAction UserAction UserAction On Scene Premise History Access Supplemental Information Supplemental Information [Query] UserAction UserAction UserAction UserAction UserAction UserAction UserAction Dispatched Update Sector Enroute On Scene UserAction Dispatched Update Sector Enroute	N 20th St	Supplemental Person record 1309651 - was added for JAMI Dispatcher Appended [23-0237409] to this incident User clicked Exit/Save Premise History Viewed Supplemental Person record 1309654 - was added for MACEY JUKER Records Check requested for Supplemental Information ID 1309654. Parameters sent: LastName: 'JUKER', FirstName: 'MACEY', MiddleName: 'J', DOB: "Male', Race: " **User clicked Exit/Save User clicked	S05960 S059560 S05960 S05137 S05137 S05137 S06325 S06325 S06350 3451 S06171 S06171 S06171 S06171 S06171 S06325 S05960 S05137 S05137 S05137 S05137 S05137 S05137 S05137 S05137 S05137 S05137 S05137 S05137 S05137 S05137 S05137
7/26/2023 7/26/2023	22:57:50 22:57:50 22:58:20 22:58:20 22:58:20 22:58:40 22:59:15 22:59:15 22:59:56 23:00:20 23:00:39 23:00:36 23:01:26 23:01:47 23:03:40 23:03:40 23:03:40 23:03:54 23:05:05 23:05:05 23:05:05 23:05:05 23:05:05 23:05:05 23:05:39 23:05:39 23:05:39 23:05:39 23:05:39	3682 3451 1001 1001 1001 1001 2315 2315 2315 3455	Supplemental Information Append Incident UserAction UserAction UserAction Arrived 2nd Loc On Scene UserAction UserAction UserAction UserAction UserAction On Scene Premise History Access Supplemental Information Supplemental Information [Query] UserAction UserAction UserAction UserAction UserAction UserAction UserAction UserAction Dispatched Update Sector Enroute On Scene UserAction UserActi	N 20th St	Supplemental Person record 1309651 - was added for JAMI Dispatcher Appended [23-0237409] to this incident User clicked Exit/Save N 20th St; Response Number: VAL323-0136296; From Sector CW to VALLEY Responding From = N Capitol Blvd / W Main St. User clicked Exit/Save User clicked Exit/Save User clicked Exit/Save N 20th St; Response Number: VAL323-0136297; From Sector BENCH to VALLEY Responding From = BARRISTER DRIVEWAY/W BARRISTER DR. Active incident marked as late [Timer] Reset System Timer [Reset Reason] Default [Next Late Check Time] 7/26/2023 23:16:35 [Timer] Reset System Timer [Reset Reason] Default [Next Late Check Time] 7/26/2023 23:16:35 [Timer] Reset System Timer [Reset Reason] Default [Next Late Check Time] 7/26/2023 23:16:35 [Timer] Reset System Timer [Reset Reason] Default [Next Late Check Time] 7/26/2023 23:16:35 [Timer] Reset System Timer [Reset Reason] Default [Next Late Check Time] 7/26/2023 23:16:35 [Timer] Reset System Timer [Reset Reason] Default [Next Late Check Time] 7/26/2023 23:16:35 [Timer] Reset System Timer [Reset Reason] Default [Next Late Check Time] 7/26/2023 23:16:35 [Timer] Reset System Timer [Reset Reason] Default [Next Late Check Time] 7/26/2023 23:16:35 [Timer] Reset System Timer [Reset Reason] Default [Next Late Check Time] 7/26/2023 23:16:35 [Timer] Reset System Timer [Reset Reason] Default [Next Late Check Time] 7/26/2023 23:16:35 [Timer] Reset System Timer [Reset Reason] Default [Next Late Check Time] 7/26/2023 23:16:35 [Timer] Reset System Timer [Reset Reason] Default [Next Late Check Time] 7/26/2023 23:16:35 [Timer] Reset	S05960 S059560 S05960 S05137 S05137 S05137 S06325 S06347 S06171 S06171 S06171 S06171 S06171 S06171 S06171 S06171 S06171 S06137 S05137 S05137 S05137 S05137 S05137 S05137
7/26/2023 7/26/2023	22:57:50 22:57:50 22:58:20 22:58:20 22:58:20 22:58:20 22:59:15 22:59:15 22:59:15 23:00:20 23:00:39 23:00:36 23:01:26 23:01:47 23:03:40 23:03:40 23:03:40 23:03:54 23:05:05 23:05:39 23:06:35 23:06:35	3682 3451 1001 1001 1001 1001 2315 2315 2315 3455 3111	Supplemental Information Append Incident UserAction UserAction UserAction Arrived 2nd Loc On Scene UserAction UserAction UserAction UserAction UserAction On Scene Premise History Access Supplemental Information [Query] UserAction	N 20th St	Supplemental Person record 1309651 - was added for JAMI Dispatcher Appended [23-0237409] to this incident User clicked Exit/Save Premise History Viewed Supplemental Person record 1309654 - was added for MACEY JUKER Records Check requested for Supplemental Information ID 1309654. Parameters sent: LastName: 'JUKER', FirstName: 'MACEY', MiddleName: 'J', DOB:	S05960 S05960 S05960 S05137 S05137 S05137 S06325 S06350 3451 S06171 S06171 S06171 S06171 S06171 S06325 S05960 S05137 S05137 S05137 S05137 S05137 S05137
7/26/2023 7/26/2023	22:57:50 22:57:50 22:58:20 22:58:20 22:58:20 22:58:49 22:59:15 22:59:56 23:00:20 23:00:39 23:00:36 23:01:26 23:01:47 23:03:40 23:03:40 23:03:54 23:03:54 23:05:05 23:05:05 23:05:05 23:05:05 23:05:05 23:05:05 23:05:39 23:05:39 23:05:39 23:06:35 23:06:35	3682 3451 1001 1001 1001 1001 2315 2315 2315 3455 3111 3454	Supplemental Information Append Incident UserAction UserAction UserAction Arrived 2nd Loc On Scene UserAction UserAction UserAction UserAction On Scene Premise History Access Supplemental Information Supplemental Information [Query] UserAction Update Sector Enroute On Scene UserAction UserActi	N 20th St SARRISTER DRIVEWAY\W BARRISTER DR N 20th St N 20th St N 20th St N 20th St ELLIS\W ELLIS AVE	Supplemental Person record 1309651 - was added for JAMI Dispatcher Appended [23-0237409] to this incident User clicked Exit/Save Premise History Viewed Supplemental Person record 1309654 - was added for MACEY JUKER Records Check requested for Supplemental Information ID 1309654. Parameters sent: LastName: 'JUKER', FirstName: 'MACEY,' MiddleName: 'J', DOB: 'MAE', FirstName: 'MACEY,' MiddleName: 'J', DOB: 'MAE', FirstName: 'MACEY,' MiddleName: 'J', DOB: 'MAE', FirstName: 'NACEY,' FirstName: 'NACEY,' FirstName: 'NACEY,' FirstName: 'NACEY,' FirstName: 'NACEY,' FirstName: 'NACEY,' FirstName: 'J', DOB: 'MAE', FirstName: 'J'	S05960 S05960 S05960 S05137 S05137 S05137 S06325 S06347 S06171 S06171 S06171 F. S06171 S06171 S06171 S06171 S05137 S05137 S05137 S05137 S05137 S05137 S05137 S05137
7/26/2023 7/26/2023	22:57:50 22:57:50 22:58:20 22:58:20 22:58:20 22:58:49 22:59:15 22:59:56 23:00:39 23:00:39 23:01:47 23:03:40 23:03:40 23:03:54 23:04:43 23:05:05 23:05:39 23:06:35 23:06:35	3682 3451 1001 1001 1001 1001 2315 2315 2315 3455 3111 3454 2662	Supplemental Information Append Incident UserAction UserAction UserAction Arrived 2nd Loc On Scene UserAction UserAction UserAction UserAction UserAction On Scene Premise History Access Supplemental Information [Query] UserAction UserAction Dispatched Update Sector Enroute On Scene UserAction UserAction UserAction UserAction Dispatched Update Sector Enroute UserAction U	N 20th St SarRister Dr N 20th St N 20th St N 20th St N 20th St SarRister Dr Sa	Supplemental Person record 1309651 - was added for JAMI Dispatcher Appended [23-0237409] to this incident User clicked Exit/Save Premise History Viewed Supplemental Person record 1309654 - was added for MACEY JUKER Records Check requested for Supplemental Information ID 1309654. Parameters sent: LastName: "JUKER", FirstName: "MACEY, MiddleName: "J', DOB: "WALEY, MiddleName: "J', DOB: "JUKER", FirstName: "MACEY, MiddleName: "J', DOB: "JUKER", FirstName: "MACEY, MiddleName: "J', DOB: "JUKER", FirstName: "MACEY, MiddleName: "J', DOB: "JUKER", FirstName: "NACEY, MiddleName: "J', DOB: "JUKER", FirstName: "NACEY, FirstName: "NACEY, MiddleName: "J', DOB: "JUKER", FirstName: "JUKER", FirstName: "JUKER", FirstName: "MACEY, FirstName: "JUKER", FirstName: JUKER", Fi	S05960 S06325 S06317 S06171 S06171 S06171 S06171 S06171 S06171 S06171 S06171 S06171 S06171 S06171 S06171 S06171 S06171 S06171 S06171 S06171 S06171 S06137 S05137 S05137 S05137 S05137 S05137
7/26/2023 7/26/2023	22:57:50 22:57:50 22:58:20 22:58:20 22:58:20 22:58:49 22:59:15 22:59:56 23:00:39 23:00:39 23:01:47 23:03:40 23:03:40 23:03:54 23:04:43 23:05:05 23:05:05 23:05:05 23:05:05 23:05:05 23:05:39 23:05:39 23:06:35 23:06:35 23:06:35 23:06:35	3682 3451 1001 1001 1001 1001 2315 2315 2315 3455 3111 3454 2662 3459	Supplemental Information Append Incident UserAction UserAction UserAction Arrived 2nd Loc On Scene UserAction UserAction UserAction UserAction On Scene Premise History Access Supplemental Information [Query] UserAction Dispatched Update Sector Enroute On Scene UserAction U	N 20th St STATEW STATE ST	Supplemental Person record 1309651 - was added for JAMI Dispatcher Appended [23-0237409] to this incident User clicked Exit/Save Premise History Viewed Supplemental Person record 1309654 - was added for MACEY JUKER Records Check requested for Supplemental Information ID 1309654. Parameters sent: LastName: 'JUKER', FirstName: 'MACEY', MiddleName: 'J', DOB: MACEY', MACE	S05960 S05325 S06325 S06347 S06171 S06171 S06171 S06171 S06171 S06171 S06171 S06171 S06171 S06171 S06171 S06171 S06171 S06171 S06171 S05137 S05137 S05137 S05137 S05137 S05137 S05137 S05137
7/26/2023 7/26/2023	22:57:50 22:57:50 22:58:20 22:58:20 22:58:20 22:58:49 22:59:56 23:00:39 23:00:39 23:01:47 23:03:40 23:03:40 23:03:40 23:03:54 23:05:05 23:06:35 23:06:35 23:06:35 23:06:35	3682 3451 1001 1001 1001 1001 2315 2315 2315 3455 3111 3454 2662 3459 2316	Supplemental Information Append Incident UserAction UserAction UserAction Arrived 2nd Loc On Scene UserAction UserAction UserAction UserAction UserAction On Scene Premise History Access Supplemental Information [Query] UserAction UserAction UserAction UserAction UserAction UserAction UserAction UserAction UserAction Dispatched Update Sector Enroute On Scene UserAction Dispatched Update Sector Enroute UserAction UserAction Dispatched Update Sector Enroute UserAction UserAction Dispatched Update Sector Enroute Reset System Timer	N 20th St STATEW STATE ST STATEW STATE ST	Supplemental Person record 1309651 - was added for JAMI Dispatcher Appended [23-0237409] to this incident User clicked Exit/Save Premise History Viewed Supplemental Person record 1309654 - was added for MACEY JUKER Records Check requested for Supplemental Information ID 1309654. Parameters sent: LastName: "JUKER, FirstName: "MACEY, MiddleName: "J', DOB: "Wale', Race: " User clicked Exit/Save IN 20th St; Response Number: VAL323-0136296; From Sector CW to VALLEY Responding From = N Capitol Blvd / W Main St. User clicked Exit/Save User clicked Exit/Save N 20th St; Response Number: VAL323-0136297; From Sector BENCH to VALLEY Responding From = BARRISTER DRIVEWAY\W BARRISTER DR. Active incident marked as late [Timer] Reset System Timer [Reset Reason] Default [Next Late Check Time] 7/26/2023 23:16:35 [Timer] Reset System Timer [Reset Reason] Default [Next Late Check Time] 7/26/2023 23:16:35 [Timer] Reset System Timer [Reset Reason] Default [Next Late Check Time] 7/26/2023 23:16:35 [Timer] Reset System Timer [Reset Reason] Default [Next Late Check Time] 7/26/2023 23:16:35 [Timer] Reset System Timer [Reset Reason] Default [Next Late Check Time] 7/26/2023 23:16:35 [Timer] Reset System Timer [Reset Reason] Default [Next Late Check Time] 7/26/2023 23:16:35 [Timer] Reset System Timer [Reset Reason] Default [Next Late Check Time] 7/26/2023 23:16:35 [Timer] Reset System Timer [Reset Reason] Default [Next Late Check Time] 7/26/2023 23:16:35 [Timer] Reset System Timer [Reset Reason] Default [Next Late Check Time] 7/26/2023 23:16:35	S05960 S05960 S0595960 S05137 S05137 S06325 S06347 S06171 S06171 S06171 S06171 S06171 S06171 S06171 S06171 S06325 S05960 S05137 S05137 S05137 S05137 S05137 S05137 S05137 S05137 S05137 S05137 S05137 S05137 S05137 S05137
7/26/2023 7/26/2023	22:57:50 22:57:50 22:58:20 22:58:20 22:58:20 22:58:49 22:59:15 22:59:56 23:00:39 23:00:39 23:01:26 23:01:47 23:03:40 23:03:40 23:03:40 23:03:54 23:05:05 23:06:35 23:06:35 23:06:35 23:06:35 23:06:35 23:06:35	3682 3451 1001 1001 1001 1001 1001 2315 2315 2315 3455 3111 3454 2662 3459 2316 3113	Supplemental Information Append Incident UserAction UserAction UserAction Arrived 2nd Loc On Scene UserAction UserAction UserAction UserAction On Scene Premise History Access Supplemental Information Supplemental Information [Query] UserAction UserAction UserAction UserAction UserAction UserAction Dispatched Update Sector Enroute On Scene UserAction Enroute Incident Late Reset System Timer	N 20th St SARRISTER DRIVEWAY\W BARRISTER DR N 20th St N 20th St N 20th St SARRISTER DR N 20th St SARRISTE	Supplemental Person record 1309651 - was added for JAMI Dispatcher Appended [23-0237409] to this incident User clicked Exit/Save Premise History Viewed Supplemental Person record 1309654 - was added for MACEY JUKER Records Check requested for Supplemental Information ID 1309654. Parameters sent: LastName: 'JUKER', FirstName: 'MACEY', MiddleName: 'J', DOB: 'Male', Race: " User clicked Exit/Save User clicked Ex	S05960 S05960 S05960 S05137 S05137 S06325 S06347 S06171 S06171 S06171 S06171 S06171 S06171 S06171 S06171 S06171 S06171 S06137 S05137 S05137 S05137 S05137 S05137 S05137 S05137 S05137 S05137 S05137 S05137

4/4/24, 10:18	AM		Inform I	Browser: Rep	orts - Incident Report	
7/26/2023	23:06:35	2651	Reset System Timer	ELLIS\W ELLIS AVE	[Timer] Reset System Timer [Reset Reason] Default [Next	SO5137
7/26/2023	23:06:35	4914	Reset System Timer	WASHINGTON\W WASHINGTON	Late Check Time] 7/26/2023 23:16:35 [Timer] Reset System Timer [Reset Reason] Default [Next	SO5137
7/26/2023	23:06:36	31T7	Reset System Timer	18TH\W RESSEGUIE ST	Late Check Time] 7/26/2023 23:16:35 [Timer] Reset System Timer [Reset Reason] Default [Next	SO5137
7/26/2023	23:06:36	3115	Reset System Timer	21ST\N 21ST ST	Late Check Time] 7/26/2023 23:16:35 [Timer] Reset System Timer [Reset Reason] Default [Next	SO5137
7/26/2023	23:06:36	2313	Reset System Timer	19TH\N 19TH ST	Late Check Time] 7/26/2023 23:16:35 [Timer] Reset System Timer [Reset Reason] Default [Next	SO5137
7/26/2023	23:06:36	2317	Reset System Timer	19TH\N 19TH ST	Late Check Time] 7/26/2023 23:16:35 [Timer] Reset System Timer [Reset Reason] Default [Next	SO5137
7/26/2023	23:06:36	2119	Reset System Timer	ELLIS\W ELLIS AVE	Late Check Time] 7/26/2023 23:16:35 [Timer] Reset System Timer [Reset Reason] Default [Next	SO5137
7/26/2023	23:06:36	2654	Reset System Timer	RESSEGUIE\W RESSEGUIE ST	Late Check Time] 7/26/2023 23:16:35 [Timer] Reset System Timer [Reset Reason] Default [Next	SO5137
7/26/2023	23:06:36	4615	Reset System Timer	RESSEGUIE\W RESSEGUIE ST	Late Check Time] 7/26/2023 23:16:35 [Timer] Reset System Timer [Reset Reason] Default [Next	SO5137
7/26/2023	23:06:36	3001	Reset System Timer	RESSEGUIE\W RESSEGUIE ST	Late Check Time] 7/26/2023 23:16:35 [Timer] Reset System Timer [Reset Reason] Default [Next	SO5137
7/26/2023	23:06:36	3122	Reset System Timer	21ST\N 21ST ST	Late Check Time] 7/26/2023 23:16:35 [Timer] Reset System Timer [Reset Reason] Default [Next	SO5137
7/26/2023	23:06:36	2655	Reset System Timer	ELLIS\W ELLIS AVE	Late Check Time] 7/26/2023 23:16:35 [Timer] Reset System Timer [Reset Reason] Default [Next	SO5137
7/26/2023	23:06:36	4614	Reset System Timer	ELLIS\N 21ST ST	Late Check Time] 7/26/2023 23:16:35 [Timer] Reset System Timer [Reset Reason] Default [Next	SO5137
7/26/2023	23:06:36	4610	Reset System Timer	RESSEGUIE\N 19TH ST	Late Check Time] 7/26/2023 23:16:35 [Timer] Reset System Timer [Reset Reason] Default [Next	SO5137
7/26/2023	23:06:36	3680	Reset System Timer	19TH\N 19TH ST	Late Check Time] 7/26/2023 23:16:35 [Timer] Reset System Timer [Reset Reason] Default [Next	SO5137
7/26/2023	23:06:36	3110	Reset System Timer	RESSEGUIE\W RESSEGUIE ST	Late Check Time] 7/26/2023 23:16:35 [Timer] Reset System Timer [Reset Reason] Default [Next	SO5137
7/26/2023	23:06:36	3452	Reset System Timer	20TH\N 20TH ST	Late Check Time] 7/26/2023 23:16:35 [Timer] Reset System Timer [Reset Reason] Default [Next	SO5137
7/26/2023	23:06:36	2311	Reset System Timer	ELLIS\W ELLIS AVE	Late Check Time] 7/26/2023 23:16:35 [Timer] Reset System Timer [Reset Reason] Default [Next	SO5137
7/26/2023	23:06:36	7K92	Reset System Timer	19TH\N 19TH ST	Late Check Time] 7/26/2023 23:16:35 [Timer] Reset System Timer [Reset Reason] Default [Next	SO5137
7/26/2023	23:06:36	S51	Reset System Timer	18TH\N 18TH ST	Late Check Time] 7/26/2023 23:16:35 [Timer] Reset System Timer [Reset Reason] Default [Next	SO5137
7/26/2023	23:06:36	3682	Reset System Timer	TOTTING TOTTION	Late Check Time] 7/26/2023 23:16:35 [Timer] Reset System Timer [Reset Reason] Default [Next	SO5137
7/26/2023	23:06:36	721	Reset System Timer	GARDEN\N GARDEN ST	Late Check Time] 7/26/2023 23:16:35 [Timer] Reset System Timer [Reset Reason] Default [Next	SO5137
7/26/2023	23:06:36	3451	Reset System Timer	21ST\N 21ST ST	Late Check Time] 7/26/2023 23:16:35 [Timer] Reset System Timer [Reset Reason] Default [Next	SO5137
7/26/2023	23:06:36	2650		18TH\N 18TH ST	Late Check Time] 7/26/2023 23:16:35 [Timer] Reset System Timer [Reset Reason] Default [Next	SO5137
7/26/2023	23:06:36	2310	Reset System Timer	<u> </u>	Late Check Time] 7/26/2023 23:16:35 [Timer] Reset System Timer [Reset Reason] Default [Next	SO5137
7/26/2023	23:06:36	720	Reset System Timer	18TH\N 18TH ST	Late Check Time] 7/26/2023 23:16:35 [Timer] Reset System Timer [Reset Reason] Default [Next	SO5137
			Reset System Timer	VETERANS MEMORIAL IE VETERANS MEMORIAL PKWY	Late Check Time] 7/26/2023 23:16:35	
7/26/2023	23:06:36	1001	Reset System Timer	N 20th St	[Timer] Reset System Timer [Reset Reason] Default [Next Late Check Time] 7/26/2023 23:16:35	SO5137
7/26/2023	23:06:36	2315	Reset System Timer	BARRISTER\W BARRISTER DR	[Timer] Reset System Timer [Reset Reason] Default [Next Late Check Time] 7/26/2023 23:16:35	SO5137
7/26/2023 7/26/2023	23:06:48 23:07:01	4440	UserAction UserAction	FOOD AN EARDVIEW AVE ITDAYELEDO	User clicked Exit/Save User clicked Exit/Save	SO5960 SO6249
7/26/2023	23:07:07	4116	Dispatched	5620 W FAIRVIEW AVE [TRAVELERS MOTEL]	N 20th St; Response Number: VAL323-0136298;	SO6249
7/26/2023 7/26/2023	23:07:07 23:07:07	4116	Update Sector	N 20th St	From Sector CW to VALLEY	SO6249
	23.07.07	4116	Enroute	N 20th St	Responding From = 5620 W FAIRVIEW AVE [TRAVELERS	SO6249
7/26/2023	23:07:07	3455	Unit Backed up	N 20th St	MOTEL]. Backed up with 4116	SO6249
7/26/2023 7/26/2023	23:07:07 23:07:14 23:09:11	3455 720 720	Unit Backed up Enroute 2nd Loc Available	N 20th St	MOTEL]. Backed up with 4116 Incident ID = 5181080 Unit Cleared From Incident 23-023/393	SO6249 720 SO5137
7/26/2023 7/26/2023 7/26/2023 7/26/2023	23:07:07 23:07:14 23:09:11 23:09:11 23:09:11	3455 720 720 720 720	Unit Backed up Enroute 2nd Loc Available Reassign Vehicle Reassign Response	N 20th St N 20th St GARDENIN GARDEN ST GARDENIN GARDEN ST	MOTEL]. Backed up with 4116 Incident ID = 5181080 Unit Cleared From Incident 23-U23/393 ReAssign Reason: CANP - Cancel/Clear ReAssign Reason: CANP - Cancel/Clear	SO6249 720 SO5137 SO5137 SO5137
7/26/2023 7/26/2023 7/26/2023 7/26/2023 7/26/2023 7/26/2023	23:07:07 23:07:14 23:09:11 23:09:11 23:09:11 23:10:24 23:10:48	3455 720 720 720	Unit Backed up Enroute 2nd Loc Available Reassign Vehicle Reassign Response Available UserAction	N 20th St N 20th St GARDENIN GARDEN ST	MOTEL]. Backed up with 4116 Incident ID = 5181080 Unit Cleared From Incident 23-U237393 ReAssign Reason: CANP - Cancel/Clear ReAssign Reason: CANP - Cancel/Clear Unit Cleared From Incident 23-0237393 User clicked Exit/Save	SO6249 720 SO5137 SO5137 SO5137 SO5137 SO6325
7/26/2023 7/26/2023 7/26/2023 7/26/2023 7/26/2023 7/26/2023 7/26/2023 7/26/2023	23:07:07 23:07:14 23:09:11 23:09:11 23:09:11 23:10:24 23:10:48 23:11:27 23:12:11	3455 720 720 720 720 720 721	Unit Backed up Enroute 2nd Loc Available Reassign Vehicle Reassign Response Available UserAction UserAction Dispatched	N 20th St N 20th St GARDENIN GARDEN ST GARDENIN GARDEN ST N 20th St 19THIN 19TH ST	MOTEL). Backed up with 4116 Incident ID = 5181080 Unit Cleared From Incident 23-0237393 ReAssign Reason: CANP - Cancel/Clear ReAssign Reason: CANP - Cancel/Clear Unit Cleared From Incident 23-0237393 User clicked Exit/Save User clicked Exit/Save User clicked Exit/Save N 2014 St; Response Number: VAL323-0136301;	SO6249 720 SO5137 SO5137 SO5137 SO5137 SO6325 SO6347 3450
7/26/2023 7/26/2023 7/26/2023 7/26/2023 7/26/2023 7/26/2023 7/26/2023 7/26/2023 7/26/2023 7/26/2023 7/26/2023	23:07:07 23:07:14 23:09:11 23:09:11 23:09:11 23:10:24 23:10:48 23:11:27 23:12:11 23:12:11 23:12:13	3455 720 720 720 720 720 721	Unit Backed up Enroute 2nd Loc Available Reassign Vehicle Reassign Response Available UserAction UserAction Dispatched Enroute On Scene	N 20th St N 20th St GARDENIN GARDEN ST GARDENIN GARDEN ST N 20th St	MOTEL). Backed up with 4116 Incident ID = 5181080 Unit Cleared From Incident 23-0237393 ReAssign Reason: CANP - Cancel/Clear ReAssign Reason: CANP - Cancel/Clear Unit Cleared From Incident 23-0237393 User clicked Exit/Save User clicked Exit/Save 1 20th St; Response Number: VAL323-0136301; Responding From = 19TH\N 19TH ST.	SO6249 720 SO5137 SO5137 SO5137 SO5137 SO6325 SO6347 3450 3450 3450
7/26/2023 7/26/2023 7/26/2023 7/26/2023 7/26/2023 7/26/2023 7/26/2023 7/26/2023 7/26/2023 7/26/2023 7/26/2023 7/26/2023 7/26/2023 7/26/2023	23:07:07 23:07:14 23:09:11 23:09:11 23:09:11 23:10:24 23:10:48 23:11:27 23:12:11 23:12:11 23:12:13 23:12:41 23:14:04	3455 720 720 720 720 720 721 3450 3450	Unit Backed up Enroute 2nd Loc Available Reassign Vehicle Reassign Response Available UserAction UserAction UserAction Dispatched Enroute On Scene UserAction On Scene	N 20th St N 20th St GARDENIN GARDEN ST GARDENIN GARDEN ST TN 20th St 19THIN 19TH ST N 20th St	MOTEL]. Backed up with 4116 Incident ID = 5181080 Unit Cleared From Incident 23-023/393 ReAssign Reason: CANP - Cancel/Clear ReAssign Reason: CANP - Cancel/Clear Unit Cleared From Incident 23-023/393 User clicked Exit/Save Vser clicked Exit/Save N 20th St; Response Number: VAL323-0136301; Responding From = 19TH\N 19TH ST. User clicked Exit/Save	SO6249 720 SO5137 SO5137 SO5137 SO5137 SO6325 SO6347 3450 3450 3450 SO6249 2315
7/26/2023 7/26/2023 7/26/2023 7/26/2023 7/26/2023 7/26/2023 7/26/2023 7/26/2023 7/26/2023 7/26/2023 7/26/2023 7/26/2023 7/26/2023 7/26/2023 7/26/2023 7/26/2023	23:07:07 23:07:14 23:09:11 23:09:11 23:09:11 23:10:24 23:10:24 23:11:27 23:12:11 23:12:13 23:12:13 23:12:41 23:14:14 23:14:18	3455 720 720 720 720 721 3450 3450 3450	Unit Backed up Enroute 2nd Loc Available Reassign Vehicle Reassign Response Available UserAction UserAction UserAction UserAction On Scene UserAction On Scene UserAction UserAction UserAction UserAction UserAction UserAction	N 20th St N 20th St GARDENIN GARDEN ST GARDENIN GARDEN ST N 20th St 19THIN 19TH ST N 20th St N 20th St	MOTEL]. MOTEL]. Backed up with 4116 Incident ID = 5181080 Unit Cleared From Incident 23-0237393 ReAssign Reason: CANP - Cancel/Clear ReAssign Reason: CANP - Cancel/Clear Unit Cleared From Incident 23-0237393 User clicked Exit/Save User clicked Exit/Save In 20th St; Response Number: VAL323-0136301; Responding From = 19THIN 19TH ST. User clicked Exit/Save User clicked Exit/Save User clicked Exit/Save User clicked Exit/Save	SO6249 720 SO5137 SO5137 SO5137 SO5137 SO6325 SO6347 3450 3450 3450 SO6249 2315 SO5874 SO6325
7/26/2023 7/26/2023 7/26/2023 7/26/2023 7/26/2023 7/26/2023 7/26/2023 7/26/2023 7/26/2023 7/26/2023 7/26/2023 7/26/2023 7/26/2023 7/26/2023 7/26/2023 7/26/2023 7/26/2023 7/26/2023 7/26/2023	23:07:07 23:07:14 23:09:11 23:09:11 23:09:11 23:10:24 23:10:24 23:11:27 23:12:11 23:12:11 23:12:11 23:12:41 23:14:04 23:14:15 23:14:18 23:15:22 23:15:31	3455 720 720 720 720 721 3450 3450 3450	Unit Backed up Enroute 2nd Loc Available Reassign Vehicle Reassign Response Available UserAction UserAction UserAction On Scene UserAction On Scene UserAction On Scene UserAction On Scene UserAction UserAction On Scene	N 20th St N 20th St GARDENIN GARDEN ST GARDENIN GARDEN ST N 20th St 19THIN 19TH ST N 20th St N 20th St	MOTEL]. MOTEL]. Backed up with 4116 Incident ID = 5181080 Unit Cleared From Incident 23-0237393 ReAssign Reason: CANP - Cancel/Clear ReAssign Reason: CANP - Cancel/Clear Unit Cleared From Incident 23-0237393 User clicked Exit/Save User clicked Exit/Save IN 20th St; Response Number: VAL323-0136301; Responding From = 19TH\N 19TH ST. User clicked Exit/Save	SO6249 720 SO5137 SO5137 SO5137 SO5137 SO6325 SO6347 3450 3450 SO6249 2315 SO5874 SO6325 SO6249 SO6249
7/26/2023 7/26/2023	23:07:07 23:07:14 23:09:11 23:09:11 23:09:11 23:10:24 23:10:24 23:10:24 23:12:11 23:12:11 23:12:11 23:12:13 23:12:41 23:14:04 23:14:15 23:14:18 23:15:22 23:15:31 23:15:42	3455 720 720 720 720 720 721 3450 3450 3450 2315	Unit Backed up Enroute 2nd Loc Available Reassign Vehicle Reassign Response Available UserAction UserAction UserAction On Scene UserAction UserAction On Scene UserAction	N 20th St N 20th St GARDENIN GARDEN ST GARDENIN GARDEN ST N 20th St 19THIN 19TH ST N 20th St N 20th St N 20th St N 20th St N 20th St	MOTEL). MOTEL). Backed up with 4116 Incident ID = 5181080 Unit Cleared From Incident 23-0237393 ReAssign Reason: CANP - Cancel/Clear ReAssign Reason: CANP - Cancel/Clear Unit Cleared From Incident 23-0237393 User clicked Exit/Save	SO6249 720 SO5137 SO5137 SO5137 SO5137 SO6325 SO6325 SO6347 3450 3450 3450 3450 3450 SO6249 SO5874 SO6249 SO6249 SO6249 SO6249
7/26/2023 7/26/2023	23:07:07 23:07:14 23:09:11 23:09:11 23:09:11 23:10:24 23:10:24 23:10:48 23:11:27 23:12:11 23:12:11 23:12:13 23:12:41 23:14:16 23:14:15 23:14:15 23:15:31 23:15:31 23:16:14 23:16:14	3455 720 720 720 720 720 721 3450 3450 3450 3450 2315 2654 781 781	Unit Backed up Enroute 2nd Loc Available Reassign Vehicle Reassign Response Available UserAction UserAction UserAction On Scene UserAction UserAction On Scene UserAction UserAction UserAction UserAction UserAction UserAction UserAction Dispatched UserAction Dispatched UserAction Dispatched Update Sector Enroute	N 20th St N 20th St GARDENIN GARDEN ST GARDENIN GARDEN ST N 20th St 19THIN 19TH ST N 20th St N 20th St N 20th St N 20th St N 20th St N 20th St N 20th St N 20th St N 20th St N 20th St N 20th St N 20th St	MOTEL). MOTEL). Backed up with 4116 Incident ID = 5181080 Unit Cleared From Incident 23-0237393 ReAssign Reason: CANP - Cancel/Clear ReAssign Reason: CANP - Cancel/Clear Unit Cleared From Incident 23-0237393 User clicked Exit/Save User clicked Exit/Save User clicked Exit/Save IN 20th St; Response Number: VAL323-0136301; Responding From = 19TH\N 19TH ST. User clicked Exit/Save R 20th St; Response Number: VAL323-0136302; From Sector GC to VALLEY Responding From = 10TH ST.	SO6249 720 SO5137 SO5137 SO5137 SO5137 SO5337 SO6325 SO6347 3450 3450 SO6249 SO5874 SO6325 SO6249 SO6249 SO6249 SO6249 SO6249 SO6249
7/26/2023 7/26/2023	23:07:07 23:07:14 23:09:11 23:09:11 23:09:11 23:10:24 23:10:24 23:11:27 23:12:11 23:12:11 23:12:13 23:12:13 23:12:41 23:14:18 23:14:18 23:15:22 23:15:31 23:15:31 23:16:14 23:16:14 23:16:14	3455 720 720 720 720 721 3450 3450 3450 3450 2315	Unit Backed up Enroute 2nd Loc Available Reassign Vehicle Reassign Response Available UserAction UserAction Dispatched Enroute On Scene UserAction On Scene UserAction Update Sector Enroute Unit Backed up UserAction	N 20th St N 20th St GARDENIN GARDEN ST GARDENIN GARDEN ST N 20th St 19THIN 19TH ST N 20th St N 20th St N 20th St N 20th St N 20th St N 20th St	MOTEL). MOTEL). Backed up with 4116 Incident ID = 5181080 Unit Cleared From Incident 23-0237393 ReAssign Reason: CANP - Cancel/Clear ReAssign Reason: CANP - Cancel/Clear Unit Cleared From Incident 23-0237393 User clicked Exit/Save IN 20th St; Response Number: VAL323-0136301; Responding From = 19TH\N 19TH ST. User clicked Exit/Save	SO6249 720 SO5137 SO5137 SO5137 SO5137 SO5137 SO5325 SO6347 3450 3450 3450 3450 3450 3450 SO6249 SO6249 SO6249 SO6249 SO6249 SO6249 SO6249
7/26/2023 7/26/2023	23:07:07 23:07:14 23:09:11 23:09:11 23:09:11 23:10:24 23:10:24 23:10:24 23:12:11 23:12:11 23:12:11 23:12:11 23:12:41 23:14:04 23:14:15 23:14:18 23:15:22 23:15:31 23:15:42 23:16:14 23:16:14	3455 720 720 720 720 720 721 3450 3450 3450 3450 2315 2654 781 781	Unit Backed up Enroute 2nd Loc Available Reassign Vehicle Reassign Response Available UserAction UserAction UserAction On Scene UserAction UserAction On Scene UserAction On Scene UserAction	N 20th St N 20th St GARDENIN GARDEN ST GARDENIN GARDEN ST N 20th St 19THIN 19TH ST N 20th St N 20th St N 20th St N 20th St N 20th St N 20th St N 20th St N 20th St N 20th St N 20th St N 20th St N 20th St	MOTEL]. MOTEL]. Backed up with 4116 Incident ID = 5181080 Unit Cleared From Incident 23-0237393 ReAssign Reason: CANP - Cancel/Clear ReAssign Reason: CANP - Cancel/Clear Unit Cleared From Incident 23-0237393 User clicked Fxit/Save User clicked Exit/Save IN 20th St; Response Number: VAL323-0136301; Responding From = 19THIN 19TH ST. User clicked Exit/Save In 20th St; Response Number: VAL323-0136302; Tom Sector GC to VALLEY Responding From = 19Backed up with 781 User clicked Exit/Save Active incident marked as late [Timer] Reset System Timer [Reset Reason] Default [Next	SO6249 720 SO5137 SO5137 SO5137 SO5137 SO6325 SO6347 3450 3450 3450 3450 3450 SO6249 SO5874 SO6249 SO6249 SO6249 SO6249 SO6249 SO6249 SO6249 SO6249
7/26/2023 7/26/2023	23:07:07 23:07:14 23:09:11 23:09:11 23:09:11 23:10:24 23:10:24 23:10:24 23:12:11 23:12:11 23:12:11 23:12:13 23:12:41 23:14:04 23:14:15 23:14:18 23:15:42 23:15:31 23:15:42 23:16:14 23:16:14 23:16:14 23:16:14 23:16:14 23:16:14	3455 720 720 720 720 720 721 3450 3450 3450 3455 2315 2654 781 781 781 781 3455	Unit Backed up Enroute 2nd Loc Available Reassign Vehicle Reassign Response Available UserAction UserAction UserAction On Scene UserAction UserAction On Scene UserAction UserAction On Scene UserAction Unit Backed up UserAction Incident Late	N 20th St N 20th St GARDENIN GARDEN ST GARDENIN GARDEN ST N 20th St 19THIN 19TH ST N 20th St N 20th St N 20th St N 20th St N 20th St N 20th St N 20th St N 20th St L 20th St N 20th St L 20th St	MOTEL]. MOTEL]. Backed up with 4116 Incident ID = 5181080 Unit Cleared From Incident 23-0237393 ReAssign Reason: CANP - Cancel/Clear ReAssign Reason: CANP - Cancel/Clear Unit Cleared From Incident 23-0237393 User clicked Exit/Save User clicked Exit/Save IN 20th St; Response Number: VAL323-0136301; Responding From = 19TH\N 19TH ST. User clicked Exit/Save In 20th St; Response Number: VAL323-0136302; From Sector GC to VALLEY Responding From = 1880	SO6249 720 SO5137 SO5137 SO5137 SO5137 SO5137 SO6325 SO6347 3450 3450 3450 SO6249 SO5249 SO6249 SO6249 SO6249 SO6249 SO6249 SO6249 SO6249 SO6249 SO6249
7/26/2023 7/26/2023	23:07:07 23:07:14 23:09:11 23:09:11 23:09:11 23:10:24 23:10:24 23:10:48 23:11:27 23:12:11 23:12:11 23:12:13 23:12:41 23:14:04 23:14:18 23:14:18 23:15:31 23:15:31 23:15:42 23:16:14 23:16:14 23:16:14 23:16:14 23:16:14 23:16:14 23:16:35 23:18:11	3455 720 720 720 720 720 721 3450 3450 3450 2315 2654 781 781 781 781 3455	Unit Backed up Enroute 2nd Loc Available Reassign Vehicle Reassign Response Available UserAction UserAction UserAction On Scene UserAction On Scene UserAction Unipacted Update Sector Enroute Unit Backed up UserAction Incident Late Reset System Timer	N 20th St N 20th St GARDENIN GARDEN ST GARDENIN GARDEN ST N 20th St 19THIN 19TH ST N 20th St N 20th St N 20th St N 20th St N 20th St N 20th St L N 20th St N 20th St ELLISIW ELLIS AVE	MOTEL). MOTEL). Backed up with 4116 Incident ID = 5181080 Unit Cleared From Incident 23-0237393 ReAssign Reason: CANP - Cancel/Clear ReAssign Reason: CANP - Cancel/Clear Unit Cleared From Incident 23-0237393 User clicked Exit/Save IN 20th St; Response Number: VAL323-0136302; From Sector GC to VALLEY Responding From = Backed up with 781 User clicked Exit/Save Active incident marked as late [Timer] Reset System Timer [Reset Reason] Default [Next Late Check Time] 7/26/2023 23:28:10 [Timer] Reset System Timer [Reset Reason] Default [Next Late Check Time] 7/26/2023 23:28:10	SO6249 720 SO5137 SO5137 SO5137 SO5137 SO6325 SO6347 3450 3450 SO6249 2315 SO5274 SO6249 SO6249 SO6249 SO6249 SO6249 SO6249 SO6249 SO6249 SO6249 SO6249
7/26/2023 7/26/2023	23:07:07 23:07:14 23:09:11 23:09:11 23:09:11 23:10:24 23:10:24 23:10:48 23:11:27 23:12:11 23:12:11 23:12:11 23:12:13 23:14:18 23:14:18 23:14:18 23:15:22 23:15:31 23:16:14 23:16:14 23:16:14 23:16:14 23:16:31 23:16:31 23:16:31 23:16:31 23:18:11	3455 720 720 720 720 720 721 3450 3450 3450 2315 2654 781 781 781 781 3455 3455 3411	Unit Backed up Enroute 2nd Loc Available Reassign Vehicle Reassign Response Available UserAction UserAction UserAction On Scene UserAction On Scene UserAction UserAction On Scene UserAction In Scene UserAction In Scene UserAction In Seched Update Sector Enroute Unit Backed up UserAction Incident Late Reset System Timer	N 20th St N 20th St GARDENIN GARDEN ST GARDENIN GARDEN ST N 20th St 19THIN 19TH ST N 20th St St N 20th St L St S	MOTEL). MOTEL). Backed up with 4116 Incident ID = 5181080 Unit Cleared From Incident 23-0237393 ReAssign Reason: CANP - Cancel/Clear ReAssign Reason: CANP - Cancel/Clear Unit Cleared From Incident 23-0237393 User clicked Exit/Save User clicked Exit/Save User clicked Exit/Save IN 20th St; Response Number: VAL323-0136301; Responding From = 19TH\N 19TH ST. User clicked Exit/Save IN 20th St; Response Number: VAL323-0136302; From Sector GC to VALLEY Responding From = Backed up with 781 User clicked Exit/Save Active incident marked as late [Timer] Reset System Timer [Reset Reason] Default [Next Late Check Time] 7/26/2032 32:328:10 [Timer] Reset System Timer [Reset Reason] Default [Next Late Check Time] 7/26/2032 32:328:10 [Timer] Reset System Timer [Reset Reason] Default [Next Late Check Time] 7/26/2032 32:328:10 [Timer] Reset System Timer [Reset Reason] Default [Next Late Check Time] 7/26/2032 32:328:10	SO6249 720 SO5137 SO5137 SO5137 SO5137 SO5137 SO6325 SO6347 3450 3450 SO6249 2315 SO5874 SO6249 SO6249 SO6249 SO6249 SO6249 SO6249 SO6249 SO6249 SO6249 SO6249 SO6249 SO6249
7/26/2023 7/26/2023	23:07:07 23:07:14 23:09:11 23:09:11 23:09:11 23:10:24 23:10:24 23:10:24 23:12:11 23:12:11 23:12:13 23:12:13 23:12:41 23:14:15 23:14:18 23:14:18 23:15:22 23:15:31 23:16:14 23:16:14 23:16:14 23:16:14 23:16:31 23:16:35 23:18:11 23:18:11	3455 720 720 720 720 720 721 3450 3450 3450 2315 2654 781 781 781 3455 3455 3111 3454	Unit Backed up Enroute 2nd Loc Available Reassign Vehicle Reassign Response Available UserAction Dispatched Enroute On Scene UserAction On Scene UserAction UserAction On Scene UserAction On Scene UserAction UserAction UserAction UserAction UserAction UserAction UserAction UserAction Ill Backed Update Sector Enroute Unit Backed up UserAction Incident Late Reset System Timer Reset System Timer	N 20th St N 20th St GARDENIN GARDEN ST GARDENIN GARDEN ST N 20th St 19THIN 19TH ST N 20th St St N 20th St S	MOTEL]. MOT	SO6249 720 SO5137 SO5137 SO5137 SO5137 SO5137 SO5325 SO6347 3450 3450 S06249
7/26/2023 7/26/2023	23:07:07 23:07:14 23:09:11 23:09:11 23:09:11 23:10:24 23:10:24 23:10:24 23:11:27 23:12:11 23:12:11 23:12:13 23:12:13 23:12:41 23:14:15 23:14:15 23:14:18 23:15:22 23:15:31 23:15:42 23:16:14 23:16:14 23:16:14 23:16:14 23:16:14 23:16:14 23:16:14 23:16:14 23:16:14 23:16:14 23:18:11 23:18:11	3455 720 720 720 720 720 721 3450 3450 3450 2315 2654 781 781 781 3455 3455 3111 3454 2662	Unit Backed up Enroute 2nd Loc Available Reassign Vehicle Reassign Response Available UserAction UserAction UserAction On Scene UserAction On Scene UserAction UserAction On Scene UserAction Reset UserAction UserAction UserAction UserAction UserAction Reset UserAction UserAct	N 20th St N 20th St GARDENIN GARDEN ST GARDENIN GARDEN ST N 20th St 19THIN 19TH ST N 20th St N 20th St N 20th St N 20th St N 20th St N 20th St ELLISIW ELLIS AVE 21STIN 21ST ST ELLISIW ELLIS AVE STATEW STATE ST	MOTEL). MOTEL). Backed up with 4116 Incident ID = 5181080 Unit Cleared From Incident 23-0237393 ReAssign Reason: CANP - Cancel/Clear ReAssign Reason: CANP - Cancel/Clear Unit Cleared From Incident 23-0237393 User clicked Exit/Save In 20th St; Response Number: VAL323-0136302; From Sector GC to VALLEY Responding From = Backed up with 781 User clicked Exit/Save Active incident marked as late [Timer] Reset System Timer [Reset Reason] Default [Next Late Check Time] 7/26/2023 23:28:10 [Timer] Reset System Timer [Reset Reason] Default [Next Late Check Time] 7/26/2023 23:28:10 [Timer] Reset System Timer [Reset Reason] Default [Next Late Check Time] 7/26/2023 23:28:10 [Timer] Reset System Timer [Reset Reason] Default [Next Late Check Time] 7/26/2023 23:28:10 [Timer] Reset System Timer [Reset Reason] Default [Next Late Check Time] 7/26/2023 23:28:10	SO6249 720 SO5137 SO5137 SO5137 SO5137 SO5137 SO5137 SO5325 SO6347 3450 3450 S06249 SO6249 SO6229
7/26/2023 7/26/2023	23:07:07 23:07:14 23:09:11 23:09:11 23:09:11 23:09:11 23:10:24 23:10:48 23:11:27 23:12:11 23:12:11 23:12:13 23:12:41 23:14:04 23:14:15 23:14:18 23:15:31 23:15:42 23:15:31 23:15:42 23:16:14 23:16:11	3455 720 720 720 720 720 721 3450 3450 3450 3450 3455 3455 3455 3455 3455 3455 3455 3455 3455 3455	Unit Backed up Enroute 2nd Loc Available Reassign Nehicle Reassign Response Available UserAction UserAction UserAction On Scene UserAction On Scene UserAction On Scene UserAction On Scene UserAction Inspatched Update Sector Enroute Unit Backed up UserAction Incident Late Reset System Timer	N 20th St N 20th St GARDENIN GARDEN ST GARDENIN GARDEN ST N 20th St 19THIN 19TH ST N 20th St S	MOTEL). MOTEL). Backed up with 4116 Incident ID = 5181080 Unit Cleared From Incident 23-0237393 ReAssign Reason: CANP - Cancel/Clear ReAssign Reason: CANP - Cancel/Clear Unit Cleared From Incident 23-0237393 User clicked Exit/Save User clicked Exit/Save User clicked Exit/Save IN 20th St; Response Number: VAL323-0136301; Responding From = 19TH\N 19TH ST. User clicked Exit/Save In 20th St; Response Number: VAL323-0136302; From Sector GC to VALLEY Responding From = Backed up with 781 User clicked Exit/Save Active incident marked as late [Timer] Reset System Timer [Reset Reason] Default [Next Late Check Time] 7/26/2023 23:28:10 [Timer] Reset System Timer [Reset Reason] Default [Next Late Check Time] 7/26/2023 23:28:10 [Timer] Reset System Timer [Reset Reason] Default [Next Late Check Time] 7/26/2023 23:28:10 [Timer] Reset System Timer [Reset Reason] Default [Next Late Check Time] 7/26/2023 23:28:10 [Timer] Reset System Timer [Reset Reason] Default [Next Late Check Time] 7/26/2023 23:28:10 [Timer] Reset System Timer [Reset Reason] Default [Next Late Check Time] 7/26/2023 23:28:10	SO6249 720 SO5137 SO5137 SO5137 SO5137 SO5137 SO5337 SO6325 SO6347 3450 3450 SO6249 2315 SO6249 SO6229 SO6229
7/26/2023 7/26/2023	23:07:07 23:07:14 23:09:11 23:09:11 23:09:11 23:09:11 23:10:24 23:10:24 23:10:24 23:10:24 23:12:11 23:12:11 23:12:11 23:12:13 23:12:13 23:12:13 23:12:14 23:14:04 23:14:04 23:16:14	3455 720 720 720 720 720 720 721 3450 3450 3450 3450 2315 2654 781 781 781 781 3455 3455 3455 3455 3456 2316	Unit Backed up Enroute 2nd Loc Available Reassign Nehicle Reassign Response Available UserAction UserAction UserAction On Scene UserAction On Scene UserAction UserAction On Scene UserAction Dispatched Update Sector Enroute Unit Backed up UserAction Incident Late Reset System Timer	N 20th St N 20th St GARDENIN GARDEN ST GARDENIN GARDEN ST N 20th St 19THIN 19TH ST N 20th St S	MOTEL). MOTEL). MOTEL). Backed up with 4116 Incident ID = 5181080 Unit Cleared From Incident 23-0237393 ReAssign Reason: CANP - Cancel/Clear ReAssign Reason: CANP - Cancel/Clear Unit Cleared From Incident 23-0237393 User clicked Exit/Save User clicked Exit/Save IN 20th St; Response Number: VAL323-0136301; Responding From = 19TH\N 19TH ST. User clicked Exit/Save IN 20th St; Response Number: VAL323-0136302; From Sector GC to VALLEY Responding From = 100 Period	SO6249 720 SO5137 SO5137 SO5137 SO5137 SO5137 SO5325 SO6347 3450 3450 3450 SO6249 2315 SO5874 SO6325 SO6249 SO6229
7/26/2023 7/26/2023	23:07:07 23:07:14 23:09:11 23:09:11 23:09:11 23:09:11 23:10:24 23:10:48 23:10:24 23:10:48 23:11:27 23:12:11 23:12:11 23:12:13 23:12:41 23:14:04 23:14:18 23:14:18 23:15:31 23:15:31 23:15:31 23:15:31 23:16:14 23:16:11 23:18:11	3455 720 720 720 720 720 721 3450 3450 3450 3450 2315 2654 781 781 781 3455 3455 3111 3454 2662 3459 2316 3113	Unit Backed up Enroute 2nd Loc Available Reassign Nehicle Reassign Response Available UserAction UserAction UserAction On Scene UserAction On Scene UserAction On Scene UserAction On Scene UserAction Inspatched Update Sector Enroute Unit Backed up UserAction Incident Late Reset System Timer	N 20th St N 20th St GARDENIN GARDEN ST GARDENIN GARDEN ST N 20th St 19THIN 19TH ST N 20th St S	MOTEL]. MOT	SO6249 720 SO5137 SO5137 SO5137 SO5137 SO5137 SO5137 SO6325 SO6349 3450 3450 3450 SO6249 SO6229 SO6229 SO6229
7/26/2023 7/26/2023	23:07:07 23:07:14 23:09:11 23:09:11 23:09:11 23:09:11 23:10:24 23:10:48 23:11:27 23:12:11 23:12:11 23:12:11 23:12:13 23:12:41 23:14:16 23:14:18 23:14:18 23:16:14 23:16:11 23:18:11	3455 720 720 720 720 720 721 3450 3450 3450 3450 2315 2654 781 781 781 781 3455 3455 3411 3454 2662 3459 2316 3113 3K91	Unit Backed up Enroute 2nd Loc Available Reassign Nehicle Reassign Response Available UserAction UserAction UserAction UserAction On Scene UserAction On Scene UserAction UserAction On Scene UserAction On Scene UserAction UserAction Ispatched Enroute On Scene UserAction Ispatched UserAction Ispatched UserAction In Secne UserA	N 20th St N 20th St GARDENIN GARDEN ST GARDENIN GARDEN ST N 20th St 19THIN 19TH ST N 20th St St N 20th St S	MOTEL]. MOT	SO6249 720 SO5137 SO5137 SO5137 SO5137 SO5137 SO5137 SO5325 SO5847 3450 3450 SO5249 2315 SO5874 SO6229 SO6229 SO6229 SO6229 SO6229 SO6229 SO6229
7/26/2023 7/26/2023	23:07:07 23:07:14 23:09:11 23:09:11 23:09:11 23:09:11 23:10:24 23:10:24 23:10:24 23:10:24 23:12:11 23:12:11 23:12:13 23:12:11 23:12:13 23:12:41 23:14:18 23:14:18 23:14:18 23:15:22 23:15:31 23:15:31 23:16:14 23:16:11 23:18:11 23:18:11	3455 720 720 720 720 720 720 721 3450 3450 3450 2315 2654 781 781 781 3455 3455 3111 3454 2662 3459 2316 3113 3K91 2652 2651	Unit Backed up Enroute 2nd Loc Available Reassign Nehicle Reassign Response Available UserAction Dispatched Enroute On Scene UserAction On Scene UserAction UserAction On Scene UserAction On Scene UserAction UserAction UserAction UserAction UserAction UserAction In Scene UserAction UserAction In Scene Reset System Timer	N 20th St N 20th St GARDENIN GARDEN ST GARDENIN GARDEN ST N 20th St 19THIN 19TH ST N 20th St S	MOTEL]. MOT	SO6249 720 SO5137 SO5137 SO5137 SO5137 SO5137 SO5137 SO5325 SO63249 SO5249 SO6249 SO6249 SO6249 SO6249 SO6249 SO6229 SO6229 SO6229 SO6229 SO6229 SO6229 SO6229 SO6229
7/26/2023 7/26/2023	23:07:07 23:07:14 23:09:11 23:09:11 23:09:11 23:09:11 23:10:24 23:10:24 23:10:24 23:10:24 23:11:27 23:12:11 23:12:11 23:12:13 23:12:13 23:12:13 23:12:41 23:14:15 23:14:15 23:14:15 23:15:31 23:15:31 23:16:14 23:18:11 23:18:11 23:18:11 23:18:11 23:18:11 23:18:11	3455 720 720 720 720 720 720 721 3450 3450 3450 2315 2654 781 781 781 3455 3455 3411 3454 2662 3459 2316 3113 3K91 2652 2651 4914	Unit Backed up Enroute 2nd Loc Available Reassign Nehicle Reassign Response Available UserAction Dispatched Enroute On Scene UserAction On Scene UserAction UserAction On Scene UserAction UserAction UserAction On Scene UserAction UserAction UserAction UserAction Index Sector Enroute Uparaction Incident Late Reset System Timer	N 20th St N 20th St GARDENIN GARDEN ST GARDENIN GARDEN ST N 20th St 19THIN 19TH ST N 20th St S	MOTEL]. MOT	SO6249 720 SO5137 SO5137 SO5137 SO5137 SO5137 SO5137 SO5137 SO5325 SO63249 SO6249 SO6249 SO6249 SO6249 SO6249 SO6229
7/26/2023 7/26/2023	23:07:07 23:07:14 23:09:11 23:09:11 23:09:11 23:09:11 23:10:24 23:10:48 23:11:27 23:12:11 23:12:11 23:12:13 23:12:41 23:14:04 23:14:15 23:14:15 23:14:16 23:15:31 23:15:42 23:15:31 23:15:42 23:16:14 23:16:11 23:18:11 23:18:11 23:18:11 23:18:11 23:18:11 23:18:11 23:18:12 23:18:13 23:18:13 23:18:13 23:18:13 23:18:14 23:18:14	3455 720 720 720 720 720 720 721 3450 3450 3450 3450 2315 2654 781 781 781 781 3455 3455 3111 3454 2662 3459 2316 3113 3K91 2652 2651 4914 31T7	Unit Backed up Enroute 2nd Loc Available Reassign Nesponse Available UserAction UserAction UserAction On Scene UserAction On Scene UserAction UserAction On Scene UserAction UserAction On Scene UserAction UserAction UserAction UserAction UserAction UserAction Inspatched Update Sector Enroute Unit Backed up UserAction Incident Late Reset System Timer	N 20th St N 20th St GARDENIN GARDEN ST GARDENIN GARDEN ST N 20th St 19THIN 19TH ST N 20th St N 20th St N 20th St N 20th St N 20th St N 20th St N 20th St ELLISIW ELLIS AVE ELLISIW ELLIS AVE ELLISIW ELLIS AVE ELLISIW ELLIS AVE 19THIN 19TH ST 18THIN 18TH ST RESSEGUIEW RESSEGUIE ST 20THIN 20TH ST ELLISIW ELLIS AVE WASHINGTONIW WASHINGTON ST 18THIN RESSEGUIE ST	MOTEL). MOTEL). Backed up with 4116 Incident ID = 5181080 Unit Cleared From Incident 23-0237393 ReAssign Reason: CANP - Cancel/Clear ReAssign Reason: CANP - Cancel/Clear Unit Cleared From Incident 23-0237393 User clicked Exit/Save User clicked Exit/Save In 20th St; Response Number: VAL323-0136301; Responding From = 19TH\N 19TH ST. User clicked Exit/Save In 20th St; Response Number: VAL323-0136302; From Sector GC to VALLEY Responding From Backed up with 781 User clicked Exit/Save Active incident marked as late [Timer] Reset System Timer [Reset Reason] Default [Next Late Check Time] 7/26/2023 23:28:10 [Timer] Reset System Timer [Reset Reason] Default [Next Late Check Time] 7/26/2023 23:28:10 [Timer] Reset System Timer [Reset Reason] Default [Next Late Check Time] 7/26/2023 23:28:10 [Timer] Reset System Timer [Reset Reason] Default [Next Late Check Time] 7/26/2023 23:28:10 [Timer] Reset System Timer [Reset Reason] Default [Next Late Check Time] 7/26/2023 23:28:10 [Timer] Reset System Timer [Reset Reason] Default [Next Late Check Time] 7/26/2023 23:28:10 [Timer] Reset System Timer [Reset Reason] Default [Next Late Check Time] 7/26/2023 23:28:10 [Timer] Reset System Timer [Reset Reason] Default [Next Late Check Time] 7/26/2023 23:28:10 [Timer] Reset System Timer [Reset Reason] Default [Next Late Check Time] 7/26/2023 23:28:10 [Timer] Reset System Timer [Reset Reason] Default [Next Late Check Time] 7/26/2023 23:28:10 [Timer] Reset System Timer [Reset Reason] Default [Next Late Check Time] 7/26/2023 23:28:10 [Timer] Reset System Timer [Reset Reason] Default [Next Late Check Time] 7/26/2023 23:28:10 [Timer] Reset System Timer [Reset Reason] Default [Next Late Check Time] 7/26/2023 23:28:10	SO6249 720 SO5137 SO5137 SO5137 SO5137 SO5137 SO5137 SO5325 SO6347 3450 3450 SO6249 SO5249 SO6249 SO6249 SO6249 SO6249 SO6249 SO6249 SO6229
7/26/2023 7/26/2023	23:07:07 23:07:14 23:09:11 23:09:11 23:09:11 23:09:11 23:10:24 23:10:48 23:11:27 23:12:11 23:12:11 23:12:13 23:12:41 23:14:04 23:14:18 23:14:18 23:15:31 23:15:31 23:16:14 23:16:11 23:18:11 23:18:11 23:18:11 23:18:11 23:18:11 23:18:11 23:18:13 23:18:13 23:18:13 23:18:13 23:18:14 23:18:14 23:18:14	3455 720 720 720 720 720 720 721 3450 3450 3450 3450 3450 3450 3455 3455	Unit Backed up Enroute 2nd Loc Available Reassign Nesponse Available UserAction UserAction UserAction UserAction On Scene UserAction UserAction On Scene UserAction UserAction On Scene UserAction UserAction UserAction On Scene UserAction UserAction Dispatched Update Sector Enroute Unit Backed up UserAction Incident Late Reset System Timer	N 20th St N 20th St GARDENIN GARDEN ST GARDENIN GARDEN ST N 20th St 19THIN 19TH ST N 20th St S	MOTEL). MoTELI. Backed up with 4116 Incident ID = 5181080 Unit Cleared From Incident 23-0237393 Unit Cleared From Incident 23-0237393 User clicked Exit/Save User clicked Exit/Save User clicked Exit/Save In 20th St; Response Number: VAL323-0136301; Responding From = 19THIN 19TH ST. User clicked Exit/Save In 20th St; Response Number: VAL323-0136302; From Sector Gc to VALLEY Responding From = Backed up with 781 User clicked Exit/Save Active incident marked as late [Timer] Reset System Timer [Reset Reason] Default [Next Late Check Time] 7/26/2023 23:28:10 [Timer] Reset System Timer [Reset Reason] Default [Next Late Check Time] 7/26/2023 23:28:10 [Timer] Reset System Timer [Reset Reason] Default [Next Late Check Time] 7/26/2023 23:28:10 [Timer] Reset System Timer [Reset Reason] Default [Next Late Check Time] 7/26/2023 23:28:10 [Timer] Reset System Timer [Reset Reason] Default [Next Late Check Time] 7/26/2023 23:28:10 [Timer] Reset System Timer [Reset Reason] Default [Next Late Check Time] 7/26/2023 23:28:10 [Timer] Reset System Timer [Reset Reason] Default [Next Late Check Time] 7/26/2023 23:28:10 [Timer] Reset System Timer [Reset Reason] Default [Next Late Check Time] 7/26/2023 23:28:10 [Timer] Reset System Timer [Reset Reason] Default [Next Late Check Time] 7/26/2023 23:28:10 [Timer] Reset System Timer [Reset Reason] Default [Next Late Check Time] 7/26/2023 23:28:10 [Timer] Reset System Timer [Reset Reason] Default [Next Late Check Time] 7/26/2023 23:28:10 [Timer] Reset System Timer [Reset Reason] Default [Next Late Check Time] 7/26/2023 23:28:10 [Timer] Reset System Timer [Reset Re	SO6249 720 SO5137 SO5137 SO5137 SO5137 SO5137 SO5137 SO5137 SO5325 SO6349 SO5249 SO6249 SO6229 SO6229 SO6229 SO6229 SO6229 SO6229 SO6229 SO6229 SO6229
7/26/2023 7/26/2023	23:07:07 23:07:14 23:09:11 23:09:11 23:09:11 23:09:11 23:10:24 23:10:48 23:11:27 23:12:11 23:12:11 23:12:11 23:12:13 23:12:41 23:14:15 23:14:16 23:14:18 23:15:22 23:15:31 23:15:31 23:16:14 23:16:14 23:16:14 23:16:14 23:16:14 23:16:14 23:16:14 23:16:14 23:16:14 23:16:14 23:16:14 23:16:14 23:16:14 23:16:14 23:16:14 23:16:14 23:16:14 23:16:14 23:16:11 23:18:11 23:18:11 23:18:11 23:18:11 23:18:11 23:18:11 23:18:13 23:18:13 23:18:13 23:18:14 23:18:14 23:18:14 23:18:14	3455 720 720 720 720 720 721 3450 3450 3450 3450 2315 2654 781 781 781 781 3455 3455 3411 3454 2662 3459 2316 3113 3K91 2652 2651 4914 31T7 3115 2313	Unit Backed up Enroute 2nd Loc Available Reassign Nesponse Available UserAction UserAction UserAction On Scene UserAction On Scene UserAction UserAction On Scene UserAction On Scene UserAction On Scene UserAction On Scene UserAction In UserAction On Scene UserAction On Scene UserAction In Secne UserAction UserAction In Secne UserAction In UserAction In Secne UserA	N 20th St N 20th St GARDENIN GARDEN ST GARDENIN GARDEN ST N 20th St 19THIN 19TH ST N 20th St S	MOTEL). MoTELI. Backed up with 4116 Incident ID = 5181080 Unit Cleared From Incident 23-U237393 ReAssign Reason: CANP - Cancel/Clear ReAssign Reason: CANP - Cancel/Clear Unit Cleared From Incident 23-U237393 User clicked Exit/Save User clicked Exit/Save User clicked Exit/Save I 20th St; Response Number: VAL323-0136301; Responding From = 19THIN 19TH ST. User clicked Exit/Save IN 20th St; Response Number: VAL323-0136302; From Sector GC to VALLEY Responding From Backed up with 781 User clicked Exit/Save Active incident marked as late [Timer] Reset System Timer [Reset Reason] Default [Next Late Check Time] 7/26/2023 23:28:10 [Timer] Reset System Timer [Reset Reason] Default [Next Late Check Time] 7/26/2023 32:28:10 [Timer] Reset System Timer [Reset Reason] Default [Next Late Check Time] 7/26/2023 32:28:10 [Timer] Reset System Timer [Reset Reason] Default [Next Late Check Time] 7/26/2023 32:28:10 [Timer] Reset System Timer [Reset Reason] Default [Next Late Check Time] 7/26/2023 32:28:10 [Timer] Reset System Timer [Reset Reason] Default [Next Late Check Time] 7/26/2023 32:28:10 [Timer] Reset System Timer [Reset Reason] Default [Next Late Check Time] 7/26/2023 23:28:10 [Timer] Reset System Timer [Reset Reason] Default [Next Late Check Time] 7/26/2023 23:28:10 [Timer] Reset System Timer [Reset Reason] Default [Next Late Check Time] 7/26/2023 23:28:10 [Timer] Reset System Timer [Reset Reason] Default [Next Late Check Time] 7/26/2023 23:28:10 [Timer] Reset System Timer [Reset Reason] Default [Next Late Check Time] 7/26/2023 23:28:10 [Timer] Reset System Timer [Reset Reason] Default [Next Late Check Time] 7/26/2023 23:28:10 [Timer] Reset System Timer [Reset Reason] Default [Next Late Check Time] 7/26/2023 23:28:10 [Timer] Reset System Timer [Reset Reason] Default [Next	SO6249 720 SO5137 SO5137 SO5137 SO5137 SO5137 SO5137 SO5325 SO5847 3450 3450 SO6249 2315 SO58249 SO6249 SO6249 SO6249 SO6249 SO6249 SO6249 SO6249 SO6229
7/26/2023 7/26/2023	23:07:07 23:07:14 23:09:11 23:09:11 23:09:11 23:09:11 23:10:24 23:10:48 23:11:27 23:12:11 23:12:11 23:12:11 23:12:13 23:12:41 23:14:15 23:14:18 23:14:18 23:15:22 23:15:31 23:15:31 23:16:14 23:16:11 23:18:11 23:18:11 23:18:11 23:18:11 23:18:11 23:18:13 23:18:13 23:18:13 23:18:14 23:18:14 23:18:14 23:18:15 23:18:15	3455 720 720 720 720 720 720 721 3450 3450 3450 3450 2315 2654 781 781 781 3455 3455 3111 3454 2662 3459 2316 3113 3K91 2652 2651 4914 31T7 3115 2313 2317	Unit Backed up Enroute 2nd Loc Available Reassign Nesponse Available UserAction UserAction UserAction UserAction On Scene UserAction UserAction On Scene UserAction UserAction On Scene UserAction On Scene UserAction On Scene UserAction Ispatched Update Sector Enroute Unit Backed up UserAction Incident Late Reset System Timer	N 20th St N 20th St GARDENIN GARDEN ST GARDENIN GARDEN ST N 20th St S	MOTEL]. MOT	SO6249 720 SO5137 SO5137 SO5137 SO5137 SO5137 SO5137 SO5325 SO5347 3450 3450 SO6249 2315 SO6249 SO6249 SO6249 SO6249 SO6229
7/26/2023 7/26/2023	23:07:07 23:07:14 23:09:11 23:09:11 23:09:11 23:09:11 23:10:24 23:10:24 23:10:24 23:10:24 23:11:27 23:12:11 23:12:13 23:12:11 23:12:13 23:12:41 23:14:15 23:14:15 23:14:15 23:14:16 23:16:14 23:18:11 23:18:11 23:18:11 23:18:11 23:18:11 23:18:11 23:18:11 23:18:12 23:18:13 23:18:13 23:18:14 23:18:14 23:18:14 23:18:14 23:18:15 23:18:15 23:18:15	3455 720 720 720 720 720 720 721 3450 3450 3450 2315 2654 781 781 781 3455 34111 3454 2662 3459 2316 3113 3K91 2652 2651 4914 31T7 3115 2313 2317 2119	Unit Backed up Enroute 2nd Loc Available Reassign Nehicle Reassign Response Available UserAction Dispatched Enroute On Scene UserAction On Scene UserAction UserAction On Scene UserAction On Scene UserAction On Scene UserAction On Scene UserAction Ispatched Unit Backed up UserAction Incident Late Reset System Timer	N 20th St N 20th St GARDENIN GARDEN ST GARDENIN GARDEN ST N 20th St 19THIN 19TH ST N 20th St ELLISIW ELLIS AVE ELLISIW ELLIS AVE ELLISIW ELLIS AVE ELLISIW ELLIS AVE STATEW STATE ST 19THIN 19TH ST ELLISIW ELLIS AVE STATEW STATE ST U20THIN 20TH ST ELLISIW ELLIS AVE STATEW STATE ST 18THIN 20TH ST ELLISIW ELLIS AVE WASHINGTONIW WASHINGTON ST 18THIW RESSEGUIE ST 21STN 21ST ST 19THIN 19TH ST 19THIN 19TH ST 19THIN 19TH ST 19THIN 19TH ST	MOTEL]. MoT	SO6249 720 SO5137 SO5137 SO5137 SO5137 SO5137 SO5137 SO5325 SO6347 3450 3450 SO6249 SO6249 SO6249 SO6249 SO6249 SO6229
7/26/2023 7/26/2023	23:07:07 23:07:14 23:09:11 23:09:11 23:09:11 23:09:11 23:10:24 23:10:48 23:11:27 23:12:11 23:12:11 23:12:11 23:12:13 23:12:41 23:14:15 23:14:18 23:14:18 23:15:22 23:15:31 23:15:31 23:16:14 23:16:11 23:18:11 23:18:11 23:18:11 23:18:11 23:18:11 23:18:13 23:18:13 23:18:13 23:18:14 23:18:14 23:18:14 23:18:15 23:18:15	3455 720 720 720 720 720 720 721 3450 3450 3450 3450 2315 2654 781 781 781 3455 3455 3111 3454 2662 3459 2316 3113 3K91 2652 2651 4914 31T7 3115 2313 2317	Unit Backed up Enroute 2nd Loc Available Reassign Nesponse Available UserAction UserAction UserAction UserAction On Scene UserAction UserAction On Scene UserAction UserAction On Scene UserAction On Scene UserAction On Scene UserAction Ispatched Update Sector Enroute Unit Backed up UserAction Incident Late Reset System Timer	N 20th St N 20th St GARDENIN GARDEN ST GARDENIN GARDEN ST N 20th St S	MOTEL). MoTEL). Backed up with 4116 Incident ID = 5181080 Unit Cleared From Incident 23-0237393 ReAssign Reason: CANP - Cancel/Clear ReAssign Reason: CANP - Cancel/Clear Unit Cleared From Incident 23-0237393 User clicked Exit/Save User clicked Exit/Save IN 20th St; Response Number: VAL323-0136301; Responding From = 19TH\N 19TH ST. User clicked Exit/Save IN 20th St; Response Number: VAL323-0136302; From Sector GC to VALLEY Responding From = 100	SO6249 720 SO5137 SO5137 SO5137 SO5137 SO5137 SO5137 SO5325 SO5347 3450 3450 SO6249 2315 SO6249 SO6249 SO6249 SO6249 SO6229

4/4/24, 10:18	3 AM		!	Inform Browser : - Rep	oorts - Incident Report	
7/26/2023	23:18:16	4615	Reset System Timer	RESSEGUIE\W RESSEGUIE ST	[Timer] Reset System Timer [Reset Reason] Default [Next Late Check Time] 7/26/2023 23:28:10	SO6229
7/26/2023	23:18:16	3001	Reset System Timer	RESSEGUIE\W RESSEGUIE ST	[Timer] Reset System Timer [Reset Reason] Default [Next Late Check Time] 7/26/2023 23:28:10	SO6229
7/26/2023	23:18:16	3122	Reset System Timer	21ST\N 21ST ST	[Timer] Reset System Timer [Reset Reason] Default [Next Late Check Time] 7/26/2023 23:28:10	SO6229
7/26/2023	23:18:16	2655	Reset System Timer	ELLIS\W ELLIS AVE	[Timer] Reset System Timer [Reset Reason] Default [Next Late Check Time] 7/26/2023 23:28:10	SO6229
7/26/2023	23:18:17	4614	Reset System Timer	ELLIS\N 21ST ST	[Timer] Reset System Timer [Reset Reason] Default [Next Late Check Time] 7/26/2023 23:28:10	SO6229
7/26/2023	23:18:17	4610	Reset System Timer	RESSEGUIE\N 19TH ST	[Timer] Reset System Timer [Reset Reason] Default [Next Late Check Time] 7/26/2023 23:28:10	SO6229
7/26/2023	23:18:17	3680	Reset System Timer	19TH\N 19TH ST	[Timer] Reset System Timer [Reset Reason] Default [Next Late Check Time] 7/26/2023 23:28:10	SO6229
7/26/2023	23:18:17	3110	Reset System Timer	RESSEGUIE\W RESSEGUIE ST	[Timer] Reset System Timer [Reset Reason] Default [Next Late Check Time] 7/26/2023 23:28:10	SO6229
7/26/2023	23:18:17	3452	Reset System Timer	20TH\N 20TH ST	[Timer] Reset System Timer [Reset Reason] Default [Next Late Check Time] 7/26/2023 23:28:10	SO6229
7/26/2023	23:18:18	2311	Reset System Timer	ELLIS\W ELLIS AVE	[Timer] Reset System Timer [Reset Reason] Default [Next Late Check Time] 7/26/2023 23:28:10	SO6229
7/26/2023	23:18:18	7K92	Reset System Timer	19TH\N 19TH ST	[Timer] Reset System Timer [Reset Reason] Default [Next Late Check Time] 7/26/2023 23:28:10	SO6229
7/26/2023	23:18:18	S51	Reset System Timer	18TH\N 18TH ST	[Timer] Reset System Timer [Reset Reason] Default [Next Late Check Time] 7/26/2023 23:28:10	SO6229
7/26/2023	23:18:18	3682	Reset System Timer		[Timer] Reset System Timer [Reset Reason] Default [Next Late Check Time] 7/26/2023 23:28:10	SO6229
7/26/2023	23:18:18	3451	Reset System Timer	21ST\N 21ST ST	[Timer] Reset System Timer [Reset Reason] Default [Next Late Check Time] 7/26/2023 23:28:10	SO6229
7/26/2023	23:18:18	2650	Reset System Timer	18TH\N 18TH ST	[Timer] Reset System Timer [Reset Reason] Default [Next Late Check Time] 7/26/2023 23:28:10	SO6229
7/26/2023	23:18:18	2310	Reset System Timer	18TH\N 18TH ST	[Timer] Reset System Timer [Reset Reason] Default [Next Late Check Time] 7/26/2023 23:28:10	SO6229
7/26/2023	23:18:19	1001	Reset System Timer	N 20th St	[Timer] Reset System Timer [Reset Reason] Default [Next Late Check Time] 7/26/2023 23:28:10	SO6229
7/26/2023	23:18:19	2315	Reset System Timer	20TH\N 20TH ST	[Timer] Reset System Timer [Reset Reason] Default [Next Late Check Time] 7/26/2023 23:28:10	SO6229
7/26/2023	23:18:19	4116	Reset System Timer	5620 W FAIRVIEW AVE [TRAVELERS MOTEL]	[Timer] Reset System Timer [Reset Reason] Default [Next Late Check Time] 7/26/2023 23:28:10	SO6229
7/26/2023	23:18:19	3450	Reset System Timer	19TH\N 19TH ST	[Timer] Reset System Timer [Reset Reason] Default [Next Late Check Time] 7/26/2023 23:28:10	SO6229
7/26/2023	23:18:19	781	Reset System Timer	N Patricia Ln	[Timer] Reset System Timer [Reset Reason] Default [Next Late Check Time] 7/26/2023 23:28:10	SO6229
7/26/2023 7/26/2023	23:18:25 23:19:12		UserAction UserAction		User clicked Exit/Save User clicked Exit/Save	SO6249 SO6347
7/26/2023 7/26/2023	23:20:46 23:20:53		UserAction UserAction		User clicked Exit/Save User clicked Exit/Save	SO6249 SO5137
7/26/2023 7/26/2023	23:24:38 23:24:57		UserAction UserAction		User clicked Exit/Save User clicked Exit/Save	SO6044 SO5874
7/26/2023 7/26/2023	23:26:38 23:27:04	5117	UserAction Dispatched	W Fernwood Dr	User clicked Exit/Save N 20th St; Response Number: VAL323-0136305;	SO6347 Mobility
7/26/2023 7/26/2023	23:27:04 23:27:04	5117 5117	Update Sector Enroute	N 20th St N 20th St	From Sector CW to VALLEY Responding From = W Fernwood Dr.	Mobility Mobility
7/26/2023 7/26/2023	23:27:07 23:27:08		Read Comment Read Comment	N 20th St	Comment for Incident 080 was Marked as Read. Comment for Incident 080 was marked as read.	SO6350 SO6229
7/26/2023 7/26/2023	23:28:11 23:28:33		Incident Late UserAction	-	Active incident marked as late User clicked Exit/Save	SO6350
7/26/2023 7/26/2023	23:29:15 23:29:39		UserAction UserAction		User clicked Exit/Save User clicked Exit/Save	SO6249 SO6249
7/26/2023 7/26/2023	23:35:07 23:35:13		UserAction UserAction		User clicked Exit/Save User clicked Exit/Save	SO6228 SO6325
7/26/2023 7/26/2023	23:35:21 23:35:55	781	Read Comment On Scene	N 20th St	Comment for Incident 080 was Marked as Read.	SO6350 SO6249
7/26/2023 7/26/2023	23:35:55 23:35:57	3455	Incident Late Reset System Timer	ELLIS\W ELLIS AVE	Active incident marked as late [Timer] Reset System Timer [Reset Reason] Default [Next	SO6229
7/26/2023	23:35:57	3111	Reset System Timer	21ST\N 21ST ST	Late Check Time] 7/26/2023 23:45:57 [Timer] Reset System Timer [Reset Reason] Default [Next	SO6229
7/26/2023	23:35:57	3454	Reset System Timer	ELLIS\W ELLIS AVE	Late Check Time] 7/26/2023 23:45:57 [Timer] Reset System Timer [Reset Reason] Default [Next	SO6229
7/26/2023	23:35:57	2662	Reset System Timer	ELLIS\W ELLIS AVE	Late Check Time] 7/26/2023 23:45:57 [Timer] Reset System Timer [Reset Reason] Default [Next	SO6229
7/26/2023	23:35:57	3459	Reset System Timer	STATE\W STATE ST	Late Check Time] 7/26/2023 23:45:57 [Timer] Reset System Timer [Reset Reason] Default [Next	SO6229
7/26/2023	23:35:57	2316	Reset System Timer	19TH\N 19TH ST	Late Check Time] 7/26/2023 23:45:57 [Timer] Reset System Timer [Reset Reason] Default [Next	SO6229
7/26/2023	23:35:57	3113	Reset System Timer	18TH\N 18TH ST	Late Check Time] 7/26/2023 23:45:57 [Timer] Reset System Timer [Reset Reason] Default [Next	SO6229
7/26/2023	23:35:57	3K91	Reset System Timer	RESSEGUIE\W RESSEGUIE ST	Late Check Time] 7/26/2023 23:45:57 [Timer] Reset System Timer [Reset Reason] Default [Next	SO6229
7/26/2023	23:35:57	2652	Reset System Timer	20TH\N 20TH ST	Late Check Time] 7/26/2023 23:45:57 [Timer] Reset System Timer [Reset Reason] Default [Next	SO6229
7/26/2023	23:35:58	2651	Reset System Timer	ELLIS\W ELLIS AVE	Late Check Time] 7/26/2023 23:45:57 [Timer] Reset System Timer [Reset Reason] Default [Next	SO6229
7/26/2023	23:35:58	4914	Reset System Timer	WASHINGTON\W WASHINGTON		SO6229
7/26/2023	23:35:58	31T7	Reset System Timer	18TH\W RESSEGUIE ST	Late Check Time] 7/26/2023 23:45:57 [Timer] Reset System Timer [Reset Reason] Default [Next	SO6229
7/26/2023	23:35:58	3115	Reset System Timer	21ST\N 21ST ST	Late Check Time] 7/26/2023 23:45:57 [Timer] Reset System Timer [Reset Reason] Default [Next Late Check Time] 7/26/2023 23:45:57	SO6229
7/26/2023	23:35:58	2313	Reset System Timer	19TH\N 19TH ST	Late Check Timej 7/26/2023 23:45:57 [Timer] Reset System Timer [Reset Reason] Default [Next Late Check Time] 7/26/2023 23:45:57	SO6229
7/26/2023	23:35:58	2317	Reset System Timer	19TH\N 19TH ST	[Timer] Reset System Timer [Reset Reason] Default [Next Late Check Time] 7/26/2023 23:45:57	SO6229
7/26/2023	23:35:58	2119	Reset System Timer	ELLIS\W ELLIS AVE	[Timer] Reset System Timer [Reset Reason] Default [Next Late Check Time] 7/26/2023 23:45:57	SO6229
7/26/2023	23:35:58	2654	Reset System Timer	RESSEGUIE\W RESSEGUIE ST	[Timer] Reset System Timer [Reset Reason] Default [Next Late Check Time] 7/26/2023 23:45:57	SO6229
7/26/2023	23:35:58	4615	Reset System Timer	RESSEGUIE\W RESSEGUIE ST	[Timer] Reset System Timer [Reset Reason] Default [Next Late Check Time] 7/26/2023 23:45:57	SO6229
7/26/2023	23:35:58	3001	Reset System Timer	RESSEGUIE\W RESSEGUIE ST	[Timer] Reset System Timer [Reset Reason] Default [Next Late Check Time] 7/26/2023 23:45:57	SO6229
7/26/2023	23:35:58	3122	Reset System Timer	21ST\N 21ST ST	[Timer] Reset System Timer [Reset Reason] Default [Next Late Check Time] 7/26/2023 23:45:57	SO6229
7/26/2023	23:35:58	2655	Reset System Timer	RESSEGUIE\W RESSEGUIE ST	[Timer] Reset System Timer [Reset Reason] Default [Next Late Check Time] 7/26/2023 23:45:57	SO6229
7/26/2023	23:35:58	4614	Reset System Timer	ELLIS\N 21ST ST	[Timer] Reset System Timer [Reset Reason] Default [Next Late Check Time] 7/26/2023 23:45:57	SO6229
7/26/2023	23:35:58	4610	Reset System Timer	RESSEGUIE\N 19TH ST	[Timer] Reset System Timer [Reset Reason] Default [Next Late Check Time] 7/26/2023 23:45:57	SO6229
7/26/2023	23:35:58	3680	Reset System Timer	19TH\N 19TH ST	[Timer] Reset System Timer [Reset Reason] Default [Next Late Check Time] 7/26/2023 23:45:57	SO6229
7/26/2023	23:35:58	3110	Reset System Timer	RESSEGUIE\W RESSEGUIE ST	[Timer] Reset System Timer [Reset Reason] Default [Next Late Check Time] 7/26/2023 23:45:57	SO6229
7/26/2023	23:35:58	3452	Reset System Timer	20TH\N 20TH ST	[Timer] Reset System Timer [Reset Reason] Default [Next Late Check Time] 7/26/2023 23:45:57	SO6229
7/26/2023	23:35:59	2311	Reset System Timer	ELLIS\W ELLIS AVE	[Timer] Reset System Timer [Reset Reason] Default [Next Late Check Time] 7/26/2023 23:45:57	SO6229
7/26/2023	23:35:59	7K92	Reset System Timer	STATE\W STATE ST	[Timer] Reset System Timer [Reset Reason] Default [Next Late Check Time] 7/26/2023 23:45:57	SO6229
7/26/2023	23:35:59	S51	Reset System Timer	18TH\N 18TH ST	[Timer] Reset System Timer [Reset Reason] Default [Next Late Check Time] 7/26/2023 23:45:57	SO6229

4/4/24, 10:1	8 AM		Info	orm Browser : - Rep	orts - Incident Report	
7/26/2023	23:35:59	3682	Reset System Timer		[Timer] Reset System Timer [Reset Reason] Default [Next Late Check Time] 7/26/2023 23:45:57	SO6229
7/26/2023	23:35:59	3451	Reset System Timer	21ST\N 21ST ST	[Timer] Reset System Timer [Reset Reason] Default [Next	SO6229
7/26/2023	23:35:59	2650	Reset System Timer	18TH\N 18TH ST	Late Check Time] 7/26/2023 23:45:57 [Timer] Reset System Timer [Reset Reason] Default [Next	SO6229
7/26/2023	23:35:59	2310	Reset System Timer	18TH\N 18TH ST	Late Check Time] 7/26/2023 23:45:57 [Timer] Reset System Timer [Reset Reason] Default [Next	SO6229
7/26/2023	23:35:59	1001	Reset System Timer	N 20th St	Late Check Time] 7/26/2023 23:45:57 [Timer] Reset System Timer [Reset Reason] Default [Next	SO6229
7/26/2023	23:35:59	2315	Reset System Timer	20TH\N 20TH ST	Late Check Time] 7/26/2023 23:45:57 [Timer] Reset System Timer [Reset Reason] Default [Next	SO6229
7/26/2023	23:35:59	4116	Reset System Timer		Late Check Time] 7/26/2023 23:45:57 [Timer] Reset System Timer [Reset Reason] Default [Next	SO6229
7/26/2023	23:35:59	3450	Reset System Timer	MOTEL] 19TH\N 19TH ST	Late Check Time] 7/26/2023 23:45:57 [Timer] Reset System Timer [Reset Reason] Default [Next	SO6229
7/26/2023	23:35:59	781	Reset System Timer	N 20th St	Late Check Time] 7/26/2023 23:45:57 [Timer] Reset System Timer [Reset Reason] Default [Next	SO6229
7/26/2023	23:36:00	5117	Reset System Timer	W Fernwood Dr	Late Check Time] 7/26/2023 23:45:57 [Timer] Reset System Timer [Reset Reason] Default [Next Late Check Time] 7/26/2023 23:45:57	SO6229
7/26/2023	23:36:18		Read Comment	N 20th St	Comment for Incident 080 was marked as read.	SO6350
7/26/2023 7/26/2023	23:36:20 23:36:25	7K92	UserAction UserAction	CTATEWAY CTATE CT	User clicked Exit/Save User clicked Exit/Save	SO6350 SO6249
7/26/2023	23:36:33	7132	Requested Case Number	STATE\W STATE ST	Requested Case Number(s) issued for Incident #[23-0237393], Jurisdiction: Garden City PD. Case Number(s): GPD23-001433.	7K92
7/26/2023 7/26/2023	23:37:36 23:37:40	7K92	Available UserAction	N 20th St	Unit Cleared From Incident 23-0237393 User clicked Exit/Save	7K92 SO6347
7/26/2023 7/26/2023 7/26/2023	23:40:34 23:40:34	2324	Dispatched Update Sector	GRAND\W GRAND AVE N 20th St	N 20th St; Response Number: VAL323-0136310;	2324 2324
7/26/2023	23:40:34	2324 2324	Enroute	N 20th St	Responding From = GRAND\W GRAND AVE.	2324
7/26/2023 7/26/2023	23:40:38 23:41:41		UserAction Supplemental Information	N 20th St	User clicked Exit/Save Supplemental Vehicle record 1120438 was added for license plate	SO5137 SO6229
7/26/2023 7/26/2023	23:41:42 23:41:42		License Plate [Query]	N 20th St N 20th St	PL - Venicie Plate	SO6229 SO6229
7/26/2023 7/26/2023	23:41:56	2324	Available	N 20th St	Unit Cleared From Incident 23-023/393	SO6350
7/26/2023	23:42:57 23:42:57		Supplemental Information License Plate	N 20th St	plate	SO6229 SO6229
7/26/2023	23:42:57	0055	[Query]	<u> </u>	Plate Number has been added. PL - Vehicle Plate Inquiry .	SO6229
7/26/2023 7/26/2023	23:44:43 23:45:36	2655 3450	On Scene Arrived 2nd Loc	N 20th St ALBERTSONS 1650 W STATE	Incident ID = 5181080, 1650 W STATE ST 43624617,	2655 SO6229
7/26/2023	23:45:36	3001	Arrived 2nd Loc	ALBERTSONS 1650 W STATE	116209628, Incident ID = 5181080, 1650 W STATE ST 43624617,	SO6229
7/26/2023	23:45:57	2455	Incident Late	ELLIOW ELLIO AVE	116209628, Active incident marked as late	000000
7/26/2023	23:47:52	3455	Reset System Timer	ELLIS\W ELLIS AVE	[Timer] Reset System Timer [Reset Reason] Default [Next Late Check Time] 7/26/2023 23:57:52	SO6229
7/26/2023	23:47:52	3111	Reset System Timer	21ST\N 21ST ST	[Timer] Reset System Timer [Reset Reason] Default [Next Late Check Time] 7/26/2023 23:57:52	SO6229
7/26/2023	23:47:52	3454	Reset System Timer	ELLIS\W ELLIS AVE	[Timer] Reset System Timer [Reset Reason] Default [Next Late Check Time] 7/26/2023 23:57:52	SO6229
7/26/2023	23:47:52	2662	Reset System Timer	ELLIS\W ELLIS AVE	[Timer] Reset System Timer [Reset Reason] Default [Next Late Check Time] 7/26/2023 23:57:52	SO6229
7/26/2023	23:47:52	3459 2316	Reset System Timer	STATE\W STATE ST	[Timer] Reset System Timer [Reset Reason] Default [Next Late Check Time] 7/26/2023 23:57:52	SO6229
7/26/2023 7/26/2023	23:47:52 23:47:53	3113	Reset System Timer	19TH\N 19TH ST 18TH\N 18TH ST	[Timer] Reset System Timer [Reset Reason] Default [Next Late Check Time] 7/26/2023 23:57:52	SO6229 SO6229
7/26/2023	23:47:53	3113 3K91	Reset System Timer		[Timer] Reset System Timer [Reset Reason] Default [Next Late Check Time] 7/26/2023 23:57:52 [Timer] Reset System Timer [Reset Reason] Default [Next	SO6229
7/26/2023	23:47:53	2652	Reset System Timer	20TH\N 20TH ST	Timer Reset System Timer Reset Reason Default [Next] Late Check Time] 7/26/2023 23:57:52 [Timer] Reset System Timer [Reset Reason] Default [Next]	SO6229
7/26/2023	23:47:53	2651	Reset System Timer Reset System Timer	ELLIS\W ELLIS AVE	Late Check Time] 7/26/2023 23:57:52 [Timer] Reset System Timer [Reset Reason] Default [Next	SO6229
7/26/2023	23:47:53	4914	Reset System Timer		Late Check Time] 7/26/2023 23:57:52 [Timer] Reset System Timer [Reset Reason] Default [Next	SO6229
7/26/2023	23:47:53	31T7	Reset System Timer	18TH\W RESSEGUIE ST	Late Check Time] 7/26/2023 23:57:52 [Timer] Reset System Timer [Reset Reason] Default [Next	SO6229
7/26/2023	23:47:53	3117	Reset System Timer	21ST\N 21ST ST	Late Check Time] 7/26/2023 23:57:52 [Timer] Reset System Timer [Reset Reason] Default [Next	SO6229
7/26/2023	23:47:53	2313	Reset System Timer	19TH\N 19TH ST	Late Check Time] 7/26/2023 23:57:52 [Timer] Reset System Timer [Reset Reason] Default [Next	SO6229
7/26/2023	23:47:53	2317	Reset System Timer	19TH\N 19TH ST	Late Check Time] 7/26/2023 23:57:52 [Timer] Reset System Timer [Reset Reason] Default [Next	SO6229
7/26/2023	23:47:53	2119	Reset System Timer	MAIN\W MAIN ST	Late Check Time] 7/26/2023 23:57:52 [Timer] Reset System Timer [Reset Reason] Default [Next	SO6229
7/26/2023	23:47:53	2654	Reset System Timer		Late Check Time] 7/26/2023 23:57:52 [Timer] Reset System Timer [Reset Reason] Default [Next	SO6229
7/26/2023	23:47:53	4615	Reset System Timer		Late Check Time] 7/26/2023 23:57:52 [Timer] Reset System Timer [Reset Reason] Default [Next	SO6229
7/26/2023	23:47:53	3001	Reset System Timer		Late Check Time] 7/26/2023 23:57:52 [Timer] Reset System Timer [Reset Reason] Default [Next	SO6229
7/26/2023	23:47:53	3122	Reset System Timer	21ST\N 21ST ST	Late Check Time] 7/26/2023 23:57:52 [Timer] Reset System Timer [Reset Reason] Default [Next	SO6229
7/26/2023	23:47:53	2655	Reset System Timer		Late Check Time] 7/26/2023 23:57:52 [Timer] Reset System Timer [Reset Reason] Default [Next	SO6229
7/26/2023	23:47:53	4614	Reset System Timer	ELLIS\N 21ST ST	Late Check Time] 7/26/2023 23:57:52 [Timer] Reset System Timer [Reset Reason] Default [Next	SO6229
7/26/2023	23:47:54	4610	Reset System Timer	RESSEGUIE\N 19TH ST	Late Check Time] 7/26/2023 23:57:52 [Timer] Reset System Timer [Reset Reason] Default [Next	SO6229
7/26/2023	23:47:54	3680	Reset System Timer	19TH\N 19TH ST	Late Check Time] 7/26/2023 23:57:52 [Timer] Reset System Timer [Reset Reason] Default [Next	SO6229
7/26/2023	23:47:54	3110	Reset System Timer		Late Check Time] 7/26/2023 23:57:52 [Timer] Reset System Timer [Reset Reason] Default [Next	SO6229
7/26/2023	23:47:54	3452	Reset System Timer	20TH\N 20TH ST	Late Check Time] 7/26/2023 23:57:52 [Timer] Reset System Timer [Reset Reason] Default [Next	SO6229
7/26/2023	23:47:54	2311	Reset System Timer	ELLIS\W ELLIS AVE	Late Check Time] 7/26/2023 23:57:52 [Timer] Reset System Timer [Reset Reason] Default [Next	SO6229
7/26/2023	23:47:54	S51	Reset System Timer	18TH\N 18TH ST	Late Check Time] 7/26/2023 23:57:52 [Timer] Reset System Timer [Reset Reason] Default [Next	SO6229
7/26/2023	23:47:54	3682	Reset System Timer	•	Late Check Time] 7/26/2023 23:57:52 [Timer] Reset System Timer [Reset Reason] Default [Next	SO6229
7/26/2023	23:47:54	3451	Reset System Timer	ELLIS\W ELLIS AVE	Late Check Time] 7/26/2023 23:57:52 [Timer] Reset System Timer [Reset Reason] Default [Next	SO6229
7/26/2023	23:47:54	2650	Reset System Timer	18TH\N 18TH ST	Late Check Time] 7/26/2023 23:57:52 [Timer] Reset System Timer [Reset Reason] Default [Next	SO6229
7/26/2023	23:47:54	2310	Reset System Timer	18TH\N 18TH ST	Late Check Time] 7/26/2023 23:57:52 [Timer] Reset System Timer [Reset Reason] Default [Next	SO6229
7/26/2023	23:47:54	1001	Reset System Timer	N 20th St	Late Check Time] 7/26/2023 23:57:52 [Timer] Reset System Timer [Reset Reason] Default [Next	SO6229
7/26/2023	23:47:54	2315	Reset System Timer	20TH\N 20TH ST	Late Check Time] 7/26/2023 23:57:52 [Timer] Reset System Timer [Reset Reason] Default [Next	SO6229
7/26/2023	23:47:54	4116	Reset System Timer	5620 W FAIRVIEW AVE [TRAVELERS	Late Check Time] 7/26/2023 23:57:52 [Timer] Reset System Timer [Reset Reason] Default [Next	SO6229
7/26/2023	23:47:54	3450	Reset System Timer	MOTEL] 19TH\N 19TH ST	Late Check Time] 7/26/2023 23:57:52 [Timer] Reset System Timer [Reset Reason] Default [Next	SO6229
	**		, -	•	Late Check Time] 7/26/2023 23:57:52	

4/4/24, 1	0:18 AM		Info	rm Browser : - Rep	orts - Incident Report	
7/26/2023	23:47:54	781	Reset System Timer	N 20th St	[Timer] Reset System Timer [Reset Reason] Default [Next	SO6229
7/26/2023	23:47:55	5117	Reset System Timer	W Fernwood Dr	Late Check Time] 7/26/2023 23:57:52 [Timer] Reset System Timer [Reset Reason] Default [Next	SO6229
7/26/2023	23:48:06		UserAction	_	Late Check Time] 7/26/2023 23:57:52 User clicked Exit/Save	SO6171
7/26/2023 7/26/2023	23:48:13 23:49:02	2119	Available UserAction	N 20th St	Unit Cleared From Incident 23-0237393 User clicked Exit/Save	2119 SO6347
7/26/2023 7/26/2023	23:50:53 23:51:47		UserAction UserAction		User clicked Exit/Save User clicked Exit/Save	SO6171 SO6171
7/26/2023 7/26/2023	23:54:43 23:55:36	3K94	UserAction Dispatched	USTICK\E USTICK RD	User clicked Exit/Save N 20th St; Response Number: VAL323-0136329;	SO5960 3K94
7/26/2023	23:55:36	3K94	Update Sector	N 20th St	From Sector CW to VALLEY	3K94
7/26/2023 7/26/2023	23:55:36 23:56:35	3K94	Enroute Read Comment		Responding From = USTICK\E USTICK RD. Comment for Incident 080 was Marked as Read.	3K94 SO6350
7/26/2023 7/26/2023	23:57:17 23:57:53		UserAction Incident Late		User clicked Exit/Save Active incident marked as late	SO6350
7/26/2023 7/26/2023	23:58:44 23:59:08	3455	UserAction Reset System Timer	ELLIS\W ELLIS AVE	User clicked Exit/Save [Timer] Reset System Timer [Reset Reason] Default [Next	SO6171 SO6229
7/26/2023	23:59:08	3111	Reset System Timer	21ST\N 21ST ST	Late Check Time] 7/27/2023 00:09:08 [Timer] Reset System Timer [Reset Reason] Default [Next	SO6229
7/26/2023	23:59:08	3454	Reset System Timer	ELLIS\W ELLIS AVE	Late Check Time] 7/27/2023 00:09:08 [Timer] Reset System Timer [Reset Reason] Default [Next	SO6229
7/26/2023	23:59:08	2662	Reset System Timer	ELLIS\W ELLIS AVE	Late Check Time] 7/27/2023 00:09:08 [Timer] Reset System Timer [Reset Reason] Default [Next	SO6229
7/26/2023	23:59:08	3459	Reset System Timer		Late Check Time] 7/27/2023 00:09:08 [Timer] Reset System Timer [Reset Reason] Default [Next	SO6229
			·	STATE\W STATE ST	Late Check Time] 7/27/2023 00:09:08	
7/26/2023	23:59:08	2316	Reset System Timer	19TH\N 19TH ST	[Timer] Reset System Timer [Reset Reason] Default [Next Late Check Time] 7/27/2023 00:09:08	SO6229
7/26/2023	23:59:08	3113	Reset System Timer	18TH\N 18TH ST	[Timer] Reset System Timer [Reset Reason] Default [Next Late Check Time] 7/27/2023 00:09:08	SO6229
7/26/2023	23:59:08	3K91	Reset System Timer		[Timer] Reset System Timer [Reset Reason] Default [Next Late Check Time] 7/27/2023 00:09:08	SO6229
7/26/2023	23:59:08	2652	Reset System Timer	20TH\N 20TH ST	[Timer] Reset System Timer [Reset Reason] Default [Next Late Check Time] 7/27/2023 00:09:08	SO6229
7/26/2023	23:59:08	2651	Reset System Timer	ELLIS\W ELLIS AVE	[Timer] Reset System Timer [Reset Reason] Default [Next Late Check Time] 7/27/2023 00:09:08	SO6229
7/26/2023	23:59:08	4914	Reset System Timer	WASHINGTON\W WASHINGTON	[Timer] Reset System Timer [Reset Reason] Default [Next Late Check Time] 7/27/2023 00:09:08	SO6229
7/26/2023	23:59:08	31T7	Reset System Timer	18TH\W RESSEGUIE ST	[Timer] Reset System Timer [Reset Reason] Default [Next	SO6229
7/26/2023	23:59:08	3115	Reset System Timer	21ST\N 21ST ST	Late Check Time] 7/27/2023 00:09:08 [Timer] Reset System Timer [Reset Reason] Default [Next	SO6229
7/26/2023	23:59:08	2313	Reset System Timer	19TH\N 19TH ST	Late Check Time] 7/27/2023 00:09:08 [Timer] Reset System Timer [Reset Reason] Default [Next	SO6229
7/26/2023	23:59:08	2317	Reset System Timer	19TH\N 19TH ST	Late Check Time] 7/27/2023 00:09:08 [Timer] Reset System Timer [Reset Reason] Default [Next	SO6229
7/26/2023	23:59:08	2654	Reset System Timer		Late Check Time] 7/27/2023 00:09:08 [Timer] Reset System Timer [Reset Reason] Default [Next	SO6229
7/26/2023	23:59:08	4615	Reset System Timer		Late Check Time] 7/27/2023 00:09:08 [Timer] Reset System Timer [Reset Reason] Default [Next	SO6229
		3001			Late Check Time] 7/27/2023 00:09:08	SO6229
7/26/2023	23:59:09		Reset System Timer	17TH\N 17TH ST	[Timer] Reset System Timer [Reset Reason] Default [Next Late Check Time] 7/27/2023 00:09:08	
7/26/2023	23:59:09	3122	Reset System Timer	21ST\N 21ST ST	[Timer] Reset System Timer [Reset Reason] Default [Next Late Check Time] 7/27/2023 00:09:08	SO6229
7/26/2023	23:59:09	2655	Reset System Timer	RESSEGUIE\W RESSEGUIE ST	[Timer] Reset System Timer [Reset Reason] Default [Next Late Check Time] 7/27/2023 00:09:08	SO6229
7/26/2023	23:59:09	4614	Reset System Timer	ELLIS\N 21ST ST	[Timer] Reset System Timer [Reset Reason] Default [Next Late Check Time] 7/27/2023 00:09:08	SO6229
7/26/2023	23:59:09	4610	Reset System Timer	RESSEGUIE\W RESSEGUIE ST	[Timer] Reset System Timer [Reset Reason] Default [Next Late Check Time] 7/27/2023 00:09:08	SO6229
7/26/2023	23:59:09	3680	Reset System Timer	19TH\N 19TH ST	[Timer] Reset System Timer [Reset Reason] Default [Next Late Check Time] 7/27/2023 00:09:08	SO6229
7/26/2023	23:59:09	3110	Reset System Timer	RESSEGUIE\W RESSEGUIE ST	[Timer] Reset System Timer [Reset Reason] Default [Next Late Check Time] 7/27/2023 00:09:08	SO6229
7/26/2023	23:59:09	3452	Reset System Timer	20TH\N 20TH ST	[Timer] Reset System Timer [Reset Reason] Default [Next	SO6229
7/26/2023	23:59:09	2311	Reset System Timer	ELLIS\W ELLIS AVE	Late Check Time] 7/27/2023 00:09:08 [Timer] Reset System Timer [Reset Reason] Default [Next	SO6229
7/26/2023	23:59:09	S51	Reset System Timer	18TH\N 18TH ST	Late Check Time] 7/27/2023 00:09:08 [Timer] Reset System Timer [Reset Reason] Default [Next	SO6229
7/26/2023	23:59:09	3682	Reset System Timer	_	Late Check Time] 7/27/2023 00:09:08 [Timer] Reset System Timer [Reset Reason] Default [Next	SO6229
7/26/2023	23:59:09	3451	Reset System Timer	20TH\N 20TH ST	Late Check Time] 7/27/2023 00:09:08 [Timer] Reset System Timer [Reset Reason] Default [Next	SO6229
7/26/2023	23:59:09	2650	Reset System Timer	18TH\N 18TH ST	Late Check Time] 7/27/2023 00:09:08 [Timer] Reset System Timer [Reset Reason] Default [Next	SO6229
7/26/2023	23:59:09	2310	Reset System Timer	18TH\N 18TH ST	Late Check Time] 7/27/2023 00:09:08 [Timer] Reset System Timer [Reset Reason] Default [Next	SO6229
7/26/2023	23:59:09	1001		_	Late Check Time] 7/27/2023 00:09:08 [Timer] Reset System Timer [Reset Reason] Default [Next	SO6229
			Reset System Timer	N 20th St	Late Check Time] 7/27/2023 00:09:08	
7/26/2023	23:59:09	2315	Reset System Timer	20TH\N 20TH ST	[Timer] Reset System Timer [Reset Reason] Default [Next Late Check Time] 7/27/2023 00:09:08	SO6229
7/26/2023	23:59:09	4116	Reset System Timer	MOTEL]	[Timer] Reset System Timer [Reset Reason] Default [Next Late Check Time] 7/27/2023 00:09:08	SO6229
7/26/2023	23:59:09	3450	Reset System Timer	19TH\N 19TH ST	[Timer] Reset System Timer [Reset Reason] Default [Next Late Check Time] 7/27/2023 00:09:08	SO6229
7/26/2023	23:59:09	781	Reset System Timer	N 20th St	[Timer] Reset System Timer [Reset Reason] Default [Next Late Check Time] 7/27/2023 00:09:08	SO6229
7/26/2023	23:59:09	5117	Reset System Timer	W Fernwood Dr	[Timer] Reset System Timer [Reset Reason] Default [Next Late Check Time] 7/27/2023 00:09:08	SO6229
7/26/2023	23:59:10	3K94	Reset System Timer	USTICK\W USTICK RD	[Timer] Reset System Timer [Reset Reason] Default [Next Late Check Time] 7/27/2023 00:09:08	SO6229
7/27/2023 7/27/2023	00:00:12 00:01:18		UserAction UserAction		User clicked Exit/Save User clicked Exit/Save	SO6171 SO6171
7/27/2023	00:01:46	3K94	Available	N 20th St	Unit Cleared From Incident 23-0237393	3K94
7/27/2023 7/27/2023	00:02:54 00:03:27		UserAction Supplemental Information		User clicked Exit/Save Supplemental Person record 1309667 - was added for macy	SO6350 TTMSInterface
7/27/2023	00:03:27	3001	[Query]	17TH\N 17TH ST	juker	
7/27/2023	00:03:27		Read Comment	N 20th St		
7/27/2023 7/27/2023	00:04:27 00:07:14	5117	UserAction On Scene	N 20th St		
7/27/2023 7/27/2023	00:08:10 00:08:10	9010 9010	Dispatched Update Sector	MPD DRIVEWAY\E WATERTOWER ST	N 20th St; Response Number: VAL323-0136334; From Sector COUNTY to VALLEY	SO6249 SO6249
7/27/2023	00:08:10	9010	Enroute	N 20th St	Responding From = MPD DRIVEWAY\E WATERTOWER ST.	SO6249
7/27/2023 7/27/2023	00:08:10 00:08:10	9010 3455	On Scene Unit Backed up	N 20th St ELLIS\W ELLIS AVE	Backed up with 9010	SO6249 SO6249
7/27/2023	00:08:12	9010	Requested Case Number		Requested Case Number(s) issued for Incident #[23- 0237393], Jurisdiction: Meridian PD. Case Number(s):	SO6249
7/27/2023	00:08:40	9010	Arrived 2nd Loc	N 17TH ST / W STATE ST	MPD23-004787. Incident ID = 5181080, 43624041, 116211146,	SO6249
7/27/2023 7/27/2023	00:08:51 00:09:08		UserAction Incident Late		User clicked Exit/Save Active incident marked as late	SO6249
7/27/2023 7/27/2023	00:10:36 00:10:51	3455	UserAction Reset System Timer	ELLIS\W ELLIS AVE	User clicked Exit/Save [Timer] Reset System Timer [Reset Reason] Default [Next	SO6171 SO6171
7/27/2023	00:10:51	3111	Reset System Timer	21ST\N 21ST ST	Late Check Time] 7/27/2023 00:20:50 [Timer] Reset System Timer [Reset Reason] Default [Next	SO6171
7/27/2023	00:10:51	3454	Reset System Timer	ELLIS\W ELLIS AVE	Late Check Time] 7/27/2023 00:20:50 [Timer] Reset System Timer [Reset Reason] Default [Next	SO6171
.,21,2023	30.10.01	3-10-1	10001 Oyolom Inflor	ELLISIN LLLIO/WL	Late Check Time] 7/27/2023 00:20:50	-551

4	/4/24, 10:18 <i>F</i>	AM		Infor	m Browser : Rep	orts - Incident Report	
	7/27/2023	00:10:51	2662	Reset System Timer	ELLIS\W ELLIS AVE	[Timer] Reset System Timer [Reset Reason] Default [Next	SO6171
	7/27/2023	00:10:51	3459	Reset System Timer	STATE\W STATE ST	Late Check Time] 7/27/2023 00:20:50 [Timer] Reset System Timer [Reset Reason] Default [Next	SO6171
	7/27/2023	00:10:51	2316	Reset System Timer	9TH\N 19TH ST	Late Check Time] 7/27/2023 00:20:50 [Timer] Reset System Timer [Reset Reason] Default [Next	SO6171
	7/27/2023	00:10:51	3113	Reset System Timer	8TH\N 18TH ST	Late Check Time] 7/27/2023 00:20:50 [Timer] Reset System Timer [Reset Reason] Default [Next	SO6171
	7/27/2023	00:10:51	3K91	Reset System Timer	RESSEGUIE\W RESSEGUIE ST	Late Check Time] 7/27/2023 00:20:50 [Timer] Reset System Timer [Reset Reason] Default [Next	SO6171
				•		Late Check Time] 7/27/2023 00:20:50	
	7/27/2023	00:10:51	2652	Reset System Timer	OTH\N 20TH ST	[Timer] Reset System Timer [Reset Reason] Default [Next Late Check Time] 7/27/2023 00:20:50	SO6171
	7/27/2023	00:10:51	2651	Reset System Timer	ELLIS\W ELLIS AVE	[Timer] Reset System Timer [Reset Reason] Default [Next Late Check Time] 7/27/2023 00:20:50	SO6171
	7/27/2023	00:10:51	4914	Reset System Timer		[Timer] Reset System Timer [Reset Reason] Default [Next Late Check Time] 7/27/2023 00:20:50	SO6171
	7/27/2023	00:10:51	31T7	Reset System Timer	8TH\W RESSEGUIE ST	[Timer] Reset System Timer [Reset Reason] Default [Next Late Check Time] 7/27/2023 00:20:50	SO6171
7	7/27/2023	00:10:51	3115	Reset System Timer	1ST\N 21ST ST	[Timer] Reset System Timer [Reset Reason] Default [Next Late Check Time] 7/27/2023 00:20:50	SO6171
7	7/27/2023	00:10:51	2313	Reset System Timer	9TH\N 19TH ST	[Timer] Reset System Timer [Reset Reason] Default [Next Late Check Time] 7/27/2023 00:20:50	SO6171
7	7/27/2023	00:10:51	2317	Reset System Timer	9TH\N 19TH ST	[Timer] Reset System Timer [Reset Reason] Default [Next Late Check Time] 7/27/2023 00:20:50	SO6171
7	7/27/2023	00:10:51	2654	Reset System Timer	RESSEGUIE\W RESSEGUIE ST	[Timer] Reset System Timer [Reset Reason] Default [Next Late Check Time] 7/27/2023 00:20:50	SO6171
7	7/27/2023	00:10:51	4615	Reset System Timer	RESSEGUIE\W RESSEGUIE ST	[Timer] Reset System Timer [Reset Reason] Default [Next Late Check Time] 7/27/2023 00:20:50	SO6171
7	7/27/2023	00:10:51	3001	Reset System Timer	7TH\N 17TH ST	[Timer] Reset System Timer [Reset Reason] Default [Next Late Check Time] 7/27/2023 00:20:50	SO6171
7	7/27/2023	00:10:51	3122	Reset System Timer	1ST\N 21ST ST	[Timer] Reset System Timer [Reset Reason] Default [Next	SO6171
7	7/27/2023	00:10:51	2655	Reset System Timer	RESSEGUIE\W RESSEGUIE ST	Late Check Time] 7/27/2023 00:20:50 [Timer] Reset System Timer [Reset Reason] Default [Next	SO6171
7	7/27/2023	00:10:51	4614	Reset System Timer	ELLIS\N 21ST ST	Late Check Time] 7/27/2023 00:20:50 [Timer] Reset System Timer [Reset Reason] Default [Next	SO6171
7	7/27/2023	00:10:52	4610	Reset System Timer	RESSEGUIE\W RESSEGUIE ST	Late Check Time] 7/27/2023 00:20:50 [Timer] Reset System Timer [Reset Reason] Default [Next	SO6171
7	7/27/2023	00:10:52	3680	Reset System Timer	9TH\N 19TH ST	Late Check Time] 7/27/2023 00:20:50 [Timer] Reset System Timer [Reset Reason] Default [Next	SO6171
7	7/27/2023	00:10:52	3110	Reset System Timer	RESSEGUIE\W RESSEGUIE ST	Late Check Time] 7/27/2023 00:20:50 [Timer] Reset System Timer [Reset Reason] Default [Next	SO6171
7	7/27/2023	00:10:52	3452	Reset System Timer	0TH\N 20TH ST	Late Check Time] 7/27/2023 00:20:50 [Timer] Reset System Timer [Reset Reason] Default [Next	SO6171
7	7/27/2023	00:10:52	2311	Reset System Timer	ELLIS\W ELLIS AVE	Late Check Time] 7/27/2023 00:20:50 [Timer] Reset System Timer [Reset Reason] Default [Next	SO6171
	7/27/2023	00:10:52	S51	Reset System Timer	8TH\N 18TH ST	Late Check Time] 7/27/2023 00:20:50 [Timer] Reset System Timer [Reset Reason] Default [Next	SO6171
	7/27/2023	00:10:52	3682	Reset System Timer		Late Check Time] 7/27/2023 00:20:50 [Timer] Reset System Timer [Reset Reason] Default [Next	SO6171
	7/27/2023	00:10:52	3451	Reset System Timer	20TH\N 20TH ST	Late Check Time] 7/27/2023 00:20:50 [Timer] Reset System Timer [Reset Reason] Default [Next	SO6171
	7/27/2023	00:10:52	2650	Reset System Timer	18TH\N 18TH ST	Late Check Time] 7/27/2023 00:20:50 [Timer] Reset System Timer [Reset Reason] Default [Next	SO6171
				•		Late Check Time] 7/27/2023 00:20:50	
	7/27/2023	00:10:52	2310	Reset System Timer	RESSEGUIE\W RESSEGUIE ST	[Timer] Reset System Timer [Reset Reason] Default [Next Late Check Time] 7/27/2023 00:20:50	SO6171
	7/27/2023	00:10:52	1001	Reset System Timer	N 20th St	[Timer] Reset System Timer [Reset Reason] Default [Next Late Check Time] 7/27/2023 00:20:50	SO6171
	7/27/2023	00:10:52	2315	Reset System Timer	20TH\N 20TH ST	[Timer] Reset System Timer [Reset Reason] Default [Next Late Check Time] 7/27/2023 00:20:50	SO6171
	7/27/2023	00:10:52	4116	Reset System Timer	5620 W FAIRVIEW AVE [TRAVELERS MOTEL]	[Timer] Reset System Timer [Reset Reason] Default [Next Late Check Time] 7/27/2023 00:20:50	SO6171
	7/27/2023	00:10:52	3450	Reset System Timer	19TH\N 19TH ST	[Timer] Reset System Timer [Reset Reason] Default [Next Late Check Time] 7/27/2023 00:20:50	SO6171
7	7/27/2023	00:10:52	781	Reset System Timer	N 20th St	[Timer] Reset System Timer [Reset Reason] Default [Next Late Check Time] 7/27/2023 00:20:50	SO6171
7	7/27/2023	00:10:52	5117	Reset System Timer	N 20th St	[Timer] Reset System Timer [Reset Reason] Default [Next Late Check Time] 7/27/2023 00:20:50	SO6171
7	7/27/2023	00:10:52	9010	Reset System Timer	N 17TH ST / W STATE ST	[Timer] Reset System Timer [Reset Reason] Default [Next Late Check Time] 7/27/2023 00:20:50	SO6171
	7/27/2023 7/27/2023	00:11:44 00:12:03		UserAction UserAction		User clicked Exit/Save User clicked Exit/Save	SO6171 SO6171
7	7/27/2023 7/27/2023	00:15:50 00:17:49		UserAction UserAction		User clicked Exit/Save User clicked Exit/Save	SO5960
7	7/27/2023 7/27/2023	00:18:13 00:18:13	720 720	Dispatched Update Sector	STATE\W STATE ST N 20th St	N 20th St; Response Number: VAL323-0136338; From Sector GC to VALLEY	720 720
7	7/27/2023 7/27/2023 7/27/2023	00:18:13 00:18:39	720 781	Enroute Enroute 2nd Loc	N 20th St	Responding From = STATE\W STATE ST.	720 SO6249
			761				
	7/27/2023 7/27/2023	00:19:02 00:19:17	781	UserAction Enroute 2nd Loc	G19	User clicked EXIVSave Incident ID = 5181080, 43644398,	SO6249 SO6249
	7/27/2023	00:20:32	2662	Enroute 2nd Loc		116263954, Incident ID = , , ,	2662
7	7/27/2023 7/27/2023	00:20:51 00:21:13		Incident Late UserAction		Active incident marked as late User clicked Exit/Save	SO6171
	7/27/2023	00:21:53	3455	Reset System Timer	ELLIS\W ELLIS AVE	[Timer] Reset System Timer [Reset Reason] Default [Next Late Check Time] 7/27/2023 00:31:53	SO6229
	7/27/2023	00:21:53	3455	Reset System Timer	ELLIS\W ELLIS AVE	[Timer] Reset System Timer [Reset Reason] Default [Next Late Check Time] 7/27/2023 00:31:53	SO6171
	7/27/2023	00:21:53	3111	Reset System Timer	21ST\N 21ST ST	[Timer] Reset System Timer [Reset Reason] Default [Next Late Check Time] 7/27/2023 00:31:53	SO6229
7	7/27/2023	00:21:53	3111	Reset System Timer	21ST\N 21ST ST	[Timer] Reset System Timer [Reset Reason] Default [Next Late Check Time] 7/27/2023 00:31:53	SO6171
7	7/27/2023	00:21:53	3454	Reset System Timer	ELLIS\W ELLIS AVE	[Timer] Reset System Timer [Reset Reason] Default [Next Late Check Time] 7/27/2023 00:31:53	SO6229
7	7/27/2023	00:21:53	3454	Reset System Timer	ELLIS\W ELLIS AVE	[Timer] Reset System Timer [Reset Reason] Default [Next Late Check Time] 7/27/2023 00:31:53	SO6171
7	7/27/2023	00:21:53	2662	Reset System Timer	STATE\W STATE ST	[Timer] Reset System Timer [Reset Reason] Default [Next Late Check Time] 7/27/2023 00:31:53	SO6229
7	7/27/2023	00:21:53	2662	Reset System Timer	STATE\W STATE ST	[Timer] Reset System Timer [Reset Reason] Default [Next	SO6171
7	7/27/2023	00:21:53	3459	Reset System Timer	STATE\W STATE ST	Late Check Time] 7/27/2023 00:31:53 [Timer] Reset System Timer [Reset Reason] Default [Next Late Check Time] 7/27/20/3 00:31:53	SO6229
7	7/27/2023	00:21:53	3459	Reset System Timer	STATE\W STATE ST	Late Check Time] 7/27/2023 00:31:53 [Timer] Reset System Timer [Reset Reason] Default [Next	SO6171
7	7/27/2023	00:21:53	2316	Reset System Timer	19TH\N 19TH ST	Late Check Time] 7/27/2023 00:31:53 [Timer] Reset System Timer [Reset Reason] Default [Next	SO6229
7	7/27/2023	00:21:53	2316	Reset System Timer	19TH\N 19TH ST	Late Check Time] 7/27/2023 00:31:53 [Timer] Reset System Timer [Reset Reason] Default [Next	SO6171
7	7/27/2023	00:21:53	3113	Reset System Timer	18TH\N 18TH ST	Late Check Time] 7/27/2023 00:31:53 [Timer] Reset System Timer [Reset Reason] Default [Next	SO6229
7	7/27/2023	00:21:53	3113	Reset System Timer	18TH\N 18TH ST	Late Check Time] 7/27/2023 00:31:53 [Timer] Reset System Timer [Reset Reason] Default [Next	SO6171
	7/27/2023	00:21:53	3K91	Reset System Timer	RESSEGUIE\W RESSEGUIE ST	Late Check Time] 7/27/2023 00:31:53 [Timer] Reset System Timer [Reset Reason] Default [Next	SO6229
	7/27/2023	00:21:53	3K91	Reset System Timer		Late Check Time] 7/27/2023 00:31:53 [Timer] Reset System Timer [Reset Reason] Default [Next	SO6171
	7/27/2023	00:21:53	2652	Reset System Timer	20TH\N 20TH ST	Late Check Time] 7/27/2023 00:31:53 [Timer] Reset System Timer [Reset Reason] Default [Next	SO6229
	7/27/2023	00:21:53	2652	Reset System Timer	20TH\N 20TH ST	Late Check Time] 7/27/2023 00:31:53 [Timer] Reset System Timer [Reset Reason] Default [Next	SO6171
	==			,		Late Check Time] 7/27/2023 00:31:53	··

4/4/24, 10:1	18 AM		J	nform Browser : - Rep	orts - Incident Report	
7/27/2023	00:21:53	2651	Reset System Timer	ELLIS\W ELLIS AVE	[Timer] Reset System Timer [Reset Reason] Default [Next	SO6229
7/27/2023	00:21:53	2651	Reset System Timer	ELLIS\W ELLIS AVE	Late Check Time] 7/27/2023 00:31:53 [Timer] Reset System Timer [Reset Reason] Default [Next	SO6171
7/27/2023	00:21:54	4914	Reset System Timer	WASHINGTON\W WASHINGTON	Late Check Time] 7/27/2023 00:31:53 [Timer] Reset System Timer [Reset Reason] Default [Next	SO6171
7/27/2023	00:21:54	4914	Reset System Timer	WASHINGTON\W WASHINGTON	Late Check Time] 7/27/2023 00:31:53 [Timer] Reset System Timer [Reset Reason] Default [Next	SO6229
7/27/2023	00:21:54	31T7	Reset System Timer	18TH\N 18TH ST	Late Check Time] 7/27/2023 00:31:53 [Timer] Reset System Timer [Reset Reason] Default [Next	SO6171
7/27/2023	00:21:54	31T7	Reset System Timer	18TH\N 18TH ST	Late Check Time] 7/27/2023 00:31:53 [Timer] Reset System Timer [Reset Reason] Default [Next	SO6229
7/27/2023	00:21:54	3115	Reset System Timer	WHITEWATER PARK\N WHITEWATER PARK BLVD	Late Check Time] 7/27/2023 00:31:53 [Timer] Reset System Timer [Reset Reason] Default [Next Late Check Time] 7/27/2023 00:31:52	SO6229
7/27/2023	00:21:54	3115	Reset System Timer	WHITEWATER PARK BLVD WHITEWATER PARK BLVD	Late Check Time] 7/27/2023 00:31:53 [Timer] Reset System Timer [Reset Reason] Default [Next Late Check Time] 7/27/2023 00:31:53	SO6171
7/27/2023	00:21:54	2313	Reset System Timer	19TH/N 19TH ST	[Timer] Reset System Timer [Reset Reason] Default [Next Late Check Time] 7/27/2023 00:31:53	SO6229
7/27/2023	00:21:54	2313	Reset System Timer	19TH\N 19TH ST	[Timer] Reset System Timer [Reset Reason] Default [Next Late Check Time] 7/27/2023 00:31:53	SO6171
7/27/2023	00:21:54	2317	Reset System Timer	19TH\N 19TH ST	[Timer] Reset System Timer [Reset Reason] Default [Next Late Check Time] 7/27/2023 00:31:53	SO6229
7/27/2023	00:21:54	2654	Reset System Timer	RESSEGUIE\W RESSEGUIE ST	[Timer] Reset System Timer [Reset Reason] Default [Next Late Check Time] 7/27/2023 00:31:53	SO6229
7/27/2023	00:21:54	2317	Reset System Timer	19TH\N 19TH ST	[Timer] Reset System Timer [Reset Reason] Default [Next Late Check Time] 7/27/2023 00:31:53	SO6171
7/27/2023	00:21:54	4615	Reset System Timer	ADA\W ADA ST	[Timer] Reset System Timer [Reset Reason] Default [Next Late Check Time] 7/27/2023 00:31:53	SO6229
7/27/2023	00:21:54	2654	Reset System Timer	RESSEGUIE\W RESSEGUIE ST	[Timer] Reset System Timer [Reset Reason] Default [Next Late Check Time] 7/27/2023 00:31:53	SO6171
7/27/2023	00:21:54	3001	Reset System Timer	17TH\N 17TH ST	[Timer] Reset System Timer [Reset Reason] Default [Next Late Check Time] 7/27/2023 00:31:53	SO6229
7/27/2023	00:21:54	4615	Reset System Timer	ADA\W ADA ST	[Timer] Reset System Timer [Reset Reason] Default [Next Late Check Time] 7/27/2023 00:31:53	SO6171
7/27/2023	00:21:54	3122	Reset System Timer	21ST\N 21ST ST	[Timer] Reset System Timer [Reset Reason] Default [Next Late Check Time] 7/27/2023 00:31:53	SO6229
7/27/2023	00:21:54	3001	Reset System Timer	17TH\N 17TH ST	[Timer] Reset System Timer [Reset Reason] Default [Next Late Check Time] 7/27/2023 00:31:53	SO6171
7/27/2023	00:21:54	2655	Reset System Timer	RESSEGUIE\W RESSEGUIE ST	[Timer] Reset System Timer [Reset Reason] Default [Next Late Check Time] 7/27/2023 00:31:53	SO6229
7/27/2023	00:21:54	3122	Reset System Timer	21ST\N 21ST ST	[Timer] Reset System Timer [Reset Reason] Default [Next Late Check Time] 7/27/2023 00:31:53	SO6171
7/27/2023	00:21:54	4614	Reset System Timer	ELLIS\N 21ST ST	[Timer] Reset System Timer [Reset Reason] Default [Next Late Check Time] 7/27/2023 00:31:53	SO6229
7/27/2023	00:21:54	2655	Reset System Timer	RESSEGUIE\W RESSEGUIE ST	[Timer] Reset System Timer [Reset Reason] Default [Next Late Check Time] 7/27/2023 00:31:53	SO6171
7/27/2023	00:21:54	4610	Reset System Timer	RESSEGUIE\W RESSEGUIE ST	[Timer] Reset System Timer [Reset Reason] Default [Next Late Check Time] 7/27/2023 00:31:53	SO6229
7/27/2023	00:21:54	4614	Reset System Timer	ELLIS\N 21ST ST	[Timer] Reset System Timer [Reset Reason] Default [Next Late Check Time] 7/27/2023 00:31:53	SO6171
7/27/2023	00:21:54	3680	Reset System Timer	19TH\N 19TH ST	[Timer] Reset System Timer [Reset Reason] Default [Next Late Check Time] 7/27/2023 00:31:53	SO6229
7/27/2023	00:21:55	4610	Reset System Timer	RESSEGUIE\W RESSEGUIE ST	[Timer] Reset System Timer [Reset Reason] Default [Next Late Check Time] 7/27/2023 00:31:53	SO6171
7/27/2023	00:21:55	3680	Reset System Timer	19TH\N 19TH ST	[Timer] Reset System Timer [Reset Reason] Default [Next Late Check Time] 7/27/2023 00:31:53	SO6171
7/27/2023	00:21:55	3110	Reset System Timer	RESSEGUIE\W RESSEGUIE ST	[Timer] Reset System Timer [Reset Reason] Default [Next Late Check Time] 7/27/2023 00:31:53	SO6229
7/27/2023	00:21:55	3452	Reset System Timer	20TH\N 20TH ST	[Timer] Reset System Timer [Reset Reason] Default [Next Late Check Time] 7/27/2023 00:31:53	SO6229
7/27/2023	00:21:55	3110	Reset System Timer	RESSEGUIE\W RESSEGUIE ST	[Timer] Reset System Timer [Reset Reason] Default [Next Late Check Time] 7/27/2023 00:31:53	SO6171
7/27/2023	00:21:55	2311	Reset System Timer	ELLIS\W ELLIS AVE	[Timer] Reset System Timer [Reset Reason] Default [Next Late Check Time] 7/27/2023 00:31:53	SO6229
7/27/2023	00:21:55	3452	Reset System Timer	20TH\N 20TH ST	[Timer] Reset System Timer [Reset Reason] Default [Next Late Check Time] 7/27/2023 00:31:53	SO6171
7/27/2023	00:21:55	S51	Reset System Timer	18TH\N 18TH ST	[Timer] Reset System Timer [Reset Reason] Default [Next Late Check Time] 7/27/2023 00:31:53	SO6229
7/27/2023	00:21:55	2311	Reset System Timer	ELLIS\W ELLIS AVE	[Timer] Reset System Timer [Reset Reason] Default [Next Late Check Time] 7/27/2023 00:31:53	SO6171
7/27/2023	00:21:55	3682	Reset System Timer		[Timer] Reset System Timer [Reset Reason] Default [Next Late Check Time] 7/27/2023 00:31:53	SO6229
7/27/2023	00:21:55	S51	Reset System Timer	18TH\N 18TH ST	[Timer] Reset System Timer [Reset Reason] Default [Next Late Check Time] 7/27/2023 00:31:53	SO6171
7/27/2023	00:21:56	3451	Reset System Timer	20TH\N 20TH ST	[Timer] Reset System Timer [Reset Reason] Default [Next Late Check Time] 7/27/2023 00:31:53	SO6229
7/27/2023	00:21:56	3682	Reset System Timer	_	[Timer] Reset System Timer [Reset Reason] Default [Next Late Check Time] 7/27/2023 00:31:53	SO6171
7/27/2023	00:21:56	2650	Reset System Timer	18TH\N 18TH ST	[Timer] Reset System Timer [Reset Reason] Default [Next Late Check Time] 7/27/2023 00:31:53	SO6229
7/27/2023	00:21:56	3451	Reset System Timer	20TH\N 20TH ST	[Timer] Reset System Timer [Reset Reason] Default [Next Late Check Time] 7/27/2023 00:31:53	SO6171
7/27/2023	00:21:56	2310	Reset System Timer	SI	[Timer] Reset System Timer [Reset Reason] Default [Next Late Check Time] 7/27/2023 00:31:53	SO6229
7/27/2023	00:21:56	2650	Reset System Timer	18TH\N 18TH ST	[Timer] Reset System Timer [Reset Reason] Default [Next Late Check Timer] 7/27/2023 00:31:53	SO6171
7/27/2023	00:21:56	1001	Reset System Timer	N 20th St	[Timer] Reset System Timer [Reset Reason] Default [Next Late Check Timer] 7/27/2023 00:31:53	SO6229
7/27/2023	00:21:56	2310	Reset System Timer	SI	[Timer] Reset System Timer [Reset Reason] Default [Next Late Check Time] 7/27/2023 00:31:53	SO6171
7/27/2023	00:21:56	2315	Reset System Timer	WHITEWATER PARK\N WHITEWATER PARK BLVD	[Timer] Reset System Timer [Reset Reason] Default [Next Late Check Time] 7/27/2023 00:31:53 [Timer] Reset System Timer [Reset Reason] Default [Next	SO6229
7/27/2023 7/27/2023	00:21:56 00:21:56	1001 4116	Reset System Timer	N 20th St 5620 W FAIRVIEW AVE [TRAVELERS	Timer Reset System Timer [Reset Reason] Default [Next Late Check Time] 7/27/2023 00:31:53 [Timer] Reset System Timer [Reset Reason] Default [Next Late Check Timer] Reset Reason] Reason] Reason [Next Late Check Timer] Reset Reason] Reason [Next Late Check Timer] Reset Reason [Next Late Check Timer] Rese	SO6171 SO6229
7/27/2023	00:21:56	2315	Reset System Timer Reset System Timer	MOTEL] WHITEWATER PARKIN	Timer] Reset System Timer [Reset Reason] Default [Next Late Check Time] 7/27/2023 00:31:53 [Timer] Reset System Timer [Reset Reason] Default [Next Late Check Timer] Reset Reason] Reason] Reset Reason] Reset Reason] Reset Re	SO6229 SO6171
7/27/2023	00:21:56	3450	Reset System Timer	WHITEWATER PARK BLVD 19TH\N 19TH ST	Late Check Time] 7/27/2023 00:31:53 [Timer] Reset System Timer [Reset Reason] Default [Next	SO6229
7/27/2023	00:21:56	4116		5620 W FAIRVIEW AVE [TRAVELERS	Late Check Time] 7/27/2023 00:31:53 [Timer] Reset System Timer [Reset Reason] Default [Next	SO6171
7/27/2023	00:21:56	781	Reset System Timer Reset System Timer	MOTEL] N 20th St	Late Check Time] 7/27/2023 00:31:53 [Timer] Reset System Timer [Reset Reason] Default [Next	SO6229
7/27/2023	00:21:56	3450	Reset System Timer	19TH\N 19TH ST	Late Check Time] 7/27/2023 00:31:53 [Timer] Reset System Timer [Reset Reason] Default [Next	SO6171
7/27/2023	00:21:56	781	Reset System Timer	N 20th St	Late Check Time] 7/27/2023 00:31:53 [Timer] Reset System Timer [Reset Reason] Default [Next	SO6171
7/27/2023	00:21:56	5117	Reset System Timer	N 20th St	Late Check Time] 7/27/2023 00:31:53 [Timer] Reset System Timer [Reset Reason] Default [Next	SO6229
7/27/2023	00:21:56	5117	Reset System Timer	N 20th St	Late Check Time] 7/27/2023 00:31:53 [Timer] Reset System Timer [Reset Reason] Default [Next	SO6171
7/27/2023	00:21:56	9010	Reset System Timer	N 17TH ST / W STATE ST	Late Check Time] 7/27/2023 00:31:53 [Timer] Reset System Timer [Reset Reason] Default [Next	SO6229
7/27/2023	00:21:56	9010	Reset System Timer	N 17TH ST / W STATE ST	Late Check Time] 7/27/2023 00:31:53 [Timer] Reset System Timer [Reset Reason] Default [Next	SO6171
7/27/2023	00:21:56	720	Reset System Timer	17TH\N 17TH ST	Late Check Time] 7/27/2023 00:31:53 [Timer] Reset System Timer [Reset Reason] Default [Next	SO6229
7/27/2023	00:21:56	720	Reset System Timer	17TH\N 17TH ST	Late Check Time] 7/27/2023 00:31:53 [Timer] Reset System Timer [Reset Reason] Default [Next	SO6171
7/27/2023	00:23:39	3115	Arrived 2nd Loc		Late Check Time] 7/27/2023 00:31:53	SO6249

4/4/24, 10:1	8 AM		Info	orm Browser : - Rep	orts - Incident Report	
7/27/2023	00:24:18	2662	UserAction		User clicked Exit/Save	SO5960
7/27/2023 7/27/2023 7/27/2023	00:25:13 00:25:21 00:26:10	2662 31T7 EG17	Arrived 2nd Loc Enroute 2nd Loc Dispatched	19 1055 N CURTIS RD [SAINT ALPHONSUS REGIONAL MEDICAL	Incident ID = , ,	2662 31T7 SO6249
7/27/2023 7/27/2023	00:26:10 00:26:10	EG17 EG17	Update Sector Enroute	CENTER HOSPITAL 33] N 20th St N 20th St	From Sector COUNTY to VALLEY Responding From = 1055 N CURTIS RD [SAINT ALPHONSUS REGIONAL MEDICAL CENTER HOSPITAL	SO6249 SO6249
7/27/2023 7/27/2023	00:26:10 00:26:16	3455 781	Unit Backed up Arrived 2nd Loc	ELLIS\W ELLIS AVE	33]. Backed up with EG17 Incident ID = 5181080, 301 E 50TH ST 43.644398,	SO6249 SO6249
7/27/2023 7/27/2023	00:26:56 00:26:56	780 780	Dispatched Update Sector	N Patricia Ln N 20th St	-116.263954, , N 20th St; Response Number: VAL323-0136346; From Sector GC to VALLEY	SO5960 SO5960
7/27/2023 7/27/2023 7/27/2023	00:26:56 00:26:56	780 780 780	Enroute On Scene	N 20th St N 20th St N 20th St	Responding From =	SO5960 SO5960 SO5960
7/27/2023 7/27/2023	00:26:56 00:26:59	3455 780	Unit Backed up Requested Case Number	ELLIS\W ELLIS AVE N 20th St	Backed up with 780 Requested Case Number(s) issued for Incident #[23- 0237393], Jurisdiction: Garden City PD. Case Number(s):	SO5960 SO5960
7/27/2023	00:29:42	3451	Enroute 2nd Loc		GPD23-001435. Incident ID = 5181080,	3451
7/27/2023 7/27/2023	00:29:49 00:30:50	3451	Arrived 2nd Loc UserAction		Incident ID = 5181080, User clicked Exit/Save	3451 SO6249
7/27/2023 7/27/2023	00:31:53 00:32:02	3455	Incident Late Reset System Timer	ELLIS\W ELLIS AVE	Active incident marked as late [Timer] Reset System Timer [Reset Reason] Default [Next	SO6171
7/27/2023	00:32:02	3111	Reset System Timer	21ST\N 21ST ST	Late Check Time] 7/27/2023 00:52:02 [Timer] Reset System Timer [Reset Reason] Default [Next	SO6171
7/27/2023	00:32:02	3454	Reset System Timer	ELLIS\W ELLIS AVE	Late Check Time] 7/27/2023 00:52:02 [Timer] Reset System Timer [Reset Reason] Default [Next	SO6171
7/27/2023	00:32:02	2662	Reset System Timer	GARDEN\N GARDEN ST	Late Check Time] 7/27/2023 00:52:02 [Timer] Reset System Timer [Reset Reason] Default [Next	SO6171
7/27/2023	00:32:02	3459	Reset System Timer	STATE\W STATE ST	Late Check Time] 7/27/2023 00:52:02 [Timer] Reset System Timer [Reset Reason] Default [Next	SO6171
7/27/2023	00:32:02	2316	Reset System Timer	19TH\N 19TH ST	Late Check Time] 7/27/2023 00:52:02 [Timer] Reset System Timer [Reset Reason] Default [Next	SO6171
7/27/2023	00:32:02	3113	Reset System Timer	18TH\N 18TH ST	Late Check Time] 7/27/2023 00:52:02 [Timer] Reset System Timer [Reset Reason] Default [Next	SO6171
7/27/2023	00:32:03	3K91	Reset System Timer	STATE\W STATE ST	Late Check Time] 7/27/2023 00:52:02 [Timer] Reset System Timer [Reset Reason] Default [Next	SO6171
7/27/2023	00:32:03	2652	Reset System Timer	20TH\N 20TH ST	Late Check Time] 7/27/2023 00:52:02 [Timer] Reset System Timer [Reset Reason] Default [Next	SO6171
7/27/2023	00:32:03	2651	Reset System Timer	ELLIS\W ELLIS AVE	Late Check Time] 7/27/2023 00:52:02 [Timer] Reset System Timer [Reset Reason] Default [Next	SO6171
7/27/2023	00:32:03	4914	Reset System Timer	WASHINGTON\W WASHINGTON	Late Check Time] 7/27/2023 00:52:02 [Timer] Reset System Timer [Reset Reason] Default [Next	SO6171
7/27/2023	00:32:03	31T7	Reset System Timer	FAIRVIEW\W FAIRVIEW AVE	Late Check Time] 7/27/2023 00:52:02 [Timer] Reset System Timer [Reset Reason] Default [Next	SO6171
7/27/2023	00:32:03	3115	Reset System Timer	N GARDEN ST\N GARDEN ST	Late Check Time] 7/27/2023 00:52:02 [Timer] Reset System Timer [Reset Reason] Default [Next	SO6171
7/27/2023	00:32:03	2313	Reset System Timer	19TH\N 19TH ST	Late Check Time] 7/27/2023 00:52:02 [Timer] Reset System Timer [Reset Reason] Default [Next	SO6171
7/27/2023	00:32:03	2317	Reset System Timer	19TH\N 19TH ST	Late Check Time] 7/27/2023 00:52:02 [Timer] Reset System Timer [Reset Reason] Default [Next	SO6171
7/27/2023	00:32:03	2654	Reset System Timer	RESSEGUIE\W RESSEGUIE ST	Late Check Time] 7/27/2023 00:52:02 [Timer] Reset System Timer [Reset Reason] Default [Next	SO6171
7/27/2023	00:32:03	4615	Reset System Timer	CHINDEN\W CHINDEN BLVD	Late Check Time] 7/27/2023 00:52:02 [Timer] Reset System Timer [Reset Reason] Default [Next	SO6171
7/27/2023	00:32:03	3001	Reset System Timer	17TH\N 17TH ST	Late Check Time] 7/27/2023 00:52:02 [Timer] Reset System Timer [Reset Reason] Default [Next	SO6171
7/27/2023	00:32:03	3122	Reset System Timer	ADA\W ADA ST	Late Check Time] 7/27/2023 00:52:02 [Timer] Reset System Timer [Reset Reason] Default [Next	SO6171
7/27/2023	00:32:03	2655	Reset System Timer	RESSEGUIE\W RESSEGUIE ST	Late Check Time] 7/27/2023 00:52:02 [Timer] Reset System Timer [Reset Reason] Default [Next	SO6171
7/27/2023	00:32:03	4614	Reset System Timer	ELLIS\N 21ST ST	Late Check Time] 7/27/2023 00:52:02 [Timer] Reset System Timer [Reset Reason] Default [Next	SO6171
7/27/2023	00:32:03	4610	Reset System Timer	RESSEGUIE\W RESSEGUIE ST	Late Check Time] 7/27/2023 00:52:02 [Timer] Reset System Timer [Reset Reason] Default [Next Late Check Time] 7/27/2023 00:52:02	SO6171
7/27/2023	00:32:03	3680	Reset System Timer	19TH\N 19TH ST	[Timer] Reset System Timer [Reset Reason] Default [Next Late Check Time] 7/27/2023 00:52:02	SO6171
7/27/2023	00:32:03	3110	Reset System Timer	RESSEGUIE\W RESSEGUIE ST	[Timer] Reset System Timer [Reset Reason] Default [Next Late Check Time] 7/27/2023 00:52:02	SO6171
7/27/2023	00:32:03	3452	Reset System Timer	20TH\N 20TH ST	[Timer] Reset System Timer [Reset Reason] Default [Next Late Check Time] 7/27/2023 00:52:02	SO6171
7/27/2023	00:32:04	2311	Reset System Timer	W STATE ST\W STATE ST	[Timer] Reset System Timer [Reset Reason] Default [Next Late Check Time] 7/27/2023 00:52:02	SO6171
7/27/2023	00:32:04	S51	Reset System Timer	18TH\N 18TH ST	[Timer] Reset System Timer [Reset Reason] Default [Next Late Check Time] 7/27/2023 00:52:02	SO6171
7/27/2023	00:32:04	3682	Reset System Timer		[Timer] Reset System Timer [Reset Reason] Default [Next Late Check Time] 7/27/2023 00:52:02	SO6171
7/27/2023	00:32:04	3451	Reset System Timer	32ND\E 32ND ST	[Timer] Reset System Timer [Reset Reason] Default [Next Late Check Time] 7/27/2023 00:52:02	SO6171
7/27/2023	00:32:04	2650	Reset System Timer	18TH\N 18TH ST	[Timer] Reset System Timer [Reset Reason] Default [Next Late Check Time] 7/27/2023 00:52:02	SO6171
7/27/2023	00:32:04	2310	Reset System Timer	WASHINGTON/W WASHINGTON	[Timer] Reset System Timer [Reset Reason] Default [Next Late Check Time] 7/27/2023 00:52:02	SO6171
7/27/2023	00:32:04	1001	Reset System Timer	N 20th St	[Timer] Reset System Timer [Reset Reason] Default [Next Late Check Time] 7/27/2023 00:52:02	SO6171
7/27/2023	00:32:04	2315	Reset System Timer	GARDEN\N GARDEN ST	[Timer] Reset System Timer [Reset Reason] Default [Next Late Check Time] 7/27/2023 00:52:02	SO6171
7/27/2023	00:32:04	4116	Reset System Timer	5620 W FAIRVIEW AVE [TRAVELERS MOTEL]	[Timer] Reset System Timer [Reset Reason] Default [Next Late Check Time] 7/27/2023 00:52:02	SO6171
7/27/2023	00:32:04	3450	Reset System Timer	19TH\N 19TH ST	[Timer] Reset System Timer [Reset Reason] Default [Next Late Check Time] 7/27/2023 00:52:02	SO6171
7/27/2023	00:32:04	781	Reset System Timer	301 E 50TH ST [G19]	[Timer] Reset System Timer [Reset Reason] Default [Next Late Check Time] 7/27/2023 00:52:02	SO6171
7/27/2023	00:32:04	5117	Reset System Timer	N 20th St	[Timer] Reset System Timer [Reset Reason] Default [Next Late Check Time] 7/27/2023 00:52:02	SO6171
7/27/2023	00:32:04	9010	Reset System Timer	N 17TH ST / W STATE ST	[Timer] Reset System Timer [Reset Reason] Default [Next Late Check Time] 7/27/2023 00:52:02	SO6171
7/27/2023	00:32:04	720	Reset System Timer	18TH\W RESSEGUIE ST	[Timer] Reset System Timer [Reset Reason] Default [Next Late Check Time] 7/27/2023 00:52:02	SO6171
7/27/2023	00:32:04	EG17	Reset System Timer	1055 N CURTIS RD [SAINT ALPHONSUS REGIONAL MEDICAL CENTER HOSPITAL 33]	[Timer] Reset System Timer [Reset Reason] Default [Next Late Check Time] 7/27/2023 00:52:02	SO6171
7/27/2023	00:32:04	780	Reset System Timer	N 20th St	[Timer] Reset System Timer [Reset Reason] Default [Next Late Check Time] 7/27/2023 00:52:02	SO6171
7/27/2023 7/27/2023	00:33:09 00:33:36 00:33:36	S51 EG13 EG13	Available Dispatched Update Sector	N 20th St	Unit Cleared From Incident 23-0237393 N 20th St; Response Number: VAL323-0136348; From Sector COUNTY to VALLEY	S51 SO6325 SO6325
7/27/2023 7/27/2023	00:33:36	EG13 EG13	Enroute	N 20th St N 20th St	From Sector COUNTY to VALLEY Responding From = EAGLE COIN AND METALS STE 203].	SO6325 SO6325
7/27/2023	00:34:28	31T7	Requested Case Number	MARK STALL\N MARK STALL PL	Requested Case Number(s) issued for Incident #[23-0237393], Jurisdiction: Boise PD. Case Number(s): BPD2023-312299.	31T7
7/27/2023 7/27/2023	00:35:13 00:36:29	4116	UserAction Enroute 2nd Loc		User clicked Exit/Save	SO5960 SO6171
7/27/2023	00:36:41	1001	Enroute 2nd Loc			SO6171

4/4/24, 10:1	8 AM		Inf	orm Browser : - Rep	oorts - Incident Report	
7/27/2023 7/27/2023 7/27/2023 7/27/2023 7/27/2023 7/27/2023	00:37:55 00:38:11 00:38:11 00:38:11 00:38:11 00:38:11	\$304 \$304 \$304 \$304 \$355	UserAction Dispatched Update Sector Enroute On Scene Unit Backed up	7200 W BARRISTER DR [A19] N 20th St N 20th St N 20th St CURTISIN CURTIS RD	User clicked Exit/Save N 20th St; Response Number: VAL323-0136352; From Sector COUNTY to VALLEY Responding From = 7200 W BARRISTER DR [A19]. Backed up with S304	SO6171 SO5960 SO5960 SO5960 SO5960 SO5960
7/27/2023 7/27/2023 7/27/2023 7/27/2023 7/27/2023 7/27/2023 7/27/2023 7/27/2023 7/27/2023 7/27/2023	00:38:31 00:39:55 00:40:06 00:40:08 00:41:05 00:42:00 00:42:00 00:42:00 00:42:00	\$304 \$301 \$301 \$301 \$301 2655	Arrived 2nd Loc Read Comment Premise History Access Premise History Access UserAction Dispatched Update Sector Enroute On Scene Unit Backed up	400 N BENJAMIN LN [DMV BOISE] N 20th St N 20th St N 20th St RESSEGUIE\W RESSEGUIE ST	Comment for Incident 080 was Marked as Read. Premise History Viewed Premise History Viewed User clicked Exit/Save N 20th St; Response Number: VAL323-0136353; From Sector COUNTY to VALLEY Responding From = 400 N BENJAMIN LN [DMV BOISE]. Backed up with S301	SO5960 SO6350 SO6350 SO6171 SO6350 SO6347 SO6347 SO6347 SO6347
7/27/2023 7/27/2023	00:42:00 00:42:16	S301	Read Comment Arrived 2nd Loc	N 20th St	Comment for Incident 080 was marked as read. Incident ID = 5181080,	SO6347 SO6347
7/27/2023	00:42:29	S301	Requested Case Number		Requested Case Number(s) issued for Incident #[23-0237393], Jurisdiction: Ada County Sheriff. Case Number(s): ACS23-007087.	SO6347
7/27/2023	00:42:38	4116	Arrived 2nd Loc		Incident ID = 5181080,	SO6171
7/27/2023	00:42:40	1001	Arrived 2nd Loc		incident ID = 5181080,	SO6171
7/27/2023	00:42:45	S301	Reset System Timer		[Timer] Reset System Timer [Reset Reason] Default [Next Late Check Time] 7/28/2023 00:42:44	SO6347
7/27/2023 7/27/2023	00:42:56 00:48:31		UserAction Incident Late		User clicked Exit/Save Active incident marked as late	SO6347
7/27/2023	00:50:04	3455	Reset System Timer	MARK STALL DRIVEWAY\N MARK STALL PL	[Timer] Reset System Timer [Reset Reason] Default [Next Late Check Time] 7/27/2023 01:10:04	SO6171
7/27/2023	00:50:04	3111	Reset System Timer		[Timer] Reset System Timer [Reset Reason] Default [Next Late Check Time] 7/27/2023 01:10:04	SO6171
7/27/2023	00:50:04	3454	Reset System Timer	ELLIS\W ELLIS AVE	Late Check Timel 7/27/2023 01:10:04	SO6171
7/27/2023	00:50:04	2662	Reset System Timer	GARDENIN GARDEN ST	Late Check Timel 7/27/2023 01:10:04	SO6171
7/27/2023	00:50:04	3459	Reset System Timer	STATE\W STATE ST	[Timer] Reset System Timer [Reset Reason] Default [Next Late Check Time] 7/27/2023 01:10:04	SO6171
7/27/2023	00:50:04	2316	Reset System Timer	19TH\N 19TH ST	[Timer] Reset System Timer [Reset Reason] Default [Next Late Check Time] 7/27/2023 01:10:04	SO6171
7/27/2023	00:50:04	3113	Reset System Timer	18TH\N 18TH ST	[Timer] Reset System Timer [Reset Reason] Default [Next Late Check Time] 7/27/2023 01:10:04	SO6171
7/27/2023	00:50:04	3K91	Reset System Timer		[Timer] Reset System Timer [Reset Reason] Default [Next Late Check Time] 7/27/2023 01:10:04	SO6171
7/27/2023	00:50:04	2652	Reset System Timer	MAIN\W MAIN ST	[Timer] Reset System Timer [Reset Reason] Default [Next Late Check Time] 7/27/2023 01:10:04	SO6171
7/27/2023	00:50:04	2651	Reset System Timer	ELLIS\W ELLIS AVE	[Timer] Reset System Timer [Reset Reason] Default [Next Late Check Time] 7/27/2023 01:10:04	SO6171
7/27/2023	00:50:04	4914	Reset System Timer	WASHINGTON\W WASHINGTON	[Timer] Reset System Timer [Reset Reason] Default [Next Late Check Time] 7/27/2023 01:10:04	SO6171
7/27/2023	00:50:04	31T7	Reset System Timer	MARK STALL DRIVEWAY\N MARK STALL PL	[Timer] Reset System Timer [Reset Reason] Default [Next Late Check Time] 7/27/2023 01:10:04	SO6171
7/27/2023	00:50:04	3115	Reset System Timer	N GARDEN ST\N GARDEN ST	[Timer] Reset System Timer [Reset Reason] Default [Next Late Check Time] 7/27/2023 01:10:04	SO6171
7/27/2023	00:50:05	2313	Reset System Timer	19TH\N 19TH ST	[Timer] Reset System Timer [Reset Reason] Default [Next Late Check Time] 7/27/2023 01:10:04	SO6171
7/27/2023	00:50:05	2317	Reset System Timer	19TH\N 19TH ST	[Timer] Reset System Timer [Reset Reason] Default [Next Late Check Time] 7/27/2023 01:10:04	SO6171
7/27/2023	00:50:05	2654	Reset System Timer	RESSEGUIE\W RESSEGUIE ST	[Timer] Reset System Timer [Reset Reason] Default [Next Late Check Time] 7/27/2023 01:10:04	SO6171
7/27/2023	00:50:05	4615	Reset System Timer	32ND\E 32ND ST	[Timer] Reset System Timer [Reset Reason] Default [Next Late Check Time] 7/27/2023 01:10:04	SO6171
7/27/2023	00:50:05	3001	Reset System Timer	17TH\N 17TH ST	[Timer] Reset System Timer [Reset Reason] Default [Next Late Check Time] 7/27/2023 01:10:04	SO6171
7/27/2023	00:50:05	3122	Reset System Timer	ADA\W ADA ST	[Timer] Reset System Timer [Reset Reason] Default [Next Late Check Time] 7/27/2023 01:10:04	SO6171
7/27/2023	00:50:05	2655	Reset System Timer	RESSEGUIE\W RESSEGUIE ST	[Timer] Reset System Timer [Reset Reason] Default [Next Late Check Time] 7/27/2023 01:10:04	SO6171
7/27/2023	00:50:05	4614	Reset System Timer	MARK STALL DRIVEWAY\N MARK STALL PL	[Timer] Reset System Timer [Reset Reason] Default [Next Late Check Time] 7/27/2023 01:10:04	SO6171
7/27/2023	00:50:05	4610	Reset System Timer	RESSEGUIE\W RESSEGUIE ST	[Timer] Reset System Timer [Reset Reason] Default [Next Late Check Time] 7/27/2023 01:10:04	SO6171
7/27/2023	00:50:05	3680	Reset System Timer	19TH\N 19TH ST	[Timer] Reset System Timer [Reset Reason] Default [Next Late Check Time] 7/27/2023 01:10:04	SO6171
7/27/2023	00:50:05	3110	Reset System Timer	RESSEGUIE\W RESSEGUIE ST	[Timer] Reset System Timer [Reset Reason] Default [Next Late Check Time] 7/27/2023 01:10:04	SO6171
7/27/2023	00:50:05	3452	Reset System Timer	20TH\N 20TH ST	[Timer] Reset System Timer [Reset Reason] Default [Next Late Check Time] 7/27/2023 01:10:04	SO6171
7/27/2023	00:50:06	2311	Reset System Timer	W STATE ST\W STATE ST	[Timer] Reset System Timer [Reset Reason] Default [Next Late Check Time] 7/27/2023 01:10:04	SO6171
7/27/2023	00:50:06	3682	Reset System Timer		[Timer] Reset System Timer [Reset Reason] Default [Next Late Check Time] 7/27/2023 01:10:04	SO6171
7/27/2023	00:50:06	3451	Reset System Timer	32ND\E 32ND ST	[Timer] Reset System Timer [Reset Reason] Default [Next Late Check Time] 7/27/2023 01:10:04	SO6171
7/27/2023	00:50:06	2650	Reset System Timer	18TH\N 18TH ST	[Timer] Reset System Timer [Reset Reason] Default [Next Late Check Time] 7/27/2023 01:10:04	SO6171
7/27/2023	00:50:06	2310	Reset System Timer	WASHINGTON\W WASHINGTON	[Timer] Reset System Timer [Reset Reason] Default [Next Late Check Time] 7/27/2023 01:10:04	SO6171
7/27/2023	00:50:06	1001	Reset System Timer		[Timer] Reset System Timer [Reset Reason] Default [Next Late Check Time] 7/27/2023 01:10:04	SO6171
7/27/2023	00:50:06	2315	Reset System Timer	GARDENIN GARDEN ST	[Timer] Reset System Timer [Reset Reason] Default [Next Late Check Time] 7/27/2023 01:10:04	SO6171
7/27/2023	00:50:06	4116	Reset System Timer		[Timer] Reset System Timer [Reset Reason] Default [Next Late Check Time] 7/27/2023 01:10:04	SO6171
7/27/2023	00:50:06	3450	Reset System Timer	19TH\N 19TH ST	[Timer] Reset System Timer [Reset Reason] Default [Next Late Check Time] 7/27/2023 01:10:04	SO6171
7/27/2023	00:50:06	781	Reset System Timer	301 E 50TH ST [G19]	[Timer] Reset System Timer [Reset Reason] Default [Next Late Check Time] 7/27/2023 01:10:04	SO6171
7/27/2023	00:50:06	5117	Reset System Timer	N 20th St	[Timer] Reset System Timer [Reset Reason] Default [Next Late Check Time] 7/27/2023 01:10:04	SO6171
7/27/2023	00:50:06	9010	Reset System Timer	N 17TH ST / W STATE ST	[Timer] Reset System Timer [Reset Reason] Default [Next Late Check Time] 7/27/2023 01:10:04	SO6171
7/27/2023	00:50:06	720	Reset System Timer	18TH\W RESSEGUIE ST	[Timer] Reset System Timer [Reset Reason] Default [Next Late Check Time] 7/27/2023 01:10:04	SO6171
7/27/2023	00:50:07	EG17	Reset System Timer	1055 N CURTIS RD [SAINT ALPHONSUS REGIONAL MEDICAL CENTER HOSPITAL 33]	[Timer] Reset System Timer [Reset Reason] Default [Next Late Check Time] 7/27/2023 01:10:04	SO6171
7/27/2023	00:50:07	780	Reset System Timer	SERVENTION HAE 30]	[Timer] Reset System Timer [Reset Reason] Default [Next Late Check Time] 7/27/2023 01:10:04	SO6171
7/27/2023	00:50:07	EG13	Reset System Timer		[Timer] Reset System Timer [Reset Reason] Default [Next Late Check Time] 7/27/2023 01:10:04	SO6171
7/27/2023	00:50:07	S304	Reset System Timer		[Timer] Reset System Timer [Reset Reason] Default [Next Late Check Time] 7/27/2023 01:10:04	SO6171
7/27/2023	00:50:07	S301	Reset System Timer		Late Check Time] //2//2023 01:10:04 [Timer] Reset System Timer [Reset Reason] Default [Next Late Check Time] 7/27/2023 01:10:04	SO6171
7/27/2023 7/27/2023	00:53:02 00:53:15		UserAction UserAction		User clicked Exit/Save User clicked Exit/Save	SO6087 SO6228
7/27/2023	00:54:23		UserAction		User clicked Exit/Save	SO6228 SO6171

7/27/2023	8 AM 00:55:22	3252	Dispatched	orm Browser : - Rep	N 20th St; Response Number: VAL323-0136355;	3252
7/27/2023	00:55:22	3252	Enroute	STALL PL N 20th St	Responding From = MARK STALL DRIVEWAY\N MARK	3252
7/27/2023 7/27/2023	00:55:42 00:56:12	3914	UserAction Dispatched	MARK STALL DRIVEWAY\N MARK	STALL PL. User clicked Exit/Save N 20th St; Response Number: VAL323-0136356;	SO6171 3914
7/27/2023 7/27/2023	00:56:12 00:56:12	3914 3914	Update Sector Enroute	STALL PL N 20th St N 20th St	From Sector BENCH to VALLEY Responding From = MARK STALL DRIVEWAY\N MARK	3914 3914
7/27/2023 7/27/2023	00:57:31 01:02:44	2315	UserAction [Query]	GARDENIN GARDEN ST	STALL PL. User clicked Exit/Save PL - Vehicle Plate Inquiry	SO6229 SO6249
7/27/2023	01:02:44	2010	Supplemental Information	N 20th St	Supplemental Venicle record 1120447 was added for license	
7/27/2023	01:02:44	F047	License Plate	N 20th St N 20th St	plate Plate Number has been added.	TTMSInterfac
7/27/2023 7/27/2023 7/27/2023	01:04:02 01:04:22 01:08:47	EG17	On Scene Read Comment UserAction	N 20th St	Comment for Incident 080 was Marked as Read. User clicked Exit/Save	SO5960 SO6229 SO6229
7/27/2023 7/27/2023	01:09:08 01:09:11		Read Comment Read Comment	N 20th St	Comment for Incident 080 was marked as read. Comment for Incident 080 was Marked as Read.	SO6325 SO6229
7/27/2023 7/27/2023	01:10:03 01:10:03	2652	ReAssign Response ReAssign Vehicle	N 20th St N 20th St	Clearing Primary Vehicle Flag ReAssign Reason: CANP - Cancel/Clear	SO6229 SO6229
7/27/2023 7/27/2023 7/27/2023	01:10:04 01:10:19 01:10:30	3455	Incident Late UserAction Reset System Timer	MARK STALL DRIVEWAY\N MARK	Active incident marked as late User clicked Exit/Save [Timer] Reset System Timer [Reset Reason] Default [Next	SO6229 SO6229
7/27/2023	01:10:30	3111	Reset System Timer	STALL PL	Late Check Time] 7/27/2023 01:20:30 [Timer] Reset System Timer [Reset Reason] Default [Next	SO6229
7/27/2023	01:10:30	3454	Reset System Timer	ELLIS\W ELLIS AVE	Late Check Time] 7/27/2023 01:20:30 [Timer] Reset System Timer [Reset Reason] Default [Next	SO6229
7/27/2023	01:10:30	2662	Reset System Timer	GARDENIN GARDEN ST	Late Check Time] 7/27/2023 01:20:30 [Timer] Reset System Timer [Reset Reason] Default [Next	SO6229
7/27/2023	01:10:30	3459	Reset System Timer	STATE\W STATE ST	Late Check Time] 7/27/2023 01:20:30 [Timer] Reset System Timer [Reset Reason] Default [Next Late Check Time] 7/27/2023 01:20:30	SO6229
7/27/2023	01:10:30	2316	Reset System Timer	19TH\N 19TH ST	[Timer] Reset System Timer [Reset Reason] Default [Next Late Check Time] 7/27/2023 01:20:30	SO6229
7/27/2023	01:10:30	3113	Reset System Timer	18TH\N 18TH ST	[Timer] Reset System Timer [Reset Reason] Default [Next Late Check Time] 7/27/2023 01:20:30	SO6229
7/27/2023	01:10:31	3K91	Reset System Timer	RD	[Timer] Reset System Timer [Reset Reason] Default [Next Late Check Time] 7/27/2023 01:20:30	SO6229
7/27/2023 7/27/2023	01:10:31 01:10:31	2651 4914	Reset System Timer Reset System Timer	ELLIS\W ELLIS AVE WASHINGTON	[Timer] Reset System Timer [Reset Reason] Default [Next Late Check Time] 7/27/2023 01:20:30 [Timer] Reset System Timer [Reset Reason] Default [Next	SO6229 SO6229
7/27/2023	01:10:31	31T7	Reset System Timer	MARK STALL DRIVEWAY\N MARK	Late Check Time] 7/27/2023 01:20:30 [Timer] Reset System Timer [Reset Reason] Default [Next	SO6229
7/27/2023	01:10:31	3115	Reset System Timer	STALL PL N GARDEN ST\N GARDEN ST	Late Check Time] 7/27/2023 01:20:30 [Timer] Reset System Timer [Reset Reason] Default [Next	SO6229
7/27/2023	01:10:31	2313	Reset System Timer	19TH\N 19TH ST	Late Check Time] 7/27/2023 01:20:30 [Timer] Reset System Timer [Reset Reason] Default [Next	SO6229
7/27/2023	01:10:31	2317	Reset System Timer	19TH\N 19TH ST	Late Check Time] 7/27/2023 01:20:30 [Timer] Reset System Timer [Reset Reason] Default [Next Late Check Time] 7/27/2023 01:20:30	SO6229
7/27/2023	01:10:31	2654	Reset System Timer	RESSEGUIE\W RESSEGUIE ST	[Timer] Reset System Timer [Reset Reason] Default [Next Late Check Time] 7/27/2023 01:20:30	SO6229
7/27/2023	01:10:31	4615	Reset System Timer	32ND\E 32ND ST	[Timer] Reset System Timer [Reset Reason] Default [Next Late Check Time] 7/27/2023 01:20:30	SO6229
7/27/2023	01:10:31	3001	Reset System Timer	17TH\N 17TH ST	[Timer] Reset System Timer [Reset Reason] Default [Next Late Check Time] 7/27/2023 01:20:30	SO6229
7/27/2023 7/27/2023	01:10:31 01:10:31	3122 2655	Reset System Timer Reset System Timer	ADA\W ADA ST RESSEGUIE\W RESSEGUIE ST	[Timer] Reset System Timer [Reset Reason] Default [Next Late Check Time] 7/27/2023 01:20:30 [Timer] Reset System Timer [Reset Reason] Default [Next	SO6229 SO6229
7/27/2023	01:10:31	4614	Reset System Timer	MARK STALL DRIVEWAY\N MARK	Late Check Time] 7/27/2023 01:20:30 [Timer] Reset System Timer [Reset Reason] Default [Next	SO6229
7/27/2023	01:10:31	4610	Reset System Timer	STALL PL RESSEGUIE\W RESSEGUIE ST	Late Check Time] 7/27/2023 01:20:30 [Timer] Reset System Timer [Reset Reason] Default [Next	SO6229
7/27/2023	01:10:31	3680	Reset System Timer	19TH\N 19TH ST	Late Check Time] 7/27/2023 01:20:30 [Timer] Reset System Timer [Reset Reason] Default [Next	SO6229
7/27/2023	01:10:31	3110	Reset System Timer	RESSEGUIE\W RESSEGUIE ST	Late Check Time] 7/27/2023 01:20:30 [Timer] Reset System Timer [Reset Reason] Default [Next Late Check Time] 7/27/2023 01:20:30	SO6229
7/27/2023	01:10:31	3452	Reset System Timer	20TH\N 20TH ST	[Timer] Reset System Timer [Reset Reason] Default [Next Late Check Time] 7/27/2023 01:20:30	SO6229
7/27/2023	01:10:32	2311	Reset System Timer	W STATE ST\W STATE ST	[Timer] Reset System Timer [Reset Reason] Default [Next Late Check Time] 7/27/2023 01:20:30	SO6229
7/27/2023	01:10:32	3682 3451	Reset System Timer Reset System Timer	22ND/E 22ND ST	[Timer] Reset System Timer [Reset Reason] Default [Next Late Check Time] 7/27/2023 01:20:30	SO6229
7/27/2023 7/27/2023	01:10:32 01:10:32	2650	Reset System Timer	32ND\E 32ND ST 19TH\N 19TH ST	[Timer] Reset System Timer [Reset Reason] Default [Next Late Check Time] 7/27/2023 01:20:30	SO6229 SO6229
7/27/2023	01:10:32	2310	Reset System Timer		[Timer] Reset System Timer [Reset Reason] Default [Next Late Check Time] 7/27/2023 01:20:30 [Timer] Reset System Timer [Reset Reason] Default [Next Late Check Time] 7/27/2023 01:20:30	SO6229
7/27/2023	01:10:32	1001	Reset System Timer	51	Late Check Time] 7/27/2023 01:20:30 [Timer] Reset System Timer [Reset Reason] Default [Next Late Check Time] 7/27/2023 01:20:30	SO6229
7/27/2023	01:10:32	2315	Reset System Timer		Late Check Time] 7/27/2023 01:20:30 [Timer] Reset System Timer [Reset Reason] Default [Next Late Check Time] 7/27/2023 01:20:30	SO6229
7/27/2023	01:10:32	4116	Reset System Timer		[Timer] Reset System Timer [Reset Reason] Default [Next Late Check Timel 7/27/2023 01:20:30	SO6229
7/27/2023	01:10:32	3450	Reset System Timer	19TH\N 19TH ST	[Timer] Reset System Timer [Reset Reason] Default [Next Late Check Timel 7/27/2023 01:20:30	SO6229
7/27/2023	01:10:32	781	Reset System Timer	301 E 50TH ST [G19]	[Timer] Reset System Timer [Reset Reason] Default [Next Late Check Timel 7/27/2023 01:20:30	SO6229
7/27/2023 7/27/2023	01:10:32 01:10:32	5117 9010	Reset System Timer Reset System Timer	N 20th St N 17TH ST / W STATE ST	[Timer] Reset System Timer [Reset Reason] Default [Next Late Check Time] 7/27/2023 01:20:30	SO6229 SO6229
7/27/2023	01:10:32	720	Reset System Timer	18TH\W RESSEGUIE ST	[Timer] Reset System Timer [Reset Reason] Default [Next Late Check Time] 7/27/2023 01:20:30	SO6229
7/27/2023	01:10:32	EG17	Reset System Timer	N 20th St	[Timer] Reset System Timer [Reset Reason] Default [Next Late Check Time] 7/27/2023 01:20:30 [Timer] Reset System Timer [Reset Reason] Default [Next	SO6229
7/27/2023	01:10:32	780	Reset System Timer	N 20th St	[Timer] Reset System Timer [Reset Reason] Default [Next Late Check Time] 7/27/2023 01:20:30 [Timer] Reset System Timer [Reset Reason] Default [Next Late Check Time] 7/27/2023 01:20:30	SO6229
7/27/2023	01:10:32	EG13	Reset System Timer	THACS IN THIS ARITHMETAL COTE 2021	Late Check Time] 7/27/2023 01:20:30 [Timer] Reset System Timer [Reset Reason] Default [Next Late Check Time] 7/27/2023 01:20:30	SO6229
7/27/2023	01:10:32	S304	Reset System Timer	TEAGLE COIN AND METALS STE 203]	[Timer] Reset System Timer [Reset Reason] Default [Next Late Check Timel 7/27/2023 01:20:30	SO6229
7/27/2023	01:10:32	S301	Reset System Timer		[Timer] Reset System Timer [Reset Reason] Default [Next Late Check Timel 7/27/2023 01:20:30	SO6229
7/27/2023	01:10:32	3252	Reset System Timer	EB 1184\S 27TH ST	[Timer] Reset System Timer [Reset Reason] Default [Next Late Check Timel 7/27/2023 01:20:30	SO6229
7/27/2023	01:10:32	3914	Reset System Timer	N 20th St	[Timer] Reset System Timer [Reset Reason] Default [Next Late Check Time] 7/27/2023 01:20:30	SO6229
7/27/2023 7/27/2023 7/27/2023 7/27/2023	01:10:55 01:11:15 01:12:02 01:13:19		Read Comment Read Comment Read Comment UserAction UserAction	N 20th St N 20th St	Comment for Incident 080 was marked as read. Comment for Incident 080 was Marked as Read. Comment for Incident 080 was marked as read. User clicked Exit/Save	SO6171 SO6229 SO6171 SO6229
7/27/2023 7/27/2023 7/27/2023 7/27/2023 7/27/2023	01:13:55 01:14:37 01:15:36 01:15:38 01:20:30	3914 EG17	UserAction On Scene Arrived 2nd Loc UserAction Incident Late	N 20th St N 19TH ST / W WASHINGTON ST	User clicked Exit/Save Incident ID = 5181080, 43626005, 116212747, User clicked Exit/Save Active incident marked as late	SO6249 3914 SO5960 SO6325

4/4/24, 1	0:18 AM			Inform Browser : - Rep	orts - Incident Report	
7/27/2023	01:21:02	3455	Reset System Timer	MARK STALL DRIVEWAY\N MARK STALL PL	[Timer] Reset System Timer [Reset Reason] Default [Next Late Check Time] 7/27/2023 01:31:02	SO6171
7/27/2023	01:21:03	3111	Reset System Timer	STALL PL	[Timer] Reset System Timer [Reset Reason] Default [Next	SO6171
7/27/2023	01:21:03	3454	Reset System Timer	ELLIS\W ELLIS AVE	Late Check Time] 7/27/2023 01:31:02 [Timer] Reset System Timer [Reset Reason] Default [Next Late Check Time] 7/27/2023 01:31:02	SO6171
7/27/2023	01:21:03	2662	Reset System Timer	GARDEN\N GARDEN ST	[Timer] Reset System Timer [Reset Reason] Default [Next Late Check Time] 7/27/2023 01:31:02	SO6171
7/27/2023	01:21:03	3459	Reset System Timer	STATE\W STATE ST	[Timer] Reset System Timer [Reset Reason] Default [Next Late Check Time] 7/27/2023 01:31:02	SO6171
7/27/2023	01:21:03	2316	Reset System Timer	19TH\N 19TH ST	[Timer] Reset System Timer [Reset Reason] Default [Next Late Check Time] 7/27/2023 01:31:02	SO6171
7/27/2023	01:21:03	3113	Reset System Timer	18TH\N 18TH ST	[Timer] Reset System Timer [Reset Reason] Default [Next Late Check Time] 7/27/2023 01:31:02	SO6171
7/27/2023	01:21:03	3K91	Reset System Timer	BOISE VALLEY RXR\N MAPLE GROVE RD	Late Check Time] 7/27/2023 01:31:02	SO6171
7/27/2023	01:21:03	2651	Reset System Timer	ELLIS\W ELLIS AVE	[Timer] Reset System Timer [Reset Reason] Default [Next Late Check Time] 7/27/2023 01:31:02	SO6171
7/27/2023	01:21:03	4914	Reset System Timer	19TH\N 19TH ST	[Timer] Reset System Timer [Reset Reason] Default [Next Late Check Time] 7/27/2023 01:31:02	SO6171
7/27/2023	01:21:03	31T7	Reset System Timer	MARK STALL DRIVEWAY\N MARK STALL PL	[Timer] Reset System Timer [Reset Reason] Default [Next Late Check Time] 7/27/2023 01:31:02	SO6171
7/27/2023	01:21:03	3115	Reset System Timer	N GARDEN ST\N GARDEN ST	[Timer] Reset System Timer [Reset Reason] Default [Next Late Check Time] 7/27/2023 01:31:02	SO6171
7/27/2023	01:21:03	2313	Reset System Timer	19TH\N 19TH ST	[Timer] Reset System Timer [Reset Reason] Default [Next Late Check Time] 7/27/2023 01:31:02	SO6171
7/27/2023	01:21:03	2317	Reset System Timer	19TH\N 19TH ST	[Timer] Reset System Timer [Reset Reason] Default [Next Late Check Time] 7/27/2023 01:31:02	SO6171
7/27/2023	01:21:03	2654	Reset System Timer	RESSEGUIE\W RESSEGUIE ST	[Timer] Reset System Timer [Reset Reason] Default [Next Late Check Time] 7/27/2023 01:31:02	SO6171
7/27/2023	01:21:03	4615	Reset System Timer	32ND\E 32ND ST	[Timer] Reset System Timer [Reset Reason] Default [Next Late Check Time] 7/27/2023 01:31:02	SO6171
7/27/2023	01:21:03	3001	Reset System Timer	17TH\N 17TH ST	[Timer] Reset System Timer [Reset Reason] Default [Next Late Check Time] 7/27/2023 01:31:02	SO6171
7/27/2023	01:21:03	3122	Reset System Timer	ADA\W ADA ST	[Timer] Reset System Timer [Reset Reason] Default [Next Late Check Time] 7/27/2023 01:31:02	SO6171
7/27/2023	01:21:03	2655	Reset System Timer	RESSEGUIE\W RESSEGUIE ST	[Timer] Reset System Timer [Reset Reason] Default [Next Late Check Time] 7/27/2023 01:31:02	SO6171
7/27/2023	01:21:03	4614	Reset System Timer	MARK STALL DRIVEWAY\N MARK STALL PL	[Timer] Reset System Timer [Reset Reason] Default [Next Late Check Time] 7/27/2023 01:31:02	SO6171
7/27/2023	01:21:03	4610	Reset System Timer		[Timer] Reset System Timer [Reset Reason] Default [Next Late Check Time] 7/27/2023 01:31:02	SO6171
7/27/2023	01:21:03	3680	Reset System Timer	19TH\N 19TH ST	[Timer] Reset System Timer [Reset Reason] Default [Next Late Check Time] 7/27/2023 01:31:02	SO6171
7/27/2023	01:21:04	3110	Reset System Timer	RESSEGUIE\W RESSEGUIE ST	[Timer] Reset System Timer [Reset Reason] Default [Next Late Check Time] 7/27/2023 01:31:02	SO6171
7/27/2023	01:21:04	3452	Reset System Timer	20TH\N 20TH ST	[Timer] Reset System Timer [Reset Reason] Default [Next Late Check Time] 7/27/2023 01:31:02	SO6171
7/27/2023	01:21:04	2311	Reset System Timer	W STATE ST\W STATE ST	[Timer] Reset System Timer [Reset Reason] Default [Next Late Check Time] 7/27/2023 01:31:02	SO6171
7/27/2023	01:21:04	3682	Reset System Timer		[Timer] Reset System Timer [Reset Reason] Default [Next Late Check Time] 7/27/2023 01:31:02	SO6171
7/27/2023	01:21:04	3451	Reset System Timer	32ND\E 32ND ST	[Timer] Reset System Timer [Reset Reason] Default [Next Late Check Time] 7/27/2023 01:31:02	SO6171
7/27/2023	01:21:04	2650	Reset System Timer	19TH\N 19TH ST	[Timer] Reset System Timer [Reset Reason] Default [Next Late Check Time] 7/27/2023 01:31:02	SO6171
7/27/2023	01:21:04	2310	Reset System Timer	17TH\N 17TH ST	[Timer] Reset System Timer [Reset Reason] Default [Next Late Check Time] 7/27/2023 01:31:02	SO6171
7/27/2023	01:21:04	1001	Reset System Timer		[Timer] Reset System Timer [Reset Reason] Default [Next Late Check Time] 7/27/2023 01:31:02	SO6171
7/27/2023	01:21:04	2315	Reset System Timer		[Timer] Reset System Timer [Reset Reason] Default [Next Late Check Time] 7/27/2023 01:31:02	SO6171
7/27/2023	01:21:04	4116	Reset System Timer		[Timer] Reset System Timer [Reset Reason] Default [Next Late Check Time] 7/27/2023 01:31:02	SO6171
7/27/2023	01:21:04	3450	Reset System Timer		[Timer] Reset System Timer [Reset Reason] Default [Next Late Check Time] 7/27/2023 01:31:02	SO6171
7/27/2023	01:21:04	781	Reset System Timer	301 E 50TH ST [G19]	[Timer] Reset System Timer [Reset Reason] Default [Next Late Check Time] 7/27/2023 01:31:02	SO6171
7/27/2023	01:21:04	5117	Reset System Timer	N 20th St	[Timer] Reset System Timer [Reset Reason] Default [Next Late Check Time] 7/27/2023 01:31:02	SO6171
7/27/2023	01:21:04	9010	Reset System Timer	N 17TH ST / W STATE ST	[Timer] Reset System Timer [Reset Reason] Default [Next Late Check Time] 7/27/2023 01:31:02	SO6171
7/27/2023	01:21:04	720	Reset System Timer	18TH\W RESSEGUIE ST	[Timer] Reset System Timer [Reset Reason] Default [Next Late Check Time] 7/27/2023 01:31:02	SO6171
7/27/2023	01:21:04	EG17	Reset System Timer	N 19TH ST / W WASHINGTON ST	[Timer] Reset System Timer [Reset Reason] Default [Next Late Check Time] 7/27/2023 01:31:02	SO6171
7/27/2023	01:21:04	780	Reset System Timer	N 20th St	[Timer] Reset System Timer [Reset Reason] Default [Next Late Check Time] 7/27/2023 01:31:02	SO6171
7/27/2023	01:21:04	EG13	Reset System Timer	TEAGLE COIN AND METALS STE 203]	[Timer] Reset System Timer [Reset Reason] Default [Next Late Check Time] 7/27/2023 01:31:02	SO6171
7/27/2023	01:21:04	S304	Reset System Timer		[Timer] Reset System Timer [Reset Reason] Default [Next Late Check Time] 7/27/2023 01:31:02	SO6171
7/27/2023	01:21:04	S301	Reset System Timer		[Timer] Reset System Timer [Reset Reason] Default [Next Late Check Time] 7/27/2023 01:31:02	SO6171
7/27/2023	01:21:04	3252	Reset System Timer	STATE\W STATE ST	[Timer] Reset System Timer [Reset Reason] Default [Next Late Check Time] 7/27/2023 01:31:02	SO6171
7/27/2023	01:21:04	3914	Reset System Timer	STATE\W STATE ST	[Timer] Reset System Timer [Reset Reason] Default [Next Late Check Time] 7/27/2023 01:31:02	SO6171
7/27/2023	01:21:08	3455	Reset System Timer	MARK STALL DRIVEWAY\N MARK STALL PL	[Timer] Reset System Timer [Reset Reason] Default [Next Late Check Time] 7/27/2023 01:51:08	SO6171
7/27/2023	01:21:08	3111	Reset System Timer	21ST\N 21ST ST	[Timer] Reset System Timer [Reset Reason] Default [Next Late Check Time] 7/27/2023 01:51:08	SO6171
7/27/2023 7/27/2023	01:21:08 01:21:08	3454 2662	Reset System Timer	ELLIS\W ELLIS AVE GARDEN\N GARDEN ST	[Timer] Reset System Timer [Reset Reason] Default [Next Late Check Time] 7/27/2023 01:51:08	SO6171 SO6171
		3459	Reset System Timer		[Timer] Reset System Timer [Reset Reason] Default [Next Late Check Time] 7/27/2023 01:51:08	
7/27/2023	01:21:08		Reset System Timer	STATE\W STATE ST	[Timer] Reset System Timer [Reset Reason] Default [Next Late Check Time] 7/27/2023 01:51:08	SO6171
7/27/2023	01:21:08	2316	Reset System Timer	19TH\N 19TH ST	[Timer] Reset System Timer [Reset Reason] Default [Next Late Check Time] 7/27/2023 01:51:08	SO6171
7/27/2023 7/27/2023	01:21:08 01:21:08	3113 3K91	Reset System Timer	18TH/N 18TH ST	[Timer] Reset System Timer [Reset Reason] Default [Next Late Check Time] 7/27/2023 01:51:08	SO6171 SO6171
7/27/2023	01:21:08	3K91 2651	Reset System Timer	RD ELLISIW ELLIS AVE	[Timer] Reset System Timer [Reset Reason] Default [Next Late Check Time] 7/27/2023 01:51:08	SO6171
7/27/2023	01:21:08	4914	Reset System Timer		[Timer] Reset System Timer [Reset Reason] Default [Next Late Check Time] 7/27/2023 01:51:08	SO6171
7/27/2023	01:21:08	4914 31T7	Reset System Timer Reset System Timer	19TH\N 19TH ST MARK STALL DRIVEWAY\N MARK	[Timer] Reset System Timer [Reset Reason] Default [Next Late Check Time] 7/27/2023 01:51:08	SO6171
7/27/2023	01:21:08	3117	Reset System Timer Reset System Timer	MARK STALL DRIVEWAYIN MARK STALL PL N GARDEN STIN GARDEN ST	[Timer] Reset System Timer [Reset Reason] Default [Next Late Check Time] 7/27/2023 01:51:08 [Timer] Reset System Timer [Reset Reason] Default [Next	SO6171
7/27/2023	01:21:08	2313	Reset System Timer	19TH\N 19TH ST	Late Check Time] 7/27/2023 01:51:08 [Timer] Reset System Timer [Reset Reason] Default [Next	SO6171
7/27/2023	01:21:09	2313	Reset System Timer	19TH/N 19TH ST	Late Check Time] 7/27/2023 01:51:08 [Timer] Reset System Timer [Reset Reason] Default [Next	SO6171
7/27/2023	01:21:09	2654	Reset System Timer		Late Check Time] 7/27/2023 01:51:08 [Timer] Reset System Timer [Reset Reason] Default [Next	SO6171
7/27/2023	01:21:09	4615	Reset System Timer	32ND\E 32ND ST	Late Check Time] 7/27/2023 01:51:08 [Timer] Reset System Timer [Reset Reason] Default [Next	SO6171
7/27/2023	01:21:09	3001	Reset System Timer	17TH\N 17TH ST	Late Check Time] 7/27/2023 01:51:08 [Timer] Reset System Timer [Reset Reason] Default [Next	SO6171
	2		,		Late Check Time] 7/27/2023 01:51:08	

4/4/24, 10:	18 AM		ı	nform Browser : Rep	orts - Incident Report	
7/27/2023	01:21:09	3122	Reset System Timer	ADA\W ADA ST	[Timer] Reset System Timer [Reset Reason] Default [Next	SO6171
7/27/2023	01:21:09	2655	Reset System Timer	RESSEGUIE\W RESSEGUIE ST	Late Check Time] 7/27/2023 01:51:08 [Timer] Reset System Timer [Reset Reason] Default [Next	SO6171
7/27/2023	01:21:09	4614	Reset System Timer	MARK STALL DRIVEWAY\N MARK	Late Check Time] 7/27/2023 01:51:08 [Timer] Reset System Timer [Reset Reason] Default [Next	SO6171
			•	STALL PL	Late Check Time] 7/27/2023 01:51:08	
7/27/2023	01:21:09	4610	Reset System Timer	RESSEGUIE\W RESSEGUIE ST	[Timer] Reset System Timer [Reset Reason] Default [Next Late Check Time] 7/27/2023 01:51:08	SO6171
7/27/2023	01:21:09	3680	Reset System Timer	19TH\N 19TH ST	[Timer] Reset System Timer [Reset Reason] Default [Next Late Check Time] 7/27/2023 01:51:08	SO6171
7/27/2023	01:21:09	3110	Reset System Timer	RESSEGUIE\W RESSEGUIE ST	[Timer] Reset System Timer [Reset Reason] Default [Next Late Check Time] 7/27/2023 01:51:08	SO6171
7/27/2023	01:21:09	3452	Reset System Timer	20TH\N 20TH ST	[Timer] Reset System Timer [Reset Reason] Default [Next Late Check Time] 7/27/2023 01:51:08	SO6171
7/27/2023	01:21:09	2311	Reset System Timer	W STATE ST\W STATE ST	[Timer] Reset System Timer [Reset Reason] Default [Next	SO6171
7/27/2023	01:21:09	3682	Reset System Timer		Late Check Time] 7/27/2023 01:51:08 [Timer] Reset System Timer [Reset Reason] Default [Next	SO6171
7/27/2023	01:21:09	3451	Reset System Timer	32ND\E 32ND ST	Late Check Time] 7/27/2023 01:51:08 [Timer] Reset System Timer [Reset Reason] Default [Next	SO6171
7/27/2023	01:21:09	2650	Reset System Timer	19TH\N 19TH ST	Late Check Time] 7/27/2023 01:51:08 [Timer] Reset System Timer [Reset Reason] Default [Next	SO6171
7/27/2023	01:21:09	2310	Reset System Timer	17TH\N 17TH ST	Late Check Time] 7/27/2023 01:51:08 [Timer] Reset System Timer [Reset Reason] Default [Next	SO6171
7/27/2023	01:21:09	1001	Reset System Timer		Late Check Time] 7/27/2023 01:51:08 [Timer] Reset System Timer [Reset Reason] Default [Next	SO6171
7/27/2023	01:21:09	2315	Reset System Timer		Late Check Time] 7/27/2023 01:51:08 [Timer] Reset System Timer [Reset Reason] Default [Next	SO6171
			•		Late Check Time] 7/27/2023 01:51:08	
7/27/2023	01:21:09	4116	Reset System Timer		[Timer] Reset System Timer [Reset Reason] Default [Next Late Check Time] 7/27/2023 01:51:08	SO6171
7/27/2023	01:21:10	3450	Reset System Timer	19TH\N 19TH ST	[Timer] Reset System Timer [Reset Reason] Default [Next Late Check Time] 7/27/2023 01:51:08	SO6171
7/27/2023	01:21:10	781	Reset System Timer	301 E 50TH ST [G19]	[Timer] Reset System Timer [Reset Reason] Default [Next Late Check Time] 7/27/2023 01:51:08	SO6171
7/27/2023	01:21:10	5117	Reset System Timer	N 20th St	[Timer] Reset System Timer [Reset Reason] Default [Next Late Check Time] 7/27/2023 01:51:08	SO6171
7/27/2023	01:21:10	9010	Reset System Timer	N 17TH ST / W STATE ST	[Timer] Reset System Timer [Reset Reason] Default [Next	SO6171
7/27/2023	01:21:10	720	Reset System Timer	18TH\W RESSEGUIE ST	Late Check Time] 7/27/2023 01:51:08 [Timer] Reset System Timer [Reset Reason] Default [Next	SO6171
7/27/2023	01:21:10	EG17	Reset System Timer	N 19TH ST / W WASHINGTON ST	Late Check Time] 7/27/2023 01:51:08 [Timer] Reset System Timer [Reset Reason] Default [Next	SO6171
7/27/2023	01:21:10	780	Reset System Timer	N 20th St	Late Check Time] 7/27/2023 01:51:08 [Timer] Reset System Timer [Reset Reason] Default [Next	SO6171
7/27/2023	01:21:10	EG13	Reset System Timer		Late Check Time] 7/27/2023 01:51:08 [Timer] Reset System Timer [Reset Reason] Default [Next	SO6171
			•	EAGLE COIN AND METALS STE 203]	Late Check Time] 7/27/2023 01:51:08	
7/27/2023	01:21:10	S304	Reset System Timer		[Timer] Reset System Timer [Reset Reason] Default [Next Late Check Time] 7/27/2023 01:51:08	SO6171
7/27/2023	01:21:10	S301	Reset System Timer		[Timer] Reset System Timer [Reset Reason] Default [Next Late Check Time] 7/27/2023 01:51:08	SO6171
7/27/2023	01:21:10	3252	Reset System Timer		[Timer] Reset System Timer [Reset Reason] Default [Next Late Check Time] 7/27/2023 01:51:08	SO6171
7/27/2023	01:21:10	3914	Reset System Timer	STATE\W STATE ST	[Timer] Reset System Timer [Reset Reason] Default [Next Late Check Time] 7/27/2023 01:51:08	SO6171
7/27/2023 7/27/2023	01:23:14 01:25:03		UserAction UserAction		User clicked Exit/Save User clicked Exit/Save	SO6347 SO6087
7/27/2023	01:25:49	3252	On Scene	N 20th St		3252
7/27/2023 7/27/2023	01:25:57 01:26:31	4614 720	Available On Scene	N 20th St N 20th St	Unit Cleared From Incident 23-0237393	4614 SO6171
7/27/2023 7/27/2023	01:27:25 01:29:47		UserAction UserAction		User clicked Exit/Save User clicked Exit/Save	SO5874 SO6347
7/27/2023 7/27/2023	01:30:35 01:30:54	3914	Available Read Comment	N 20th St	Unit Cleared From Incident 23-0237393 Comment for Incident 080 was Marked as Read.	3914 SO6229
7/27/2023 7/27/2023	01:31:19 01:31:50		Read Comment UserAction	N 20th St	Comment for Incident 080 was marked as read. User clicked Exit/Save	SO6171 SO6249
7/27/2023 7/27/2023	01:32:02 01:35:49		UserAction Incident Late		User clicked Exit/Save Active incident marked as late	SO6229
7/27/2023	01:35:52	0.455	UserAction	MARK OTALL BRIVE MARKANAN MARK	User clicked Exit/Save	SO6171
7/27/2023	01:36:39	3455	Reset System Timer	MARK STALL DRIVEWAY\N MARK STALL PL	[Timer] Reset System Timer [Reset Reason] Default [Next Late Check Time] 7/27/2023 02:06:39	SO6171
7/27/2023	01:36:39	3111	Reset System Timer	21ST\N 21ST ST	[Timer] Reset System Timer [Reset Reason] Default [Next Late Check Time] 7/27/2023 02:06:39	SO6171
7/27/2023	01:36:39	3454	Reset System Timer	ELLIS\W ELLIS AVE	[Timer] Reset System Timer [Reset Reason] Default [Next Late Check Time] 7/27/2023 02:06:39	SO6171
7/27/2023	01:36:40	2662	Reset System Timer	GARDEN\N GARDEN ST	[Timer] Reset System Timer [Reset Reason] Default [Next Late Check Time] 7/27/2023 02:06:39	SO6171
7/27/2023	01:36:40	3459	Reset System Timer	STATE\W STATE ST	[Timer] Reset System Timer [Reset Reason] Default [Next Late Check Time] 7/27/2023 02:06:39	SO6171
7/27/2023	01:36:40	2316	Reset System Timer	19TH\N 19TH ST	[Timer] Reset System Timer [Reset Reason] Default [Next	SO6171
7/27/2023	01:36:40	3113	Reset System Timer	18TH\N 18TH ST	Late Check Time] 7/27/2023 02:06:39 [Timer] Reset System Timer [Reset Reason] Default [Next	SO6171
7/27/2023	01:36:40	3K91	Reset System Timer	BOISE VALLEY RXR\N MAPLE GROVE	Late Check Time] 7/27/2023 02:06:39 [Timer] Reset System Timer [Reset Reason] Default [Next	SO6171
7/27/2023	01:36:40	2651	Reset System Timer	RD ELLIS\W ELLIS AVE	Late Check Time] 7/27/2023 02:06:39 [Timer] Reset System Timer [Reset Reason] Default [Next	SO6171
7/27/2023	01:36:40	4914	Reset System Timer	19TH\N 19TH ST	Late Check Time] 7/27/2023 02:06:39 [Timer] Reset System Timer [Reset Reason] Default [Next	SO6171
				_	Late Check Time] 7/27/2023 02:06:39	
7/27/2023	01:36:40	31T7	Reset System Timer	MARK STALL DRIVEWAY\N MARK STALL PL	[Timer] Reset System Timer [Reset Reason] Default [Next Late Check Time] 7/27/2023 02:06:39	SO6171
7/27/2023	01:36:40	3115	Reset System Timer	N GARDEN ST\N GARDEN ST	[Timer] Reset System Timer [Reset Reason] Default [Next Late Check Time] 7/27/2023 02:06:39	SO6171
7/27/2023	01:36:40	2313	Reset System Timer	19TH\N 19TH ST	[Timer] Reset System Timer [Reset Reason] Default [Next Late Check Time] 7/27/2023 02:06:39	SO6171
7/27/2023	01:36:41	2317	Reset System Timer	19TH\N 19TH ST	[Timer] Reset System Timer [Reset Reason] Default [Next Late Check Time] 7/27/2023 02:06:39	SO6171
7/27/2023	01:36:41	2654	Reset System Timer	RESSEGUIE\W RESSEGUIE ST	[Timer] Reset System Timer [Reset Reason] Default [Next Late Check Time] 7/27/2023 02:06:39	SO6171
7/27/2023	01:36:41	4615	Reset System Timer	MARK STALL DRIVEWAY\N MARK	[Timer] Reset System Timer [Reset Reason] Default [Next	SO6171
7/27/2023	01:36:41	3001	Reset System Timer	STALL PL 17TH\N 17TH ST	Late Check Time] 7/27/2023 02:06:39 [Timer] Reset System Timer [Reset Reason] Default [Next	SO6171
7/27/2023	01:36:41	3122	Reset System Timer	ADA\W ADA ST	Late Check Time] 7/27/2023 02:06:39 [Timer] Reset System Timer [Reset Reason] Default [Next	SO6171
7/27/2023	01:36:41	2655	Reset System Timer	20TH\N 20TH ST	Late Check Time] 7/27/2023 02:06:39 [Timer] Reset System Timer [Reset Reason] Default [Next	SO6171
7/27/2023	01:36:41	4610	Reset System Timer	RESSEGUIE\W RESSEGUIE ST	Late Check Time] 7/27/2023 02:06:39 [Timer] Reset System Timer [Reset Reason] Default [Next	SO6171
					Late Check Time] 7/27/2023 02:06:39	
7/27/2023	01:36:41	3680	Reset System Timer	19TH\N 19TH ST	[Timer] Reset System Timer [Reset Reason] Default [Next Late Check Time] 7/27/2023 02:06:39	SO6171
7/27/2023	01:36:41	3110	Reset System Timer	RESSEGUIE\W RESSEGUIE ST	[Timer] Reset System Timer [Reset Reason] Default [Next Late Check Time] 7/27/2023 02:06:39	SO6171
7/27/2023	01:36:41	3452	Reset System Timer	20TH\N 20TH ST	[Timer] Reset System Timer [Reset Reason] Default [Next Late Check Time] 7/27/2023 02:06:39	SO6171
7/27/2023	01:36:41	2311	Reset System Timer	W STATE ST\W STATE ST	[Timer] Reset System Timer [Reset Reason] Default [Next Late Check Time] 7/27/2023 02:06:39	SO6171
7/27/2023	01:36:41	3682	Reset System Timer		[Timer] Reset System Timer [Reset Reason] Default [Next Late Check Time] 7/27/2023 02:06:39	SO6171
7/27/2023	01:36:41	3451	Reset System Timer	31ST\E 31ST ST	[Timer] Reset System Timer [Reset Reason] Default [Next	SO6171
7/27/2023	01:36:41	2650	Reset System Timer	19TH\N 19TH ST	Late Check Time] 7/27/2023 02:06:39 [Timer] Reset System Timer [Reset Reason] Default [Next	SO6171
					Late Check Time] 7/27/2023 02:06:39	

4/4/24, 10:1	8 AM		I	Inform Browser : - Rep	oorts - Incident Report	
7/27/2023	01:36:41	2310	Reset System Timer	17TH\N 17TH ST	[Timer] Reset System Timer [Reset Reason] Default [Next	SO6171
7/27/2023	01:36:41	1001	Reset System Timer		Late Check Time] 7/27/2023 02:06:39 [Timer] Reset System Timer [Reset Reason] Default [Next	SO6171
7/27/2023	01:36:41	2315	Reset System Timer		Late Check Time] 7/27/2023 02:06:39 [Timer] Reset System Timer [Reset Reason] Default [Next	SO6171
7/27/2023	01:36:42	4116	Reset System Timer		Late Check Time] 7/27/2023 02:06:39 [Timer] Reset System Timer [Reset Reason] Default [Next	SO6171
			ŕ	THAT ACTIVITY	Late Check Time] 7/27/2023 02:06:39	
7/27/2023	01:36:42	3450	Reset System Timer	191H\N 19TH ST	[Timer] Reset System Timer [Reset Reason] Default [Next Late Check Time] 7/27/2023 02:06:39	SO6171
7/27/2023	01:36:42	781	Reset System Timer	301 E 50TH ST [G19]	[Timer] Reset System Timer [Reset Reason] Default [Next Late Check Time] 7/27/2023 02:06:39	SO6171
7/27/2023	01:36:42	5117	Reset System Timer	N 20th St	[Timer] Reset System Timer [Reset Reason] Default [Next Late Check Time] 7/27/2023 02:06:39	SO6171
7/27/2023	01:36:42	9010	Reset System Timer	N 17TH ST / W STATE ST	[Timer] Reset System Timer [Reset Reason] Default [Next Late Check Time] 7/27/2023 02:06:39	SO6171
7/27/2023	01:36:42	720	Reset System Timer	18TH\W RESSEGUIE ST	[Timer] Reset System Timer [Reset Reason] Default [Next Late Check Time] 7/27/2023 02:06:39	SO6171
7/27/2023	01:36:42	EG17	Reset System Timer	N 19TH ST / W WASHINGTON ST	[Timer] Reset System Timer [Reset Reason] Default [Next	SO6171
7/27/2023	01:36:42	780	Reset System Timer	N 20th St	Late Check Time] 7/27/2023 02:06:39 [Timer] Reset System Timer [Reset Reason] Default [Next	SO6171
7/27/2023	01:36:42	EG13	Reset System Timer		Late Check Time] 7/27/2023 02:06:39 [Timer] Reset System Timer [Reset Reason] Default [Next	SO6171
7/27/2023	01:36:42	S304	Reset System Timer	203]	Late Check Time] 7/27/2023 02:06:39 [Timer] Reset System Timer [Reset Reason] Default [Next	SO6171
7/27/2023	01:36:42	S301	Reset System Timer		Late Check Time] 7/27/2023 02:06:39 [Timer] Reset System Timer [Reset Reason] Default [Next	SO6171
7/27/2023	01:36:42	3252	Reset System Timer	MARK STALL DRIVEWAY\N MARK	Late Check Time] 7/27/2023 02:06:39 [Timer] Reset System Timer [Reset Reason] Default [Next	SO6171
7/27/2023	01:38:21		UserAction	STALL PL	Late Check Time] 7/27/2023 02:06:39 User clicked Exit/Save	SO6171
7/27/2023 7/27/2023	01:40:10 01:40:39		UserAction Read Comment		User clicked Exit/Save Comment for Incident 080 was Marked as Read.	SO6228 SO6229
7/27/2023	01:40:58	4610	Available	N 20th St	Unit Cleared From Incident 23-0237393	SO6249
7/27/2023 7/27/2023	01:41:03 01:41:29	2316	Available UserAction	N 20th St	Unit Cleared From Incident 23-0237393 User clicked Exit/Save	SO6249 SO6087
7/27/2023 7/27/2023	01:41:31 01:41:39	3455	Read Comment Reset System Timer	N 20th St MARK STALL DRIVEWAY\N MARK	Comment for Incident 080 was marked as read. [Timer] Reset System Timer [Reset Reason] Default [Next	SO6171 SO6171
7/27/2023	01:41:39	3111	Reset System Timer	STALL PL 21ST\N 21ST ST	Late Check Time] 7/27/2023 01:51:39 [Timer] Reset System Timer [Reset Reason] Default [Next	SO6171
7/27/2023	01:41:39	3454	Reset System Timer	ELLIS\W ELLIS AVE	Late Check Time] 7/27/2023 01:51:39 [Timer] Reset System Timer [Reset Reason] Default [Next	SO6171
7/27/2023	01:41:39	2662	Reset System Timer	CHINDEN\W CHINDEN BLVD	Late Check Time] 7/27/2023 01:51:39 [Timer] Reset System Timer [Reset Reason] Default [Next	SO6171
7/27/2023	01:41:39	3459	Reset System Timer	STATE\W STATE ST	Late Check Time] 7/27/2023 01:51:39 [Timer] Reset System Timer [Reset Reason] Default [Next	SO6171
7/27/2023	01:41:39	3113	Reset System Timer	18TH\N 18TH ST	Late Check Time] 7/27/2023 01:51:39 [Timer] Reset System Timer [Reset Reason] Default [Next	SO6171
7/27/2023	01:41:39	3K91	Reset System Timer	MARK STALL DRIVEWAY\N MARK	Late Check Time] 7/27/2023 01:51:39 [Timer] Reset System Timer [Reset Reason] Default [Next	SO6171
7/27/2023	01:41:39	2651	Reset System Timer	STALL PL ELLIS\W ELLIS AVE	Late Check Time] 7/27/2023 01:51:39 [Timer] Reset System Timer [Reset Reason] Default [Next	SO6171
7/27/2023	01:41:39	4914	Reset System Timer	19TH\N 19TH ST	Late Check Time] 7/27/2023 01:51:39 [Timer] Reset System Timer [Reset Reason] Default [Next	SO6171
7/27/2023	01:41:39	31T7	Reset System Timer	MARK STALL DRIVEWAY\N MARK	Late Check Time] 7/27/2023 01:51:39 [Timer] Reset System Timer [Reset Reason] Default [Next	SO6171
7/27/2023	01:41:40	3115	Reset System Timer	STALL PL MARK STALL DRIVEWAY\N MARK	Late Check Time] 7/27/2023 01:51:39 [Timer] Reset System Timer [Reset Reason] Default [Next	SO6171
7/27/2023	01:41:40	2313	Reset System Timer	STALL PL 19TH\N 19TH ST	Late Check Time] 7/27/2023 01:51:39 [Timer] Reset System Timer [Reset Reason] Default [Next	SO6171
7/27/2023	01:41:40	2317	Reset System Timer	19TH\N 19TH ST	Late Check Time] 7/27/2023 01:51:39 [Timer] Reset System Timer [Reset Reason] Default [Next	SO6171
7/27/2023	01:41:40	2654	Reset System Timer	RESSEGUIE\W RESSEGUIE ST	Late Check Time] 7/27/2023 01:51:39 [Timer] Reset System Timer [Reset Reason] Default [Next	SO6171
7/27/2023	01:41:40	4615	Reset System Timer	MARK STALL DRIVEWAY\N MARK	Late Check Time] 7/27/2023 01:51:39 [Timer] Reset System Timer [Reset Reason] Default [Next	SO6171
7/27/2023	01:41:40	3001	Reset System Timer	STALL PL 17TH\N 17TH ST	Late Check Time] 7/27/2023 01:51:39 [Timer] Reset System Timer [Reset Reason] Default [Next	SO6171
7/27/2023	01:41:40	3122	Reset System Timer	ADA\W ADA ST	Late Check Time] 7/27/2023 01:51:39 [Timer] Reset System Timer [Reset Reason] Default [Next	SO6171
7/27/2023	01:41:40	2655	,		Late Check Time] 7/27/2023 01:51:39 [Timer] Reset System Timer [Reset Reason] Default [Next	SO6171
7/27/2023	01:41:40		Reset System Timer	20TH/N 20TH ST 19TH/N 19TH ST	Late Check Time] 7/27/2023 01:51:39	SO6171
	01:41:41	3680	Reset System Timer	_	[Timer] Reset System Timer [Reset Reason] Default [Next Late Check Time] 7/27/2023 01:51:39	
7/27/2023		3110	Reset System Timer	RESSEGUIE\W RESSEGUIE ST	[Timer] Reset System Timer [Reset Reason] Default [Next Late Check Time] 7/27/2023 01:51:39	SO6171
7/27/2023	01:41:41	3452	Reset System Timer	20TH\N 20TH ST	[Timer] Reset System Timer [Reset Reason] Default [Next Late Check Time] 7/27/2023 01:51:39	SO6171
7/27/2023	01:41:41	2311	Reset System Timer	W STATE ST\W STATE ST	[Timer] Reset System Timer [Reset Reason] Default [Next Late Check Time] 7/27/2023 01:51:39	SO6171
7/27/2023	01:41:41	3682	Reset System Timer		[Timer] Reset System Timer [Reset Reason] Default [Next Late Check Time] 7/27/2023 01:51:39	SO6171
7/27/2023	01:41:41	3451	Reset System Timer	LIBERTY\W EMERALD ST	[Timer] Reset System Timer [Reset Reason] Default [Next Late Check Time] 7/27/2023 01:51:39	SO6171
7/27/2023	01:41:41	2650	Reset System Timer	19TH\N 19TH ST	[Timer] Reset System Timer [Reset Reason] Default [Next Late Check Time] 7/27/2023 01:51:39	SO6171
7/27/2023	01:41:41	2310	Reset System Timer	17TH\N 17TH ST	[Timer] Reset System Timer [Reset Reason] Default [Next Late Check Time] 7/27/2023 01:51:39	SO6171
7/27/2023	01:41:41	1001	Reset System Timer		[Timer] Reset System Timer [Reset Reason] Default [Next Late Check Time] 7/27/2023 01:51:39	SO6171
7/27/2023	01:41:41	2315	Reset System Timer		[Timer] Reset System Timer [Reset Reason] Default [Next Late Check Time] 7/27/2023 01:51:39	SO6171
7/27/2023	01:41:41	4116	Reset System Timer		[Timer] Reset System Timer [Reset Reason] Default [Next Late Check Time] 7/27/2023 01:51:39	SO6171
7/27/2023	01:41:41	3450	Reset System Timer	191H∖N 19TH ST	[Timer] Reset System Timer [Reset Reason] Default [Next Late Check Time] 7/27/2023 01:51:39	SO6171
7/27/2023	01:41:41	781	Reset System Timer	301 E 50TH ST [G19]	[Timer] Reset System Timer [Reset Reason] Default [Next Late Check Time] 7/27/2023 01:51:39	SO6171
7/27/2023	01:41:41	5117	Reset System Timer	N 20th St	[Timer] Reset System Timer [Reset Reason] Default [Next Late Check Time] 7/27/2023 01:51:39	SO6171
7/27/2023	01:41:41	9010	Reset System Timer	N 17TH ST / W STATE ST	[Timer] Reset System Timer [Reset Reason] Default [Next Late Check Time] 7/27/2023 01:51:39	SO6171
7/27/2023	01:41:41	720	Reset System Timer	18TH\W RESSEGUIE ST	[Timer] Reset System Timer [Reset Reason] Default [Next Late Check Time] 7/27/2023 01:51:39	SO6171
7/27/2023	01:41:41	EG17	Reset System Timer	N 19TH ST / W WASHINGTON ST	[Timer] Reset System Timer [Reset Reason] Default [Next Late Check Time] 7/27/2023 01:51:39	SO6171
7/27/2023	01:41:41	780	Reset System Timer	N 20th St	[Timer] Reset System Timer [Reset Reason] Default [Next Late Check Time] 7/27/2023 01:51:39	SO6171
7/27/2023	01:41:41	EG13	Reset System Timer		[Timer] Reset System Timer [Reset Reason] Default [Next Late Check Time] 7/27/2023 01:51:39	SO6171
7/27/2023	01:41:42	S304	Reset System Timer		[Timer] Reset System Timer [Reset Reason] Default [Next	SO6171
7/27/2023	01:41:42	S301	Reset System Timer		Late Check Time] 7/27/2023 01:51:39 [Timer] Reset System Timer [Reset Reason] Default [Next Late Check Time] 7/27/2023 01:51:30	SO6171
7/27/2023	01:41:42	3252	Reset System Timer	MARK STALL DRIVEWAY\N MARK STALL PL	Late Check Time] 7/27/2023 01:51:39 [Timer] Reset System Timer [Reset Reason] Default [Next Late Check Time] 7/27/2023 01:51:30	SO6171
7/27/2023	01:41:56	3252	Available	N 20th St	Late Check Time] 7/27/2023 01:51:39 Unit Cleared From Incident 23-0237393 User clicked Exit(Save	3252 SO6171
7/27/2023 7/27/2023 7/27/2023	01:42:08 01:45:22 01:46:38		UserAction UserAction UserAction		User clicked Exit/Save User clicked Exit/Save	SO6347 SO6229
7/27/2023 7/27/2023	01:46:38 01:50:21	3115	Enroute	N 20th St	User clicked Exit/Save Responding From = FAIRVIEW\W FAIRVIEW AVE.	3115

4/4/24, 10:	:18 AM		Inform	Inform Browser : Reports - Incident Report			
7/27/2023 7/27/2023	01:50:42 01:51:39		UserAction Incident Late		User clicked Exit/Save Active incident marked as late	SO6171	
7/27/2023 7/27/2023	01:52:27 01:52:28	3115	On Scene Incident Late	N 20th St	Active incident marked as late	3115	
7/27/2023 7/27/2023	01:52:58 01:53:01	2650 3455	C4NF - Code 4 No Further Reset System Timer	19TH\N 19TH ST MARK STALL DRIVEWAY\N MARK	TimeStamp by 2650: C4NF - Code 4 No Further [Timer] Reset System Timer [Reset Reason] Default [Next	SO6087 SO6087	
7/27/2023	01:53:01	3111	Reset System Timer	STALL PL 21ST\N 21ST ST	Late Check Time] 7/28/2023 01:53:00 [Timer] Reset System Timer [Reset Reason] Default [Next	SO6087	
7/27/2023	01:53:01	3454	Reset System Timer	ELLIS\W ELLIS AVE	Late Check Time] 7/28/2023 01:53:00 [Timer] Reset System Timer [Reset Reason] Default [Next	SO6087	
7/27/2023	01:53:01	2662	Reset System Timer	CHINDEN\W CHINDEN BLVD	Late Check Time] 7/28/2023 01:53:00 [Timer] Reset System Timer [Reset Reason] Default [Next	SO6087	
7/27/2023	01:53:01	3459	Reset System Timer	STATE\W STATE ST	Late Check Time] 7/28/2023 01:53:00 [Timer] Reset System Timer [Reset Reason] Default [Next	SO6087	
7/27/2023	01:53:01	3113	Reset System Timer	18TH\N 18TH ST	Late Check Time] 7/28/2023 01:53:00 [Timer] Reset System Timer [Reset Reason] Default [Next Late Check Time] 7/28/2023 01:53:00	SO6087	
7/27/2023	01:53:02	3K91	Reset System Timer	MARK STALL DRIVEWAY\N MARK STALL PL	[Timer] Reset System Timer [Reset Reason] Default [Next Late Check Time] 7/28/2023 01:53:00	SO6087	
7/27/2023	01:53:02	2651	Reset System Timer	ELLIS\W ELLIS AVE	[Timer] Reset System Timer [Reset Reason] Default [Next Late Check Time] 7/28/2023 01:53:00	SO6087	
7/27/2023	01:53:02	4914	Reset System Timer	W WASHINGTON ST\W WASHINGTON ST	[Timer] Reset System Timer [Reset Reason] Default [Next Late Check Time] 7/28/2023 01:53:00	SO6087	
7/27/2023	01:53:02	31T7	Reset System Timer	MARK STALL DRIVEWAY\N MARK STALL PL	[Timer] Reset System Timer [Reset Reason] Default [Next Late Check Time] 7/28/2023 01:53:00	SO6087	
7/27/2023	01:53:02	3115	Reset System Timer	21ST\N 21ST ST	[Timer] Reset System Timer [Reset Reason] Default [Next Late Check Time] 7/28/2023 01:53:00	SO6087	
7/27/2023	01:53:02	2313	Reset System Timer	19TH\N 19TH ST	[Timer] Reset System Timer [Reset Reason] Default [Next Late Check Time] 7/28/2023 01:53:00	SO6087	
7/27/2023 7/27/2023	01:53:02 01:53:02	2317 2654	Reset System Timer	19TH\N 19TH ST RESSEGUIE\W RESSEGUIE ST	[Timer] Reset System Timer [Reset Reason] Default [Next Late Check Time] 7/28/2023 01:53:00 [Timer] Reset System Timer [Reset Reason] Default [Next	SO6087 SO6087	
7/27/2023	01:53:02	4615	Reset System Timer Reset System Timer	MARK STALL DRIVEWAY\N MARK	Late Check Time] 7/28/2023 01:53:00 [Timer] Reset System Timer [Reset Reason] Default [Next	SO6087	
7/27/2023	01:53:02	3001	Reset System Timer	STALL PL 17TH\N 17TH ST	Late Check Time] 7/28/2023 01:53:00 [Timer] Reset System Timer [Reset Reason] Default [Next	SO6087	
7/27/2023	01:53:02	3122	Reset System Timer	ADA\W ADA ST	Late Check Time] 7/28/2023 01:53:00 [Timer] Reset System Timer [Reset Reason] Default [Next	SO6087	
7/27/2023	01:53:02	2655	Reset System Timer	20TH\N 20TH ST	Late Check Time] 7/28/2023 01:53:00 [Timer] Reset System Timer [Reset Reason] Default [Next	SO6087	
7/27/2023	01:53:02	3680	Reset System Timer	19TH\N 19TH ST	Late Check Time] 7/28/2023 01:53:00 [Timer] Reset System Timer [Reset Reason] Default [Next	SO6087	
7/27/2023	01:53:02	3110	Reset System Timer	RESSEGUIE\W RESSEGUIE ST	Late Check Time] 7/28/2023 01:53:00 [Timer] Reset System Timer [Reset Reason] Default [Next	SO6087	
7/27/2023	01:53:02	3452	Reset System Timer	20TH\N 20TH ST	Late Check Time] 7/28/2023 01:53:00 [Timer] Reset System Timer [Reset Reason] Default [Next	SO6087	
7/27/2023	01:53:02	2311	Reset System Timer	W STATE ST\W STATE ST	Late Check Time] 7/28/2023 01:53:00 [Timer] Reset System Timer [Reset Reason] Default [Next	SO6087	
7/27/2023	01:53:02	3682	Reset System Timer		Late Check Time] 7/28/2023 01:53:00 [Timer] Reset System Timer [Reset Reason] Default [Next	SO6087	
7/27/2023	01:53:02	3451	Reset System Timer	MARK STALL DRIVEWAY\N MARK STALL PL	Late Check Time] 7/28/2023 01:53:00 [Timer] Reset System Timer [Reset Reason] Default [Next Late Check Time] 7/28/2023 01:53:00	SO6087	
7/27/2023	01:53:02	2650	Reset System Timer	19TH\N 19TH ST	[Timer] Reset System Timer [Reset Reason] Default [Next Late Check Time] 7/28/2023 01:53:00	SO6087	
7/27/2023	01:53:02	2310	Reset System Timer	17TH\N 17TH ST	[Timer] Reset System Timer [Reset Reason] Default [Next Late Check Time] 7/28/2023 01:53:00	SO6087	
7/27/2023	01:53:02	1001	Reset System Timer	LI	[Timer] Reset System Timer [Reset Reason] Default [Next Late Check Time] 7/28/2023 01:53:00	SO6087	
7/27/2023	01:53:02	2315	Reset System Timer		[Timer] Reset System Timer [Reset Reason] Default [Next Late Check Time] 7/28/2023 01:53:00	SO6087	
7/27/2023	01:53:03	4116	Reset System Timer	LJ	[Timer] Reset System Timer [Reset Reason] Default [Next Late Check Time] 7/28/2023 01:53:00	SO6087	
7/27/2023	01:53:03	3450	Reset System Timer	T9TH/N 19TH ST	[Timer] Reset System Timer [Reset Reason] Default [Next Late Check Time] 7/28/2023 01:53:00	SO6087	
7/27/2023	01:53:03	781	Reset System Timer	301 E 50TH ST [G19]	[Timer] Reset System Timer [Reset Reason] Default [Next Late Check Time] 7/28/2023 01:53:00	SO6087	
7/27/2023	01:53:03	5117	Reset System Timer	N 20th St	[Timer] Reset System Timer [Reset Reason] Default [Next Late Check Time] 7/28/2023 01:53:00	SO6087	
7/27/2023 7/27/2023	01:53:03 01:53:03	9010 720	Reset System Timer Reset System Timer	N 17TH ST / W STATE ST 18TH\W RESSEGUIE ST	[Timer] Reset System Timer [Reset Reason] Default [Next Late Check Time] 7/28/2023 01:53:00 [Timer] Reset System Timer [Reset Reason] Default [Next	SO6087 SO6087	
7/27/2023	01:53:03	FG17	Reset System Timer	N 19TH ST / W WASHINGTON ST	Late Check Time] 7/28/2023 01:53:00 [Timer] Reset System Timer [Reset Reason] Default [Next	SO6087	
7/27/2023	01:53:03	780	Reset System Timer	N 20th St	Late Check Time] 7/28/2023 01:53:00 [Timer] Reset System Timer [Reset Reason] Default [Next	SO6087	
7/27/2023	01:53:03	EG13	Reset System Timer		Late Check Time] 7/28/2023 01:53:00 [Timer] Reset System Timer [Reset Reason] Default [Next	SO6087	
7/27/2023	01:53:03	S304	Reset System Timer		Late Check Time] 7/28/2023 01:53:00 [Timer] Reset System Timer [Reset Reason] Default [Next	SO6087	
7/27/2023	01:53:03	S301	Reset System Timer	I	Late Check Time] 7/28/2023 01:53:00 [Timer] Reset System Timer [Reset Reason] Default [Next	SO6087	
7/27/2023	01:53:21	3451	Available	J N 20th St	Late Check Time] 7/28/2023 01:53:00 Unit Cleared From Incident 23-0237393	SO6229	
7/27/2023	01:53:21 01:53:21	3451 3451	Reassign Vehicle	MARK STALL DRIVEWAY\N MARK STALL PL	ReAssign Reason: CANP - Cancel/Clear ReAssign Reason: CANP - Cancel/Clear	SO6229 SO6229	
7/27/2023 7/27/2023	01:53:26	2313	Reassign Response [Query]	MARK STALL DRIVEWAY\N MARK STALL PL 19TH\N 19TH ST	Mobile - Person Inquiry	BP993	
7/27/2023	01:53:26	2010	Supplemental Information	N 20th St	L	TIMSInterface	
7/27/2023	01:54:41	3680	Available	N 20th St	Unit Cleared From Incident 23-0237393	SO6171	
7/27/2023 7/27/2023	01:55:18 01:56:25		UserAction UserAction		User clicked Exit/Save User clicked Exit/Save	SO5960 SO6171	
7/27/2023 7/27/2023	02:00:13 02:00:24		Read Comment UserAction		Comment for Incident 080 was Marked as Read. User clicked Exit/Save	SO6229 SO6229	
7/27/2023 7/27/2023	02:04:25 02:04:27		Read Comment Supplemental Information	N 20th St N 20th St	Comment for Incident 080 was marked as read. Supplemental Vehicle record 1120451 was added for license	SO6171 TTMSInterface	
7/27/2023	02:04:27	2311	[Query]		plate PL - Venicle Plate Inquiry	SO6171	
7/27/2023	02:04:27		License Plate	N 20th St	Plate Number has been added.	TTMSInterface	
7/27/2023 7/27/2023	02:04:33 02:05:10	31T7	UserAction Available	N 20th St	User clicked Exit/Save Unit Cleared From Incident 23-0237393	SO6171 31T7 SO6171	
7/27/2023 7/27/2023 7/27/2023	02:07:03 02:08:28 02:10:58		UserAction Read Comment UserAction		User clicked Exit/Save Comment for Incident 080 was Marked as Read. User clicked Exit/Save	SO6171 SO6229 SO6229	
7/27/2023 7/27/2023 7/27/2023	02:10:58 02:14:03 02:18:05	2662	UserAction UserAction Enroute 2nd Loc	333 N MARK STALL PL	User clicked Exit/Save	SO6229 SO6171 2662	
7/27/2023 7/27/2023 7/27/2023	02:18:05 02:18:05 02:19:52	2002	Read Comment UserAction	N 20th St	Incident ID = 5181080, 43.608135, -116.301522, , Comment for Incident 080 was marked as read. User clicked Exit/Save	Mobile1 SO6171	
7/27/2023 7/27/2023 7/27/2023	02:32:12 02:32:54	2662	UserAction Arrived 2nd Loc	333 N MARK STALL PL	User clicked Exit/Save User clicked Exit/Save Incident ID = 5181080, 43.608135, -116.301522, ,	SO6171 2662	
7/27/2023 7/27/2023 7/27/2023	02:33:05 02:39:29	2662 S304	Arrived 21d Loc Available Enroute 2nd Loc	N 20th St	Unit Cleared From Incident 23-0237393 Incident ID = 5181080, 301 E 50TH ST 43644398,	2662 SO6347	
7/27/2023	02:40:00	4116	Enroute 2nd Loc	ALBERTSONS 1650 W STATE	116263954, Incident ID = 5181080, 1650 W STATE ST 43624617,	SO6171	
7/27/2023	02:42:08		UserAction		116209628, User clicked Exit/Save	SO6350	
7/27/2023	02:44:00		UserAction		User clicked Exit/Save	SO4232	

4/4/24, 10:1	8 AM			Inform Browser : Rep	ports - Incident Report	
7/27/2023	02:44:58	S304	Arrived 2nd Loc	G19	Incident ID = 5181080, 301 E 50TH ST 43.644398,	SO6229
7/27/2023	02:45:34		UserAction		-116.263954, , User clicked Exit/Save	SO6171
7/27/2023 7/27/2023	02:54:59 02:55:12	3455	Incident Late Reset System Timer	FRANKLIN\W FRANKLIN RD	Active incident marked as late [Timer] Reset System Timer [Reset Reason] Default [Next	SO5960
7/27/2023	02:55:12	3111	Reset System Timer	MARK STALL DRIVEWAY\N MARK	Late Check Time] 7/27/2023 03:25:12 [Timer] Reset System Timer [Reset Reason] Default [Next	SO5960
7/27/2023	02:55:12	3454	Reset System Timer	STALL PL EMERALD\W EMERALD ST	Late Check Time] 7/27/2023 03:25:12 [Timer] Reset System Timer [Reset Reason] Default [Next	SO5960
7/27/2023	02:55:12	3459	Reset System Timer	19TH\N 19TH ST	Late Check Time] 7/27/2023 03:25:12 [Timer] Reset System Timer [Reset Reason] Default [Next	SO5960
7/27/2023	02:55:12	3113	Reset System Timer	18TH\N 18TH ST	Late Check Time] 7/27/2023 03:25:12 [Timer] Reset System Timer [Reset Reason] Default [Next	SO5960
7/27/2023	02:55:12	3K91	Reset System Timer	MARK STALL DRIVEWAY\N MARK	Late Check Time] 7/27/2023 03:25:12 [Timer] Reset System Timer [Reset Reason] Default [Next	SO5960
7/27/2023	02:55:12	2651	Reset System Timer	STALL PL 20TH\N 20TH ST	Late Check Time] 7/27/2023 03:25:12 [Timer] Reset System Timer [Reset Reason] Default [Next	SO5960
7/27/2023	02:55:12	4914	Reset System Timer	19TH/N 19TH ST	Late Check Time] 7/27/2023 03:25:12 [Timer] Reset System Timer [Reset Reason] Default [Next	SO5960
7/27/2023	02:55:12	3115	Reset System Timer	21ST\N 21ST ST	Late Check Time] 7/27/2023 03:25:12 [Timer] Reset System Timer [Reset Reason] Default [Next	SO5960
7/27/2023	02:55:12	2313	Reset System Timer	17TH\N 17TH ST	Late Check Time] 7/27/2023 03:25:12 [Timer] Reset System Timer [Reset Reason] Default [Next	SO5960
7/27/2023	02:55:12	2317		19TH/N 19TH ST	Late Check Time] 7/27/2023 03:25:12 [Timer] Reset System Timer [Reset Reason] Default [Next	SO5960
7/27/2023			Reset System Timer	<u> </u>	Late Check Time] 7/27/2023 03:25:12	
	02:55:12	2654	Reset System Timer	17TH\N 17TH ST	[Timer] Reset System Timer [Reset Reason] Default [Next Late Check Time] 7/27/2023 03:25:12	SO5960
7/27/2023	02:55:12	4615	Reset System Timer	MARK STALL DRIVEWAY\N MARK STALL PL	[Timer] Reset System Timer [Reset Reason] Default [Next Late Check Time] 7/27/2023 03:25:12	SO5960
7/27/2023	02:55:12	3001	Reset System Timer	17TH\N 17TH ST	[Timer] Reset System Timer [Reset Reason] Default [Next Late Check Time] 7/27/2023 03:25:12	SO5960
7/27/2023	02:55:12	3122	Reset System Timer	ADA\W ADA ST	[Timer] Reset System Timer [Reset Reason] Default [Next Late Check Time] 7/27/2023 03:25:12	SO5960
7/27/2023	02:55:12	2655	Reset System Timer	20TH\N 20TH ST	[Timer] Reset System Timer [Reset Reason] Default [Next Late Check Time] 7/27/2023 03:25:12	SO5960
7/27/2023	02:55:12	3110	Reset System Timer	W STATE ST\N 16TH ST	[Timer] Reset System Timer [Reset Reason] Default [Next Late Check Time] 7/27/2023 03:25:12	SO5960
7/27/2023	02:55:12	3452	Reset System Timer	20TH\N 20TH ST	[Timer] Reset System Timer [Reset Reason] Default [Next Late Check Time] 7/27/2023 03:25:12	SO5960
7/27/2023	02:55:12	2311	Reset System Timer	333 MARK STALLIN MARK STALL PL	[Timer] Reset System Timer [Reset Reason] Default [Next Late Check Time] 7/27/2023 03:25:12	SO5960
7/27/2023	02:55:12	3682	Reset System Timer		[Timer] Reset System Timer [Reset Reason] Default [Next Late Check Time] 7/27/2023 03:25:12	SO5960
7/27/2023	02:55:13	2650	Reset System Timer	19TH\N 19TH ST	[Timer] Reset System Timer [Reset Reason] Default [Next Late Check Time] 7/27/2023 03:25:12	SO5960
7/27/2023	02:55:13	2310	Reset System Timer	MARK STALL DRIVEWAY\N MARK STALL PL	[Timer] Reset System Timer [Reset Reason] Default [Next Late Check Time] 7/27/2023 03:25:12	SO5960
7/27/2023	02:55:13	1001	Reset System Timer	OTALL E	[Timer] Reset System Timer [Reset Reason] Default [Next Late Check Time] 7/27/2023 03:25:12	SO5960
7/27/2023	02:55:13	2315	Reset System Timer	MARK STALL DRIVEWAY\N MARK STALL PL	[Timer] Reset System Timer [Reset Reason] Default [Next	SO5960
7/27/2023	02:55:13	4116	Reset System Timer	STALL FL	Late Check Time] 7/27/2023 03:25:12 [Timer] Reset System Timer [Reset Reason] Default [Next Late Check Time] 7/27/2023 03:25:42	SO5960
7/27/2023	02:55:13	3450	Reset System Timer	17TH\N 17TH ST	Late Check Time] 7/27/2023 03:25:12 [Timer] Reset System Timer [Reset Reason] Default [Next	SO5960
7/27/2023	02:55:13	781	Reset System Timer	301 E 50TH ST [G19]	Late Check Time] 7/27/2023 03:25:12 [Timer] Reset System Timer [Reset Reason] Default [Next	SO5960
7/27/2023	02:55:13	5117	Reset System Timer	N 20th St	Late Check Time] 7/27/2023 03:25:12 [Timer] Reset System Timer [Reset Reason] Default [Next	SO5960
7/27/2023	02:55:13	9010	Reset System Timer	E 50TH ST\N ALWORTH ST	Late Check Time] 7/27/2023 03:25:12 [Timer] Reset System Timer [Reset Reason] Default [Next	SO5960
7/27/2023	02:55:13	720	Reset System Timer	18TH\W RESSEGUIE ST	Late Check Time] 7/27/2023 03:25:12 [Timer] Reset System Timer [Reset Reason] Default [Next	SO5960
7/27/2023	02:55:13	EG17	Reset System Timer	N 19TH ST / W WASHINGTON ST	Late Check Time] 7/27/2023 03:25:12 [Timer] Reset System Timer [Reset Reason] Default [Next	SO5960
7/27/2023	02:55:13	780	Reset System Timer	N 20th St	Late Check Time] 7/27/2023 03:25:12 [Timer] Reset System Timer [Reset Reason] Default [Next	SO5960
7/27/2023	02:55:13	EG13	Reset System Timer		Late Check Time] 7/27/2023 03:25:12 [Timer] Reset System Timer [Reset Reason] Default [Next	SO5960
7/27/2023	02:55:13	S304	Reset System Timer	[EAGLE COIN AND METALS STE 203] 301 E 50TH ST [G19]	Late Check Time] 7/27/2023 03:25:12 [Timer] Reset System Timer [Reset Reason] Default [Next	SO5960
7/27/2023	02:55:13	S301	Reset System Timer		Late Check Time] 7/27/2023 03:25:12 [Timer] Reset System Timer [Reset Reason] Default [Next	SO5960
7/27/2023	02:57:48	2311	Available	N 20th St	Late Check Time] 7/27/2023 03:25:12 Unit Cleared From Incident 23-0237393	2311
7/27/2023 7/27/2023	02:58:06 02:58:40		UserAction UserAction	•	User clicked Exit/Save User clicked Exit/Save	SO6228 SO6229
7/27/2023 7/27/2023	03:00:15 03:00:48		UserAction UserAction		User clicked Exit/Save User clicked Exit/Save	SO6171 SO6171
7/27/2023 7/27/2023	03:01:09 03:03:06	3K91	UserAction Available	N 20th St	User clicked Exit/Save Unit Cleared From Incident 23-0237393	SO6347 3K91
7/27/2023 7/27/2023	03:04:18 03:06:18	0.10	UserAction UserAction	11 25311 51	User clicked Exit/Save User clicked Exit/Save	SO6347 SO6228
7/27/2023 7/27/2023	03:10:21 03:10:56	2654	Available UserAction	N 20th St	Unit Cleared From Incident 23-0237393 User clicked Exit/Save	2654 SO6171
7/27/2023 7/27/2023 7/27/2023	03:11:38		UserAction		User clicked Exit/Save User clicked Exit/Save	SO6171
7/27/2023	03:14:12 03:14:26	3454	UserAction Available	N 20th St	Unit Cleared From Incident 23-0237393	SO6228 SO6228
7/27/2023 7/27/2023	03:16:06 03:16:55	EG17 1001	Available Available UserAction	N 20th St N 20th St	Unit Cleared From Incident 23-0237393 Unit Cleared From Incident 23-0237393	SO6229 SO6087
7/27/2023 7/27/2023	03:17:48 03:24:15	3914	Dispatched	FEDERAL RAMP\FEDERAL RAMP RD		SO6228 SO5960
7/27/2023 7/27/2023	03:24:15 03:24:16	3914 3914	Update Sector Enroute	N 20th St N 20th St	From Sector BENCH to VALLEY Responding From = FEDERAL RAMP\FEDERAL RAMP RD.	
7/27/2023	03:24:16	3455	Unit Backed up	MARK STALL DRIVEWAY\N MARK STALL PL	Backed up with 3914	SO5960
7/27/2023 7/27/2023	03:24:33 03:25:12	3914	Enroute 2nd Loc Incident Late	N 20TH ST	Incident ID = 5181080, 43627346, 116213158, Active incident marked as late	SO5960
7/27/2023	03:25:23	3455	Reset System Timer	MARK STALL DRIVEWAY\N MARK STALL PL	[Timer] Reset System Timer [Reset Reason] Default [Next Late Check Time] 7/28/2023 03:21:18	SO5960
7/27/2023	03:25:23	3111	Reset System Timer	MARK STALL DRIVEWAY\N MARK STALL PL	[Timer] Reset System Timer [Reset Reason] Default [Next Late Check Time] 7/28/2023 03:21:18	SO5960
7/27/2023	03:25:23	3459	Reset System Timer	19TH\N 19TH ST	[Timer] Reset System Timer [Reset Reason] Default [Next Late Check Time] 7/28/2023 03:21:18	SO5960
7/27/2023	03:25:23	3113	Reset System Timer	8TH\N 18TH ST	[Timer] Reset System Timer [Reset Reason] Default [Next Late Check Time] 7/28/2023 03:21:18	SO5960
7/27/2023	03:25:23	2651	Reset System Timer	20TH\N 20TH ST	[Timer] Reset System Timer [Reset Reason] Default [Next Late Check Time] 7/28/2023 03:21:18	SO5960
7/27/2023	03:25:23	4914	Reset System Timer	19TH\N 19TH ST	[Timer] Reset System Timer [Reset Reason] Default [Next Late Check Time] 7/28/2023 03:21:18	SO5960
7/27/2023	03:25:23	3115	Reset System Timer	21ST\N 21ST ST	[Timer] Reset System Timer [Reset Reason] Default [Next Late Check Time] 7/28/2023 03:21:18	SO5960
7/27/2023	03:25:23	2313	Reset System Timer	EMERALD\W EMERALD ST	[Timer] Reset System Timer [Reset Reason] Default [Next Late Check Time] 7/28/2023 03:21:18	SO5960
7/27/2023	03:25:23	2317	Reset System Timer	9TH\N 19TH ST	[Timer] Reset System Timer [Reset Reason] Default [Next Late Check Time] 7/28/2023 03:21:18	SO5960
7/27/2023	03:25:23	4615	Reset System Timer	MARK STALL DRIVEWAY\N MARK STALL PL	[Timer] Reset System Timer [Reset Reason] Default [Next Late Check Time] 7/28/2023 03:21:18	SO5960
7/27/2023	03:25:23	3001	Reset System Timer	17TH\N 17TH ST	[Timer] Reset System Timer [Reset Reason] Default [Next	SO5960
7/27/2023	03:25:23	3122	Reset System Timer	ADA\W ADA ST	Late Check Time] 7/28/2023 03:21:18 [Timer] Reset System Timer [Reset Reason] Default [Next Late Check Time] 7/28/2023 03:21:18	SO5960
					24.0 SHOOK HITTOJ 1720/2020 00.21.10	

1979/1975 1979 19	4/4/24, 10:18	AM		I	nform Browser : - Rep	ports - Incident Report	
17,70,2022 19,223.4 3462 Rood Salves Tree*	7/27/2023	03:25:23	2655	Reset System Timer	20TH\N 20TH ST		SO5960
Transport Company Co	7/27/2023	03:25:23	3110	Reset System Timer	RESSEGUIE\W RESSEGUIE ST	[Timer] Reset System Timer [Reset Reason] Default [Next	SO5960
17/20/2009 10.24 20.24 20.25 Read Spoum Tree	7/27/2023	03:25:24	3452	Reset System Timer	20TH\N 20TH ST	[Timer] Reset System Timer [Reset Reason] Default [Next	SO5960
1970/2003 192-24 2916 Roser Sprom Traver MANCE FLEEL DEVENOVYM MARK The Fleet Sprom Traver MARK FLEEL DEVENOVYM MARK	7/27/2023	03:25:24	3682	Reset System Timer	_	[Timer] Reset System Timer [Reset Reason] Default [Next	SO5960
1972/2012 19.2 21.0 Read System Tranz MARCE THE INTERPRETATION Company	7/27/2023	03:25:24	2650	Reset System Timer	19TH\N 19TH ST	[Timer] Reset System Timer [Reset Reason] Default [Next	SO5960
Transport Commonwealth Commonw	7/27/2023	03:25:24	2310	Reset System Timer		[Timer] Reset System Timer [Reset Reason] Default [Next	SO5960
2007-2007-2001-2001-2001-2001-2001-2001-	7/27/2023	03:25:24	2315	Reset System Timer	STALL PL MARK STALL DRIVEWAY\N MARK	Late Check Time] 7/28/2023 03:21:18 [Timer] Reset System Timer [Reset Reason] Default [Next	SO5960
2772022 30.20 72 72 72 72 72 72 72	7/27/2023		4116			Late Check Time] 7/28/2023 03:21:18	
2012/10/20 2012/20 2					TZTH\N 17TH ST	Late Check Time] 7/28/2023 03:21:18	SO5960
						Late Check Time] 7/28/2023 03:21:18	
1,000 1,00						Late Check Time] 7/28/2023 03:21:18	
					_	Late Check Time] 7/28/2023 03:21:18	
						Late Check Time] 7/28/2023 03:21:18	
Company					<u>=</u>	Late Check Time] 7/28/2023 03:21:18	
April					N ZUUI St	Late Check Time] 7/28/2023 03:21:18	
1.000000000000000000000000000000000000						Late Check Time] 7/28/2023 03:21:18	
1,000,000,000,000,000,000,000,000,000,0					301 E 501H ST [G19]	Late Check Time] 7/28/2023 03:21:18	
						Late Check Time] 7/28/2023 03:21:18	
1,000 1,00			3914	•	5398 WB 184\WB 184	Late Check Time] 7/28/2023 03:21:18	
7,777,003			3914		N 20TH ST		
1,000 1,00							
72770020	7/27/2023	03:44:21			_	User clicked Exit/Save	SO9319
1727/2023	7/27/2023	03:49:37		Available		Unit Cleared From Incident 23-0237393	
						Late Check Time] 7/28/2023 03:46:00	
1871/2023 03.50.05 2551 Reset System Timer 1871-NN 1871-NT Land Chest, Timer 722/2023 03.50.05 2551 Reset System Timer 1971-NN 1971-NT Timer Reset System Timer 1971-NN 1971-NT Timer Reset System Timer 1972/2023 03.50.05 2313 Reset System Timer 1972/2023 03.50.05 2415 Reset System Timer 1972/2023 03.50.05 2415 Reset System Timer 1972/2023 03.50.05 2415 Reset System Timer 1972/2023 03.50.05 2412 Reset System Timer 1972/2023 03.50.05 2412 Reset System Timer 1972/2023 03.50.05 2415 Reset System Timer 1972/2023 03.50.05 2410 Reset System Timer 2074-N.2074 Timer Reset System Timer 1972/2023 03.50.05 2410 Reset System Timer 2074-N.2074 Timer Reset Syste					STALL PL	Late Check Time] 7/28/2023 03:46:00	
2011W1 2011W1 ST					<u>=</u>	Late Check Time] 7/28/2023 03:46:00	
1971/10/23					<u>=</u>	Late Check Time] 7/28/2023 03:46:00	
						Late Check Time] 7/28/2023 03:46:00	
					<u> </u>	Late Check Time] 7/28/2023 03:46:00	
						Late Check Time] 7/28/2023 03:46:00	
ACTIVIDUS ACTI					STALL PL	Late Check Time] 7/28/2023 03:46:00	
					_	Late Check Time] 7/28/2023 03:46:00	
ADAIW ADA ST					STALL PL	Late Check Time] 7/28/2023 03:46:00	
1277/2023	7/27/2023		3001	Reset System Timer	MITCHELL\N MITCHELL ST	Late Check Time] 7/28/2023 03:46:00	SO5960
Reset System Timer Reset S	7/27/2023	03:50:06	3122	Reset System Timer	ADA\W ADA ST		SO5960
727/2023	7/27/2023	03:50:06	2655	Reset System Timer	20TH\N 20TH ST	[Timer] Reset System Timer [Reset Reason] Default [Next Late Check Time] 7/28/2023 03:46:00	SO5960
		03:50:06	3110	Reset System Timer	RESSEGUIE\W RESSEGUIE ST		SO5960
1/27/2023	7/27/2023	03:50:06	3452	Reset System Timer	20TH\N 20TH ST	[Timer] Reset System Timer [Reset Reason] Default [Next	SO5960
7/27/2023	7/27/2023	03:50:06	2310	Reset System Timer		[Timer] Reset System Timer [Reset Reason] Default [Next	SO5960
7/27/2023	7/27/2023	03:50:06	4116	Reset System Timer		[Timer] Reset System Timer [Reset Reason] Default [Next	SO5960
7/27/2023	7/27/2023	03:50:06	3450	Reset System Timer		[Timer] Reset System Timer [Reset Reason] Default [Next	SO5960
7/27/2023 03:50:06 5117 Reset System Timer N 20th St Timer Reset Reason Default Next S05960 7/27/2023 03:50:06 720 Reset System Timer Reset Reason Default Next S05960 7/27/2023 03:50:06 780 Reset System Timer N 20th St Timer Reset Reason Default Next S05960 7/27/2023 03:50:06 EG13 Reset System Timer Reset Reason Default Next S05960 7/27/2023 03:50:06 S304 Reset System Timer Reset Reason Default Next S05960 7/27/2023 03:50:06 S304 Reset System Timer Reset Reason Default Next S05960 7/27/2023 03:50:06 S304 Reset System Timer Reset Reason Default Next S05960 7/27/2023 03:50:06 S301 Reset System Timer Reset Reason Default Next S05960 7/27/2023 03:50:06 S301 Reset System Timer Reset Reason Default Next S05960 7/27/2023 03:50:06 S301 Reset System Timer Reset Reason Default Next S05960 7/27/2023 03:50:06 S301 Reset System Timer Reset Reason Default Next S05960 7/27/2023 03:50:06 S301 Reset System Timer Reset Reason Default Next S05960 7/27/2023 03:50:06 S301 Reset System Timer Reset Reason Default Next S05960 7/27/2023 03:50:06 S301 Reset System Timer Reset Reason Default Next S05960 7/27/2023 03:50:06 S301 Reset System Timer Reset Reason Default Next S05960 7/27/2023 03:50:06 S301 Reset System Timer Reset Reason Default Next S05960 7/27/2023 03:50:06 S301 Reset System Timer Reset Reason Default Next S05960 7/27/2023 03:50:06 S301 Reset System Timer Reset Reason Default Next S05960 7/27/2023 03:50:06 S301 Reset System Timer Reset Reason Default Next S05960 7/27/2023 03:50:06 S301 Reset System Timer Reset Reason Default Next S05960 7/27/2023 03:50:06 S301 Reset System Timer Reset Reason Default Next S05960 7/27/2023 03:50:06 S301 Res	7/27/2023	03:50:06	781	Reset System Timer		[Timer] Reset System Timer [Reset Reason] Default [Next	SO5960
7/27/2023	7/27/2023	03:50:06	5117	Reset System Timer	N 20th St	[Timer] Reset System Timer [Reset Reason] Default [Next	SO5960
1271/2023	7/27/2023	03:50:06	9010	Reset System Timer	E 50TH ST\N ALWORTH ST	[Timer] Reset System Timer [Reset Reason] Default [Next	SO5960
7/27/2023	7/27/2023	03:50:06	720	Reset System Timer	18TH\W RESSEGUIE ST	[Timer] Reset System Timer [Reset Reason] Default [Next	SO5960
Timer Reset System Timer Reset Reason Default New York	7/27/2023	03:50:06	780	Reset System Timer	N 20th St	[Timer] Reset System Timer [Reset Reason] Default [Next	SO5960
7/27/2023 03:50:06 S304 Reset System Timer S01	7/27/2023	03:50:06	EG13	Reset System Timer	TEACHE LATINIANI LANCTAL COLO	[Timer] Reset System Timer [Reset Reason] Default [Next	SO5960
7/27/2023 03:50.06 S301 Reset System Timer 7/27/2023	03:50:06	S304	Reset System Timer		[Timer] Reset System Timer [Reset Reason] Default [Next	SO5960	
7/27/2023 03:50:06 3914 Reset System Timer Reset SeculiEW RESSEGUIEW RESCENTION RESERVED RESECUTED RESERVED RESEAUL AND RESEAUL ROUBS RESECUTED RESEAULT RESECUTED RESEAULT RESECUTED RESECUTED RESEAULT RESECUTED RESEC	7/27/2023	03:50:06	S301	Reset System Timer		[Timer] Reset System Timer [Reset Reason] Default [Next	SO5960
7/27/2023	7/27/2023	03:50:06	3914	Reset System Timer	RESSEGUIE\W RESSEGUIE ST	[Timer] Reset System Timer [Reset Reason] Default [Next	SO5960
7/27/2023 03:51:08 3925 Enroute N 20th St Responding From =						N 20th St; Response Number: VAL323-0136386;	
	7/27/2023	03:51:08	3925	Enroute	N 20th St	Responding From = ORCHARD\S ORCHARD ST.	SO5960
7/27/2023	7/27/2023	03:51:20		UserAction	<u>=</u>	User clicked Exit/Save	SO6087
	7/27/2023	03:53:38	2310	Available	N 20th St	Unit Cleared From Incident 23-0237393	SO6347
7/27/2023		03:53:55 03:58:07	3001		N 20th St		SO6129
7/27/2023	7/27/2023 7/27/2023	04:00:01 04:00:12	2317	Available	N 20th St	Comment for Incident 080 was Marked as Read. Unit Cleared From Incident 23-0237393	SO5960 2317
7/27/2023	7/27/2023	04:01:58		UserAction	<u>=</u>	User clicked Exit/Save	SO5960
7/27/2023	7/27/2023	04:02:57		Read Comment	<u>=</u>	Comment for Incident 080 was Marked as Read.	SO5960
7/27/2023	7/27/2023	04:03:20		UserAction		User clicked Exit/Save	SO5960
7/27/2023	7/27/2023	04:05:21		Available		Unit Cleared From Incident 23-0237393	SO6087
7/27/2023 04:14:32 User Action User clicked Exit/Save \$05804 7/27/2023 04:15:46 4116 Available N 20th St Unit Cleared From Incident 23-0237393 \$06347 7/27/2023 04:17:23 EG13 Available N 20th St Unit Cleared From Incident 23-0237393 \$06087	7/27/2023	04:07:07		UserAction	<u>=</u>	User clicked Exit/Save	SO5804
7/27/2023 04:17:23 EG13 Available N 20th St Unit Cleared From Incident 23-0237393 SO6087	7/27/2023	04:14:32		UserAction	<u>=</u>	User clicked Exit/Save	SO5804
17 ZURI OL UTIR Cleared From Housell 20-0237-353 SU0007	7/27/2023	04:17:23	EG13	Available	N 20th St	Unit Cleared From Incident 23-0237393	SO6087
	2020					2.	- 30001

4/4/24, 10:1	8 AM		Info	orm Browser : - Re	ports - Incident Report	
7/27/2023 7/27/2023 7/27/2023	04:22:30 04:24:44 04:25:00	781 9010	UserAction UserAction Available	N 20th St N 20th St	User clicked Exit/Save User clicked Exit/Save Unit Cleared From Incident 23-0237393 Unit Cleared From Incident 23-0237393	SO9319 SO6347 SO6347 SO5804
7/27/2023 7/27/2023 7/27/2023	04:25:10 04:40:09 04:40:53	3925 3914	Available On Scene [Query]	N 20th St N 20th St	Unit Cleared From Incident 23-023/393	SO5804
7/27/2023	04:40:53		Supplemental Information	N 20th St		
7/27/2023 7/27/2023	04:50:10 04:51:24	3455	Incident Late Reset System Timer	20TH\N 20TH ST	[Timer] Reset System Timer [Reset Reason] Default [Next	SO5960
7/27/2023	04:51:24	3111	Reset System Timer	MARK STALL DRIVEWAY\N MARK STALL PL	Late Check Time] 7/28/2023 04:47:19 [Timer] Reset System Timer [Reset Reason] Default [Next Late Check Time] 7/28/2023 04:47:19	SO5960
7/27/2023	04:51:24	3459	Reset System Timer	19TH\N 19TH ST	[Timer] Reset System Timer [Reset Reason] Default [Next Late Check Time] 7/28/2023 04:47:19	SO5960
7/27/2023	04:51:24	3113	Reset System Timer	18TH\N 18TH ST	[Timer] Reset System Timer [Reset Reason] Default [Next Late Check Time] 7/28/2023 04:47:19	SO5960
7/27/2023 7/27/2023	04:51:24 04:51:24	2651 4914	Reset System Timer Reset System Timer	WB I184\W CHINDEN BLVD 19TH\N 19TH ST	[Timer] Reset System Timer [Reset Reason] Default [Next Late Check Time] 7/28/2023 04:47:19 [Timer] Reset System Timer [Reset Reason] Default [Next	SO5960 SO5960
7/27/2023	04:51:25	3115	Reset System Timer	ELLIS\N 21ST ST	Late Check Time] 7/28/2023 04:47:19 [Timer] Reset System Timer [Reset Reason] Default [Next	SO5960
7/27/2023	04:51:25	2313	Reset System Timer	MARK STALL DRIVEWAY\N MARK	Late Check Time] 7/28/2023 04:47:19 [Timer] Reset System Timer [Reset Reason] Default [Next	SO5960
7/27/2023	04:51:25	3122	Reset System Timer	STALL PL ADA\W ADA ST	Late Check Time] 7/28/2023 04:47:19 [Timer] Reset System Timer [Reset Reason] Default [Next Late Check Time] 7/29/2023 04:47:19	SO5960
7/27/2023	04:51:25	3110	Reset System Timer	RESSEGUIE\W RESSEGUIE ST	Late Check Time] 7/28/2023 04:47:19 [Timer] Reset System Timer [Reset Reason] Default [Next Late Check Time] 7/28/2023 04:47:19	SO5960
7/27/2023	04:51:25	3452	Reset System Timer	20TH\N 20TH ST	[Timer] Reset System Timer [Reset Reason] Default [Next Late Check Time] 7/28/2023 04:47:19	SO5960
7/27/2023	04:51:25	5117	Reset System Timer	N 20th St	[Timer] Reset System Timer [Reset Reason] Default [Next Late Check Time] 7/28/2023 04:47:19	SO5960
7/27/2023	04:51:25	720	Reset System Timer	N 20TH ST\N 20TH ST	[Timer] Reset System Timer [Reset Reason] Default [Next Late Check Time] 7/28/2023 04:47:19	SO5960 SO5960
7/27/2023 7/27/2023	04:51:25 04:51:25	780 3914	Reset System Timer Reset System Timer	N 20th St 19TH\W RESSEGUIE ST	[Timer] Reset System Timer [Reset Reason] Default [Next Late Check Time] 7/28/2023 04:47:19 [Timer] Reset System Timer [Reset Reason] Default [Next	SO5960 SO5960
7/27/2023	04:51:25	3925	Reset System Timer	ADA\W ADA ST	Late Check Time] 7/28/2023 04:47:19 [Timer] Reset System Timer [Reset Reason] Default [Next	SO5960
7/27/2023	04:51:27		Read Comment		Late Check Time] 7/28/2023 04:47:19 Comment for Incident 080 was Marked as Read.	SO5960
7/27/2023 7/27/2023	04:51:36 04:55:01		UserAction Premise History Access		User clicked Exit/Save Premise History Viewed	SO5960 SO6087
7/27/2023 7/27/2023 7/27/2023	04:58:43 05:02:45 05:02:46		Premise History Access UserAction UserAction		Premise History Viewed User clicked Exit/Save User clicked Exit/Save	SO6087 SO6087 SO6347
7/27/2023 7/27/2023	05:03:34 05:03:34	780 720	Update Unit Address Update Unit Address	N 20th St N 20th St	OSCI SIIGREE EARDERVE	SO6347 SO6347
7/27/2023 7/27/2023	05:03:34 05:03:34	3110 3111	Update Unit Address Update Unit Address	N 20th St N 20th St		SO6347 SO6347
7/27/2023 7/27/2023	05:03:34 05:03:34	3122 3115	Update Unit Address Update Unit Address	N 20th St N 20th St		SO6347 SO6347
7/27/2023 7/27/2023 7/27/2023	05:03:34 05:03:34 05:03:34	3113 2313 2651	Update Unit Address Update Unit Address Update Unit Address	N 20th St N 20th St N 20th St		SO6347 SO6347 SO6347
7/27/2023 7/27/2023	05:03:34 05:03:34	3925 3452	Update Unit Address Update Unit Address Update Unit Address	N 20th St N 20th St N 20th St		SO6347 SO6347
7/27/2023 7/27/2023	05:03:34 05:03:34	3459 3455	Update Unit Address Update Unit Address	N 20th St N 20th St		SO6347 SO6347
7/27/2023 7/27/2023	05:03:34 05:03:34	5117 4914	Update Unit Address Update Unit Address	N 20th St N 20th St		SO6347 SO6347
7/27/2023 7/27/2023 7/27/2023	05:03:39 05:03:39 05:03:39	4914 5117 3455	Update Unit Address Update Unit Address Update Unit Address	N 20th St N 20th St N 20th St		SO6347 SO6347 SO6347
7/27/2023 7/27/2023	05:03:39 05:03:39	3459 3452	Update Unit Address Update Unit Address	N 20th St N 20th St		SO6347 SO6347
7/27/2023 7/27/2023	05:03:39 05:03:39	3925 2651	Update Unit Address Update Unit Address	N 20th St N 20th St		SO6347 SO6347
7/27/2023 7/27/2023	05:03:39 05:03:39	2313 3113	Update Unit Address Update Unit Address	N 20th St N 20th St		SO6347 SO6347
7/27/2023 7/27/2023 7/27/2023	05:03:39 05:03:39 05:03:39	3115 3122 3111	Update Unit Address Update Unit Address Update Unit Address	N 20th St N 20th St N 20th St		SO6347 SO6347 SO6347
7/27/2023 7/27/2023	05:03:39 05:03:39	3110 720	Update Unit Address Update Unit Address	N 20th St N 20th St		SO6347 SO6347
7/27/2023 7/27/2023	05:03:39 05:03:41	780	Update Unit Address UserAction	N 20th St	User clicked Exit/Save	SO6347 SO6347
7/27/2023 7/27/2023 7/27/2023	05:08:37 05:12:57 05:14:21	2651	UserAction UserAction Available	N 20th St	User clicked Exit/Save User clicked Exit/Save Unit Cleared From Incident 23-0237393	SO6087 SO6129 SO5804
7/27/2023 7/27/2023 7/27/2023	05:14:21 05:17:33 05:17:33	S402 S402	Dispatched Update Sector	KENNETH\N KENNETH AVE N 20th St	Volta St; Response Number: VAL323-0136405; From Sector COUNTY to VALLEY	SO5804 SO5804 SO5804
7/27/2023 7/27/2023	05:17:33 05:17:33	S402 3925	Enroute Unit Backed up	N 20th St ADA\W ADA ST	Responding From = KENNETH\N KENNETH AVE. Backed up with S402	SO5804 SO5804
7/27/2023 7/27/2023	05:17:33 05:28:03		Read Comment UserAction	N 20th St	Comment for Incident 080 was marked as read. User clicked Exit/Save	SO5804 SO4232
7/27/2023 7/27/2023 7/27/2023	05:30:45 05:46:19 05:46:19	S404 S404	UserAction Dispatched Update Sector	EAGLE\S EAGLE RD N 20th St	User clicked Exit/Save N 20th St; Response Number: VAL323-0136407; From Sector COUNTY to VALLEY	SO9319 S404 S404
7/27/2023 7/27/2023 7/27/2023	05:46:19 05:46:23	S404 S404	Enroute UserAction	N 20th St	Responding From = EAGLE\S EAGLE RD. User clicked Exit/Save	S404 S404 SO5960
7/27/2023 7/27/2023	05:47:49 05:47:57	3451	UserAction Dispatched	STATE\W STATE ST	User clicked Exit/Save N 20th St; Response Number: VAL323-0136408;	SO4232 3451
7/27/2023 7/27/2023	05:47:57 06:02:37	3451 S404	Enroute On Scene	N 20th St N 20th St	Responding From = STATE\W STATE ST.	3451 S404
7/27/2023 7/27/2023	06:12:37 06:12:45	3455	Incident Late Reset System Timer	W FAIRVIEW AVE\W FAIRVIEW	Active incident marked as late [Timer] Reset System Timer [Reset Reason] Default [Next Late Check Time] 7/28/2023 06:12:43	SO6129
7/27/2023	06:12:45	3111	Reset System Timer	MARK STALL DRIVEWAY\N MARK STALL PL	[Timer] Reset System Timer [Reset Reason] Default [Next Late Check Time] 7/28/2023 06:12:43	SO6129
7/27/2023	06:12:45	3459	Reset System Timer	19TH\N 19TH ST	[Timer] Reset System Timer [Reset Reason] Default [Next Late Check Time] 7/28/2023 06:12:43	SO6129
7/27/2023	06:12:45	3113	Reset System Timer	18TH\N 18TH ST	[Timer] Reset System Timer [Reset Reason] Default [Next Late Check Time] 7/28/2023 06:12:43	SO6129
7/27/2023 7/27/2023	06:12:45 06:12:45	4914 3115	Reset System Timer Reset System Timer	N 20th St ELLIS\N 21ST ST	[Timer] Reset System Timer [Reset Reason] Default [Next Late Check Time] 7/28/2023 06:12:43 [Timer] Reset System Timer [Reset Reason] Default [Next	SO6129 SO6129
7/27/2023	06:12:45	2313	Reset System Timer	N 20th St	Late Check Time] 7/28/2023 06:12:43 [Timer] Reset System Timer [Reset Reason] Default [Next	SO6129 SO6129
7/27/2023	06:12:45	3122	Reset System Timer	ADA\W ADA ST	Late Check Time] 7/28/2023 06:12:43 [Timer] Reset System Timer [Reset Reason] Default [Next	SO6129
7/27/2023	06:12:45	3110	Reset System Timer	RESSEGUIE\W RESSEGUIE ST	Late Check Time] 7/28/2023 06:12:43 [Timer] Reset System Timer [Reset Reason] Default [Next	SO6129
7/27/2023	06:12:45	3452	Reset System Timer	20TH\N 20TH ST	Late Check Time] 7/28/2023 06:12:43 [Timer] Reset System Timer [Reset Reason] Default [Next Late Check Time] 7/28/2023 06:12:43	SO6129
7/27/2023	06:12:45	5117	Reset System Timer	N 20th St	[Timer] Reset System Timer [Reset Reason] Default [Next Late Check Time] 7/28/2023 06:12:43	SO6129
7/27/2023	06:12:45	720	Reset System Timer	N 20th St	[Timer] Reset System Timer [Reset Reason] Default [Next Late Check Time] 7/28/2023 06:12:43	SO6129

1979/2002 1971-945 2974	, .	I8 AM			Inform Browser : - Rep	ports - Incident Report	
Section Sect	112112023		780	Reset System Timer	·	'	SO6129
Part				•	_	Late Check Time] 7/28/2023 06:12:43	
2007/2003 0612-05 5662 Read Space There PRINCE SPACE P				•	<u> </u>	Late Check Time] 7/28/2023 06:12:43	
\$75,000 \$75,				•	=	Late Check Time] 7/28/2023 06:12:43	
March Marc				•		Late Check Time] 7/28/2023 06:12:43	
				•		Late Check Time] 7/28/2023 06:12:43	
1,700.00 1,000.00	7/27/2023	06:12:45	3451	Reset System Timer	ELLIS\W ELLIS AVE		SO6129
1.000 1.00					N 20th St	•	
1707/2012 105-140 170	7/27/2023	06:14:58	710	Update Sector		From Sector GC to VALLEY	710
20/20/20/20 02-64-62 3115 Remet Rysem Timer Remet Rysem	7/27/2023	06:21:10		On Scene			
APPLICATION Co. 2-6-42 3-11 Promot System Timer MANUS CS PLL DATA DATA Co. 2-6-42 3-12 Promot System Timer The Promot System Timer			3455		W FAIRVIEW AVE\W FAIRVIEW	[Timer] Reset System Timer [Reset Reason] Default [Next	SO6129
\$7,000 \$6,000 \$6,000 \$6,000 \$6,000 \$7,000 \$6,000 \$7,000 \$6,000 \$	7/27/2023	06:24:42	3111	Reset System Timer		[Timer] Reset System Timer [Reset Reason] Default [Next	SO6129
17777023 03-24 24 25 25 25 25 25 25	7/27/2023	06:24:42	3459	Reset System Timer		[Timer] Reset System Timer [Reset Reason] Default [Next	SO6129
17/27/2003 09-24-54 20-25 18-8 18-	7/27/2023	06:24:42	3113	Reset System Timer	18TH\N 18TH ST	[Timer] Reset System Timer [Reset Reason] Default [Next	SO6129
2/2/2022 002442 315 Reest Options Timer	7/27/2023	06:24:42	4914	Reset System Timer	N 20th St		SO6129
1.00 1.00	7/27/2023	06:24:42	3115	Reset System Timer	ELLIS\N 21ST ST		SO6129
ADMIN ADM T				•		Late Check Time] 7/28/2023 06:24:41	
1777/2023				·		Late Check Time] 7/28/2023 06:24:41	
T7770703				•	<u>=</u>	Late Check Time] 7/28/2023 06:24:41	
17272022				•		Late Check Time] 7/28/2023 06:24:41	
No. 200 St.				•	_	Late Check Time] 7/28/2023 06:24:41	
17770023	7/27/2023	06:24:43	5117	Reset System Timer	N 20th St		SO6129
	7/27/2023	06:24:43	720	Reset System Timer	N 20th St		SO6129
1727/2023 06.2443 3625 Reast System Timer	7/27/2023	06:24:43	780	Reset System Timer	N 20th St	[Timer] Reset System Timer [Reset Reason] Default [Next	SO6129
1727/2023 06.24.45 3402 Reset System Timer 1971/072/1972/1972/1972/1972/1972/1972/1972/19	7/27/2023	06:24:43	3914	Reset System Timer	19TH\W RESSEGUIE ST	[Timer] Reset System Timer [Reset Reason] Default [Next	SO6129
1971/10/22/23/23 66.24.43 54.44 Read System Timer	7/27/2023	06:24:43	3925	Reset System Timer	ADA\W ADA ST	[Timer] Reset System Timer [Reset Reason] Default [Next	SO6129
17277023	7/27/2023	06:24:43	S402	Reset System Timer	18TH\N 18TH ST	[Timer] Reset System Timer [Reset Reason] Default [Next	SO6129
T2770223 06.2443 3451 Reset System Timer ELLISWE LLISWE Timer Reset Research Default Next SOS 129	7/27/2023	06:24:43	S404	Reset System Timer	18TH\N 18TH ST	[Timer] Reset System Timer [Reset Reason] Default [Next	SO6129
	7/27/2023	06:24:43	3451	Reset System Timer	ELLIS\W ELLIS AVE		SO6129
17/27/2023 08.291.3 1915 Dispatched 1915	7/27/2023	06:24:43	710	Reset System Timer	RESSEGUIE\W RESSEGUIE ST		SO6129
17/27/2023 06.27.38 1915 Dispatched	7/27/2023		3914	•		Late Check Time] 7/28/2023 06:24:41	3914
1977/70/2023					MARK STALL DRIVEWAY\N MARK		
N 2015 St					N 20th St		
17/17/2023					_		
	7/27/2023	06:28:15	1915	UserAction	N Zour ot		SO5804
N20th SI	7/27/2023	06:34:55		Dispatched		N 20th St; Response Number: VAL323-0136432;	SO5804
1727/2023	7/27/2023	06:34:55	S505	Enroute	N 20th St	Responding From = W FARMALL WAY.	SO5804
1727/2023						Backed up with S505	SO5804
1727/2023	7/27/2023	06:37:39		Incident Late	_		
	7/27/2023			Deapt Custom Times	19TH\W STATE ST	[Timer] Reset System Timer [Reset Reason] Default [Next	
	7/27/2023		3455	Reset System Timer			SO6129
727/2023		06:38:12		•	MARK STALL DRIVEWAY\N MARK	Late Check Time] 7/28/2023 06:38:10 [Timer] Reset System Timer [Reset Reason] Default [Next	
7/27/2023	7/27/2023		3111	Reset System Timer	MARK STALL DRIVEWAY\N MARK STALL PL	Late Check Time] 7/28/2023 06:38:10 [Timer] Reset System Timer [Reset Reason] Default [Next Late Check Time] 7/28/2023 06:38:10 [Timer] Reset System Timer [Reset Reason] Default [Next	SO6129
7/27/2023 06.38:12 3115 Reset System Timer Reset Reason Default Next So6129		06:38:12	3111 3459	Reset System Timer Reset System Timer	MARK STALL DRIVEWAY\N MARK STALL PL 23RD\S 23RD ST	Late Check Time] 7/28/2023 06:38:10 [Timer] Reset System Timer [Reset Reason] Default [Next Late Check Time] 7/28/2023 06:38:10 [Timer] Reset System Timer [Reset Reason] Default [Next Late Check Time] 7/28/2023 06:38:10 [Timer] Reset System Timer [Reset Reason] Default [Next Late Check Time] 7/28/2023 06:38:10	SO6129 SO6129
7/27/2023	7/27/2023	06:38:12 06:38:12	3111 3459 3113	Reset System Timer Reset System Timer Reset System Timer	MARK STALL DRIVEWAYIN MARK STALL PL 23RD\S 23RD ST 18TH\N 18TH ST	Late Check Time] 7/28/2023 06:38:10 [Timer] Reset System Timer [Reset Reason] Default [Next Late Check Time] 7/28/2023 06:38:10 [Timer] Reset System Timer [Reset Reason] Default [Next Late Check Time] 7/28/2023 06:38:10 [Timer] Reset System Timer [Reset Reason] Default [Next Late Check Time] 7/28/2023 06:38:10 [Timer] Reset System Timer [Reset Reason] Default [Next Late Check Time] 7/28/2023 06:38:10	SO6129 SO6129 SO6129
T/27/2023 06:38:12 3122 Reset System Timer ADAW ADA ST Timer Reset System Timer (Reset System Timer (Reset System Timer) RESSEGUIEW RESSEGUIE ST Timer Reset System Timer (Reset Reason) Default [Next Late Check Time] 7/28/2023 06:38:10 Timer Reset System Timer (Reset System Timer) 20THIN 20TH ST Timer Reset System Timer (Reset System Timer) N 20th St Timer Reset System Timer (Reset System Timer) N 20th St Timer Reset System Timer (Reset System Timer) N 20th St Timer Reset System Timer (Reset System Timer) N 20th St Timer Reset System Timer (Reset System Timer) N 20th St Timer Reset System Timer (Reset System Timer) N 20th St Timer Reset System Timer (Reset System Timer) N 20th St Timer Reset System Timer (Reset Reason) Default [Next Society Inter] Reset System Timer (Reset Reason) Default [Next Society Inter] Reset System Timer (Reset Reason) Default [Next Society Inter] Reset System Timer (Reset Reason) Default [Next Society Inter] Reset System Timer (Reset System Timer) N 20th St Timer Reset System Timer (Reset Reason) Default [Next Society Inter] Reset System Timer (Reset Reason) Default [Next Society Inter] Reset System Timer (Reset Reason) Default [Next Society Inter] Reset Reason] D	7/27/2023 7/27/2023	06:38:12 06:38:12 06:38:12	3111 3459 3113 4914	Reset System Timer Reset System Timer Reset System Timer Reset System Timer	MARK STALL DRIVEWAYIN MARK STALL PL 23RD\S 23RD ST 18TH\N 18TH ST N 20th St	Late Check Time] 7/28/2023 06:38:10 [Timer] Reset System Timer [Reset Reason] Default [Next Late Check Time] 7/28/2023 06:38:10 [Timer] Reset System Timer [Reset Reason] Default [Next Late Check Time] 7/28/2023 06:38:10 [Timer] Reset System Timer [Reset Reason] Default [Next Late Check Time] 7/28/2023 06:38:10 [Timer] Reset System Timer [Reset Reason] Default [Next Late Check Time] 7/28/2023 06:38:10 [Timer] Reset System Timer [Reset Reason] Default [Next Late Check Time] 7/28/2023 06:38:10	SO6129 SO6129 SO6129 SO6129
7/27/2023 06:38:12 3110 Reset System Timer RESSEGUIE/W RESSEGUIE ST Clare Check Timer 7/28/2023 06:38:10	7/27/2023 7/27/2023 7/27/2023	06:38:12 06:38:12 06:38:12 06:38:12	3111 3459 3113 4914 3115	Reset System Timer	MARK STALL DRIVEWAYIN MARK STALL PL 23RD\S 23RD ST 18TH\N 18TH ST N 20th St ELLIS\N 21ST ST	Late Check Time] 7/28/2023 06:38:10 Timer] Reset System Timer [Reset Reason] Default [Next Late Check Time] 7/28/2023 06:38:10 Timer] Reset System Timer [Reset Reason] Default [Next Late Check Time] 7/28/2023 06:38:10 Timer] Reset System Timer [Reset Reason] Default [Next Late Check Time] 7/28/2023 06:38:10 Timer] Reset System Timer [Reset Reason] Default [Next Late Check Time] 7/28/2023 06:38:10 Timer] Reset System Timer [Reset Reason] Default [Next Late Check Time] 7/28/2023 06:38:10	SO6129 SO6129 SO6129 SO6129 SO6129
T/27/2023 06:38:12 3452 Reset System Timer 20THIN 20TH ST Timer] Reset System Timer Reset Reason] Default [Next S06129	7/27/2023 7/27/2023 7/27/2023 7/27/2023	06:38:12 06:38:12 06:38:12 06:38:12 06:38:12	3111 3459 3113 4914 3115 2313	Reset System Timer	MARK STALL DRIVEWAY\N MARK STALL PL 23RD\S 23RD ST 18TH\N 18TH ST N 20th St ELLIS\N 21ST ST N 20th St	Late Check Time] 7/28/2023 06:38:10 [Timer] Reset System Timer [Reset Reason] Default [Next Late Check Time] 7/28/2023 06:38:10 [Timer] Reset System Timer [Reset Reason] Default [Next Late Check Time] 7/28/2023 06:38:10 [Timer] Reset System Timer [Reset Reason] Default [Next Late Check Time] 7/28/2023 06:38:10 [Timer] Reset System Timer [Reset Reason] Default [Next Late Check Time] 7/28/2023 06:38:10 [Timer] Reset System Timer [Reset Reason] Default [Next Late Check Time] 7/28/2023 06:38:10 [Timer] Reset System Timer [Reset Reason] Default [Next Late Check Time] 7/28/2023 06:38:10	SO6129 SO6129 SO6129 SO6129 SO6129 SO6129
N 20th St	7/27/2023 7/27/2023 7/27/2023 7/27/2023 7/27/2023	06:38:12 06:38:12 06:38:12 06:38:12 06:38:12	3111 3459 3113 4914 3115 2313 3122	Reset System Timer	MARK STALL DRIVEWAY\N MARK STALL PL 23RD\S 23RD ST 18TH\N 18TH ST N 20th St ELLIS\N 21ST ST N 20th St ADA\W ADA ST	Late Check Time] 7/28/2023 06:38:10 [Timer] Reset System Timer [Reset Reason] Default [Next Late Check Time] 7/28/2023 06:38:10 [Timer] Reset System Timer [Reset Reason] Default [Next Late Check Time] 7/28/2023 06:38:10 [Timer] Reset System Timer [Reset Reason] Default [Next Late Check Time] 7/28/2023 06:38:10 [Timer] Reset System Timer [Reset Reason] Default [Next Late Check Time] 7/28/2023 06:38:10 [Timer] Reset System Timer [Reset Reason] Default [Next Late Check Time] 7/28/2023 06:38:10 [Timer] Reset System Timer [Reset Reason] Default [Next Late Check Time] 7/28/2023 06:38:10 [Timer] Reset System Timer [Reset Reason] Default [Next Late Check Time] 7/28/2023 06:38:10	SO6129 SO6129 SO6129 SO6129 SO6129 SO6129
T/27/2023 06:38:12 720 Reset System Timer N 20th St Timer Reset System Timer Reset Reason Default [Next So6129 Late Check Time] 7/28/2023 06:38:10	7/27/2023 7/27/2023 7/27/2023 7/27/2023 7/27/2023 7/27/2023	06:38:12 06:38:12 06:38:12 06:38:12 06:38:12 06:38:12	3111 3459 3113 4914 3115 2313 3122 3110	Reset System Timer	MARK STALL DRIVEWAY\N MARK STALL PL 23RD\S 23RD ST 18TH\N 18TH ST N 20th St ELLIS\N 21ST ST N 20th St ADA\W ADA ST RESSEGUIE\W RESSEGUIE ST	Late Check Time] 7/28/2023 06:38:10 Timer] Reset System Timer [Reset Reason] Default [Next Late Check Time] 7/28/2023 06:38:10 Timer] Reset System Timer [Reset Reason] Default [Next Late Check Time] 7/28/2023 06:38:10 Timer] Reset System Timer [Reset Reason] Default [Next Late Check Time] 7/28/2023 06:38:10 Timer] Reset System Timer [Reset Reason] Default [Next Late Check Time] 7/28/2023 06:38:10 Timer] Reset System Timer [Reset Reason] Default [Next Late Check Time] 7/28/2023 06:38:10 Timer] Reset System Timer [Reset Reason] Default [Next Late Check Time] 7/28/2023 06:38:10 Timer] Reset System Timer [Reset Reason] Default [Next Late Check Time] 7/28/2023 06:38:10 Timer] Reset System Timer [Reset Reason] Default [Next Late Check Time] 7/28/2023 06:38:10	SO6129 SO6129 SO6129 SO6129 SO6129 SO6129 SO6129
T/27/2023	7/27/2023 7/27/2023 7/27/2023 7/27/2023 7/27/2023 7/27/2023 7/27/2023	06:38:12 06:38:12 06:38:12 06:38:12 06:38:12 06:38:12 06:38:12	3111 3459 3113 4914 3115 2313 3122 3110 3452	Reset System Timer	MARK STALL DRIVEWAY\N MARK STALL PL 23RD\S 23RD ST 18TH\N 18TH ST N 20th St ELLIS\N 21ST ST N 20th St ADA\W ADA ST RESSEGUIE\W RESSEGUIE ST 20TH\N 20TH ST	Late Check Time] 7/28/2023 06:38:10 Timer] Reset System Timer [Reset Reason] Default [Next Late Check Time] 7/28/2023 06:38:10 Timer] Reset System Timer [Reset Reason] Default [Next Late Check Time] 7/28/2023 06:38:10 Timer] Reset System Timer [Reset Reason] Default [Next Late Check Time] 7/28/2023 06:38:10 Timer] Reset System Timer [Reset Reason] Default [Next Late Check Time] 7/28/2023 06:38:10 Timer] Reset System Timer [Reset Reason] Default [Next Late Check Time] 7/28/2023 06:38:10 Timer] Reset System Timer [Reset Reason] Default [Next Late Check Time] 7/28/2023 06:38:10 Timer] Reset System Timer [Reset Reason] Default [Next Late Check Time] 7/28/2023 06:38:10 Timer] Reset System Timer [Reset Reason] Default [Next Late Check Time] 7/28/2023 06:38:10 Timer] Reset System Timer [Reset Reason] Default [Next Late Check Time] 7/28/2023 06:38:10	SO6129 SO6129 SO6129 SO6129 SO6129 SO6129 SO6129 SO6129
7/27/2023 06:38:12 780 Reset System Timer N 20th St Timer Reset System Timer Reset Reason] Default [Next SO6129	7/27/2023 7/27/2023 7/27/2023 7/27/2023 7/27/2023 7/27/2023 7/27/2023 7/27/2023	06:38:12 06:38:12 06:38:12 06:38:12 06:38:12 06:38:12 06:38:12 06:38:12	3111 3459 3113 4914 3115 2313 3122 3110 3452 5117	Reset System Timer	MARK STALL DRIVEWAYIN MARK STALL PL 23RD\S 23RD ST 18TH\N 18TH ST N 20th St ELLISIN 21ST ST N 20th St ADAIW ADA ST RESSEGUIEW RESSEGUIE ST 20TH\N 20TH ST N 20th St	Late Check Time] 7/28/2023 06:38:10 [Timer] Reset System Timer [Reset Reason] Default [Next Late Check Time] 7/28/2023 06:38:10 [Timer] Reset System Timer [Reset Reason] Default [Next Late Check Time] 7/28/2023 06:38:10 [Timer] Reset System Timer [Reset Reason] Default [Next Late Check Time] 7/28/2023 06:38:10 [Timer] Reset System Timer [Reset Reason] Default [Next Late Check Time] 7/28/2023 06:38:10 [Timer] Reset System Timer [Reset Reason] Default [Next Late Check Time] 7/28/2023 06:38:10 [Timer] Reset System Timer [Reset Reason] Default [Next Late Check Time] 7/28/2023 06:38:10 [Timer] Reset System Timer [Reset Reason] Default [Next Late Check Time] 7/28/2023 06:38:10 [Timer] Reset System Timer [Reset Reason] Default [Next Late Check Time] 7/28/2023 06:38:10 [Timer] Reset System Timer [Reset Reason] Default [Next Late Check Time] 7/28/2023 06:38:10 [Timer] Reset System Timer [Reset Reason] Default [Next Late Check Time] 7/28/2023 06:38:10 [Timer] Reset System Timer [Reset Reason] Default [Next Late Check Time] 7/28/2023 06:38:10	SO6129 SO6129 SO6129 SO6129 SO6129 SO6129 SO6129 SO6129 SO6129
ADAIW ADA ST	7/27/2023 7/27/2023 7/27/2023 7/27/2023 7/27/2023 7/27/2023 7/27/2023 7/27/2023 7/27/2023	06:38:12 06:38:12 06:38:12 06:38:12 06:38:12 06:38:12 06:38:12 06:38:12 06:38:12	3111 3459 3113 4914 3115 2313 3122 3110 3452 5117 720	Reset System Timer	MARK STALL DRIVEWAY\N MARK STALL PL 23RD\S 23RD ST 18TH\N 18TH ST N 20th St ELLISIN 21ST ST N 20th St ADA\W ADA ST RESSEGUIE\W RESSEGUIE ST 20TH\N 20th St N 20th St N 20th St	Late Check Time] 7/28/2023 06:38:10 [Timer] Reset System Timer [Reset Reason] Default [Next Late Check Time] 7/28/2023 06:38:10 [Timer] Reset System Timer [Reset Reason] Default [Next Late Check Time] 7/28/2023 06:38:10 [Timer] Reset System Timer [Reset Reason] Default [Next Late Check Time] 7/28/2023 06:38:10 [Timer] Reset System Timer [Reset Reason] Default [Next Late Check Time] 7/28/2023 06:38:10 [Timer] Reset System Timer [Reset Reason] Default [Next Late Check Time] 7/28/2023 06:38:10 [Timer] Reset System Timer [Reset Reason] Default [Next Late Check Time] 7/28/2023 06:38:10 [Timer] Reset System Timer [Reset Reason] Default [Next Late Check Time] 7/28/2023 06:38:10 [Timer] Reset System Timer [Reset Reason] Default [Next Late Check Time] 7/28/2023 06:38:10 [Timer] Reset System Timer [Reset Reason] Default [Next Late Check Time] 7/28/2023 06:38:10 [Timer] Reset System Timer [Reset Reason] Default [Next Late Check Time] 7/28/2023 06:38:10 [Timer] Reset System Timer [Reset Reason] Default [Next Late Check Time] 7/28/2023 06:38:10 [Timer] Reset System Timer [Reset Reason] Default [Next Late Check Time] 7/28/2023 06:38:10 [Timer] Reset System Timer [Reset Reason] Default [Next Late Check Time] 7/28/2023 06:38:10	SO6129 SO6129 SO6129 SO6129 SO6129 SO6129 SO6129 SO6129 SO6129 SO6129
7/27/2023	7/27/2023 7/27/2023 7/27/2023 7/27/2023 7/27/2023 7/27/2023 7/27/2023 7/27/2023 7/27/2023	06:38:12 06:38:12 06:38:12 06:38:12 06:38:12 06:38:12 06:38:12 06:38:12 06:38:12	3111 3459 3113 4914 3115 2313 3122 3110 3452 5117 720	Reset System Timer	MARK STALL DRIVEWAY\N MARK STALL PL 23RD\S 23RD ST 18TH\N 18TH ST N 20th St ELLISIN 21ST ST N 20th St ADA\W ADA ST RESSEGUIE\W RESSEGUIE ST 20TH\N 20th St N 20th St N 20th St	Late Check Time] 7/28/2023 06:38:10 Timer] Reset System Timer [Reset Reason] Default [Next Late Check Time] 7/28/2023 06:38:10 Timer] Reset System Timer [Reset Reason] Default [Next Late Check Time] 7/28/2023 06:38:10 Timer] Reset System Timer [Reset Reason] Default [Next Late Check Time] 7/28/2023 06:38:10 Timer] Reset System Timer [Reset Reason] Default [Next Late Check Time] 7/28/2023 06:38:10 Timer] Reset System Timer [Reset Reason] Default [Next Late Check Time] 7/28/2023 06:38:10 Timer] Reset System Timer [Reset Reason] Default [Next Late Check Time] 7/28/2023 06:38:10 Timer] Reset System Timer [Reset Reason] Default [Next Late Check Time] 7/28/2023 06:38:10 Timer] Reset System Timer [Reset Reason] Default [Next Late Check Time] 7/28/2023 06:38:10 Timer] Reset System Timer [Reset Reason] Default [Next Late Check Time] 7/28/2023 06:38:10 Timer] Reset System Timer [Reset Reason] Default [Next Late Check Time] 7/28/2023 06:38:10 Timer] Reset System Timer [Reset Reason] Default [Next Late Check Time] 7/28/2023 06:38:10 Timer] Reset System Timer [Reset Reason] Default [Next Late Check Time] 7/28/2023 06:38:10 Timer] Reset System Timer [Reset Reason] Default [Next Late Check Time] 7/28/2023 06:38:10 Timer] Reset System Timer [Reset Reason] Default [Next Late Check Time] 7/28/2023 06:38:10	SO6129 SO6129 SO6129 SO6129 SO6129 SO6129 SO6129 SO6129 SO6129 SO6129
7/27/2023	7/27/2023 7/27/2023 7/27/2023 7/27/2023 7/27/2023 7/27/2023 7/27/2023 7/27/2023 7/27/2023 7/27/2023	06:38:12 06:38:12 06:38:12 06:38:12 06:38:12 06:38:12 06:38:12 06:38:12 06:38:12	3111 3459 3113 4914 3115 2313 3122 3110 3452 5117 720 780	Reset System Timer	MARK STALL DRIVEWAY\N MARK STALL PL 23RD\S 23RD ST 18TH\N 18TH ST N 20th St ELLIS\N 21ST ST N 20th St ADA\W ADA ST RESSEGUIE\W RESSEGUIE ST 20TH\N 20TH ST N 20th St N 20th St N 20th St	Late Check Time] 7/28/2023 06:38:10 Timer] Reset System Timer [Reset Reason] Default [Next Late Check Time] 7/28/2023 06:38:10 Timer] Reset System Timer [Reset Reason] Default [Next Late Check Time] 7/28/2023 06:38:10 Timer] Reset System Timer [Reset Reason] Default [Next Late Check Time] 7/28/2023 06:38:10 Timer] Reset System Timer [Reset Reason] Default [Next Late Check Time] 7/28/2023 06:38:10 Timer] Reset System Timer [Reset Reason] Default [Next Late Check Time] 7/28/2023 06:38:10 Timer] Reset System Timer [Reset Reason] Default [Next Late Check Time] 7/28/2023 06:38:10 Timer] Reset System Timer [Reset Reason] Default [Next Late Check Time] 7/28/2023 06:38:10 Timer] Reset System Timer [Reset Reason] Default [Next Late Check Time] 7/28/2023 06:38:10 Timer] Reset System Timer [Reset Reason] Default [Next Late Check Time] 7/28/2023 06:38:10 Timer] Reset System Timer [Reset Reason] Default [Next Late Check Time] 7/28/2023 06:38:10 Timer] Reset System Timer [Reset Reason] Default [Next Late Check Time] 7/28/2023 06:38:10 Timer] Reset System Timer [Reset Reason] Default [Next Late Check Time] 7/28/2023 06:38:10 Timer] Reset System Timer [Reset Reason] Default [Next Late Check Time] 7/28/2023 06:38:10 Timer] Reset System Timer [Reset Reason] Default [Next Late Check Time] 7/28/2023 06:38:10 Timer] Reset System Timer [Reset Reason] Default [Next Late Check Time] 7/28/2023 06:38:10 Timer] Reset System Timer [Reset Reason] Default [Next Late Check Time] 7/28/2023 06:38:10	SO6129 SO6129 SO6129 SO6129 SO6129 SO6129 SO6129 SO6129 SO6129 SO6129 SO6129
Timer Reset Timer Reset Reason Default Next Sof 129	7/27/2023 7/27/2023 7/27/2023 7/27/2023 7/27/2023 7/27/2023 7/27/2023 7/27/2023 7/27/2023 7/27/2023 7/27/2023	06:38:12 06:38:12 06:38:12 06:38:12 06:38:12 06:38:12 06:38:12 06:38:12 06:38:12 06:38:12	3111 3459 3113 4914 3115 2313 3122 3110 3452 5117 720 780 3925	Reset System Timer	MARK STALL DRIVEWAY\N MARK STALL PL 23RD\S 23RD ST 18TH\N 18TH ST N 20th St ELLIS\N 21ST ST N 20th St ADA\W ADA ST RESSEGUIE\W RESSEGUIE ST N 20th St ADA\W ADA ST	Late Check Time] 7/28/2023 06:38:10 [Timer] Reset System Timer [Reset Reason] Default [Next Late Check Time] 7/28/2023 06:38:10 [Timer] Reset System Timer [Reset Reason] Default [Next Late Check Time] 7/28/2023 06:38:10 [Timer] Reset System Timer [Reset Reason] Default [Next Late Check Time] 7/28/2023 06:38:10 [Timer] Reset System Timer [Reset Reason] Default [Next Late Check Time] 7/28/2023 06:38:10 [Timer] Reset System Timer [Reset Reason] Default [Next Late Check Time] 7/28/2023 06:38:10 [Timer] Reset System Timer [Reset Reason] Default [Next Late Check Time] 7/28/2023 06:38:10 [Timer] Reset System Timer [Reset Reason] Default [Next Late Check Time] 7/28/2023 06:38:10 [Timer] Reset System Timer [Reset Reason] Default [Next Late Check Time] 7/28/2023 06:38:10 [Timer] Reset System Timer [Reset Reason] Default [Next Late Check Time] 7/28/2023 06:38:10 [Timer] Reset System Timer [Reset Reason] Default [Next Late Check Time] 7/28/2023 06:38:10 [Timer] Reset System Timer [Reset Reason] Default [Next Late Check Time] 7/28/2023 06:38:10 [Timer] Reset System Timer [Reset Reason] Default [Next Late Check Time] 7/28/2023 06:38:10 [Timer] Reset System Timer [Reset Reason] Default [Next Late Check Time] 7/28/2023 06:38:10 [Timer] Reset System Timer [Reset Reason] Default [Next Late Check Time] 7/28/2023 06:38:10 [Timer] Reset System Timer [Reset Reason] Default [Next Late Check Time] 7/28/2023 06:38:10 [Timer] Reset System Timer [Reset Reason] Default [Next Late Check Time] 7/28/2023 06:38:10 [Timer] Reset System Timer [Reset Reason] Default [Next Late Check Time] 7/28/2023 06:38:10 [Timer] Reset System Timer [Reset Reason] Default [Next Late Check Time] 7/28/2023 06:38:10 [Timer] Reset System Timer [Reset Reason] Default [Next Late Check Time] 7/28/2023 06:38:10	SO6129 SO6129 SO6129 SO6129 SO6129 SO6129 SO6129 SO6129 SO6129 SO6129 SO6129
Reset System Timer Reset Reason Default Next Sof 1915 Reset System Timer Reset System Timer Reset Reason Default Next Sof 1915 Reset System Timer 1917HW RESSEGUIE ST Timer] Reset System Timer Reset Reason Default Next Sof 1917HW RESSEGUIE ST Timer] Reset System Timer Reset Reason Default Next Sof 1917HW RESSEGUIE ST Timer] Reset System Timer Reset Reason Default Next Sof 1917HW RESSEGUIE ST Timer] Reset System Timer Reset Reason Default Next Sof 1917HW RESSEGUIE ST Timer] Reset System Timer Reset Reason Default Next Sof 1917HW RESSEGUIE ST Timer] Reset System Timer Reset Reason Default Next Sof 1917HW RESSEGUIE ST Timer] Reset System Timer Reset Reason Default Next Sof 1917HW RESSEGUIE ST Timer] Reset System Timer Reset Reason Default Next Sof 1917HW RESSEGUIE ST Timer] Reset System Timer Reset Reason Default Next Sof 1917HW RESSEGUIE ST Timer] Reset System Timer Reset Reason Default Next Sof 1917HW RESSEGUIE ST Timer] Reset System Timer Reset Reason Default Next Sof 1917HW RESSEGUIE ST Timer] Reset System Timer Reset Reason Default Next Sof 1917HW RESSEGUIE ST Timer] Reset System Timer Reset Reason Default Next Sof 1917HW RESSEGUIE ST Timer] Reset System Timer Reset Reason Default Next Sof 1917HW RESSEGUIE ST Timer] Reset System Timer Reset Reason Default Next Sof 1917HW RESSEGUIE ST Timer] Reset System Timer Reset Reason Default Next Sof 1917HW RESSEGUIE ST Timer] Reset System Timer Reset Reason Default Next Sof 1917HW RESSEGUIE ST Timer] Reset System Timer Reset System Timer Timer Reset System Timer Reset Reason Default Next Sof 1917HW RESSEGUIE ST Timer] Reset System Timer Reset System Timer Timer Reset System	7/27/2023 7/27/2023 7/27/2023 7/27/2023 7/27/2023 7/27/2023 7/27/2023 7/27/2023 7/27/2023 7/27/2023 7/27/2023	06:38:12 06:38:12 06:38:12 06:38:12 06:38:12 06:38:12 06:38:12 06:38:12 06:38:12 06:38:12 06:38:12	3111 3459 3113 4914 3115 2313 3122 3110 3452 5117 720 780 3925 S402	Reset System Timer	MARK STALL DRIVEWAY\N MARK STALL PL 23RD\S 23RD ST 18TH\N 18TH ST N 20th St ELLIS\N 21ST ST N 20th St ADA\W ADA ST RESSEGUIE\W RESSEGUIE ST 20TH\N 20TH ST N 20th St	Late Check Time] 7/28/2023 06:38:10 [Timer] Reset System Timer [Reset Reason] Default [Next Late Check Time] 7/28/2023 06:38:10 [Timer] Reset System Timer [Reset Reason] Default [Next Late Check Time] 7/28/2023 06:38:10 [Timer] Reset System Timer [Reset Reason] Default [Next Late Check Time] 7/28/2023 06:38:10 [Timer] Reset System Timer [Reset Reason] Default [Next Late Check Time] 7/28/2023 06:38:10 [Timer] Reset System Timer [Reset Reason] Default [Next Late Check Time] 7/28/2023 06:38:10 [Timer] Reset System Timer [Reset Reason] Default [Next Late Check Time] 7/28/2023 06:38:10 [Timer] Reset System Timer [Reset Reason] Default [Next Late Check Time] 7/28/2023 06:38:10 [Timer] Reset System Timer [Reset Reason] Default [Next Late Check Time] 7/28/2023 06:38:10 [Timer] Reset System Timer [Reset Reason] Default [Next Late Check Time] 7/28/2023 06:38:10 [Timer] Reset System Timer [Reset Reason] Default [Next Late Check Time] 7/28/2023 06:38:10 [Timer] Reset System Timer [Reset Reason] Default [Next Late Check Time] 7/28/2023 06:38:10 [Timer] Reset System Timer [Reset Reason] Default [Next Late Check Time] 7/28/2023 06:38:10 [Timer] Reset System Timer [Reset Reason] Default [Next Late Check Time] 7/28/2023 06:38:10 [Timer] Reset System Timer [Reset Reason] Default [Next Late Check Time] 7/28/2023 06:38:10 [Timer] Reset System Timer [Reset Reason] Default [Next Late Check Time] 7/28/2023 06:38:10 [Timer] Reset System Timer [Reset Reason] Default [Next Late Check Time] 7/28/2023 06:38:10 [Timer] Reset System Timer [Reset Reason] Default [Next Late Check Time] 7/28/2023 06:38:10 [Timer] Reset System Timer [Reset Reason] Default [Next Late Check Time] 7/28/2023 06:38:10 [Timer] Reset System Timer [Reset Reason] Default [Next Late Check Time] 7/28/2023 06:38:10	SO6129 SO6129 SO6129 SO6129 SO6129 SO6129 SO6129 SO6129 SO6129 SO6129 SO6129 SO6129
7/27/2023 06:38:12 1915 Reset System Timer 19TH\W RESSEGUIE ST Timer Reset Reson] Default [Next SO6129 Late Check Time] 7/28/2023 06:38:10 W FARMALL WAY Timer Reset Reson] Default [Next Late Check Time] 7/28/2023 06:38:10 So6129 W FARMALL WAY Timer Reset System Timer (Reset Reason] Default [Next Late Check Time] 7/28/2023 06:38:10 So6129 So61	7/27/2023 7/27/2023 7/27/2023 7/27/2023 7/27/2023 7/27/2023 7/27/2023 7/27/2023 7/27/2023 7/27/2023 7/27/2023 7/27/2023 7/27/2023	06:38:12 06:38:12 06:38:12 06:38:12 06:38:12 06:38:12 06:38:12 06:38:12 06:38:12 06:38:12 06:38:12	3111 3459 3113 4914 3115 2313 3122 3110 3452 5117 720 780 3925 S402 S404	Reset System Timer	MARK STALL DRIVEWAY\N MARK STALL PL 23RD\S 23RD ST 18TH\N 18TH ST N 20th St ELLIS\N 21ST ST N 20th St ADA\W ADA ST RESSEGUIE\W RESSEGUIE ST 20TH\N 20TH ST N 21ST ST N 20TH ST N 21ST ST N	Late Check Time] 7/28/2023 06:38:10 Timer] Reset System Timer [Reset Reason] Default [Next Late Check Time] 7/28/2023 06:38:10 Timer] Reset System Timer [Reset Reason] Default [Next Late Check Time] 7/28/2023 06:38:10 Timer] Reset System Timer [Reset Reason] Default [Next Late Check Time] 7/28/2023 06:38:10 Timer] Reset System Timer [Reset Reason] Default [Next Late Check Time] 7/28/2023 06:38:10 Timer] Reset System Timer [Reset Reason] Default [Next Late Check Time] 7/28/2023 06:38:10 Timer] Reset System Timer [Reset Reason] Default [Next Late Check Time] 7/28/2023 06:38:10 Timer] Reset System Timer [Reset Reason] Default [Next Late Check Time] 7/28/2023 06:38:10 Timer] Reset System Timer [Reset Reason] Default [Next Late Check Time] 7/28/2023 06:38:10 Timer] Reset System Timer [Reset Reason] Default [Next Late Check Time] 7/28/2023 06:38:10 Timer] Reset System Timer [Reset Reason] Default [Next Late Check Time] 7/28/2023 06:38:10 Timer] Reset System Timer [Reset Reason] Default [Next Late Check Time] 7/28/2023 06:38:10 Timer] Reset System Timer [Reset Reason] Default [Next Late Check Time] 7/28/2023 06:38:10 Timer] Reset System Timer [Reset Reason] Default [Next Late Check Time] 7/28/2023 06:38:10 Timer] Reset System Timer [Reset Reason] Default [Next Late Check Time] 7/28/2023 06:38:10 Timer] Reset System Timer [Reset Reason] Default [Next Late Check Time] 7/28/2023 06:38:10 Timer] Reset System Timer [Reset Reason] Default [Next Late Check Time] 7/28/2023 06:38:10 Timer] Reset System Timer [Reset Reason] Default [Next Late Check Time] 7/28/2023 06:38:10 Timer] Reset System Timer [Reset Reason] Default [Next Late Check Time] 7/28/2023 06:38:10 Timer] Reset System Timer [Reset Reason] Default [Next Late Check Time] 7/28/2023 06:38:10 Timer] Reset System Timer [Reset Reason] Default [Next Late Check Time] 7/28/2023 06:38:10	SO6129 SO6129 SO6129 SO6129 SO6129 SO6129 SO6129 SO6129 SO6129 SO6129 SO6129 SO6129 SO6129 SO6129
T/27/2023 O6:38:12 S505 Reset System Timer W FARMALL WAY Timer Resest System Timer Reset System Reset System Timer	7/27/2023 7/27/2023 7/27/2023 7/27/2023 7/27/2023 7/27/2023 7/27/2023 7/27/2023 7/27/2023 7/27/2023 7/27/2023 7/27/2023 7/27/2023 7/27/2023 7/27/2023	06:38:12 06:38:12 06:38:12 06:38:12 06:38:12 06:38:12 06:38:12 06:38:12 06:38:12 06:38:12 06:38:12 06:38:12 06:38:12	3111 3459 3113 4914 3115 2313 3122 3110 3452 5117 720 780 3925 S402 S404 3451	Reset System Timer	MARK STALL DRIVEWAY\N MARK STALL PL 23RD\S 23RD ST 18TH\N 18TH ST N 20th St ELLIS\N 21ST ST N 20th St ADA\W ADA ST 20TH\N 20TH ST N 21ST ST N 20th St N 21ST	Late Check Time] 7/28/2023 06:38:10 Timer] Reset System Timer [Reset Reason] Default [Next Late Check Time] 7/28/2023 06:38:10 Timer] Reset System Timer [Reset Reason] Default [Next Late Check Time] 7/28/2023 06:38:10 Timer] Reset System Timer [Reset Reason] Default [Next Late Check Time] 7/28/2023 06:38:10 Timer] Reset System Timer [Reset Reason] Default [Next Late Check Time] 7/28/2023 06:38:10 Timer] Reset System Timer [Reset Reason] Default [Next Late Check Time] 7/28/2023 06:38:10 Timer] Reset System Timer [Reset Reason] Default [Next Late Check Time] 7/28/2023 06:38:10 Timer] Reset System Timer [Reset Reason] Default [Next Late Check Time] 7/28/2023 06:38:10 Timer] Reset System Timer [Reset Reason] Default [Next Late Check Time] 7/28/2023 06:38:10 Timer] Reset System Timer [Reset Reason] Default [Next Late Check Time] 7/28/2023 06:38:10 Timer] Reset System Timer [Reset Reason] Default [Next Late Check Time] 7/28/2023 06:38:10 Timer] Reset System Timer [Reset Reason] Default [Next Late Check Time] 7/28/2023 06:38:10 Timer] Reset System Timer [Reset Reason] Default [Next Late Check Time] 7/28/2023 06:38:10 Timer] Reset System Timer [Reset Reason] Default [Next Late Check Time] 7/28/2023 06:38:10 Timer] Reset System Timer [Reset Reason] Default [Next Late Check Time] 7/28/2023 06:38:10 Timer] Reset System Timer [Reset Reason] Default [Next Late Check Time] 7/28/2023 06:38:10 Timer] Reset System Timer [Reset Reason] Default [Next Late Check Time] 7/28/2023 06:38:10 Timer] Reset System Timer [Reset Reason] Default [Next Late Check Time] 7/28/2023 06:38:10 Timer] Reset System Timer [Reset Reason] Default [Next Late Check Time] 7/28/2023 06:38:10 Timer] Reset System Timer [Reset Reason] Default [Next Late Check Time] 7/28/2023 06:38:10 Timer] Reset System Timer [Reset Reason] Default [Next Late Check Time] 7/28/2023 06:38:10	SO6129 SO6129 SO6129 SO6129 SO6129 SO6129 SO6129 SO6129 SO6129 SO6129 SO6129 SO6129 SO6129 SO6129
T/27/2023	7/27/2023 7/27/2023 7/27/2023 7/27/2023 7/27/2023 7/27/2023 7/27/2023 7/27/2023 7/27/2023 7/27/2023 7/27/2023 7/27/2023 7/27/2023 7/27/2023 7/27/2023	06:38:12 06:38:12 06:38:12 06:38:12 06:38:12 06:38:12 06:38:12 06:38:12 06:38:12 06:38:12 06:38:12 06:38:12 06:38:12 06:38:12 06:38:12	3111 3459 3113 4914 3115 2313 3122 3110 3452 5117 720 780 3925 \$402 \$404 3451 710	Reset System Timer	MARK STALL DRIVEWAY\N MARK STALL PL 23RD\S 23RD ST 18TH\N 18TH ST N 20th St ELLIS\N 21ST ST N 20th St ADA\W ADA ST RESSEGUIE\W RESSEGUIE ST 20TH\N 20TH ST N 20th St The standard s	Late Check Time] 7/28/2023 06:38:10 Timer] Reset System Timer [Reset Reason] Default [Next Late Check Time] 7/28/2023 06:38:10 Timer] Reset System Timer [Reset Reason] Default [Next Late Check Time] 7/28/2023 06:38:10 Timer] Reset System Timer [Reset Reason] Default [Next Late Check Time] 7/28/2023 06:38:10 Timer] Reset System Timer [Reset Reason] Default [Next Late Check Time] 7/28/2023 06:38:10 Timer] Reset System Timer [Reset Reason] Default [Next Late Check Time] 7/28/2023 06:38:10 Timer] Reset System Timer [Reset Reason] Default [Next Late Check Time] 7/28/2023 06:38:10 Timer] Reset System Timer [Reset Reason] Default [Next Late Check Time] 7/28/2023 06:38:10 Timer] Reset System Timer [Reset Reason] Default [Next Late Check Time] 7/28/2023 06:38:10 Timer] Reset System Timer [Reset Reason] Default [Next Late Check Time] 7/28/2023 06:38:10 Timer] Reset System Timer [Reset Reason] Default [Next Late Check Time] 7/28/2023 06:38:10 Timer] Reset System Timer [Reset Reason] Default [Next Late Check Time] 7/28/2023 06:38:10 Timer] Reset System Timer [Reset Reason] Default [Next Late Check Time] 7/28/2023 06:38:10 Timer] Reset System Timer [Reset Reason] Default [Next Late Check Time] 7/28/2023 06:38:10 Timer] Reset System Timer [Reset Reason] Default [Next Late Check Time] 7/28/2023 06:38:10 Timer] Reset System Timer [Reset Reason] Default [Next Late Check Time] 7/28/2023 06:38:10 Timer] Reset System Timer [Reset Reason] Default [Next Late Check Time] 7/28/2023 06:38:10 Timer] Reset System Timer [Reset Reason] Default [Next Late Check Time] 7/28/2023 06:38:10 Timer] Reset System Timer [Reset Reason] Default [Next Late Check Time] 7/28/2023 06:38:10 Timer] Reset System Timer [Reset Reason] Default [Next Late Check Time] 7/28/2023 06:38:10 Timer] Reset System Timer [Reset Reason] Default [Next Late Check Time] 7/28/2023 06:38:10 Timer] Reset System Timer [Reset Reason] Default [Next Late Check Time] 7/28/2023 06:38:10	SO6129 SO6129 SO6129 SO6129 SO6129 SO6129 SO6129 SO6129 SO6129 SO6129 SO6129 SO6129 SO6129 SO6129 SO6129
7/27/2023 06:55:10 4316 Update Sector N 20th St Tom Sector CW to VALLEY 4316 7/27/2023 06:55:32 720 Available N 20th St Unit Cleared From Incident 23-0237393 720 7/27/2023 06:59:06 1251 Dispatched 20THIN 20TH ST N 20th St, Response Number: VAL323-0136448; 1251 7/27/2023 07:00:02 1251 Enroute N 20th St Responding From = 20THIN 20TH ST. 1251 7/27/2023 07:00:03 3452 Available N 20th St Unit Cleared From Incident 23-0237393 3452 7/27/2023 07:05:11 User Action N 20th St Unit Cleared From Incident 23-0237393 3452 7/27/2023 07:07:34 229 Dispatched MARK STALL DRIVEWAYIN MARK In 20th St, Response Number: VAL323-0136455; 2229	7/27/2023 7/27/2023 7/27/2023 7/27/2023 7/27/2023 7/27/2023 7/27/2023 7/27/2023 7/27/2023 7/27/2023 7/27/2023 7/27/2023 7/27/2023 7/27/2023 7/27/2023 7/27/2023 7/27/2023 7/27/2023	06:38:12 06:38:12 06:38:12 06:38:12 06:38:12 06:38:12 06:38:12 06:38:12 06:38:12 06:38:12 06:38:12 06:38:12 06:38:12 06:38:12 06:38:12 06:38:12 06:38:12	3111 3459 3113 4914 3115 2313 3122 3110 3452 5117 720 780 3925 \$402 \$404 3451 710 1915	Reset System Timer	MARK STALL DRIVEWAY\N MARK STALL PL 23RD\S 23RD ST 18TH\N 18TH ST N 20th St ELLIS\N 21ST ST N 20th St ADA\W ADA ST RESSEGUIE\W RESSEGUIE ST 20TH\N 20TH ST N 20th ST ELLIS\W ADA\W ADA ST STAN ADA\W ADA ST STAN ADA\W ADA ST ELLIS\W STAN ADA\W ADA ST STAN ADA\W ADA ST ELLIS\W STAN ADA\W ADA ST ST	Late Check Time] 7/28/2023 06:38:10 Timer] Reset System Timer [Reset Reason] Default [Next Late Check Time] 7/28/2023 06:38:10 Timer] Reset System Timer [Reset Reason] Default [Next Late Check Time] 7/28/2023 06:38:10 Timer] Reset System Timer [Reset Reason] Default [Next Late Check Time] 7/28/2023 06:38:10 Timer] Reset System Timer [Reset Reason] Default [Next Late Check Time] 7/28/2023 06:38:10 Timer] Reset System Timer [Reset Reason] Default [Next Late Check Time] 7/28/2023 06:38:10 Timer] Reset System Timer [Reset Reason] Default [Next Late Check Time] 7/28/2023 06:38:10 Timer] Reset System Timer [Reset Reason] Default [Next Late Check Time] 7/28/2023 06:38:10 Timer] Reset System Timer [Reset Reason] Default [Next Late Check Time] 7/28/2023 06:38:10 Timer] Reset System Timer [Reset Reason] Default [Next Late Check Time] 7/28/2023 06:38:10 Timer] Reset System Timer [Reset Reason] Default [Next Late Check Time] 7/28/2023 06:38:10 Timer] Reset System Timer [Reset Reason] Default [Next Late Check Time] 7/28/2023 06:38:10 Timer] Reset System Timer [Reset Reason] Default [Next Late Check Time] 7/28/2023 06:38:10 Timer] Reset System Timer [Reset Reason] Default [Next Late Check Time] 7/28/2023 06:38:10 Timer] Reset System Timer [Reset Reason] Default [Next Late Check Time] 7/28/2023 06:38:10 Timer] Reset System Timer [Reset Reason] Default [Next Late Check Time] 7/28/2023 06:38:10 Timer] Reset System Timer [Reset Reason] Default [Next Late Check Time] 7/28/2023 06:38:10 Timer] Reset System Timer [Reset Reason] Default [Next Late Check Time] 7/28/2023 06:38:10 Timer] Reset System Timer [Reset Reason] Default [Next Late Check Time] 7/28/2023 06:38:10 Timer] Reset System Timer [Reset Reason] Default [Next Late Check Time] 7/28/2023 06:38:10 Timer] Reset System Timer [Reset Reason] Default [Next Late Check Time] 7/28/2023 06:38:10 Timer] Reset System Timer [Reset Reason] Default [Next Late Check Time] 7/28/2023 06:38:10 Timer] Reset System Timer [Reset Reason] Default [Next Late Check Time] 7/28/	SO6129 SO6129 SO6129 SO6129 SO6129 SO6129 SO6129 SO6129 SO6129 SO6129 SO6129 SO6129 SO6129 SO6129 SO6129 SO6129
7/27/2023 06:59:06 1251 Dispatched 20THIN 20TH ST N 20th St; Response Number: VAL323-0136448; 1251 7/27/2023 06:59:06 1251 Enroute N 20th St Responding From = 20THIN 20TH ST. 1251 7/27/2023 07:03:03 1251 On Scene N 20th St 1251 7/27/2023 07:03:03 1252 Available N 20th St Unit Cleared From Incident 23-0237393 1252 7/27/2023 07:05:11 User Clicked Exit/Save SO4722 7/27/2023 07:07:34 229 Dispatched MARK STALL DRIVEWAYN MARK	7/27/2023 7/27/2023	06:38:12 06:38:12 06:38:12 06:38:12 06:38:12 06:38:12 06:38:12 06:38:12 06:38:12 06:38:12 06:38:12 06:38:12 06:38:12 06:38:12 06:38:12 06:38:12 06:38:12 06:38:12	3111 3459 3113 4914 3115 2313 3122 3110 3452 5117 720 780 3925 \$402 \$404 3451 710 1915 \$505	Reset System Timer	MARK STALL DRIVEWAY\N MARK STALL PL 23RD\S 23RD ST 18TH\N 18TH ST N 20th St ELLIS\N 21ST ST N 20th St ADA\W ADA ST RESSEGUIE\W RESSEGUIE ST 20TH\N 20TH ST N 20th ST ELLIS\W ADA\W ADA ST STAN ADA\W ADA ST STAN ADA\W ADA ST ELLIS\W STAN ADA\W ADA ST STAN ADA\W ADA ST ELLIS\W STAN ADA\W ADA ST ST	Late Check Time] 7/28/2023 06:38:10 Timer] Resest System Timer [Reset Reason] Default [Next Late Check Time] 7/28/2023 06:38:10 Timer] Reset System Timer [Reset Reason] Default [Next Late Check Time] 7/28/2023 06:38:10 Timer] Reset System Timer [Reset Reason] Default [Next Late Check Time] 7/28/2023 06:38:10 Timer] Reset System Timer [Reset Reason] Default [Next Late Check Time] 7/28/2023 06:38:10 Timer] Reset System Timer [Reset Reason] Default [Next Late Check Time] 7/28/2023 06:38:10 Timer] Reset System Timer [Reset Reason] Default [Next Late Check Time] 7/28/2023 06:38:10 Timer] Reset System Timer [Reset Reason] Default [Next Late Check Time] 7/28/2023 06:38:10 Timer] Reset System Timer [Reset Reason] Default [Next Late Check Time] 7/28/2023 06:38:10 Timer] Reset System Timer [Reset Reason] Default [Next Late Check Time] 7/28/2023 06:38:10 Timer] Reset System Timer [Reset Reason] Default [Next Late Check Time] 7/28/2023 06:38:10 Timer] Reset System Timer [Reset Reason] Default [Next Late Check Time] 7/28/2023 06:38:10 Timer] Reset System Timer [Reset Reason] Default [Next Late Check Time] 7/28/2023 06:38:10 Timer] Reset System Timer [Reset Reason] Default [Next Late Check Time] 7/28/2023 06:38:10 Timer] Reset System Timer [Reset Reason] Default [Next Late Check Time] 7/28/2023 06:38:10 Timer] Reset System Timer [Reset Reason] Default [Next Late Check Time] 7/28/2023 06:38:10 Timer] Reset System Timer [Reset Reason] Default [Next Late Check Time] 7/28/2023 06:38:10 Timer] Reset System Timer [Reset Reason] Default [Next Late Check Time] 7/28/2023 06:38:10 Timer] Reset System Timer [Reset Reason] Default [Next Late Check Time] 7/28/2023 06:38:10 Timer] Reset System Timer [Reset Reason] Default [Next Late Check Time] 7/28/2023 06:38:10 Timer] Reset System Timer [Reset Reason] Default [Next Late Check Time] 7/28/2023 06:38:10 Timer] Reset System Timer [Reset Reason] Default [Next Late Check Time] 7/28/2023 06:38:10 Timer] Reset System Timer [Reset Reason] Default [Next Late Check Time] 7/28	SO6129 SO6129 SO6129 SO6129 SO6129 SO6129 SO6129 SO6129 SO6129 SO6129 SO6129 SO6129 SO6129 SO6129 SO6129 SO6129 SO6129
7/27/2023 07:00:02 1251 On Scene N 20th St 1251 7/27/2023 07:03:03 3452 Available N 20th St Unit Cleared From Incident 23-0237393 3452 7/27/2023 07:05:11 User Action User Clicked Exit/Save SO4722 7/27/2023 07:07:34 229 Dispatched MARK STALL DRIVEWAY\N MARK	7/27/2023 7/27/2023	06:38:12 06:38:12 06:38:12 06:38:12 06:38:12 06:38:12 06:38:12 06:38:12 06:38:12 06:38:12 06:38:12 06:38:12 06:38:12 06:38:12 06:38:12 06:38:12 06:38:12 06:38:12 06:38:12	3111 3459 3113 4914 3115 2313 3122 3110 3452 5117 720 780 3925 S402 S404 3451 710 1915 S505 4316 4316	Reset System Timer	MARK STALL DRIVEWAY\N MARK STALL PL 23RD\S 23RD ST 18TH\N 18TH ST N 20th St ELLIS\N 21ST ST N 20th St ADA\W ADA ST RESSEGUIE\W RESSEGUIE ST 20TH\N 20TH ST N 20th St ST ELLIS\W ADA\W ADA ST ELLIS\W ELLIS AVE RESSEGUIE\W RESSEGUIE ST 18TH\N 18TH ST ELLIS\W ELLIS AVE RESSEGUIE\W RESSEGUIE ST 19TH\W RESSEGUIE ST W FARMALL WAY	Late Check Time] 7/28/2023 06:38:10 Timer] Reset System Timer [Reset Reason] Default [Next Late Check Time] 7/28/2023 06:38:10 Timer] Reset System Timer [Reset Reason] Default [Next Late Check Time] 7/28/2023 06:38:10 Timer] Reset System Timer [Reset Reason] Default [Next Late Check Time] 7/28/2023 06:38:10 Timer] Reset System Timer [Reset Reason] Default [Next Late Check Time] 7/28/2023 06:38:10 Timer] Reset System Timer [Reset Reason] Default [Next Late Check Time] 7/28/2023 06:38:10 Timer] Reset System Timer [Reset Reason] Default [Next Late Check Time] 7/28/2023 06:38:10 Timer] Reset System Timer [Reset Reason] Default [Next Late Check Time] 7/28/2023 06:38:10 Timer] Reset System Timer [Reset Reason] Default [Next Late Check Time] 7/28/2023 06:38:10 Timer] Reset System Timer [Reset Reason] Default [Next Late Check Time] 7/28/2023 06:38:10 Timer] Reset System Timer [Reset Reason] Default [Next Late Check Time] 7/28/2023 06:38:10 Timer] Reset System Timer [Reset Reason] Default [Next Late Check Time] 7/28/2023 06:38:10 Timer] Reset System Timer [Reset Reason] Default [Next Late Check Time] 7/28/2023 06:38:10 Timer] Reset System Timer [Reset Reason] Default [Next Late Check Time] 7/28/2023 06:38:10 Timer] Reset System Timer [Reset Reason] Default [Next Late Check Time] 7/28/2023 06:38:10 Timer] Reset System Timer [Reset Reason] Default [Next Late Check Time] 7/28/2023 06:38:10 Timer] Reset System Timer [Reset Reason] Default [Next Late Check Time] 7/28/2023 06:38:10 Timer] Reset System Timer [Reset Reason] Default [Next Late Check Time] 7/28/2023 06:38:10 Timer] Reset System Timer [Reset Reason] Default [Next Late Check Time] 7/28/2023 06:38:10 Timer] Reset System Timer [Reset Reason] Default [Next Late Check Time] 7/28/2023 06:38:10 Timer] Reset System Timer [Reset Reason] Default [Next Late Check Time] 7/28/2023 06:38:10 Timer] Reset System Timer [Reset Reason] Default [Next Late Check Time] 7/28/2023 06:38:10 Timer] Reset System Timer [Reset Reason] Default [Next Late Check Time] 7/28/	SO6129 SO6129 SO6129 SO6129 SO6129 SO6129 SO6129 SO6129 SO6129 SO6129 SO6129 SO6129 SO6129 SO6129 SO6129 SO6129 SO6129 SO6129
7/27/2023 07:05:11 UserAction User clicked Exit/Save SO4722 7/27/2023 07:07:34 2229 Dispatched MARK STALL DRIVEWAY\N MARK User clicked Exit/Save SO4722 MARK STALL DRIVEWAY\N MARK N 20th St; Response Number: VAL323-0136455; 2229	7/27/2023 7/27/2023	06:38:12 06:38:12	3111 3459 3113 4914 3115 2313 3122 3110 3452 5117 720 780 3925 S402 S404 3451 710 1915 S505 4316 4316 720 1251	Reset System Timer Dispatched Update Sector Available Dispatched	MARK STALL DRIVEWAY\N MARK STALL PL 23RD\S 23RD ST 18TH\N 18TH ST N 20th St ELLIS\N 21ST ST N 20th St ADA\W ADA ST RESSEGUIE\W RESSEGUIE ST 20TH\N 20TH ST N 20th St N 20th St N 20th St N 20th St ST 18TH\N 18TH ST ELLIS\W ELLIS AVE RESSEGUIE\W RESSEGUIE ST UTH\N 18TH ST S	Late Check Time] 7/28/2023 06:38:10 Timer] Reset System Timer [Reset Reason] Default [Next Late Check Time] 7/28/2023 06:38:10 Timer] Reset System Timer [Reset Reason] Default [Next Late Check Time] 7/28/2023 06:38:10 Timer] Reset System Timer [Reset Reason] Default [Next Late Check Time] 7/28/2023 06:38:10 Timer] Reset System Timer [Reset Reason] Default [Next Late Check Time] 7/28/2023 06:38:10 Timer] Reset System Timer [Reset Reason] Default [Next Late Check Time] 7/28/2023 06:38:10 Timer] Reset System Timer [Reset Reason] Default [Next Late Check Time] 7/28/2023 06:38:10 Timer] Reset System Timer [Reset Reason] Default [Next Late Check Time] 7/28/2023 06:38:10 Timer] Reset System Timer [Reset Reason] Default [Next Late Check Time] 7/28/2023 06:38:10 Timer] Reset System Timer [Reset Reason] Default [Next Late Check Time] 7/28/2023 06:38:10 Timer] Reset System Timer [Reset Reason] Default [Next Late Check Time] 7/28/2023 06:38:10 Timer] Reset System Timer [Reset Reason] Default [Next Late Check Time] 7/28/2023 06:38:10 Timer] Reset System Timer [Reset Reason] Default [Next Late Check Time] 7/28/2023 06:38:10 Timer] Reset System Timer [Reset Reason] Default [Next Late Check Time] 7/28/2023 06:38:10 Timer] Reset System Timer [Reset Reason] Default [Next Late Check Time] 7/28/2023 06:38:10 Timer] Reset System Timer [Reset Reason] Default [Next Late Check Time] 7/28/2023 06:38:10 Timer] Reset System Timer [Reset Reason] Default [Next Late Check Time] 7/28/2023 06:38:10 Timer] Reset System Timer [Reset Reason] Default [Next Late Check Time] 7/28/2023 06:38:10 Timer] Reset System Timer [Reset Reason] Default [Next Late Check Time] 7/28/2023 06:38:10 Timer] Reset System Timer [Reset Reason] Default [Next Late Check Time] 7/28/2023 06:38:10 Timer] Reset System Timer [Reset Reason] Default [Next Late Check Time] 7/28/2023 06:38:10 Timer] Reset System Timer [Reset Reason] Default [Next Late Check Time] 7/28/2023 06:38:10 Timer] Reset System Timer [Reset Reason] Default [Next Late Check Time] 7/28/	SO6129 SO6129 SO6129 SO6129 SO6129 SO6129 SO6129 SO6129 SO6129 SO6129 SO6129 SO6129 SO6129 SO6129 SO6129 SO6129 SO6129 SO6129 SO6129
	7/27/2023 7/27/2023	06:38:12 06:38:12	3111 3459 3113 4914 3115 2313 3122 3110 3452 5117 720 780 3925 S402 S404 3451 710 1915 S505 4316 4316 720 1251 1251	Reset System Timer Dispatched Update Sector Available Dispatched Enroute On Scene	MARK STALL DRIVEWAY\N MARK STALL PL 23RD\S 23RD ST 18TH\N 18TH ST N 20th St ELLIS\N 21ST ST N 20th St ADA\W ADA ST RESSEGUIE\W RESSEGUIE ST 20TH\N 20TH ST N 20th St N 20th St N 20th St N 20th St ST BTH\N 18TH ST ELLIS\W ELLIS AVE RESSEGUIE\W RESSEGUIE ST UTH\N 20TH ST N 20th ST	Late Check Time] 7/28/2023 06:38:10 Timer] Reset System Timer [Reset Reason] Default [Next Late Check Time] 7/28/2023 06:38:10 Timer] Reset System Timer [Reset Reason] Default [Next Late Check Time] 7/28/2023 06:38:10 Timer] Reset System Timer [Reset Reason] Default [Next Late Check Time] 7/28/2023 06:38:10 Timer] Reset System Timer [Reset Reason] Default [Next Late Check Time] 7/28/2023 06:38:10 Timer] Reset System Timer [Reset Reason] Default [Next Late Check Time] 7/28/2023 06:38:10 Timer] Reset System Timer [Reset Reason] Default [Next Late Check Time] 7/28/2023 06:38:10 Timer] Reset System Timer [Reset Reason] Default [Next Late Check Time] 7/28/2023 06:38:10 Timer] Reset System Timer [Reset Reason] Default [Next Late Check Time] 7/28/2023 06:38:10 Timer] Reset System Timer [Reset Reason] Default [Next Late Check Time] 7/28/2023 06:38:10 Timer] Reset System Timer [Reset Reason] Default [Next Late Check Time] 7/28/2023 06:38:10 Timer] Reset System Timer [Reset Reason] Default [Next Late Check Time] 7/28/2023 06:38:10 Timer] Reset System Timer [Reset Reason] Default [Next Late Check Time] 7/28/2023 06:38:10 Timer] Reset System Timer [Reset Reason] Default [Next Late Check Time] 7/28/2023 06:38:10 Timer] Reset System Timer [Reset Reason] Default [Next Late Check Time] 7/28/2023 06:38:10 Timer] Reset System Timer [Reset Reason] Default [Next Late Check Time] 7/28/2023 06:38:10 Timer] Reset System Timer [Reset Reason] Default [Next Late Check Time] 7/28/2023 06:38:10 Timer] Reset System Timer [Reset Reason] Default [Next Late Check Time] 7/28/2023 06:38:10 Timer] Reset System Timer [Reset Reason] Default [Next Late Check Time] 7/28/2023 06:38:10 Timer] Reset System Timer [Reset Reason] Default [Next Late Check Time] 7/28/2023 06:38:10 Timer] Reset System Timer [Reset Reason] Default [Next Late Check Time] 7/28/2023 06:38:10 Timer] Reset System Timer [Reset Reason] Default [Next Late Check Time] 7/28/2023 06:38:10 Timer] Reset System Timer [Reset Reason] Default [Next Late Check Time] 7/28/	SO6129 SO6129
	7/27/2023 7/27/2023	06:38:12 06:38:12 06:38:12 06:38:12 06:38:12 06:38:12 06:38:12 06:38:12 06:38:12 06:38:12 06:38:12 06:38:12 06:38:12 06:38:12 06:38:12 06:38:12 06:38:12 06:38:12 06:38:10 06:55:10 06:55:10 06:55:30 06:59:06 06:59:06 07:00:02 07:03:03 07:05:11	3111 3459 3113 4914 3115 2313 3122 3110 3452 5117 720 780 3925 S402 S404 3451 710 1915 S505 4316 4316 4316 720 720 720 7251 1251 1251 1251	Reset System Timer	MARK STALL DRIVEWAY\N MARK STALL PL 23RD\S 23RD ST 18TH\N 18TH ST N 20th St ELLIS\N 21ST ST N 20th St ADA\W ADA ST RESSEGUIE\W RESSEGUIE ST 20TH\N 20TH ST N 20th St N 20th St N 20th St N 20th St ELLIS\W ELLIS AVE RESSEGUIE\W RESSEGUIE ST 18TH\N 18TH ST ELLIS\W ELLIS AVE RESSEGUIE\W RESSEGUIE ST W FARMALL WAY N 20th St	Late Check Time] 7/28/2023 06:38:10 Timer] Resest System Timer [Reset Reason] Default [Next Late Check Time] 7/28/2023 06:38:10 Timer] Reset System Timer [Reset Reason] Default [Next Late Check Time] 7/28/2023 06:38:10 Timer] Reset System Timer [Reset Reason] Default [Next Late Check Time] 7/28/2023 06:38:10 Timer] Reset System Timer [Reset Reason] Default [Next Late Check Time] 7/28/2023 06:38:10 Timer] Reset System Timer [Reset Reason] Default [Next Late Check Time] 7/28/2023 06:38:10 Timer] Reset System Timer [Reset Reason] Default [Next Late Check Time] 7/28/2023 06:38:10 Timer] Reset System Timer [Reset Reason] Default [Next Late Check Time] 7/28/2023 06:38:10 Timer] Reset System Timer [Reset Reason] Default [Next Late Check Time] 7/28/2023 06:38:10 Timer] Reset System Timer [Reset Reason] Default [Next Late Check Time] 7/28/2023 06:38:10 Timer] Reset System Timer [Reset Reason] Default [Next Late Check Time] 7/28/2023 06:38:10 Timer] Reset System Timer [Reset Reason] Default [Next Late Check Time] 7/28/2023 06:38:10 Timer] Reset System Timer [Reset Reason] Default [Next Late Check Time] 7/28/2023 06:38:10 Timer] Reset System Timer [Reset Reason] Default [Next Late Check Time] 7/28/2023 06:38:10 Timer] Reset System Timer [Reset Reason] Default [Next Late Check Time] 7/28/2023 06:38:10 Timer] Reset System Timer [Reset Reason] Default [Next Late Check Time] 7/28/2023 06:38:10 Timer] Reset System Timer [Reset Reason] Default [Next Late Check Time] 7/28/2023 06:38:10 Timer] Reset System Timer [Reset Reason] Default [Next Late Check Time] 7/28/2023 06:38:10 Timer] Reset System Timer [Reset Reason] Default [Next Late Check Time] 7/28/2023 06:38:10 Timer] Reset System Timer [Reset Reason] Default [Next Late Check Time] 7/28/2023 06:38:10 Timer] Reset System Timer [Reset Reason] Default [Next Late Check Time] 7/28/2023 06:38:10 Timer] Reset System Timer [Reset Reason] Default [Next Late Check Time] 7/28/2023 06:38:10 Timer] Reset System Timer [Reset Reason] Default [Next Late Check Time] 7/28	SO6129 SO

4/4/24, 10:1	8 AM		In	form Browser - Rep	ports - Incident Report	
7/27/2023	07:07:34	2229	Enroute	N 20th St	Responding From = MARK STALL DRIVEWAY\N MARK STALL PL.	2229
7/27/2023 7/27/2023	07:08:04	4421 4421	Dispatched	WB I184\N COLE RD	N 20th St; Response Number: VAL323-0136456;	4421 4421
7/27/2023	07:08:04 07:08:04	4421	Update Sector Enroute	N 20th St N 20th St	From Sector CW to VALLEY Responding From = WB I184\N COLE RD.	4421
7/27/2023 7/27/2023	07:08:15 07:09:29	S505	On Scene Premise History Access	N 20th St	Premise History Viewed	SO4232 SO5527
7/27/2023 7/27/2023	07:10:03 07:10:18	3455	Incident Late Reset System Timer	ELLIS\W ELLIS AVE	Active incident marked as late [Timer] Reset System Timer [Reset Reason] Default [Next	SO4722
7/27/2023	07:10:18	3111	Reset System Timer	MARK STALL DRIVEWAY\N MARK	Late Check Time] 7/28/2023 07:10:17 [Timer] Reset System Timer [Reset Reason] Default [Next	SO4722
7/27/2023	07:10:18	3459	Reset System Timer	STALL PL STATE\W STATE ST	Late Check Time] 7/28/2023 07:10:17 [Timer] Reset System Timer [Reset Reason] Default [Next	SO4722
7/27/2023	07:10:18	3113	Reset System Timer	18TH\N 18TH ST	Late Check Time] 7/28/2023 07:10:17 [Timer] Reset System Timer [Reset Reason] Default [Next	SO4722
7/27/2023	07:10:18	4914	Reset System Timer	N 20th St	Late Check Time] 7/28/2023 07:10:17 [Timer] Reset System Timer [Reset Reason] Default [Next	SO4722
7/27/2023	07:10:18	3115	Reset System Timer	ELLIS\N 21ST ST	Late Check Time] 7/28/2023 07:10:17 [Timer] Reset System Timer [Reset Reason] Default [Next	SO4722
7/27/2023	07:10:18	2313	Reset System Timer	N 20th St	Late Check Time] 7/28/2023 07:10:17 [Timer] Reset System Timer [Reset Reason] Default [Next	SO4722
7/27/2023	07:10:18	3122	Reset System Timer	ADA\W ADA ST	Late Check Time] 7/28/2023 07:10:17 [Timer] Reset System Timer [Reset Reason] Default [Next	SO4722
7/27/2023	07:10:18	3110	Reset System Timer	RESSEGUIE\W RESSEGUIE ST	Late Check Time] 7/28/2023 07:10:17 [Timer] Reset System Timer [Reset Reason] Default [Next	SO4722
7/27/2023	07:10:18	5117	Reset System Timer	N 20th St	Late Check Time] 7/28/2023 07:10:17 [Timer] Reset System Timer [Reset Reason] Default [Next	SO4722
7/27/2023	07:10:18	780	Reset System Timer	N 20th St	Late Check Time] 7/28/2023 07:10:17 [Timer] Reset System Timer [Reset Reason] Default [Next	SO4722
7/27/2023	07:10:18	3925	Reset System Timer	ADA\W ADA ST	Late Check Time] 7/28/2023 07:10:17 [Timer] Reset System Timer [Reset Reason] Default [Next	SO4722
7/27/2023	07:10:18	S402	Reset System Timer	18TH\N 18TH ST	Late Check Time] 7/28/2023 07:10:17 [Timer] Reset System Timer [Reset Reason] Default [Next	SO4722
7/27/2023	07:10:18	S404	Reset System Timer	18TH\N 18TH ST	Late Check Time] 7/28/2023 07:10:17 [Timer] Reset System Timer [Reset Reason] Default [Next	SO4722
7/27/2023	07:10:18	3451	Reset System Timer	20TH\N 20TH ST	Late Check Time] 7/28/2023 07:10:17 [Timer] Reset System Timer [Reset Reason] Default [Next	SO4722
7/27/2023	07:10:18	710	Reset System Timer	RESSEGUIE\W RESSEGUIE ST	Late Check Time] 7/28/2023 07:10:17 [Timer] Reset System Timer [Reset Reason] Default [Next	SO4722
7/27/2023	07:10:18	1915	Reset System Timer	19TH\W RESSEGUIE ST	Late Check Time] 7/28/2023 07:10:17 [Timer] Reset System Timer [Reset Reason] Default [Next	SO4722
7/27/2023	07:10:18	S505	Reset System Timer	<u> </u>	Late Check Time] 7/28/2023 07:10:17	SO4722
7/27/2023		4316		N 20th St 3461 EB I184\EB I184	[Timer] Reset System Timer [Reset Reason] Default [Next Late Check Time] 7/28/2023 07:10:17	SO4722
	07:10:18		Reset System Timer		[Timer] Reset System Timer [Reset Reason] Default [Next Late Check Time] 7/28/2023 07:10:17	
7/27/2023	07:10:18	1251	Reset System Timer	20TH\N 20TH ST MARK STALL DRIVEWAY\N MARK	[Timer] Reset System Timer [Reset Reason] Default [Next Late Check Time] 7/28/2023 07:10:17	SO4722
7/27/2023	07:10:19	2229	Reset System Timer	STALL PL	[Timer] Reset System Timer [Reset Reason] Default [Next Late Check Time] 7/28/2023 07:10:17	SO4722
7/27/2023	07:10:19	4421	Reset System Timer	EB I184\W CHINDEN BLVD	[Timer] Reset System Timer [Reset Reason] Default [Next Late Check Time] 7/28/2023 07:10:17	SO4722
7/27/2023	07:10:30	2229	Arrived 2nd Loc	B19	Incident ID = 5181080, 333 N MARK STALL PL 43608135, 116301522, 5404000, 233 N MARK STALL PL 43608135, 116301522, 5404000, 233 N MARK STALL PL 43608435	SO4722
7/27/2023	07:10:39	3111	Arrived 2nd Loc	B19	Incident ID = 5181080, 333 N MARK STALL PL 43608135, 116301522,	SO4722
7/27/2023 7/27/2023	07:10:55 07:11:00	2229	Premise History Access Enroute	N 20th St	Premise History Viewed Responding From = EMERALD\W EMERALD ST.	SO5527 2229
7/27/2023 7/27/2023	07:11:27 07:12:27	3451	On Scene Read Comment	N 20th St	Comment for Incident 080 was Marked as Read.	SO4722 SO4722
7/27/2023 7/27/2023	07:12:58 07:13:04		UserAction UserAction		User clicked Exit/Save User clicked Exit/Save	SO6129 SO4722
7/27/2023 7/27/2023	07:20:39 07:20:49	3455	Incident Late Reset System Timer	20TH\N 20TH ST	Active incident marked as late [Timer] Reset System Timer [Reset Reason] Default [Next	SO4722
7/27/2023	07:20:49	3111	Reset System Timer	333 N MARK STALL PL [B19]	Late Check Time] 7/28/2023 07:20:48 [Timer] Reset System Timer [Reset Reason] Default [Next	SO4722
7/27/2023	07:20:49	3459	Reset System Timer	STATE\W STATE ST	Late Check Time] 7/28/2023 07:20:48 [Timer] Reset System Timer [Reset Reason] Default [Next	SO4722
7/27/2023	07:20:49	3113	Reset System Timer	18TH\N 18TH ST	Late Check Time] 7/28/2023 07:20:48 [Timer] Reset System Timer [Reset Reason] Default [Next	SO4722
7/27/2023	07:20:49	4914	Reset System Timer	N 20th St	Late Check Time] 7/28/2023 07:20:48 [Timer] Reset System Timer [Reset Reason] Default [Next	SO4722
7/27/2023	07:20:49	3115	Reset System Timer	ELLIS\N 21ST ST	Late Check Time] 7/28/2023 07:20:48 [Timer] Reset System Timer [Reset Reason] Default [Next	SO4722
7/27/2023	07:20:49	2313	Reset System Timer	N 20th St	Late Check Time] 7/28/2023 07:20:48 [Timer] Reset System Timer [Reset Reason] Default [Next	SO4722
7/27/2023	07:20:49	3122	Reset System Timer	ADA\W ADA ST	Late Check Time] 7/28/2023 07:20:48 [Timer] Reset System Timer [Reset Reason] Default [Next	SO4722
7/27/2023	07:20:49	3110	Reset System Timer	RESSEGUIE\W RESSEGUIE ST	Late Check Time] 7/28/2023 07:20:48 [Timer] Reset System Timer [Reset Reason] Default [Next	SO4722
7/27/2023	07:20:49	5117	Reset System Timer	N 20th St	Late Check Time] 7/28/2023 07:20:48 [Timer] Reset System Timer [Reset Reason] Default [Next	SO4722
7/27/2023	07:20:49	780	Reset System Timer	N 20th St	Late Check Time] 7/28/2023 07:20:48 [Timer] Reset System Timer [Reset Reason] Default [Next	SO4722
7/27/2023	07:20:49	3925	Reset System Timer	ADA\W ADA ST	Late Check Time] 7/28/2023 07:20:48 [Timer] Reset System Timer [Reset Reason] Default [Next	SO4722
7/27/2023	07:20:49	S402	Reset System Timer	18TH\N 18TH ST	Late Check Time] 7/28/2023 07:20:48 [Timer] Reset System Timer [Reset Reason] Default [Next	SO4722
7/27/2023	07:20:49	S404	Reset System Timer	18TH\N 18TH ST	Late Check Time] 7/28/2023 07:20:48 [Timer] Reset System Timer [Reset Reason] Default [Next	SO4722
7/27/2023	07:20:49	3451	Reset System Timer	20TH\N 20TH ST	Late Check Time] 7/28/2023 07:20:48 [Timer] Reset System Timer [Reset Reason] Default [Next	SO4722
7/27/2023	07:20:49	710	Reset System Timer	RESSEGUIE\W RESSEGUIE ST	Late Check Time] 7/28/2023 07:20:48 [Timer] Reset System Timer [Reset Reason] Default [Next	SO4722
7/27/2023	07:20:49	1915	Reset System Timer	19TH\W RESSEGUIE ST	Late Check Time] 7/28/2023 07:20:48 [Timer] Reset System Timer [Reset Reason] Default [Next	SO4722
7/27/2023	07:20:49	S505	Reset System Timer	N 20th St	Late Check Time] 7/28/2023 07:20:48 [Timer] Reset System Timer [Reset Reason] Default [Next	SO4722
7/27/2023	07:20:49	4316	Reset System Timer	ELLIS\W ELLIS AVE	Late Check Time] 7/28/2023 07:20:48 [Timer] Reset System Timer [Reset Reason] Default [Next	SO4722
7/27/2023	07:20:49	1251	Reset System Timer	20TH\N 20TH ST	Late Check Time] 7/28/2023 07:20:48 [Timer] Reset System Timer [Reset Reason] Default [Next	SO4722
7/27/2023	07:20:49	2229	Reset System Timer	_	Late Check Time] 7/28/2023 07:20:48 [Timer] Reset System Timer [Reset Reason] Default [Next	SO4722
7/27/2023	07:20:49	4421	Reset System Timer	ELLIS\W ELLIS AVE	Late Check Time] 7/28/2023 07:20:48 [Timer] Reset System Timer [Reset Reason] Default [Next	SO4722
7/27/2023	07:21:35	4312	Dispatched	VICTORY\W VICTORY RD	Late Check Time] 7/28/2023 07:20:48 N 20th St; Response Number: VAL323-0136462;	4312
7/27/2023 7/27/2023	07:21:35 07:21:35	4312 4312	Update Sector Enroute	N 20th St N 20th St	From Sector CW to VALLEY	4312 4312
7/27/2023 7/27/2023 7/27/2023	07:22:22 07:22:22	1250 1250	Dispatched Enroute	RIVER\W RIVER ST N 20th St	Responding From = VICTORY\W VICTORY RD. N 20th St; Response Number: VAL323-0136463; Responding From = RIVER\W RIVER ST.	1250 1250
7/27/2023 7/27/2023 7/27/2023	07:22:41 07:26:02	.200	Read Comment UserAction	N 20th St	Responding From RIVER\W RIVER ST. Comment for Incident 080 was marked as read. User clicked Exit/Save	Mobile1 SO5527
7/27/2023 7/27/2023 7/27/2023	07:26:08 07:29:40	1250 4314	On Scene Dispatched	N 20th St CHINDEN\W CHINDEN BLVD	N 20th St; Response Number: VAL323-0136470;	1250 4314
7/27/2023 7/27/2023 7/27/2023	07:29:40 07:29:40 07:29:40	4314 4314 4314	Update Sector Enroute	N 20th St N 20th St	From Sector CW to VALLEY Responding From = CHINDEN\W CHINDEN BLVD.	4314 4314
7/27/2023 7/27/2023 7/27/2023	07:35:45 07:36:08	4421	On Scene Incident Late	N 20th St	Active incident marked as late	4421
7/27/2023	07:36:27	3455	Reset System Timer	STATE\W STATE ST	Climer] Reset System Timer [Reset Reason] Default [Next Late Check Time] 7/28/2023 07:36:26	SO4722
					24.0 31100K 11110j 1/20/2020 01.00.20	

4/4/24, 1	0:18 AM		I	nform Browser - Rep	oorts - Incident Report	
7/27/2023	07:36:27	3111	Reset System Timer	333 N MARK STALL PL [B19]	[Timer] Reset System Timer [Reset Reason] Default [Next Late Check Time] 7/28/2023 07:36:26	SO4722
7/27/2023	07:36:27	3459	Reset System Timer	STATE\W STATE ST	[Timer] Reset System Timer [Reset Reason] Default [Next Late Check Time] 7/28/2023 07:36:26	SO4722
7/27/2023	07:36:27	3113	Reset System Timer	8TH\N 18TH ST	[Timer] Reset System Timer [Reset Reason] Default [Next Late Check Time] 7/28/2023 07:36:26	SO4722
7/27/2023	07:36:27	4914	Reset System Timer	20th St	[Timer] Reset System Timer [Reset Reason] Default [Next Late Check Time] 7/28/2023 07:36:26	SO4722
7/27/2023	07:36:27	3115	Reset System Timer	ELLIS\N 21ST ST	[Timer] Reset System Timer [Reset Reason] Default [Next Late Check Time] 7/28/2023 07:36:26	SO4722
7/27/2023	07:36:27	2313	Reset System Timer	20th St	[Timer] Reset System Timer [Reset Reason] Default [Next Late Check Time] 7/28/2023 07:36:26	SO4722
7/27/2023	07:36:28	3122	Reset System Timer	ADA\W ADA ST	[Timer] Reset System Timer [Reset Reason] Default [Next Late Check Time] 7/28/2023 07:36:26	SO4722
7/27/2023	07:36:28	3110	Reset System Timer	RESSEGUIE\W RESSEGUIE ST	[Timer] Reset Timer [Reset Reason] Default [Next Late Check Time] 7/28/2023 07:36:26	SO4722
7/27/2023	07:36:28	5117	Reset System Timer	20th St	[Timer] Reset System Timer [Reset Reason] Default [Next Late Check Time] 7/28/2023 07:36:26	SO4722
7/27/2023	07:36:28	780	Reset System Timer	20th St	[Timer] Reset System Timer [Reset Reason] Default [Next Late Check Time] 7/28/2023 07:36:26	SO4722
7/27/2023	07:36:28	3925	Reset System Timer	ADA\W ADA ST	[Timer] Reset System Timer [Reset Reason] Default [Next Late Check Time] 7/28/2023 07:36:26	SO4722
7/27/2023	07:36:28	S402	Reset System Timer	8TH\N 18TH ST	[Timer] Reset System Timer [Reset Reason] Default [Next Late Check Time] 7/28/2023 07:36:26	SO4722
7/27/2023	07:36:28	S404	Reset System Timer	8TH\N 18TH ST	[Timer] Reset System Timer [Reset Reason] Default [Next Late Check Time] 7/28/2023 07:36:26	SO4722
7/27/2023	07:36:28	3451	Reset System Timer	VISTA\S VISTA AVE	[Timer] Reset System Timer [Reset Reason] Default [Next Late Check Time] 7/28/2023 07:36:26	SO4722
7/27/2023	07:36:28	710	Reset System Timer	RESSEGUIE\W RESSEGUIE ST	[Timer] Reset System Timer [Reset Reason] Default [Next Late Check Time] 7/28/2023 07:36:26	SO4722
7/27/2023	07:36:28	1915	Reset System Timer	9TH\W RESSEGUIE ST	[Timer] Reset System Timer [Reset Reason] Default [Next Late Check Time] 7/28/2023 07:36:26	SO4722
7/27/2023	07:36:28	S505	Reset System Timer	20th St	[Timer] Reset System Timer [Reset Reason] Default [Next Late Check Time] 7/28/2023 07:36:26	SO4722
7/27/2023	07:36:28	4316	Reset System Timer	ELLIS\W ELLIS AVE	[Timer] Reset System Timer [Reset Reason] Default [Next Late Check Time] 7/28/2023 07:36:26	SO4722
7/27/2023	07:36:28	1251	Reset System Timer	0TH\N 20TH ST	[Timer] Reset System Timer [Reset Reason] Default [Next Late Check Time] 7/28/2023 07:36:26	SO4722
7/27/2023	07:36:28	2229	Reset System Timer	7TH\S 17TH ST	[Timer] Reset System Timer [Reset Reason] Default [Next Late Check Time] 7/28/2023 07:36:26	SO4722
7/27/2023	07:36:28	4421	Reset System Timer	ELLIS\W ELLIS AVE	[Timer] Reset System Timer [Reset Reason] Default [Next Late Check Time] 7/28/2023 07:36:26	SO4722
7/27/2023	07:36:28	4312	Reset System Timer	STATE\W STATE ST	[Timer] Reset System Timer [Reset Reason] Default [Next Late Check Time] 7/28/2023 07:36:26	SO4722
7/27/2023	07:36:28	1250	Reset System Timer	RESSEGUIE\W RESSEGUIE ST	[Timer] Reset System Timer [Reset Reason] Default [Next Late Check Time] 7/28/2023 07:36:26	SO4722
7/27/2023	07:36:28	4314	Reset System Timer	17TH\N 17TH ST	[Timer] Reset System Timer [Reset Reason] Default [Next Late Check Time] 7/28/2023 07:36:26	SO4722
7/27/2023 7/27/2023	07:39:32 07:39:32	2226 2226	Dispatched Enroute	EMERALD\W EMERALD ST N 20th St	N 20th St; Response Number: VAL323-0136490; Responding From = EMERALD\W EMERALD ST.	2226 2226
7/27/2023 7/27/2023	07:41:48 07:45:04	2229 4812	On Scene Dispatched	N 20th St MAPLE GROVE\N MAPLE GROVE	N 20th St; Response Number: VAL323-0136491;	2229 4812
7/27/2023	07:45:04	4812	Update Sector	RD N 20th St	From Sector CW to VALLEY	4812
7/27/2023	07:45:04	4812	Enroute	N 20th St	Responding From = MAPLE GROVE\N MAPLE GROVE RD.	
7/27/2023 7/27/2023	07:45:44 07:47:37	4311	UserAction Dispatched	5620 W FAIRVIEW AVE [TRAVELERS	User clicked Exit/Save N 20th St; Response Number: VAL323-0136494;	SO6347 4311
7/27/2023	07:47:37	4311	Update Sector	MOTEL] N 20th St	From Sector CW to VALLEY	4311
7/27/2023	07:47:37	4311	Enroute On Scene	N 20th St	Responding From = 5620 W FAIRVIEW AVE [TRAVELERS MOTEL].	4311
7/27/2023 7/27/2023	07:48:30 07:49:49	4314 4317	Dispatched	N 20th St CURTISIN CURTIS RD	N 20th St; Response Number: VAL323-0136495;	4314 4317
7/27/2023 7/27/2023 7/27/2023	07:49:49 07:49:49 07:51:48	4317 4317	Update Sector Enroute Incident Late	N 20th St N 20th St	From Sector CW to VALLEY Responding From = CURTIS\N CURTIS RD. Active incident marked as late	4317 4317
7/27/2023 7/27/2023 7/27/2023	07:52:04 07:52:05	2226	On Scene Incident Late	N 20th St	Active incident marked as late	2226
7/27/2023	07:52:06	3455	Reset System Timer	MARK STALL DRIVEWAY\N MARK STALL PL	[Timer] Reset System Timer [Reset Reason] Default [Next Late Check Time] 7/28/2023 07:52:05	SO4722
7/27/2023	07:52:07	3111	Reset System Timer	333 N MARK STALL PL [B19]	[Timer] Reset System Timer [Reset Reason] Default [Next Late Check Time] 7/28/2023 07:52:05	SO4722
7/27/2023	07:52:07	3459	Reset System Timer	EMERALD\W EMERALD ST	[Timer] Reset System Timer [Reset Reason] Default [Next Late Check Time] 7/28/2023 07:52:05	SO4722
7/27/2023	07:52:07	3113	Reset System Timer	WB I184\WB I184	[Timer] Reset System Timer [Reset Reason] Default [Next Late Check Time] 7/28/2023 07:52:05	SO4722
7/27/2023	07:52:07	4914	Reset System Timer	20th St	[Timer] Reset System Timer [Reset Reason] Default [Next Late Check Time] 7/28/2023 07:52:05	SO4722
7/27/2023	07:52:07	3115	Reset System Timer	ELLIS\N 21ST ST	[Timer] Reset System Timer [Reset Reason] Default [Next Late Check Time] 7/28/2023 07:52:05	SO4722
7/27/2023	07:52:07	2313	Reset System Timer	20th St	[Timer] Reset System Timer [Reset Reason] Default [Next Late Check Time] 7/28/2023 07:52:05	SO4722
7/27/2023	07:52:07	3122	Reset System Timer	ADA\W ADA ST	[Timer] Reset System Timer [Reset Reason] Default [Next Late Check Time] 7/28/2023 07:52:05	SO4722
7/27/2023	07:52:07	3110	Reset System Timer	RESSEGUIE\W RESSEGUIE ST	[Timer] Reset System Timer [Reset Reason] Default [Next Late Check Time] 7/28/2023 07:52:05	SO4722
7/27/2023	07:52:07	5117	Reset System Timer	20th St	[Timer] Reset System Timer [Reset Reason] Default [Next Late Check Time] 7/28/2023 07:52:05	SO4722
7/27/2023	07:52:07	780	Reset System Timer	20th St	[Timer] Reset System Timer [Reset Reason] Default [Next Late Check Time] 7/28/2023 07:52:05	SO4722
7/27/2023	07:52:07	3925	Reset System Timer	ADA\W ADA ST	[Timer] Reset System Timer [Reset Reason] Default [Next Late Check Time] 7/28/2023 07:52:05	SO4722
7/27/2023	07:52:07	S402	Reset System Timer	8TH\N 18TH ST	[Timer] Reset System Timer [Reset Reason] Default [Next Late Check Time] 7/28/2023 07:52:05	SO4722
7/27/2023	07:52:07	S404	Reset System Timer	8TH\N 18TH ST	[Timer] Reset System Timer [Reset Reason] Default [Next Late Check Time] 7/28/2023 07:52:05	SO4722
7/27/2023	07:52:07	3451	Reset System Timer		[Timer] Reset System Timer [Reset Reason] Default [Next Late Check Time] 7/28/2023 07:52:05	SO4722
7/27/2023	07:52:07	710	Reset System Timer	RESSEGUIE\W RESSEGUIE ST	[Timer] Reset System Timer [Reset Reason] Default [Next Late Check Time] 7/28/2023 07:52:05	SO4722
7/27/2023	07:52:07	1915	Reset System Timer	19TH\W RESSEGUIE ST	[Timer] Reset System Timer [Reset Reason] Default [Next Late Check Time] 7/28/2023 07:52:05	SO4722
7/27/2023	07:52:07	S505	Reset System Timer	N 20th St	[Timer] Reset System Timer [Reset Reason] Default [Next Late Check Time] 7/28/2023 07:52:05	SO4722
7/27/2023	07:52:07	4316	Reset System Timer	ELLIS\W ELLIS AVE	[Timer] Reset System Timer [Reset Reason] Default [Next Late Check Time] 7/28/2023 07:52:05	SO4722
7/27/2023	07:52:07	1251	Reset System Timer	20TH\N 20TH ST	[Timer] Reset System Timer [Reset Reason] Default [Next Late Check Time] 7/28/2023 07:52:05	SO4722
7/27/2023	07:52:07	2229	Reset System Timer	19TH\N 19TH ST	[Timer] Reset System Timer [Reset Reason] Default [Next Late Check Time] 7/28/2023 07:52:05	SO4722
7/27/2023	07:52:07	4421	Reset System Timer	ELLIS\W ELLIS AVE	[Timer] Reset System Timer [Reset Reason] Default [Next Late Check Time] 7/28/2023 07:52:05	SO4722
7/27/2023	07:52:07	4312	Reset System Timer	19TH\N 19TH ST	[Timer] Reset System Timer [Reset Reason] Default [Next Late Check Time] 7/28/2023 07:52:05	SO4722
7/27/2023	07:52:08	1250	Reset System Timer	RESSEGUIE\W RESSEGUIE ST	[Timer] Reset System Timer [Reset Reason] Default [Next Late Check Time] 7/28/2023 07:52:05	SO4722
7/27/2023	07:52:08	4314	Reset System Timer	18TH\N 18TH ST	[Timer] Reset System Timer [Reset Reason] Default [Next Late Check Time] 7/28/2023 07:52:05	SO4722
7/27/2023	07:52:08	2226	Reset System Timer	ELLIS\W ELLIS AVE	[Timer] Reset System Timer [Reset Reason] Default [Next Late Check Time] 7/28/2023 07:52:05	SO4722

4/4/24, 10:18	B AM			Inform Browser : Rep	ports - Incident Report	
7/27/2023	07:52:08	4812	Reset System Timer	RIVER\W RIVER ST	[Timer] Reset System Timer [Reset Reason] Default [Next	SO4722
7/27/2023	07:52:08	4311	Reset System Timer	5620 W FAIRVIEW AVE [TRAVELERS	Late Check Time] 7/28/2023 07:52:05 [Timer] Reset System Timer [Reset Reason] Default [Next	SO4722
7/27/2023	07:52:08	4317	Reset System Timer	MOTEL] 3 EB I184 OFF RAMP W FRV\EB I184	Late Check Time] 7/28/2023 07:52:05 [Timer] Reset System Timer [Reset Reason] Default [Next	SO4722
7/27/2023	07:53:42	4316	On Scene	ON RAMP N ORCH N 20th St	Late Check Time] 7/28/2023 07:52:05	4316
7/27/2023 7/27/2023	07:58:24 07:58:58	2226 3113	Available Available	N 20th St N 20th St N 20th St	Unit Cleared From Incident 23-0237393 Unit Cleared From Incident 23-0237393	2226 3113
7/27/2023 7/27/2023	08:00:52 08:02:01	4812 3459	On Scene Available	N 20th St N 20th St N 20th St	Unit Cleared From Incident 23-0237393	4812 3459
7/27/2023	08:03:39 08:03:42	3439	UserAction Incident Late	N ZOUI St	User clicked Exit/Save Active incident marked as late	SO5925
7/27/2023 7/27/2023	08:04:01	3455	Reset System Timer	MARK STALL DRIVEWAY\N MARK	[Timer] Reset System Timer [Reset Reason] Default [Next Late Check Time] 7/28/2023 08:04:00	SO4722
7/27/2023	08:04:01	3111	Reset System Timer	STALL PL 333 N MARK STALL PL [B19]	[Timer] Reset System Timer [Reset Reason] Default [Next	SO4722
7/27/2023	08:04:01	4914	Reset System Timer	N 20th St	Late Check Time] 7/28/2023 08:04:00 [Timer] Reset System Timer [Reset Reason] Default [Next	SO4722
7/27/2023	08:04:01	3115	Reset System Timer	FAIRVIEW\W FAIRVIEW AVE	Late Check Time] 7/28/2023 08:04:00 [Timer] Reset System Timer [Reset Reason] Default [Next	SO4722
7/27/2023	08:04:01	2313	Reset System Timer	20th St	Late Check Time] 7/28/2023 08:04:00 [Timer] Reset System Timer [Reset Reason] Default [Next	SO4722
7/27/2023	08:04:01	3122	Reset System Timer	ADA\W ADA ST	Late Check Time] 7/28/2023 08:04:00 [Timer] Reset System Timer [Reset Reason] Default [Next	SO4722
7/27/2023	08:04:01	3110	Reset System Timer	STATE\W STATE ST	Late Check Time] 7/28/2023 08:04:00 [Timer] Reset System Timer [Reset Reason] Default [Next	SO4722
7/27/2023	08:04:01	5117	Reset System Timer	20th St	Late Check Time] 7/28/2023 08:04:00 [Timer] Reset System Timer [Reset Reason] Default [Next	SO4722
7/27/2023	08:04:02	780	Reset System Timer	20th St	Late Check Time] 7/28/2023 08:04:00 [Timer] Reset System Timer [Reset Reason] Default [Next	SO4722
7/27/2023	08:04:02	3925	Reset System Timer	9TH\N 19TH ST	Late Check Time] 7/28/2023 08:04:00 [Timer] Reset System Timer [Reset Reason] Default [Next	SO4722
7/27/2023	08:04:02	S402	Reset System Timer	8TH\N 18TH ST	Late Check Time] 7/28/2023 08:04:00 [Timer] Reset System Timer [Reset Reason] Default [Next	SO4722
7/27/2023	08:04:02	S404	Reset System Timer	8TH\N 18TH ST	Late Check Time] 7/28/2023 08:04:00 [Timer] Reset System Timer [Reset Reason] Default [Next	SO4722
7/27/2023	08:04:02	3451	Reset System Timer		Late Check Time] 7/28/2023 08:04:00 [Timer] Reset System Timer [Reset Reason] Default [Next	SO4722
7/27/2023	08:04:02	710	Reset System Timer	RESSEGUIE\W RESSEGUIE ST	Late Check Time] 7/28/2023 08:04:00 [Timer] Reset System Timer [Reset Reason] Default [Next	SO4722
7/27/2023	08:04:02	1915	Reset System Timer	9TH\W RESSEGUIE ST	Late Check Time] 7/28/2023 08:04:00 [Timer] Reset System Timer [Reset Reason] Default [Next	SO4722
7/27/2023	08:04:02	S505	Reset System Timer	20th St	Late Check Time] 7/28/2023 08:04:00 [Timer] Reset System Timer [Reset Reason] Default [Next	SO4722
7/27/2023	08:04:02	4316	Reset System Timer	ELLIS\W ELLIS AVE	Late Check Time] 7/28/2023 08:04:00 [Timer] Reset System Timer [Reset Reason] Default [Next	SO4722
7/27/2023	08:04:02	1251	Reset System Timer	0TH\N 20TH ST	Late Check Time] 7/28/2023 08:04:00 [Timer] Reset System Timer [Reset Reason] Default [Next	SO4722
7/27/2023	08:04:02	2229	Reset System Timer	9TH\N 19TH ST	Late Check Time] 7/28/2023 08:04:00 [Timer] Reset System Timer [Reset Reason] Default [Next	SO4722
7/27/2023	08:04:02	4421	Reset System Timer	ELLIS\W ELLIS AVE	Late Check Time] 7/28/2023 08:04:00 [Timer] Reset System Timer [Reset Reason] Default [Next	SO4722
7/27/2023	08:04:02	4312	Reset System Timer	9TH\N 19TH ST	Late Check Time] 7/28/2023 08:04:00 [Timer] Reset System Timer [Reset Reason] Default [Next	SO4722
7/27/2023	08:04:02	1250	Reset System Timer	RESSEGUIE\W RESSEGUIE ST	Late Check Time] 7/28/2023 08:04:00 [Timer] Reset System Timer [Reset Reason] Default [Next	SO4722
7/27/2023	08:04:02	4314	Reset System Timer	8TH\N 18TH ST	Late Check Time] 7/28/2023 08:04:00 [Timer] Reset System Timer [Reset Reason] Default [Next	SO4722
7/27/2023	08:04:02	4812	Reset System Timer	0TH\N 20TH ST	Late Check Time] 7/28/2023 08:04:00 [Timer] Reset System Timer [Reset Reason] Default [Next	SO4722
7/27/2023	08:04:02	4311	Reset System Timer	5620 W FAIRVIEW AVE [TRAVELERS	Late Check Time] 7/28/2023 08:04:00 [Timer] Reset System Timer [Reset Reason] Default [Next	SO4722
7/27/2023	08:04:02	4317	Reset System Timer	MOTEL] 20TH\N 20TH ST	Late Check Time] 7/28/2023 08:04:00 [Timer] Reset System Timer [Reset Reason] Default [Next	SO4722
7/27/2023	08:11:50	3925	Available	N 20th St	Late Check Time] 7/28/2023 08:04:00 Unit Cleared From Incident 23-0237393	3925
7/27/2023 7/27/2023	08:12:02 08:12:02	4811 4811	Dispatched Update Sector	STATE\W STATE ST N 20th St	N 20th St; Response Number: VAL323-0136510; From Sector CW to VALLEY	4811 4811
7/27/2023 7/27/2023 7/27/2023	08:12:02 08:12:55	4811	Enroute UserAction	N 20th St	Responding From = STATE\W STATE ST. User clicked Exit/Save	4811 SO6170
7/27/2023	08:13:25 08:13:36	4811 4311	On Scene On Scene	N 20th St N 20th St		4811 SO4722
7/27/2023 7/27/2023	08:13:38 08:13:41	4312 4317	On Scene On Scene	N 20th St N 20th St		SO4722 SO4722
7/27/2023 7/27/2023	08:13:50 08:19:41		UserAction UserAction		User clicked Exit/Save User clicked Exit/Save	SO5751 SO6170
7/27/2023 7/27/2023	08:19:58 08:23:25		UserAction Incident Late		User clicked Exit/Save Active incident marked as late	SO5878
7/27/2023 7/27/2023	08:24:04 08:24:27	3455	UserAction Reset System Timer	MARK STALL DRIVEWAY\N MARK	User clicked Exit/Save [Timer] Reset System Timer [Reset Reason] Default [Next	SO6281 SO4722
7/27/2023	08:24:27	3111	Reset System Timer	STALL PL 333 N MARK STALL PL [B19]	Late Check Time] 7/28/2023 08:24:26 [Timer] Reset System Inner [Reset Reason] Default [Next	SO4722
7/27/2023	08:24:27	4914	Reset System Timer	N 20th St	Late Check Time] 7/28/2023 08:24:26 [Timer] Reset System Timer [Reset Reason] Default [Next	SO4722
7/27/2023	08:24:27	3115	Reset System Timer	MARK STALL DRIVEWAY\N MARK	Late Check Time] 7/28/2023 08:24:26 [Timer] Reset System Timer [Reset Reason] Default [Next Late Check Time] 7/29/2023 08:24:26	SO4722
7/27/2023	08:24:27	2313	Reset System Timer	STALL PL N 20th St	Late Check Time] 7/28/2023 08:24:26 [Timer] Reset System Timer [Reset Reason] Default [Next Late Check Time] 7/28/2023 08:24:26	SO4722
7/27/2023	08:24:27	3122	Reset System Timer	FRANKLIN\W FRANKLIN RD	Late Check Time] 7/28/2023 08:24:26 [Timer] Reset System Timer [Reset Reason] Default [Next Late Check Time] 7/28/2023 08:24:26	SO4722
7/27/2023	08:24:27	3110	Reset System Timer	MARK STALL DRIVEWAY\N MARK	Late Check Time] 7/28/2023 08:24:26 [Timer] Reset System Timer [Reset Reason] Default [Next Late Check Time] 7/28/2023 08:24:26	SO4722
7/27/2023	08:24:27	5117	Reset System Timer	STALL PL N 20th St	Late Check Time] 7/28/2023 08:24:26 [Timer] Reset System Timer [Reset Reason] Default [Next Late Check Time] 7/28/2023 08:24:26	SO4722
7/27/2023	08:24:27	780	Reset System Timer	N 20th St	[Timer] Reset System Timer [Reset Reason] Default [Next	SO4722
7/27/2023	08:24:27	S402	Reset System Timer	18TH\N 18TH ST	Late Check Time] 7/28/2023 08:24:26 [Timer] Reset System Timer [Reset Reason] Default [Next Late Check Time] 7/28/2023 08:24:26	SO4722
7/27/2023	08:24:27	S404	Reset System Timer	18TH\N 18TH ST	[Timer] Reset System Timer [Reset Reason] Default [Next Late Check Time] 7/28/2023 08:24:26	SO4722
7/27/2023	08:24:27	3451	Reset System Timer		Late Check Time] 7/28/2023 08:24:26 [Timer] Reset System Timer [Reset Reason] Default [Next Late Check Time] 7/28/2023 08:24:26	SO4722
7/27/2023	08:24:27	710	Reset System Timer	RESSEGUIE\W RESSEGUIE ST	[Timer] Reset System Timer [Reset Reason] Default [Next Late Check Time] 7/28/2023 08:24:26	SO4722
7/27/2023	08:24:27	1915	Reset System Timer	9TH\W RESSEGUIE ST	[Timer] Reset System Timer [Reset Reason] Default [Next Late Check Time] 7/28/2023 08:24:26	SO4722
7/27/2023	08:24:27	S505	Reset System Timer	20th St	[Timer] Reset System Timer [Reset Reason] Default [Next Late Check Time] 7/28/2023 08:24:26	SO4722
7/27/2023	08:24:27	4316	Reset System Timer	RESSEGUIE\W RESSEGUIE ST	[Timer] Reset System Timer [Reset Reason] Default [Next Late Check Time] 7/28/2023 08:24:26	SO4722
7/27/2023	08:24:27	1251	Reset System Timer	0TH\N 20TH ST	[Timer] Reset System Timer [Reset Reason] Default [Next Late Check Time] 7/28/2023 08:24:26	SO4722
7/27/2023	08:24:27	2229	Reset System Timer	9TH\N 19TH ST	[Timer] Reset System Timer [Reset Reason] Default [Next Late Check Time] 7/28/2023 08:24:26	SO4722
7/27/2023	08:24:28	4421	Reset System Timer	ELLIS\W ELLIS AVE	[Timer] Reset System Timer [Reset Reason] Default [Next Late Check Time] 7/28/2023 08:24:26	SO4722
7/27/2023	08:24:28	4312	Reset System Timer	9TH\N 19TH ST	[Timer] Reset System Timer [Reset Reason] Default [Next Late Check Time] 7/28/2023 08:24:26	SO4722
7/27/2023	08:24:28	1250	Reset System Timer	RESSEGUIE\W RESSEGUIE ST	[Timer] Reset System Timer [Reset Reason] Default [Next Late Check Time] 7/28/2023 08:24:26	SO4722
					,	

4/4/24, 10:18	8 AM		I	nform Browser : Rep	ports - Incident Report	
7/27/2023	08:24:28	4314	Reset System Timer	18TH\N 18TH ST	[Timer] Reset System Timer [Reset Reason] Default [Next	SO4722
7/27/2023	08:24:28	4812	Reset System Timer	SHERMAN\W SHERMAN ST	Late Check Time] 7/28/2023 08:24:26 [Timer] Reset System Timer [Reset Reason] Default [Next	SO4722
7/27/2023	08:24:28	4311	Reset System Timer	N 20th St	Late Check Time] 7/28/2023 08:24:26 [Timer] Reset System Timer [Reset Reason] Default [Next	SO4722
7/27/2023	08:24:28	4317	Reset System Timer	20TH\N 20TH ST	Late Check Time] 7/28/2023 08:24:26 [Timer] Reset System Timer [Reset Reason] Default [Next	SO4722
7/27/2023	08:24:28	4811	Reset System Timer	20TH\N 20TH ST	Late Check Time] 7/28/2023 08:24:26 [Timer] Reset System Timer [Reset Reason] Default [Next	SO4722
7/27/2023	08:24:34	4812	Available	N 20th St	Late Check Time] 7/28/2023 08:24:26 Unit Cleared From Incident 23-0237393	4812
7/27/2023 7/27/2023	08:24:40 08:25:30	4811	Available UserAction	N 20th St	Unit Cleared From Incident 23-0237393 User clicked Exit/Save	4811 SO5925
7/27/2023 7/27/2023	08:28:43 08:31:41	3115	UserAction Available	N 20th St	User clicked Exit/Save Unit Cleared From Incident 23-0237393	SO6281 3115
7/27/2023 7/27/2023	08:32:51 08:36:37	3455 3122	Available Available	N 20th St N 20th St	Unit Cleared From Incident 23-0237393 Unit Cleared From Incident 23-0237393	SO6129 3122
7/27/2023 7/27/2023	08:37:48 08:37:48	712 712	Dispatched Update Sector	E 50TH ST\E 50TH ST N 20th St	N 20th St; Response Number: VAL323-0136527; From Sector GC to VALLEY	712 712
7/27/2023	08:37:48	712 712 712	Enroute	N 20th St 30T E 50TH ST	Responding From = E 50TH ST\E 50TH ST. Incident ID = 5181080, 43.644398, -116.263954, ,	712 712 712
7/27/2023 7/27/2023	08:37:53 08:37:56	712	Enroute 2nd Loc Arrived 2nd Loc	301 E 50TH ST	Incident ID = 5181080, 43.644398, -116.263954, ,	712
7/27/2023 7/27/2023	08:39:24 08:39:24	4724 4724	Dispatched Update Sector	S Cloverdale Rd / W Overland Rd N 20th St	N 20th St; Response Number: VAL323-0136528; From Sector CW to VALLEY	SO6129 SO6129
7/27/2023	08:39:24	4724	Arrived 2nd Loc	вт9	Incident ID = 5181080, 333 N MARK STALL PL 43.608135, -116.301522, ,	SO6129
7/27/2023 7/27/2023	08:39:24 08:39:40	3111 4724	Unit Backed up Arrived 2nd Loc	333 N MARK STALL PL [B19] <u>W R</u> ESSEGUIE ST / N 19TH ST	Backed up with 4724 Incident ID = 5181080, 43626642, 116212115,	SO6129 SO6129
7/27/2023 7/27/2023	08:39:47 08:44:16	3110 1915	Available Available	N 20th St N 20th St	Unit Cleared From Incident 23-0237393 Unit Cleared From Incident 23-0237393	3110 1915
7/27/2023 7/27/2023	08:47:56 08:48:23	3111	Incident Late Reset System Timer	333 N MARK STALL PL [B19]	Active incident marked as late [Timer] Reset System Timer [Reset Reason] Default [Next	SO4722
7/27/2023	08:48:23	4914	Reset System Timer	N 20th St	Late Check Time] 7/28/2023 08:48:22 [Timer] Reset System Timer [Reset Reason] Default [Next	SO4722
7/27/2023	08:48:23	2313		N 20th St	Late Check Time] 7/28/2023 08:48:22 [Timer] Reset System Timer [Reset Reason] Default [Next	SO4722
			Reset System Timer		Late Check Time] 7/28/2023 08:48:22	
7/27/2023	08:48:24	5117	Reset System Timer	N 20th St	[Timer] Reset System Timer [Reset Reason] Default [Next Late Check Time] 7/28/2023 08:48:22	SO4722
7/27/2023	08:48:24	780	Reset System Timer	N 20th St	[Timer] Reset System Timer [Reset Reason] Default [Next Late Check Time] 7/28/2023 08:48:22	SO4722
7/27/2023	08:48:24	S402	Reset System Timer	18TH\N 18TH ST	[Timer] Reset System Timer [Reset Reason] Default [Next Late Check Time] 7/28/2023 08:48:22	SO4722
7/27/2023	08:48:24	S404	Reset System Timer	18TH\N 18TH ST	[Timer] Reset System Timer [Reset Reason] Default [Next Late Check Time] 7/28/2023 08:48:22	SO4722
7/27/2023	08:48:24	3451	Reset System Timer		[Timer] Reset System Timer [Reset Reason] Default [Next Late Check Time] 7/28/2023 08:48:22	SO4722
7/27/2023	08:48:24	710	Reset System Timer	RESSEGUIE\W RESSEGUIE ST	[Timer] Reset System Timer [Reset Reason] Default [Next Late Check Time] 7/28/2023 08:48:22	SO4722
7/27/2023	08:48:24	S505	Reset System Timer	N 20th St	[Timer] Reset System Timer [Reset Reason] Default [Next	SO4722
7/27/2023	08:48:24	4316	Reset System Timer	RESSEGUIE\W RESSEGUIE ST	Late Check Time] 7/28/2023 08:48:22 [Timer] Reset System Timer [Reset Reason] Default [Next	SO4722
7/27/2023	08:48:24	1251	Reset System Timer	20TH\N 20TH ST	Late Check Time] 7/28/2023 08:48:22 [Timer] Reset System Timer [Reset Reason] Default [Next	SO4722
7/27/2023	08:48:24	2229	Reset System Timer	19TH\N 19TH ST	Late Check Time] 7/28/2023 08:48:22 [Timer] Reset System Timer [Reset Reason] Default [Next	SO4722
7/27/2023	08:48:24	4421	Reset System Timer	ELLIS\W ELLIS AVE	Late Check Time] 7/28/2023 08:48:22 [Timer] Reset System Timer [Reset Reason] Default [Next	SO4722
7/27/2023	08:48:24	4312	Reset System Timer	19TH\N 19TH ST	Late Check Time] 7/28/2023 08:48:22 [Timer] Reset System Timer [Reset Reason] Default [Next	SO4722
7/27/2023	08:48:24	1250	Reset System Timer	RESSEGUIE\W RESSEGUIE ST	Late Check Time] 7/28/2023 08:48:22 [Timer] Reset System Timer [Reset Reason] Default [Next	SO4722
7/27/2023	08:48:24	4314	Reset System Timer	18TH\N 18TH ST	Late Check Time] 7/28/2023 08:48:22 [Timer] Reset System Timer [Reset Reason] Default [Next	SO4722
7/27/2023	08:48:24	4311	Reset System Timer	N 20th St	Late Check Time] 7/28/2023 08:48:22 [Timer] Reset System Timer [Reset Reason] Default [Next	SO4722
					Late Check Time] 7/28/2023 08:48:22	SO4722
7/27/2023	08:48:24	4317	Reset System Timer	20TH\N 20TH ST	[Timer] Reset System Timer [Reset Reason] Default [Next Late Check Time] 7/28/2023 08:48:22	
7/27/2023	08:48:24	712	Reset System Timer	E 50TH ST\E 50TH ST	[Timer] Reset System Timer [Reset Reason] Default [Next Late Check Time] 7/28/2023 08:48:22	SO4722
7/27/2023	08:48:24	4724	Reset System Timer	W RESSEGUIE ST / N 19TH ST	[Timer] Reset System Timer [Reset Reason] Default [Next Late Check Time] 7/28/2023 08:48:22	SO4722
7/27/2023 7/27/2023	08:49:59 08:49:59	4713 4713	Dispatched Update Sector	333 N Mark Stall PI [CITYWIDE] N 20th St	N 20th St; Response Number: VAL323-0136536; From Sector CW to VALLEY	SO6281 SO6281
7/27/2023 7/27/2023	08:49:59 08:49:59	4713 4713	Enroute On Scene	N 20th St N 20th St	Responding From = 333 N Mark Stall PI [CITYWIDE].	SO6281 SO6281
7/27/2023 7/27/2023	08:50:50 08:50:54		Read Comment UserAction	_	Comment for Incident 080 was Marked as Read. User clicked Exit/Save	SO6281 SO6281
7/27/2023 7/27/2023	08:55:28 08:56:54	1251	Available UserAction	N 20th St	Unit Cleared From Incident 23-0237393 User clicked Exit/Save	1251 SO6170
7/27/2023 7/27/2023	08:59:59 09:02:05	3111	Incident Late Reset System Timer	333 N MARK STALL PL [B19]	Active incident marked as late [Timer] Reset System Timer [Reset Reason] Default [Next	SO6281
7/27/2023	09:02:05		·		Late Check Time] 7/28/2023 08:25:28	
		4914	Reset System Timer	N 20th St	[Timer] Reset System Timer [Reset Reason] Default [Next Late Check Time] 7/28/2023 08:25:28	SO6281
7/27/2023	09:02:05	2313	Reset System Timer	N 20th St	[Timer] Reset System Timer [Reset Reason] Default [Next Late Check Time] 7/28/2023 08:25:28	SO6281
7/27/2023	09:02:05	5117	Reset System Timer	N 20th St	[Timer] Reset System Timer [Reset Reason] Default [Next Late Check Time] 7/28/2023 08:25:28	SO6281
7/27/2023	09:02:05	780	Reset System Timer	N 20th St	[Timer] Reset System Timer [Reset Reason] Default [Next Late Check Time] 7/28/2023 08:25:28	SO6281
7/27/2023	09:02:05	S402	Reset System Timer	18TH\N 18TH ST	[Timer] Reset System Timer [Reset Reason] Default [Next Late Check Time] 7/28/2023 08:25:28	SO6281
7/27/2023	09:02:06	S404	Reset System Timer	18TH\N 18TH ST	[Timer] Reset System Timer [Reset Reason] Default [Next Late Check Time] 7/28/2023 08:25:28	SO6281
7/27/2023	09:02:06	3451	Reset System Timer		[Timer] Reset System Timer [Reset Reason] Default [Next Late Check Time] 7/28/2023 08:25:28	SO6281
7/27/2023	09:02:06	710	Reset System Timer	RESSEGUIE\W RESSEGUIE ST	[Timer] Reset System Timer [Reset Reason] Default [Next Late Check Time] 7/28/2023 08:25:28	SO6281
7/27/2023	09:02:06	S505	Reset System Timer	N 20th St	[Timer] Reset System Timer [Reset Reason] Default [Next Late Check Time] 7/28/2023 08:25:28	SO6281
7/27/2023	09:02:06	4316	Reset System Timer	RESSEGUIE\W RESSEGUIE ST	[Timer] Reset System Timer [Reset Reason] Default [Next	SO6281
7/27/2023	09:02:06	2229	Reset System Timer	19TH\N 19TH ST	Late Check Time] 7/28/2023 08:25:28 [Timer] Reset System Timer [Reset Reason] Default [Next	SO6281
7/27/2023	09:02:06	4421	Reset System Timer	20TH\W ELLIS AVE	Late Check Time] 7/28/2023 08:25:28 [Timer] Reset System Timer [Reset Reason] Default [Next	SO6281
7/27/2023	09:02:06	4312	Reset System Timer	19TH\N 19TH ST	Late Check Time] 7/28/2023 08:25:28 [Timer] Reset System Timer [Reset Reason] Default [Next	SO6281
7/27/2023	09:02:06	1250	Reset System Timer	17TH\N 17TH ST	Late Check Time] 7/28/2023 08:25:28 [Timer] Reset System Timer [Reset Reason] Default [Next	SO6281
7/27/2023	09:02:06	4314	Reset System Timer	18TH\N 18TH ST	Late Check Time] 7/28/2023 08:25:28 [Timer] Reset System Timer [Reset Reason] Default [Next	SO6281
7/27/2023	09:02:06	4311	Reset System Timer	N 20th St	Late Check Time] 7/28/2023 08:25:28 [Timer] Reset System Timer [Reset Reason] Default [Next	SO6281
7/27/2023	09:02:06	4317		20TH\N 20TH ST	Late Check Time] 7/28/2023 08:25:28 [Timer] Reset System Timer [Reset Reason] Default [Next	SO6281
			Reset System Timer		Late Check Time] 7/28/2023 08:25:28	
7/27/2023	09:02:06	712	Reset System Timer	E 50TH ST\E 50TH ST	[Timer] Reset System Timer [Reset Reason] Default [Next Late Check Time] 7/28/2023 08:25:28	SO6281
7/27/2023	09:02:06	4724	Reset System Timer	W RESSEGUIE ST / N 19TH ST	[Timer] Reset System Timer [Reset Reason] Default [Next Late Check Time] 7/28/2023 08:25:28	SO6281

4/4/24, 10:	18 AM		Int	form Browser : - Re	ports - Incident Report	
7/27/2023	09:02:06	4713	Reset System Timer	N 20th St	[Timer] Reset System Timer [Reset Reason] Default [Next	SO6281
7/27/2023	09:20:06	3451	Multi Assign	N 20th St	Late Check Time] 7/28/2023 08:25:28 Unit Cleared From Incident 23-0237393	3451
7/27/2023	09:24:41	S505	Available	N 20th St	Unit Cleared From Incident 23-0237393	S505
7/27/2023 7/27/2023	09:34:49 10:07:21	3111 S402	Available Enroute 2nd Loc	N 20th St	Unit Cleared From Incident 23-0237393 Incident ID = 5181080, 7200 W BARRISTER DR 43607773,	SO9319 SO5804
		0.02		N coul or	116270573,	
7/27/2023 7/27/2023	10:07:21 10:08:14		Read Comment UserAction	N 20th St	Comment for Incident 080 was marked as read. User clicked Exit/Save	SO5804 SO5942
7/27/2023	10:08:19	S404	Available	N 20th St	Unit Cleared From Incident 23-0237393	S404
7/27/2023 7/27/2023	10:09:05 10:17:03		UserAction Supplemental Information	N 20th St	User clicked Exit/Save Supplemental Person record 1309758 - was added for	SO4232 TTMSInterface
7/27/2023	10:17:03	4421	[Query]		michael modica	
7/27/2023 7/27/2023	10:17:08 10:18:06	4421 4421	Hot Hit – Records Check [Query]	20TH\W ELLIS AVE		
				00711114 51110 41/5		
7/27/2023 7/27/2023	10:18:09 10:18:13	4421	Hot Hit – Records Check UserAction	20TH\W ELLIS AVE	User clicked Exit/Save	SO5942
7/27/2023 7/27/2023	10:22:01 10:22:12		Read Comment UserAction		Comment for Incident 080 was Marked as Read. User clicked Exit/Save	SO6281 SO6281
7/27/2023	10:23:34		UserAction		User clicked Exit/Save	SO5942
7/27/2023	10:23:46	S402	Arrived 2nd Loc	A19	Incident ID = 5181080, 7200 W BARRISTER DR 43.607773, -116.270573, ,	S402
7/27/2023 7/27/2023	10:24:46 10:26:26	4421	UserAction	2071//// 51116 4//5	User clicked Exit/Save Mobile - Person Inquiry	SO5925 BP937
		4421	[Query]	20TH\W ELLIS AVE		
7/27/2023 7/27/2023	10:26:26 10:26:32	4421	Read Comment Hot Hit – Records Check	N 20th St 20TH\W ELLIS AVE	Comment for incident 080 was marked as read. Query:	TTMSInterface TTMSInterface
7/27/2023	10:27:00		UserAction		User clicked Exit/Save	SO4722
7/27/2023 7/27/2023	10:30:20 10:33:46		UserAction Incident Late		User clicked Exit/Save Active incident marked as late	SO6346
7/27/2023	10:33:53	4914	Reset System Timer	N 20th St	[Timer] Reset System Timer [Reset Reason] Default [Next Late Check Time] 7/28/2023 09:57:16	SO6281
7/27/2023	10:33:53	2313	Reset System Timer	N 20th St	[Timer] Reset System Timer [Reset Reason] Default [Next	SO6281
7/27/2023	10:33:53	5117	Reset System Timer	N 20th St	Late Check Time] 7/28/2023 09:57:16 [Timer] Reset System Timer [Reset Reason] Default [Next	SO6281
			•		Late Check Time] 7/28/2023 09:57:16	
7/27/2023	10:33:53	780	Reset System Timer	N 20th St	[Timer] Reset System Timer [Reset Reason] Default [Next Late Check Time] 7/28/2023 09:57:16	SO6281
7/27/2023	10:33:53	S402	Reset System Timer	BARRISTER DRIVEWAY\W BARRISTER DR	[Timer] Reset System Timer [Reset Reason] Default [Next Late Check Time] 7/28/2023 09:57:16	SO6281
7/27/2023	10:33:53	710	Reset System Timer	RESSEGUIE\W RESSEGUIE ST	[Timer] Reset System Timer [Reset Reason] Default [Next	SO6281
7/27/2023	10:33:53	4316	Reset System Timer	20TH\N 20TH ST	Late Check Time] 7/28/2023 09:57:16 [Timer] Reset System Timer [Reset Reason] Default [Next	SO6281
			•	<u>=</u>	Late Check Time] 7/28/2023 09:57:16	
7/27/2023	10:33:53	2229	Reset System Timer	19TH\N 19TH ST	[Timer] Reset System Timer [Reset Reason] Default [Next Late Check Time] 7/28/2023 09:57:16	SO6281
7/27/2023	10:33:53	4421	Reset System Timer	20TH\W ELLIS AVE	[Timer] Reset System Timer [Reset Reason] Default [Next Late Check Time] 7/28/2023 09:57:16	SO6281
7/27/2023	10:33:53	4312	Reset System Timer	19TH\N 19TH ST	[Timer] Reset System Timer [Reset Reason] Default [Next	SO6281
7/27/2023	10:33:53	1250	Reset System Timer	MARK STALL DRIVEWAY\N MARK	Late Check Time] 7/28/2023 09:57:16 [Timer] Reset System Timer [Reset Reason] Default [Next	SO6281
7/27/2023	10:33:53	4314	Reset System Timer	STALL PL	Late Check Time] 7/28/2023 09:57:16 [Timer] Reset System Timer [Reset Reason] Default [Next	SO6281
			•	18TH\N 18TH ST	Late Check Time] 7/28/2023 09:57:16	
7/27/2023	10:33:53	4311	Reset System Timer	N 20th St	[Timer] Reset System Timer [Reset Reason] Default [Next Late Check Time] 7/28/2023 09:57:16	SO6281
7/27/2023	10:33:53	4317	Reset System Timer	20TH\N 20TH ST	[Timer] Reset System Timer [Reset Reason] Default [Next Late Check Time] 7/28/2023 09:57:16	SO6281
7/27/2023	10:33:53	712	Reset System Timer	E 50TH ST\E 50TH ST	[Timer] Reset System Timer [Reset Reason] Default [Next	SO6281
7/27/2023	10:33:53	4724	Reset System Timer	W RESSEGUIE ST / N 19TH ST	Late Check Time] 7/28/2023 09:57:16 [Timer] Reset System Timer [Reset Reason] Default [Next	SO6281
7/27/2023	10:33:54	4713	Reset System Timer	N 20th St	Late Check Time] 7/28/2023 09:57:16 [Timer] Reset System Timer [Reset Reason] Default [Next	SO6281
			·	11 2001 01	Late Check Time] 7/28/2023 09:57:16	
7/27/2023 7/27/2023	10:41:28 10:41:36		UserAction UserAction		User clicked Exit/Save User clicked Exit/Save	SO6170 SO6170
7/27/2023 7/27/2023	10:53:36 11:03:14		UserAction MultiAgencyResponse		User clicked Exit/Save Generated Inc: Emergency Services Inc#: 23-0029363	SO5527 SO6170
7/27/2023	11:15:17		UserAction		User clicked Exit/Save	SO6129
7/27/2023 7/27/2023	11:16:23 11:42:11	1250	UserAction Enroute 2nd Loc	19	User clicked Exit/Save Incident ID = 5181080, 0, 0, .	SO6170 1250
7/27/2023	11:44:36 11:49:11	S402 4312	Available Available	N 20th St N 20th St	Unit Cleared From Incident 23-0237393 Unit Cleared From Incident 23-0237393	SO4232 4312
7/27/2023 7/27/2023	11:49:32	4421	Available	N 20th St	Unit Cleared From Incident 23-0237393	4421
7/27/2023 7/27/2023	12:18:47 12:20:09	4724	Available UserAction	N 20th St	Unit Cleared From Incident 23-0237393 User clicked Exit/Save	SO9319 SO6134
7/27/2023	12:21:59	0000	UserAction	N COUL OL	User clicked Exit/Save	SO6134
7/27/2023 7/27/2023	12:28:39 12:29:08	2229	Available UserAction	N 20th St	Unit Cleared From Incident 23-0237393 User clicked Exit/Save	2229 SO6134
7/27/2023	12:29:12	1250	Available	N 20th St	Unit Cleared From Incident 23-0237393	1250
7/27/2023 7/27/2023	12:34:28 12:52:18	4314 5117	Available Available	N 20th St N 20th St	Unit Cleared From Incident 23-0237393 Unit Cleared From Incident 23-0237393	4314 BP932
7/27/2023	12:57:25	S402	Dispatched	W FRANKLIN RD\W FRANKLIN	N 20th St; Response Number: VAL323-0136673;	S402
7/27/2023	12:57:25	S402	Update Sector	N 20th St	From Sector COUNTY to VALLEY Responding From = WFRANKLIN RD\W FRANKLIN	S402
7/27/2023	12:57:25	S402	Enroute	N 20th St	RD.	S402
7/27/2023	12:58:45		Supplemental Information	N 20th St	Supplemental Vehicle record 1120623 was added for license plate	TTMSInterface
7/27/2023	12:58:45	4713	[Query]	N 20th St	PL - Vehicle VIN Inquiry	SO6170
7/27/2023	13:05:50	712	Enroute 2nd Loc	N 20TH ST		SU6281
7/27/2023 7/27/2023	13:06:20 13:19:17	712	UserAction Arrived 2nd Loc	N 20TH ST	User clicked Exit/Save Incident ID =	SO6281 712
7/27/2023	13:29:17		Incident Late		Active incident marked as late	
7/27/2023	13:29:26	4914	Reset System Timer	N 20th St	[Timer] Reset System Timer [Reset Reason] Default [Next Late Check Time] 7/28/2023 13:29:25	SO9319
7/27/2023	13:29:26	2313	Reset System Timer	N 20th St	[Timer] Reset System Timer [Reset Reason] Default [Next	SO9319
7/27/2023	13:29:26	780	Reset System Timer	N 20th St	Late Check Time] 7/28/2023 13:29:25 [Timer] Reset System Timer [Reset Reason] Default [Next	SO9319
7/27/2023	13:29:26	710	Reset System Timer	20TH\N 20TH ST	Late Check Time] 7/28/2023 13:29:25 [Timer] Reset System Timer [Reset Reason] Default [Next	SO9319
			•		Late Check Time] 7/28/2023 13:29:25	
7/27/2023	13:29:26	4316	Reset System Timer	MARK STALL DRIVEWAY\N MARK STALL PL	[Timer] Reset System Timer [Reset Reason] Default [Next Late Check Time] 7/28/2023 13:29:25	SO9319
7/27/2023	13:29:26	4311	Reset System Timer	W ADA ST\N 20TH ST	[Timer] Reset System Timer [Reset Reason] Default [Next Late Check Time] 7/28/2023 13:29:25	SO9319
7/27/2023	13:29:26	4317	Reset System Timer	OTH\N 20TH ST	[Timer] Reset System Timer [Reset Reason] Default [Next	SO9319
7/27/2023	13:29:26	712	Reset System Timer	ADA\W ADA ST	Late Check Time] 7/28/2023 13:29:25 [Timer] Reset System Timer [Reset Reason] Default [Next	SO9319
7/27/2023	13:29:26	4713	Reset System Timer	20th St	Late Check Time] 7/28/2023 13:29:25 [Timer] Reset System Timer [Reset Reason] Default [Next	SO9319
7/27/2023	13:29:26	\$402	Reset System Timer	FRANKLIN\W FRANKLIN RD	Late Check Time] 7/28/2023 13:29:25 [Timer] Reset System Timer [Reset Reason] Default [Next	SO9319
			•		Late Check Time] 7/28/2023 13:29:25	
7/27/2023 7/27/2023	13:39:58 13:40:42	S402 S402	Available Dispatched	N 20th St 20TH\N 20TH ST	Unit Cleared From Incident 23-0237393 N 20th St; Response Number: VAL323-0136707;	S402 S402
7/27/2023 7/27/2023	13:40:42 13:40:42	S402 S402	Update Sector Enroute	N 20th St N 20th St	From Sector COUNTY to VALLEY Responding From = 20TH\N 20TH ST.	S402 S402
.,_112020	.0.70.72	5402	254.0	2541 50		

4/4/24, 10:	18 AM		Inf	orm Browser :	- Reports	- Incident Report		
7/27/2023 7/27/2023	13:40:44 13:50:44	S402	On Scene Incident Late	N 20th St		e incident marked as late		S402
7/27/2023	13:50:53	4914	Reset System Timer	N 20th St	Late	er] Reset System Timer [Reset Reason] Check Time] 7/28/2023 13:50:52		SO9319
7/27/2023	13:50:53	2313	Reset System Timer	N 20th St	Late	er] Reset System Timer [Reset Reason] Check Time] 7/28/2023 13:50:52		SO9319
7/27/2023	13:50:53	780	Reset System Timer	N 20th St	Late	er] Reset System Timer [Reset Reason] Check Time] 7/28/2023 13:50:52		SO9319
7/27/2023	13:50:54	710	Reset System Timer	20TH\N 20TH ST	Late	er] Reset System Timer [Reset Reason] Check Time] 7/28/2023 13:50:52		SO9319
7/27/2023	13:50:54 13:50:54	4316 4311	Reset System Timer	20TH/N 20TH ST	Late	er] Reset System Timer [Reset Reason] Check Time] 7/28/2023 13:50:52		SO9319
7/27/2023 7/27/2023	13:50:54	4317	Reset System Timer Reset System Timer	W ADA ST\N 20TH ST ADA\W ADA ST	Late	er] Reset System Timer [Reset Reason] Check Time] 7/28/2023 13:50:52 er] Reset System Timer [Reset Reason]		SO9319 SO9319
7/27/2023	13:50:54	712	Reset System Timer	ADAW ADA ST	Late	Check Time] 7/28/2023 13:50:52 er] Reset System Timer [Reset Reason]		SO9319 SO9319
7/27/2023	13:50:54	4713	Reset System Timer	N 20th St	Late	Check Time] 7/28/2023 13:50:52 er] Reset System Timer [Reset Reason]		SO9319
7/27/2023	13:50:54	\$402	Reset System Timer	20TH\N 20TH ST	Late	Check Time] 7/28/2023 13:50:52 er] Reset System Timer [Reset Reason]		SO9319
7/27/2023	13:55:17	2313	Available	N 20th St	Late	Check Time] 7/28/2023 13:50:52 Cleared From Incident 23-0237393		2313
7/27/2023 7/27/2023	13:59:43 14:00:41		Read Comment UserAction	_	Comi User	ment for Incident 080 was Marked as Re clicked Exit/Save		SO6170 SO6170
7/27/2023 7/27/2023	14:02:31 14:03:00	4311	Read Comment Available	N 20th St N 20th St	Unit (ment for Incident 080 was marked as rea Cleared From Incident 23-0237393	ad.	Mobile1 4311
7/27/2023 7/27/2023	14:22:53 14:30:45	4317 4713	Available [Query]	N 20th St N 20th St	Unit (PL - \	Cleared From Incident 23-0237393 Vehicle VIN		4317 SO6281
7/27/2023	14:32:47	4713	Enroute 2nd Loc					SU6281
7/27/2023	14:35:56		UserAction	<u>—</u> —		clicked Exit/Save	<u> </u>	SO6281
7/27/2023 7/27/2023	14:38:39 14:41:20	712	UserAction Mobile User Out Of Vehicle	ADA\W ADA ST	Mobil	clicked Exit/Save le User Out Of Vehicle		SO6281 712
7/27/2023 7/27/2023	14:45:27 14:51:17	1710	UserAction UserAction	0.75		clicked Exit/Save clicked Exit/Save		SO5137 SO6044
7/27/2023	15:01:52	4713	Arrived 2nd Loc	STE		venicie VIN Inquiry		SO4722
7/27/2023	15:02:45	4713	[Query]		V			SO4722
7/27/2023 7/27/2023	15:03:59 15:04:31	2651	UserAction Dispatched	EMERALD\W EMERAL	_D ST	clicked Exit/Save	;	SO4722 2651
7/27/2023 7/27/2023	15:04:31 15:11:53 15:11:57	2651	Enroute Incident Late	N 20th St	Activ	e incident marked as late		2651 SO5878
7/27/2023 7/27/2023 7/27/2023	15:11:37 15:12:45 15:14:44		Read Comment UserAction UserAction		User	ment for Incident 080 was Marked as Re clicked Exit/Save clicked Exit/Save	au.	SO5878 SO5878
7/27/2023 7/27/2023 7/27/2023	15:15:52 15:23:13	4713 2651	Available On Scene	N 20th St N 20th St		Cleared From Incident 23-0237393		SO5878 2651
7/27/2023 7/27/2023 7/27/2023	15:26:07 15:26:37	\$402 712	Available Mobile User In Vehicle	N 20th St ADA\W ADA ST		Cleared From Incident 23-0237393 le User In Vehicle		S402 712
7/27/2023 7/27/2023	15:30:19 15:33:13	4316	Available Incident Late	N 20th St	Unit (Cleared From Incident 23-0237393 e incident marked as late		4316
7/27/2023 7/27/2023	15:33:33 15:33:43	712	Available Read Comment	N 20th St N 20th St	Unit (Cleared From Incident 23-0237393 ment for Incident 080 was marked as rea	ad	712 Mobile1
7/27/2023 7/27/2023	15:33:46 15:34:03	2651 710	Available Available	N 20th St N 20th St	Unit (Cleared From Incident 23-0237393 Cleared From Incident 23-0237393		SO5878 710
7/27/2023 7/27/2023	16:38:20 17:29:58		UserAction Read Comment		User	clicked Exit/Save ment for Incident 080 was Marked as Re	ead.	SO4656 SO6325
7/27/2023 7/27/2023	17:30:20 17:38:54		UserAction UserAction		User	clicked Exit/Save clicked Exit/Save		SO6325 SO5942
7/27/2023 7/27/2023	18:12:01 18:13:05	780	Available UserAction	N 20th St	Unit (Cleared From Incident 23-0237393 clicked Exit/Save		GP1323 SO6350
7/27/2023 7/27/2023	18:29:35 19:21:06		UserAction Incident Primary TAC Channel	N 20th St		clicked Exit/Save ary TAC Channel BPD OPS 8 - Zone A C	Ch 8 has been	SO6249 SO6325
7/27/2023	20:22:44	4914	Available	N 20th St		Cleared From Incident 23-0237393		SO6044
7/27/2023 7/28/2023	20:22:44 06:20:46	4914	Response Closed UserAction	N 20th St	User	onse Disposition: clicked Exit/Save		SO6044 SO6339
7/28/2023 7/29/2023	07:07:21 04:58:27		UserAction UserAction		User	clicked Exit/Save clicked Exit/Save		SO5957 SO5710
7/29/2023 7/29/2023	05:14:04 08:18:25		UserAction UserAction		User	clicked Exit/Save clicked Exit/Save		SO5954 SO5954
7/29/2023 7/29/2023	08:21:09 08:21:41		UserAction UserAction		User	clicked Exit/Save clicked Exit/Save		SO6302 SO5744
7/29/2023 7/29/2023	16:28:05 18:13:13		UserAction UserAction		User	clicked Exit/Save clicked Exit/Save		SO5447 SO6214
7/29/2023 7/29/2023	18:42:10 20:18:41		UserAction UserAction		User	clicked Exit/Save clicked Exit/Save		SO5845 SO5845
7/30/2023 7/30/2023 8/2/2023	02:00:12 19:43:36 07:09:46		UserAction UserAction UserAction		User	clicked Exit/Save clicked Exit/Save clicked Exit/Save		SO5619 SO5436 SO6129
8/3/2023 8/7/2023	10:19:44 02:21:51		UserAction UserAction		User	clicked Exit/Save clicked Exit/Save		SO5485 SO6214
2/17/2024 2/17/2024	23:19:16 23:20:41		UserAction Premise History Access		User	clicked Exit/Save lise History Viewed		SO6129 SO6129
2/17/2024 2/17/2024	23:25:58 23:28:17		UserAction UserAction		User	clicked Exit/Save clicked Exit/Save		SO6129 SO6129
Edit Log								
Date 7/26/2023	Time 22:24:19	Field Agency Name	Changed From	Changed To Law Enforcement	Reason (Response View		Workstat D3	SO6171
7/26/2023 7/26/2023	22:24:20 22:24:27	Call Back Phone Address	(Blank)	(Blank)	(Response View New Entry	Response_Master_Incident	D3 D3	SO6171 SO6171
7/26/2023 7/26/2023	22:24:35 22:24:36	Address Jurisdiction	(Blank) Boise PD	N 20TH Boise PD	New Entry (Response View		D3 D3	SO6171 SO6171
7/26/2023 7/26/2023	22:24:36 22:24:36	Division Battalion	Boise PD Valley 3 Boise PD Valley 3	Boise PD Valley 3 Boise PD Valley 3	(Response View (Response View	ver) Response_Master_Incident	D3 D3	SO6171 SO6171
7/26/2023 7/26/2023	22:24:36 22:24:36	Response_Area Address	BPDV3 N 20TH	BPDV3 N 20TH ST	(Response View	Response_Master_Incident	D3 D3	SO6171 SO6171
7/26/2023	22:24:36	City		BOISE	Selected/Return from GeoLocate Updated City		D3	SO6171
7/26/2023	22:24:36	Latitude	0	BOISE	Entry Selected/Return	Response_Master_Incident	D3	SO6171
7/26/2023	22:24:36	Longitude	0		from GeoLocato Entry	or Response_Master_Incident	D3	SO6171
		-		N 20TU ST	Selected/Return from GeoLocate	nedor		
7/26/2023 7/26/2023 7/26/2023	22:24:36 22:24:36 22:24:36	Address City County		N 20TH ST BUISE ADA COUNTY	New Entry New Entry New Entry	Incident Incident Incident	D3 D3 D3	SO6171 SO6171 SO6171
7/26/2023 7/26/2023 7/26/2023	22:24:36 22:24:36 22:24:36	State Postal Code		ID 83702	New Entry New Entry	Incident Incident Incident	D3 D3	SO6171 SO6171
7/26/2023 7/26/2023	22:24:36 22:24:36	StreetID Location Name	0	257783	New Entry New Entry	Incident Incident	D3 D3	SO6171 SO6171
7/26/2023 7/26/2023	22:24:36 22:24:36	Latitude Longitude	0 0		New Entry New Entry	Incident Incident	D3 D3	SO6171 SO6171
7/26/2023 7/26/2023	22:24:36 22:24:36	Division Battalion		Boise PD Valley 3 Boise PD Valley 3	New Entry New Entry	Incident Incident	D3 D3	SO6171 SO6171
7/26/2023	22:24:36	Jurisdiction		Boise PD	New Entry	Incident	D3	SO6171

4/4/24,	10:18 AM			Inform Browser :	- Reports - In	ncident Report		
7/26/2023		Home Sector	0	33	New Entry	Incident	D3	SO6171
7/26/2023 7/26/2023		Current Sector Cross Street	0	33 W RESSEGUIE ST/W ADA ST	New Entry New Entry	Incident Incident	D3 D3	SO6171 SO6171
7/26/2023 7/26/2023		House Number Response Area		0 BPDV3	New Entry New Entry	Incident Incident	D3 D3	SO6171 SO6171
7/26/2023	3 22:24:36	Map Info		M32	(Response Viewer)	Incident	D3	SO6171
7/26/2023 7/26/2023		Caller Building Map Info		B010 M32	(Response Viewer) Polygon Lookup	Incident Response_Master_Incident	D3 D3	SO6171 SO6171
7/26/2023 7/26/2023	3 22:24:36	Caller_Building Unread Comment	False	B010 True	Polygon Lookup (Response Viewer)	Response_Master_Incident Incident	D3 D3	SO6171 SO6171
7/26/2023	3 22:25:15	DispatchLevel	i dise	Default	(Response Viewer)	Response_Master_Incident	D3	SO6171
7/26/2023 7/26/2023		Problem Response Plan		SUBJDOR-Subj At The Door 1V3TAC or 2V3Patrol - 12V3	(Response Viewer) (Response Viewer)	Response_Master_Incident Response_Master_Incident	D3 D3	SO6171 SO6171
7/26/2023 7/26/2023	3 22:25:15	ResponsePlanType Priority Description	0 P2 - High Priority	1 P2 - High Priority	(Response Viewer)	Response_Master_Incident Response Master Incident	D3 D3	SO6171 SO6171
7/26/2023	3 22:25:15	Priority Number	0	3		Response_Master_Incident	D3	SO6171
7/26/2023 7/26/2023	3 22:25:19	Incident_Type Pickup_Map_Info	Response 15	Response 15 M32	(Response Viewer)	Response_Master_Incident Response_Transports	D3 D3	SO6171 SO6171
7/26/2023 7/26/2023	3 22:25:19 3 22:25:19	Map_Info Caller Building	M32 B010	M32 B010	Polygon Lookup	Response_Master_Incident Response Master Incident	D3 D3	SO6171 SO6171
7/26/2023	3 22:26:41	Read Call	False	True	(Response Viewer)	Response_Master_Incident	D10	SO5137
7/26/2023 7/26/2023	3 22:26:45	Read Comment Unread Comment	False False	True True	(Response Viewer) (Response Viewer)	Response_Master_Incident Incident	D10 D3	SO5137 SO6171
7/26/2023 7/26/2023	3 22:26:56 3 22:26:59	Caller_Address Primary TAC Channel		ch 10 BPD OPS 10 - Zone A Ch 10	(Response Viewer) (Response Viewer)	Response_Master_Incident Response_Master_Incident	D10 D10	SO5137 SO5137
7/26/2023 7/26/2023	3 22:26:59	Read Comment Caller Name	False	True MACY JUKER D	(Response Viewer) (Response Viewer)	Response Master Incident Response Master Incident	D10 D3	SO5137 SO6171
7/26/2023	3 22:27:22	Unread Comment	False	True	(Response Viewer)	Incident	D3	SO6171
7/26/2023 7/26/2023	3 22:39:26 3 22:39:26	Problem Name Incident Type Name	SUBJDOR-Subj At The Door Response 15	CRISIS-Crisis Response 27	(Response Viewer) (Response Viewer)	Incident Incident	ECFMOBLAW(ECFMOBLAW()1Mobile1)1Mobile1
7/26/2023 7/26/2023		Read Comment Primary_TAC_Channel	False BPD OPS 10 - Zone A Ch 10	True BPD OPS 8 - Zone A Ch 8	(Response Viewer) (Response Viewer)	Response_Master_Incident Response Master Incident	D10 D10	SO5137 SO5137
7/26/2023	3 22:43:43	Unread Comment	False	True	(Response Viewer)	Incident	D10	SO5137
7/26/2023 7/26/2023		Read Comment Unread Comment	False False	True True	(Response Viewer) (Response Viewer)	Response_Master_Incident Incident	D10 D14	SO5137 SO6229
7/26/2023 7/26/2023		Read Comment Caller Address	False ch 10	True ch 8	(Response Viewer)	Response_Master_Incident Response Master Incident	D10 D10	SO5137 SO5137
7/26/2023	3 22:52:19	Unread Comment	False	True	(Response Viewer)	Incident	D14	SO6229
7/26/2023 7/26/2023	3 22:55:28	Read Comment Unread Comment	False False	True True	(Response Viewer) (Response Viewer)	Response_Master_Incident Incident	D10 D7	SO5137 SO6347
7/26/2023	3 23:03:40	AddressApt			Supplement Person Record Edited.	IncidentSupplementPerson	ECFPROX01	TTMSInterface
7/26/2023	3 23:03:40	Age	28		Record ID 1309654 Supplement Person Record Edited.	IncidentSupplementPerson	ECFPROX01	TTMSInterface
7/26/2023	3 23:03:40	Characteristics			Record ID 1309654 Supplement Person Record Edited. Record ID 1309654	IncidentSupplementPerson	ECFPROX01	TTMSInterface
7/26/2023	3 23:03:40	FlightDirection				IncidentSupplementPerson	ECFPROX01	TTMSInterface
7/26/2023	3 23:03:40	FlightMode				IncidentSupplementPerson	ECFPROX01	TTMSInterface
7/26/2023	3 23:03:40	Hat			Record Edited. Record ID 1309654	IncidentSupplementPerson	ECFPROX01	TTMSInterface
7/26/2023		Jacket		_	Record Edited. Record ID 1309654	IncidentSupplementPerson	ECFPROX01	TTMSInterface
7/26/2023		OperatorLicenseState		ID	Record Edited. Record ID 1309654	IncidentSupplementPerson	ECFPROX01	TTMSInterface
7/26/2023 7/26/2023		Pants			Record Edited. Record ID 1309654	IncidentSupplementPerson	ECFPROX01	TTMSInterface
7/26/2023		RaceType		U	Record Edited. Record ID 1309654	IncidentSupplementPerson IncidentSupplementPerson	ECFPROX01	TTMSInterface TTMSInterface
7/26/2023		Shoes			Record Edited. Record ID 1309654	IncidentSupplementPerson	ECFPROX01	TTMSInterface
7/26/2023		AddressApt			Record Edited. Record ID 1309654	IncidentSupplementPerson	ECFPROX01	TTMSInterface
7/26/2023		AddressStreet			Record Edited. Record ID 1309654	IncidentSupplementPerson	ECFPROX01	TTMSInterface
7/26/2023		Age	28		Record Edited. Record ID 1309654	IncidentSupplementPerson	ECFPROX01	TTMSInterface
7/26/2023	3 23:03:43	Build			Record Edited. Record ID 1309654 Supplement Person	IncidentSupplementPerson	ECFPROX01	TTMSInterface
7/26/2023	3 23:03:43	Characteristics				IncidentSupplementPerson	ECFPROX01	TTMSInterface
7/26/2023	3 23:03:43	City		BUHL		IncidentSupplementPerson	ECFPROX01	TTMSInterface
7/26/2023	3 23:03:43	Comments				IncidentSupplementPerson	ECFPROX01	TTMSInterface
7/26/2023	3 23:03:43	EyesType		BLU	Record Edited. Record ID 1309654 Supplement Person Record Edited.	IncidentSupplementPerson	ECFPROX01	TTMSInterface
7/26/2023	3 23:03:43	Facial			Record ID 1309654	IncidentSupplementPerson	ECFPROX01	TTMSInterface
7/26/2023	3 23:03:43	FlightDirection			Record ID 1309654	IncidentSupplementPerson	ECFPROX01	TTMSInterface
7/26/2023	3 23:03:43	FlightMode			Record ID 1309654	IncidentSupplementPerson	ECFPROX01	TTMSInterface
7/26/2023	3 23:03:43	Glasses			Record ID 1309654	IncidentSupplementPerson	ECFPROX01	TTMSInterface
7/26/2023	3 23:03:43	HairType		BLN	Record ID 1309654 Supplement Person Record Edited.	IncidentSupplementPerson	ECFPROX01	TTMSInterface
7/26/2023	3 23:03:43	Hat			Record ID 1309654 Supplement Person Record Edited.	IncidentSupplementPerson	ECFPROX01	TTMSInterface
7/26/2023	3 23:03:43	Height		72	Record ID 1309654	IncidentSupplementPerson	ECFPROX01	TTMSInterface
					Record ID 1309654			

4/4/24, 10:				Inform Browser :	•	cident Report		
7/26/2023	23:03:43	Jacket			Supplement Person Record Edited. Record ID 1309654	IncidentSupplementPerson	ECFPROX01	TTMSInterface
7/26/2023	23:03:43	MiddleName	I			IncidentSupplementPerson	ECFPROX01	TTMSInterface
7/26/2023	23:03:43	OperatorLicenseNumb	er		Supplement Person Record Edited.	IncidentSupplementPerson	ECFPROX01	TTMSInterface
7/26/2023	23:03:43	Pants			Record Edited.	IncidentSupplementPerson	ECFPROX01	TTMSInterface
7/26/2023	23:03:43	Phone			Record Edited.	IncidentSupplementPerson	ECFPROX01	TTMSInterface
7/26/2023	23:03:43	RaceType	U		Record Edited.	IncidentSupplementPerson	ECFPROX01	TTMSInterface
7/26/2023	23:03:43	Shirt			Record Edited.	IncidentSupplementPerson	ECFPROX01	TTMSInterface
7/26/2023	23:03:43	Shoes			Record Edited.	IncidentSupplementPerson	ECFPROX01	TTMSInterface
7/26/2023	23:03:43	SSN			Record Edited.	IncidentSupplementPerson	ECFPROX01	TTMSInterface
7/26/2023	23:03:43	State		1	Record Edited.	IncidentSupplementPerson	ECFPROX01	TTMSInterface
7/26/2023	23:03:43	Weapon			Record ID 1309654 Supplement Person Record Edited.	IncidentSupplementPerson	ECFPROX01	TTMSInterface
7/26/2023	23:03:43	Weight			Record ID 1309654 Supplement Person Record Edited.	IncidentSupplementPerson	ECFPROX01	TTMSInterface
7/26/2023	23:03:43	ZipCode			Record ID 1309654 Supplement Person Record Edited.	IncidentSupplementPerson	ECFPROX01	TTMSInterface
7/26/2023	23:16:30	Caller_Address	ch 8	ch 8 ***COMMAND POST RESSGUIE AND 19TH ***	Record ID 1309654 (Response Viewer)	Response_Master_Incident	D21	SO6249
7/26/2023 7/26/2023	23:27:07 23:27:08	Read Comment Unread Comment	False False	True True	(Response Viewer)	Response_Master_Incident Incident	D4 D14	SO6350 SO6229
7/26/2023 7/26/2023	23:35:21 23:36:18	Read Comment Unread Comment	False False	True True	(Response Viewer)	Response_Master_Incident Incident	D4 D4	SO6350 SO6350
7/26/2023	23:41:42	TowedBy	1 4136	inde		IncidentSupplementVehicle	ECFPROX01	TTMSInterface
7/26/2023	23:41:42	VehicleColor2			Record ID 1120438	IncidentSupplementVehicle	ECFPROX01	TTMSInterface
7/26/2023	23:41:44	Characteristics			Record ID 1120438	IncidentSupplementVehicle	ECFPROX01	TTMSInterface
7/26/2023	23:41:44	Comments			Record ID 1120438	IncidentSupplementVehicle	ECFPROX01	TTMSInterface
7/26/2023	23:41:44	LicensePlateType	PC		Record ID 1120438	IncidentSupplementVehicle	ECFPROX01	TTMSInterface
7/26/2023	23:41:44	LicensePlateYear	2023	2025	Record ID 1120438	IncidentSupplementVehicle	ECFPROX01	TTMSInterface
7/26/2023	23:41:44	TowedBy			Record ID 1120438	IncidentSupplementVehicle	ECFPROX01	TTMSInterface
7/26/2023	23:41:44	VehicleColor1		WHI	Record ID 1120438	IncidentSupplementVehicle	ECFPROX01	TTMSInterface
7/26/2023	23:41:44	VehicleColor2			Record ID 1120438	IncidentSupplementVehicle	ECFPROX01	TTMSInterface
7/26/2023	23:41:44	VehicleMake		NISS	Record ID 1120438	IncidentSupplementVehicle	ECFPROX01	TTMSInterface
7/26/2023	23:41:44	VehicleMakeYear		2020	Record ID 1120438	IncidentSupplementVehicle	ECFPROX01	TTMSInterface
7/26/2023	23:41:44	VehicleModel		ALTIMA	Record ID 1120438	IncidentSupplementVehicle	ECFPROX01	TTMSInterface
7/26/2023	23:41:44	VehicleStyle		4D	Record ID 1120438	IncidentSupplementVehicle	ECFPROX01	TTMSInterface
7/26/2023	23:41:44	VIN			Record ID 1120438	IncidentSupplementVehicle	ECFPROX01	TTMSInterface
7/26/2023	23:42:57	TowedBy			Record ID 1120438	IncidentSupplementVehicle	ECFPROX01	TTMSInterface
7/26/2023	23:42:57	VehicleColor2			Record ID 1120439	IncidentSupplementVehicle	ECFPROX01	TTMSInterface
7/26/2023	23:42:59	Characteristics			Record ID 1120439	IncidentSupplementVehicle	ECFPROX01	TTMSInterface
7/26/2023	23:42:59	Comments			Record ID 1120439	IncidentSupplementVehicle	ECFPROX01	TTMSInterface
7/26/2023	23:42:59	LicensePlateType	PC		Record ID 1120439	IncidentSupplementVehicle	ECFPROX01	TTMSInterface
7/26/2023	23:42:59	LicensePlateYear	2023	2024	Record ID 1120439 Supplement Vehicle	IncidentSupplementVehicle	ECFPROX01	TTMSInterface
7/26/2023	23:42:59	TowedBy				IncidentSupplementVehicle	ECFPROX01	TTMSInterface
7/26/2023	23:42:59	VehicleColor1		WHI		IncidentSupplementVehicle	ECFPROX01	TTMSInterface
7/26/2023	23:42:59	VehicleColor2				IncidentSupplementVehicle	ECFPROX01	TTMSInterface
7/26/2023	23:42:59	VehicleMake		FORD		IncidentSupplementVehicle	ECFPROX01	TTMSInterface
7/26/2023	23:42:59	VehicleMakeYear		2015		IncidentSupplementVehicle	ECFPROX01	TTMSInterface
7/26/2023	23:42:59	VehicleModel		F150		IncidentSupplementVehicle	ECFPROX01	TTMSInterface
					Record Edited.			35/40

4/4/24, 10:18	8 AM			Inform Browser :	- Reports - In	cident Report		
					Record ID 1120439			
7/26/2023	23:42:59	VehicleStyle		PK	Record Edited.	IncidentSupplementVehicle	ECFPROX01	TTMSInterface
7/26/2023	23:42:59	VIN			Record ID 1120439 Supplement Vehicle Record Edited. Record ID 1120439	IncidentSupplementVehicle	ECFPROX01	TTMSInterface
7/26/2023	23:44:41	Caller_Address	ch 8 ***COMMAND POST RESSGUIE AND 19TH ***	ch 8 *** ***		Response_Master_Incident	D14	SO6229
7/26/2023	23:45:01	Caller_Address	ch 8 *** ***	ch 8 *** COMMAND POST ALBERTSONS 17/STATE ***	(Response Viewer)	Response_Master_Incident	D14	SO6229
7/26/2023	23:56:35	Read Comment	False	True		Response_Master_Incident	D4 ECFPROX01	SO6350
7/27/2023 7/27/2023	00:03:27 00:39:55	Unread Comment Read Comment	False False	True True	(Response Viewer)	Incident Response_Master_Incident	D4	TTMSInterface SO6350
7/27/2023 7/27/2023	00:42:00 01:02:46	Unread Comment Characteristics	False	True	(Response Viewer) Supplement Vehicle Record Edited. Record ID 1120447	Incident IncidentSupplementVehicle	D7 ECFPROX01	SO6347 TTMSInterface
7/27/2023	01:02:46	Comments				IncidentSupplementVehicle	ECFPROX01	TTMSInterface
7/27/2023	01:02:46	LicensePlateType	PC			IncidentSupplementVehicle	ECFPROX01	TTMSInterface
7/27/2023	01:02:46	LicensePlateYear	2022	2025	Supplement Vehicle Record Edited. Record ID 1120447	IncidentSupplementVehicle	ECFPROX01	TTMSInterface
7/27/2023	01:02:46	TowedBy			Record Edited. Record ID 1120447	IncidentSupplementVehicle	ECFPROX01	TTMSInterface
7/27/2023	01:02:46	VehicleColor1		BLU	Record Edited. Record ID 1120447	IncidentSupplementVehicle	ECFPROX01	TTMSInterface
7/27/2023	01:02:46	VehicleColor2			Record Edited. Record ID 1120447	IncidentSupplementVehicle	ECFPROX01	TTMSInterface
7/27/2023	01:02:46	VehicleMake		FORD	Record Edited. Record ID 1120447	IncidentSupplementVehicle	ECFPROX01	TTMSInterface
7/27/2023	01:02:46	VehicleMakeYear		2016	Record Edited. Record ID 1120447	IncidentSupplementVehicle	ECFPROX01	TTMSInterface
7/27/2023	01:02:46	VehicleModel		EDGE	Record Edited. Record ID 1120447	IncidentSupplementVehicle	ECFPROX01	TTMSInterface
7/27/2023	01:02:46	VehicleStyle		Ш	Record Edited. Record ID 1120447	IncidentSupplementVehicle	ECFPROX01	TTMSInterface
7/27/2023	01:02:46	VIN			Record Edited. Record ID 1120447	IncidentSupplementVehicle	ECFPROX01	TTMSInterface
7/27/2023 7/27/2023	01:04:22 01:09:08	Read Comment Unread Comment	False False	True True	(Response Viewer)	Response_Master_Incident Incident	D14 D20	SO6229 SO6325
7/27/2023 7/27/2023	01:09:11 01:10:55	Read Comment Unread Comment	False False	True True	(Response Viewer) (Response Viewer)	Response_Master_Incident Incident	D14 D3	SO6229 SO6171
7/27/2023 7/27/2023	01:11:15 01:12:02	Read Comment Unread Comment	False False	True True	(Response Viewer) (Response Viewer)	Response_Master_Incident Incident	D14 D3	SO6229 SO6171
7/27/2023	01:30:54	Read Comment	False	True	(Response Viewer)	Response_Master_Incident	D14	SO6229
7/27/2023 7/27/2023	01:31:19 01:40:39	Unread Comment Read Comment	False False	True True	(Response Viewer) (Response Viewer)	Incident Response_Master_Incident	D3 D14	SO6171 SO6229
7/27/2023 7/27/2023	01:41:31 01:52:58	Unread Comment	False	True		Incident	D3	SO6171
		Date Time		Jul 27 2023 01:52:58	C4NF - Code 4 No	Response User TimeStamps	D8	SO6087
7/27/2023	01:53:31	AddressApt		Jul 27 2023 01:52:58	Further Supplement Person Record Edited.	Response_User_TimeStamps IncidentSupplementPerson	D8 ECFPROX01	SO6087 TTMSInterface
7/27/2023 7/27/2023		=		Jul 27 2023 01:52:58	Further Supplement Person Record Edited. Record ID 1309681 Supplement Person Record Edited.			
	01:53:31	AddressApt		Jul 27 2023 01:52:58	Further Supplement Person Record Edited. Record ID 1309681 Supplement Person Record Edited. Record ID 1309681 Supplement Person Record Edited.	IncidentSupplementPerson	ECFPROX01	TTMSInterface
7/27/2023	01:53:31 01:53:31	AddressApt AddressStreet		Jul 27 2023 01:52:58	Further Supplement Person Record Edited. Record ID 1309681 Supplement Person Record Edited. Record ID 1309881 Supplement Person Record Edited. Record Edited. Record ID 1309681 Supplement Person Record Edited. Record Edited.	IncidentSupplementPerson IncidentSupplementPerson	ECFPROX01	TTMSInterface
7/27/2023 7/27/2023	01:53:31 01:53:31 01:53:31	AddressApt AddressStreet Build		Jul 27 2023 01:52:58	Further Supplement Person Record Edited. Record ID 1309681 Supplement Person Record Edited.	IncidentSupplementPerson IncidentSupplementPerson IncidentSupplementPerson	ECFPROX01 ECFPROX01	TTMSInterface TTMSInterface TTMSInterface
7/27/2023 7/27/2023 7/27/2023	01:53:31 01:53:31 01:53:31	AddressApt AddressStreet Build Characteristics		Jul 27 2023 01:52:58	Further Supplement Person Record Edited. Record ID 1309681 Supplement Person Record Edited. Record Edited.	IncidentSupplementPerson IncidentSupplementPerson IncidentSupplementPerson IncidentSupplementPerson	ECFPROX01 ECFPROX01 ECFPROX01	TTMSInterface TTMSInterface TTMSInterface TTMSInterface
7/27/2023 7/27/2023 7/27/2023 7/27/2023	01:53:31 01:53:31 01:53:31 01:53:31	AddressApt AddressStreet Build Characteristics City		Jul 27 2023 01:52:58	Further Supplement Person Record Edited. Record ID 1309681 Supplement Person Record Edited. Record ID 1309681 Supplement Person Record Edited. Record ID 1309681 Supplement Person Record Edited. Record Edited. Record Edited. Record Edited. Record Edited. Record ID 1309681 Supplement Person Record Edited. Record Edited.	IncidentSupplementPerson IncidentSupplementPerson IncidentSupplementPerson IncidentSupplementPerson IncidentSupplementPerson	ECFPROX01 ECFPROX01 ECFPROX01 ECFPROX01	TTMSInterface TTMSInterface TTMSInterface TTMSInterface TTMSInterface
7/27/2023 7/27/2023 7/27/2023 7/27/2023 7/27/2023	01:53:31 01:53:31 01:53:31 01:53:31 01:53:31	AddressApt AddressStreet Build Characteristics City Comments		Jul 27 2023 01:52:58	Further Supplement Person Record Edited. Record ID 1309681 Supplement Person Record Edited. Record ID 1309681 Supplement Person Record Edited. Record Edited. Record ID 1309681 Supplement Person Record Edited. Record ID 1309681 Supplement Person Record Edited. Record ID 1309681 Supplement Person Record Edited.	IncidentSupplementPerson IncidentSupplementPerson IncidentSupplementPerson IncidentSupplementPerson IncidentSupplementPerson IncidentSupplementPerson IncidentSupplementPerson	ECFPROX01 ECFPROX01 ECFPROX01 ECFPROX01 ECFPROX01	TTMSInterface TTMSInterface TTMSInterface TTMSInterface TTMSInterface
7/27/2023 7/27/2023 7/27/2023 7/27/2023 7/27/2023 7/27/2023	01:53:31 01:53:31 01:53:31 01:53:31 01:53:31 01:53:31	AddressApt AddressStreet Build Characteristics City Comments DateOfBirth		Jul 27 2023 01:52:58	Further Supplement Person Record Edited. Record ID 1309681 Supplement Person Record Edited. Record Edited. Record Edited. Record Edited. Record Edited. Record ID 1309681 Supplement Person Record Edited.	IncidentSupplementPerson IncidentSupplementPerson IncidentSupplementPerson IncidentSupplementPerson IncidentSupplementPerson IncidentSupplementPerson IncidentSupplementPerson IncidentSupplementPerson	ECFPROX01 ECFPROX01 ECFPROX01 ECFPROX01 ECFPROX01 ECFPROX01	TTMSInterface TTMSInterface TTMSInterface TTMSInterface TTMSInterface TTMSInterface
7/27/2023 7/27/2023 7/27/2023 7/27/2023 7/27/2023 7/27/2023 7/27/2023	01:53:31 01:53:31 01:53:31 01:53:31 01:53:31 01:53:31 01:53:31	AddressApt AddressStreet Build Characteristics City Comments DateOfBirth EyesType		Jul 27 2023 01:52:58	Further Supplement Person Record Edited. Record ID 1309681 Supplement Person Record Edited. Record Edited. Record ID 1309681 Supplement Person	IncidentSupplementPerson IncidentSupplementPerson IncidentSupplementPerson IncidentSupplementPerson IncidentSupplementPerson IncidentSupplementPerson IncidentSupplementPerson IncidentSupplementPerson IncidentSupplementPerson	ECFPROX01 ECFPROX01 ECFPROX01 ECFPROX01 ECFPROX01 ECFPROX01 ECFPROX01	TTMSInterface TTMSInterface TTMSInterface TTMSInterface TTMSInterface TTMSInterface TTMSInterface
7/27/2023 7/27/2023 7/27/2023 7/27/2023 7/27/2023 7/27/2023 7/27/2023 7/27/2023	01:53:31 01:53:31 01:53:31 01:53:31 01:53:31 01:53:31 01:53:31 01:53:31	AddressApt AddressStreet Build Characteristics City Comments DateOfBirth EyesType Facial		Jul 27 2023 01:52:58	Further Supplement Person Record Edited. Record ID 1309681 Supplement Person Record Edited.	IncidentSupplementPerson	ECFPROX01 ECFPROX01 ECFPROX01 ECFPROX01 ECFPROX01 ECFPROX01 ECFPROX01	TTMSInterface TTMSInterface TTMSInterface TTMSInterface TTMSInterface TTMSInterface TTMSInterface TTMSInterface
7/27/2023 7/27/2023 7/27/2023 7/27/2023 7/27/2023 7/27/2023 7/27/2023 7/27/2023 7/27/2023 7/27/2023	01:53:31 01:53:31 01:53:31 01:53:31 01:53:31 01:53:31 01:53:31 01:53:31 01:53:31	AddressApt AddressStreet Build Characteristics City Comments DateOfBirth EyesType Facial FirstName		Jul 27 2023 01:52:58	Further Supplement Person Record Edited. Record ID 1309681 Supplement Person Record Edited.	IncidentSupplementPerson	ECFPROX01 ECFPROX01 ECFPROX01 ECFPROX01 ECFPROX01 ECFPROX01 ECFPROX01 ECFPROX01	TTMSInterface TTMSInterface TTMSInterface TTMSInterface TTMSInterface TTMSInterface TTMSInterface TTMSInterface TTMSInterface
7/27/2023 7/27/2023 7/27/2023 7/27/2023 7/27/2023 7/27/2023 7/27/2023 7/27/2023 7/27/2023 7/27/2023 7/27/2023	01:53:31 01:53:31 01:53:31 01:53:31 01:53:31 01:53:31 01:53:31 01:53:31 01:53:31	AddressApt AddressStreet Build Characteristics City Comments DateOfBirth EyesType Facial FirstName FlightDirection		Jul 27 2023 01:52:58	Further Supplement Person Record Edited. Record ID 1309681 Supplement Person Record Edited.	IncidentSupplementPerson	ECFPROX01 ECFPROX01 ECFPROX01 ECFPROX01 ECFPROX01 ECFPROX01 ECFPROX01 ECFPROX01 ECFPROX01	TTMSInterface
7/27/2023 7/27/2023 7/27/2023 7/27/2023 7/27/2023 7/27/2023 7/27/2023 7/27/2023 7/27/2023 7/27/2023 7/27/2023 7/27/2023 7/27/2023 7/27/2023 7/27/2023 7/27/2023	01:53:31 01:53:31 01:53:31 01:53:31 01:53:31 01:53:31 01:53:31 01:53:31 01:53:31 01:53:31 01:53:31 01:53:31	AddressApt AddressStreet Build Characteristics City Comments DateOfBirth EyesType Facial FirstName FlightDirection FlightMode GenderType Glasses		Jul 27 2023 01:52:58	Further Supplement Person Record Edited. Record ID 1309681	IncidentSupplementPerson	ECFPROX01	TTMSInterface
7/27/2023 7/27/2023 7/27/2023 7/27/2023 7/27/2023 7/27/2023 7/27/2023 7/27/2023 7/27/2023 7/27/2023 7/27/2023 7/27/2023 7/27/2023 7/27/2023 7/27/2023 7/27/2023 7/27/2023 7/27/2023	01:53:31 01:53:31 01:53:31 01:53:31 01:53:31 01:53:31 01:53:31 01:53:31 01:53:31 01:53:31 01:53:31 01:53:31 01:53:31	AddressApt AddressStreet Build Characteristics City Comments DateOfBirth EyesType Facial FirstName FlightDirection FlightMode GenderType Glasses HairType		Jul 27 2023 01:52:58	Further Supplement Person Record Edited. Record ID 1309681	IncidentSupplementPerson	ECFPROX01	TTMSInterface
7/27/2023 7/27/2023 7/27/2023 7/27/2023 7/27/2023 7/27/2023 7/27/2023 7/27/2023 7/27/2023 7/27/2023 7/27/2023 7/27/2023 7/27/2023 7/27/2023 7/27/2023 7/27/2023 7/27/2023 7/27/2023 7/27/2023 7/27/2023	01:53:31 01:53:31 01:53:31 01:53:31 01:53:31 01:53:31 01:53:31 01:53:31 01:53:31 01:53:31 01:53:31 01:53:31 01:53:31 01:53:31 01:53:31	AddressApt AddressStreet Build Characteristics City Comments DateOfBirth EyesType Facial FirstName FlightDirection FlightMode GenderType Glasses HairType Hat		Jul 27 2023 01:52:58	Further Supplement Person Record Edited. Record ID 1309681 Supplement Person Record Edited. Record ID 1309681 Supplement Person Record Edited. Record ID 1309681 Record ID 1309681 Record Edited. Record ID 1309681 Record Edited. Record ID 1309681 Record Edited. Record ID 1309681	IncidentSupplementPerson	ECFPROX01	TTMSInterface
7/27/2023 7/27/2023	01:53:31 01:53:31 01:53:31 01:53:31 01:53:31 01:53:31 01:53:31 01:53:31 01:53:31 01:53:31 01:53:31 01:53:31 01:53:31 01:53:31 01:53:31 01:53:31 01:53:31	AddressApt AddressStreet Build Characteristics City Comments DateOfBirth EyesType Facial FirstName FlightDirection FlightMode GenderType Glasses HairType Hat Height		Jul 27 2023 01:52:58	Further Supplement Person Record Edited. Record ID 1309681	IncidentSupplementPerson	ECFPROX01	TTMSInterface
7/27/2023 7/27/2023	01:53:31 01:53:31 01:53:31 01:53:31 01:53:31 01:53:31 01:53:31 01:53:31 01:53:31 01:53:31 01:53:31 01:53:31 01:53:31 01:53:31 01:53:31 01:53:31 01:53:31 01:53:31	AddressApt AddressStreet Build Characteristics City Comments DateOfBirth EyesType Facial FirstName FlightDirection FlightMode GenderType Glasses HairType Hat Height Jacket		Jul 27 2023 01:52:58	Further Supplement Person Record Edited. Record ID 1309681	IncidentSupplementPerson	ECFPROX01	TTMSInterface
7/27/2023 7/27/2023	01:53:31 01:53:31 01:53:31 01:53:31 01:53:31 01:53:31 01:53:31 01:53:31 01:53:31 01:53:31 01:53:31 01:53:31 01:53:31 01:53:31 01:53:31 01:53:31 01:53:31 01:53:31	AddressApt AddressStreet Build Characteristics City Comments DateOfBirth EyesType Facial FirstName FlightDirection FlightMode GenderType Glasses HairType Hat Height Jacket LastName		Jul 27 2023 01:52:58	Further Supplement Person Record Edited. Record ID 1309681 Supplement Person Record Edited. Record ID 1309681 Supplement Person Record Edited. Record ID 1309681	IncidentSupplementPerson	ECFPROX01 TTMSInterface	
7/27/2023 7/27/2023	01:53:31 01:53:31 01:53:31 01:53:31 01:53:31 01:53:31 01:53:31 01:53:31 01:53:31 01:53:31 01:53:31 01:53:31 01:53:31 01:53:31 01:53:31 01:53:31 01:53:31 01:53:31	AddressApt AddressStreet Build Characteristics City Comments DateOfBirth EyesType Facial FirstName FlightDirection FlightMode GenderType Glasses HairType Hat Height Jacket		Jul 27 2023 01:52:58	Further Supplement Person Record Edited. Record ID 1309681 Supplement Person Record Edited. Record ID 1309681 Supplement Person Record Edited. Record ID 1309681	IncidentSupplementPerson	ECFPROX01	TTMSInterface

4/4/24, 10	D:18 AM		I	nform Browser :	- Reports - In	icident Report		
7/27/2023	01:53:31	OperatorLicenseNumb	pei en		Record ID 1309681 Supplement Person Record Edited.	IncidentSupplementPerson	ECFPROX01	TTMSInterface
7/27/2023	01:53:31	Pants			Record ID 1309681	IncidentSupplementPerson	ECFPROX01	TTMSInterface
7/27/2023	01:53:31	Phone			Record ID 1309681	IncidentSupplementPerson	ECFPROX01	TTMSInterface
7/27/2023	01:53:31	RaceType	U		Record Edited.	IncidentSupplementPerson	ECFPROX01	TTMSInterface
7/27/2023	01:53:31	Shirt			Record ID 1309681 Supplement Person Record Edited.	IncidentSupplementPerson	ECFPROX01	TTMSInterface
7/27/2023	01:53:31	Shoes			Record Edited.	IncidentSupplementPerson	ECFPROX01	TTMSInterface
7/27/2023	01:53:31	SSN			Record Edited.	IncidentSupplementPerson	ECFPROX01	TTMSInterface
7/27/2023	01:53:31	State			Record Edited.	IncidentSupplementPerson	ECFPROX01	TTMSInterface
7/27/2023	01:53:31	Weapon			Record Edited.	IncidentSupplementPerson	ECFPROX01	TTMSInterface
7/27/2023	01:53:31	Weight			Record Edited.	IncidentSupplementPerson	ECFPROX01	TTMSInterface
7/27/2023	01:53:31	ZipCode			Record Edited.	IncidentSupplementPerson	ECFPROX01	TTMSInterface
7/27/2023 7/27/2023 7/27/2023	02:00:13 02:04:25 02:04:29	Read Comment Unread Comment Characteristics	False False	True True	(Response Viewer) Supplement Vehicle	Response_Master_Incident Incident IncidentSupplementVehicle	D14 D3 ECFPROX01	SO6229 SO6171 TTMSInterface
7/27/2023	02:04:29	Comments				IncidentSupplementVehicle	ECFPROX01	TTMSInterface
7/27/2023	02:04:29	LicensePlateType	PC			IncidentSupplementVehicle	ECFPROX01	TTMSInterface
7/27/2023	02:04:29	LicensePlateYear	2022	2024		IncidentSupplementVehicle	ECFPROX01	TTMSInterface
7/27/2023	02:04:29	TowedBy			Record Edited. Record ID 1120451 Supplement Vehicle Record Edited.	IncidentSupplementVehicle	ECFPROX01	TTMSInterface
7/27/2023	02:04:29	VehicleColor1		WHI	Record ID 1120451	IncidentSupplementVehicle	ECFPROX01	TTMSInterface
7/27/2023	02:04:29	VehicleColor2			Record ID 1120451	IncidentSupplementVehicle	ECFPROX01	TTMSInterface
7/27/2023	02:04:29	VehicleMake		JEEP	Record ID 1120451	IncidentSupplementVehicle	ECFPROX01	TTMSInterface
7/27/2023	02:04:29	VehicleMakeYear		1999	Record ID 1120451	IncidentSupplementVehicle	ECFPROX01	TTMSInterface
7/27/2023	02:04:29	VehicleModel		CHEROKEE	Record ID 1120451	IncidentSupplementVehicle	ECFPROX01	TTMSInterface
7/27/2023	02:04:29	VehicleStyle		LL	Record Edited.	IncidentSupplementVehicle	ECFPROX01	TTMSInterface
7/27/2023	02:04:29	VIN			Record Edited.	IncidentSupplementVehicle	ECFPROX01	TTMSInterface
7/27/2023 7/27/2023 7/27/2023 7/27/2023 7/27/2023 7/27/2023 7/27/2023 7/27/2023	02:08:28 02:18:05 04:00:01 04:02:03 04:02:57 04:03:06 04:51:27 05:03:34	Read Comment Unread Comment Read Comment Unread Comment Read Comment Unread Comment Location Name	False False False False False False False False	True True True True True True True True	Record ID 1120451 (Response Viewer) (Response Viewer) (Response Viewer) (Response Viewer) (Response Viewer) (Response Viewer) (Response Viewer) (Response Viewer)	Response_Master_Incident Incident Response_Master_Incident Incident Response_Master_Incident Incident Response_Master_Incident Response_Master_Incident	D14 ECFMOBLAWO D2 D1 D2 D2 D2 D2 D2 D2	SO6229 01Mobile1 SO5960 SO5804 SO5960 SO5960 SO5960 SO6347
7/27/2023	05:03:39	Location_Name	CMD POST: ALBERTSONS 17/STATE	17/STATE	(Response Viewer)	Response_Master_Incident	D7	SO6347
7/27/2023 7/27/2023	05:17:33 06:35:54	Unread Comment AddressApt	False	True	Record Edited.	Incident IncidentSupplementPerson	D1 ECFPROX01	SO5804 TTMSInterface
7/27/2023	06:35:54	AddressStreet			Record ID 1309654 Supplement Person Record Edited. Record ID 1309654	IncidentSupplementPerson	ECFPROX01	TTMSInterface
7/27/2023	06:35:54	Age	28			IncidentSupplementPerson	ECFPROX01	TTMSInterface
7/27/2023	06:35:54	Characteristics				IncidentSupplementPerson	ECFPROX01	TTMSInterface
7/27/2023	06:35:54	City	BUHL			IncidentSupplementPerson	ECFPROX01	TTMSInterface
7/27/2023	06:35:54	DateOfBirth				IncidentSupplementPerson	ECFPROX01	TTMSInterface
7/27/2023	06:35:54	EyesType	BLU		Supplement Person Record Edited. Record ID 1309654	IncidentSupplementPerson	ECFPROX01	TTMSInterface
7/27/2023	06:35:54	FirstName	MACEY		Record Edited. Record ID 1309654	IncidentSupplementPerson	ECFPROX01	TTMSInterface
7/27/2023	06:35:54	FlightDirection			Record Edited. Record ID 1309654	IncidentSupplementPerson	ECFPROX01	TTMSInterface
7/27/2023	06:35:54	FlightMode			Record Edited. Record ID 1309654	IncidentSupplementPerson	ECFPROX01	TTMSInterface
7/27/2023	06:35:54	GenderType	M		Record Edited. Record ID 1309654	IncidentSupplementPerson	ECFPROX01	TTMSInterface
7/27/2023	06:35:54	HairType	BLN		Record Edited. Record ID 1309654	IncidentSupplementPerson	ECEPPOY01	TTMSInterface
7/27/2023	06:35:54	Hat			Record Edited.	IncidentSupplementPerson	ECFPROX01	TTMSInterface

4/4/24, 10:18	3 AM			Inform Browser:	•	cident Report		
7/27/2023	06:35:54	Height	72		Record Edited.	IncidentSupplementPerson	ECFPROX01	TTMSInterface
7/27/2023	06:35:54	Jacket			Record Edited.	IncidentSupplementPerson	ECFPROX01	TTMSInterface
7/27/2023	06:35:54	LastName			Record Edited.	IncidentSupplementPerson	ECFPROX01	TTMSInterface
7/27/2023	06:35:54	MiddleName			Record Edited.	IncidentSupplementPerson	ECFPROX01	TTMSInterface
7/27/2023	06:35:54	Pants			Record Edited.	IncidentSupplementPerson	ECFPROX01	TTMSInterface
7/27/2023	06:35:54	Shirt			Record ID 1309654 Supplement Person Record Edited.	IncidentSupplementPerson	ECFPROX01	TTMSInterface
7/27/2023	06:35:54	Shoes			Record ID 1309654 Supplement Person Record Edited.	IncidentSupplementPerson	ECFPROX01	TTMSInterface
7/27/2023	06:35:54	SSN			Record ID 1309654 Supplement Person Record Edited.	IncidentSupplementPerson	ECFPROX01	TTMSInterface
7/27/2023	06:35:54	State			Record ID 1309654 Supplement Person Record Edited.	IncidentSupplementPerson	ECFPROX01	TTMSInterface
7/27/2023	06:35:54	Weight			Record ID 1309654 Supplement Person Record Edited.	IncidentSupplementPerson	ECFPROX01	TTMSInterface
7/27/2023	06:35:54	ZipCode			Record ID 1309654 Supplement Person Record Edited.	IncidentSupplementPerson	ECFPROX01	TTMSInterface
7/27/2023	06:35:57	AddressApt			Record ID 1309654	IncidentSupplementPerson	ECFPROX01	TTMSInterface
7/27/2023	06:35:57	Age			Record ID 1309654	IncidentSupplementPerson	ECFPROX01	TTMSInterface
7/27/2023	06:35:57	Build			Record ID 1309654	IncidentSupplementPerson	ECFPROX01	TTMSInterface
7/27/2023	06:35:57	Characteristics			Record ID 1309654	IncidentSupplementPerson	ECFPROX01	TTMSInterface
7/27/2023	06:35:57	Comments			Record ID 1309654	IncidentSupplementPerson	ECFPROX01	TTMSInterface
7/27/2023	06:35:57	Facial			Record ID 1309654	IncidentSupplementPerson	ECFPROX01	TTMSInterface
7/27/2023	06:35:57	FlightDirection			Record ID 1309654	IncidentSupplementPerson	ECFPROX01	TTMSInterface
7/27/2023	06:35:57	FlightMode			Record ID 1309654	IncidentSupplementPerson	ECFPROX01	TTMSInterface
7/27/2023	06:35:57	Glasses			Record ID 1309654	IncidentSupplementPerson	ECFPROX01	TTMSInterface
7/27/2023	06:35:57	Hat			Record ID 1309654	IncidentSupplementPerson	ECFPROX01	TTMSInterface
7/27/2023	06:35:57	Jacket			Record ID 1309654	IncidentSupplementPerson	ECFPROX01	TTMSInterface
7/27/2023	06:35:57	Pants			Record ID 1309654	IncidentSupplementPerson	ECFPROX01	TTMSInterface
7/27/2023	06:35:57	Phone			Record ID 1309654	IncidentSupplementPerson	ECFPROX01	TTMSInterface
7/27/2023	06:35:57	RaceType	U		Record ID 1309654	IncidentSupplementPerson	ECFPROX01	TTMSInterface
7/27/2023	06:35:57	Shirt			Record ID 1309654	IncidentSupplementPerson	ECFPROX01	TTMSInterface
7/27/2023	06:35:57	Shoes			Record ID 1309654	IncidentSupplementPerson	ECFPROX01	TTMSInterface
7/27/2023	06:35:57	Weapon			Record ID 1309654	IncidentSupplementPerson	ECFPROX01	TTMSInterface
7/27/2023 7/27/2023	07:12:27 07:22:41	Read Comment Unread Comment	False False	True True	Record ID 1309654	Response_Master_Incident Incident	D3 ECFMOBLAW0	SO4722 1Mobile1
7/27/2023 7/27/2023 7/27/2023	08:50:50 10:07:21 10:18:06	Read Comment Unread Comment AddressApt	False False	True True	(Response Viewer) (Response Viewer)	Response_Master_Incident Incident IncidentSupplementPerson	D8 D1 ECFPROX01	SO6281 SO5804 TTMSInterface
7/27/2023	10:18:06	Characteristics			Record Edited. Record ID 1309758	IncidentSupplementPerson	ECFPROX01	TTMSInterface
7/27/2023	10:18:06	FlightDirection			Record Edited. Record ID 1309758	IncidentSupplementPerson	ECFPROX01	TTMSInterface
7/27/2023	10:18:06	FlightMode			Record Edited. Record ID 1309758	IncidentSupplementPerson	ECFPROX01	TTMSInterface
7/27/2023	10:18:06	Hat			Record Edited. Record ID 1309758	IncidentSupplementPerson	ECFPROX01	TTMSInterface
7/27/2023	10:18:06	Jacket			Record Edited. Record ID 1309758	IncidentSupplementPerson	ECFPROX01	TTMSInterface
7/27/2023	10:18:06	MiddleName		i	Record Edited. Record ID 1309758	IncidentSupplementPerson	ECFPROX01	TTMSInterface
7/27/2023	10:18:06	Pants		1	Record Edited. Record ID 1309758	IncidentSupplementPerson	ECFPROX01	TTMSInterface
7/27/2023	10:18:06	Shirt			Record Edited. Record ID 1309758	IncidentSupplementPerson	ECFPROX01	TTMSInterface
7/27/2023	10:18:06	Shoes			Record Edited. Record ID 1309758	IncidentSupplementPerson	ECFPROX01	TTMSInterface
7/27/2023	10:22:01	Read Comment	False	True	Record Edited. Record ID 1309758	Response Master Incident	D8	SO6281
7/27/2023	10:26:26	AddressApt	i 4136	nue		IncidentSupplementPerson	ECFPROX01	TTMSInterface

4/4/24, 10:18	AM			Inform Browser :	- Reports - In	cident Report		
7/27/2023 1	0:26:26	Characteristics			Record ID 1309758 Supplement Person Record Edited.	IncidentSupplementPerson	ECFPROX01	TTMSInterface
7/27/2023 1	0:26:26	FlightDirection			Record ID 1309758	IncidentSupplementPerson	ECFPROX01	TTMSInterface
7/27/2023 1	0:26:26	FlightMode			Record ID 1309758 Supplement Person	IncidentSupplementPerson	ECFPROX01	TTMSInterface
7/27/2023 1	0:26:26	Hat				IncidentSupplementPerson	ECFPROX01	TTMSInterface
7/27/2023 1	0:26:26	Jacket			Record Edited. Record ID 1309758 Supplement Person	IncidentSupplementPerson	ECFPROX01	TTMSInterface
7/27/2023 1	0:26:26	MiddleName	i		Record Edited. Record ID 1309758 Supplement Person	IncidentSupplementPerson	ECFPROX01	TTMSInterface
		Pants	•		Record Edited. Record ID 1309758	IncidentSupplementPerson	ECFPROX01	TTMSInterface
		Shirt			Record Edited. Record ID 1309758	IncidentSupplementPerson	ECFPROX01	TTMSInterface
					Record Edited. Record ID 1309758			
		Shoes		_	Record Edited. Record ID 1309758	IncidentSupplementPerson	ECFPROX01	TTMSInterface
		Unread Comment Characteristics	False	True	Record Edited.	Incident IncidentSupplementVehicle	ECFPROX01 ECFPROX01	TTMSInterface TTMSInterface
7/27/2023 1	2:58:47	Comments			Record ID 1120623 Supplement Vehicle Record Edited.	IncidentSupplementVehicle	ECFPROX01	TTMSInterface
7/27/2023 1	2:58:47	LicensePlateNumber			Record ID 1120623 Supplement Vehicle Record Edited.	IncidentSupplementVehicle	ECFPROX01	TTMSInterface
7/27/2023 1	2:58:47	LicensePlateState	ID		Record ID 1120623	IncidentSupplementVehicle	ECFPROX01	TTMSInterface
7/27/2023 1	2:58:47	LicensePlateType	PC		Record ID 1120623 Supplement Vehicle	IncidentSupplementVehicle	ECFPROX01	TTMSInterface
7/27/2023 1	2:58:47	LicensePlateYear	2022			IncidentSupplementVehicle	ECFPROX01	TTMSInterface
7/27/2023 1	2:58:47	TowedBy			Record Edited. Record ID 1120623 Supplement Vehicle	IncidentSupplementVehicle	ECFPROX01	TTMSInterface
7/27/2023 1	2:58:47	VehicleColor1		WHI	Record Edited. Record ID 1120623 Supplement Vehicle	IncidentSupplementVehicle	ECFPROX01	TTMSInterface
		VehicleColor2			Record Edited. Record ID 1120623	IncidentSupplementVehicle	ECFPROX01	TTMSInterface
		VehicleMake		GMC	Record Edited. Record ID 1120623	IncidentSupplementVehicle	ECFPROX01	TTMSInterface
					Record Edited. Record ID 1120623			
		VehicleMakeYear		2023	Record Edited. Record ID 1120623	IncidentSupplementVehicle	ECFPROX01	TTMSInterface
		VehicleModel		YUKON XL	Record Edited. Record ID 1120623	IncidentSupplementVehicle	ECFPROX01	TTMSInterface
7/27/2023 1	2:58:47	VehicleStyle		LL	Supplement Vehicle Record Edited. Record ID 1120623	IncidentSupplementVehicle	ECFPROX01	TTMSInterface
7/27/2023 1	2:58:47	VIN				IncidentSupplementVehicle	ECFPROX01	TTMSInterface
7/27/2023 1	4:02:31	Read Comment Unread Comment TowedBy	False False	True True	(Response Viewer) (Response Viewer)	Response_Master_Incident Incident IncidentSupplementVehicle	D11 ECFMOBLAW0 ECFPROX01	SO6170 1Mobile1 TTMSInterface
		VehicleColor1	WHI		Record Edited. Record ID 1120623	IncidentSupplementVehicle	ECFPROX01	
			VVIII		Record Edited. Record ID 1120623			TTMSInterface
		VehicleColor2			Record Edited. Record ID 1120623	IncidentSupplementVehicle	ECFPROX01	TTMSInterface
7/27/2023 1	4:30:45	VehicleMake	GMC		Supplement Vehicle Record Edited. Record ID 1120623	IncidentSupplementVehicle	ECFPROX01	TTMSInterface
7/27/2023 1	4:30:45	VehicleMakeYear	2023		Supplement Vehicle Record Edited. Record ID 1120623	IncidentSupplementVehicle	ECFPROX01	TTMSInterface
7/27/2023 1	4:30:45	VehicleModel	YUKON XL			IncidentSupplementVehicle	ECFPROX01	TTMSInterface
7/27/2023 1	4:30:45	VehicleStyle	LL			IncidentSupplementVehicle	ECFPROX01	TTMSInterface
7/27/2023 1	4:30:47	Characteristics			Supplement Vehicle Record Edited.	IncidentSupplementVehicle	ECFPROX01	TTMSInterface
7/27/2023 1	4:30:47	Comments			Record Edited.	IncidentSupplementVehicle	ECFPROX01	TTMSInterface
7/27/2023 1	4:30:47	LicensePlateNumber			Record Edited.	IncidentSupplementVehicle	ECFPROX01	TTMSInterface
7/27/2023 1	4:30:47	LicensePlateState	ID		Record Edited.	IncidentSupplementVehicle	ECFPROX01	TTMSInterface
7/27/2023 1	4:30:47	LicensePlateType	PC		Record ID 1120623	IncidentSupplementVehicle	ECFPROX01	TTMSInterface
7/27/2023 1	4:30:47	LicensePlateYear	2022		Record ID 1120623	IncidentSupplementVehicle	ECFPROX01	TTMSInterface
7/27/2023 1	4:30:47	TowedBy			Record ID 1120623 Supplement Vehicle	IncidentSupplementVehicle	ECFPROX01	TTMSInterface
7/27/2023 1	4:30:47	VehicleColor2				IncidentSupplementVehicle	ECFPROX01	TTMSInterface
7/27/2023 1	5:02:45	TowedBy				IncidentSupplementVehicle	ECFPROX01	TTMSInterface
					Record Edited. Record ID 1120623			

4/4/24, 10:1	I8 AM		In	form Browser :	- Reports - Ir	ncident Report			
7/27/2023	15:02:45	VehicleColor1	WHI		Supplement Vehicle Record Edited. Record ID 1120623	IncidentSupplementVehic	cle	ECFPROX01	TTMSInterface
7/27/2023	15:02:45	VehicleColor2				IncidentSupplementVehic	cle	ECFPROX01	TTMSInterface
7/27/2023	15:02:45	VehicleMake	GMC			IncidentSupplementVehic	cle	ECFPROX01	TTMSInterface
7/27/2023	15:02:45	VehicleMakeYear	2023			IncidentSupplementVehic	cle	ECFPROX01	TTMSInterface
7/27/2023	15:02:45	VehicleModel	YUKON XL			IncidentSupplementVehic	cle	ECFPROX01	TTMSInterface
7/27/2023	15:02:45	VehicleStyle	Ш			IncidentSupplementVehic	cle	ECFPROX01	TTMSInterface
7/27/2023	15:02:47	Characteristics				IncidentSupplementVehic	cle	ECFPROX01	TTMSInterface
7/27/2023	15:02:47	Comments				IncidentSupplementVehic	cle	ECFPROX01	TTMSInterface
7/27/2023	15:02:47	LicensePlateNumber				IncidentSupplementVehic	cle	ECFPROX01	TTMSInterface
7/27/2023	15:02:47	LicensePlateState	ID			IncidentSupplementVehic	cle	ECFPROX01	TTMSInterface
7/27/2023	15:02:47	LicensePlateType	PC			IncidentSupplementVehic	cle	ECFPROX01	TTMSInterface
7/27/2023	15:02:47	LicensePlateYear	2022			IncidentSupplementVehic	cle	ECFPROX01	TTMSInterface
7/27/2023	15:02:47	TowedBy				IncidentSupplementVehic	cle	ECFPROX01	TTMSInterface
7/27/2023	15:02:47	VehicleColor2				IncidentSupplementVehic	cle	ECFPROX01	TTMSInterface
7/27/2023 7/27/2023 7/27/2023 7/27/2023	15:11:57 15:33:43 17:29:58 19:21:06	Read Comment Unread Comment Read Comment Primary TAC Channel	False False False BPD OPS 8 - Zone A Ch 8	True True True	(Response Viewer) (Response Viewer) (Response Viewer) (Response Viewer)	Response_Master_Incide Incident Response_Master_Incide Incident		D12 ECFMOBLAWO D21 D21	SO5878 01Mobile1 SO6325 SO6325
Custom Time S Description C4NF - Code 4						Date 7/27/2023	Time 01:52:58	User SO60	87

Date

Custom Data Fields No Custom Data Fields

Attachments Description